Sudoc #	Title	holdings		Mono Inte	eract. ANTPAC link
A 1.142: C63	coastal use issues course				
A 1.142: P 69	The state of the world's plant genetic resources for food and agriculture	1			
A 1.142: SCR 2	Transaction screen process training	1	http://www.usda.gov/rus/water/ees/tsp.htm	N y	Y. With new Pl
A 1.142:N 21	NEPA Course Version No. 1.0 May 1988				
A 1.47/2:	Agricultural Statistics	1994-2004	http://www.usda.gov/nass/pubs/agstats.htm	PDF Annua	Y new PURL
A 101.32:EX 7/CD	Export certification manual	1			
A 110.20:C 77	Cooking for groups	1			
A 13.137:9967-2845-MTDC	Safety and occupational health training	1			
A 13.140:C 67	The Interior Columbia Basin Ecosystem Management Project	1			
A 13.140:EC: 7/CD	Ecological units of the eastern United States	1			
A 13.140:IM 1/CD	The built environment image guide for the national forests and grassland	1			
A 13.140:IN 2/CD	ICS forms	1			
A 13.83: 2000	Grazing statistical summary	1	http://purl.access.gpo.gov/GPO/LPS15791	PDF At N	Y
A 13.88 NE-301	Stewplan	1	http://www.fs.fed.us/ne/newtown%5Fsquare/pu	PDF N	Y - to download
A 13.88: INT-GTR-368	Land cover ground sample data summary	1			
A 13.88: NE-283	New England wildlife	1	http://purl.access.gpo.gov/GPO/LPS40547	Y PDF	
					Y, same purl link.
A 13.88: PNW-GTR-478	Atlas of human adaptation to environmental change, challenge, and opp	1	http://purl.access.gpo.gov/GPO/LPS6093	Y PDF	
A 13.88:PNW-GTR-516	Atlas of social and economic conditions and change in southern Californ	1			
A 13.88:RMRS-GTR-101	Landscape dynamics and forest management	1			
A 13.88:RMRS-GTR-26	Vegetation greeness and fire danger images	1			
A 13.88:RMRS-GTR-27	NDVI and derived image archives	1			
A 13.88:RMRS-GTR-78	An ecological characterization of the greater Yellowstone area	1			
A 13.92/2: W 58/3/CD	White River National Forest proposed revised land and resource manage	1	http://purl.access.gpo.gov/GPO/LPS3374	N N	Same as here.
A 13.92/2:M 48/CD	Draft environmental impact statement	1	http://purl.access.gpo.gov/GPO/LPS36562	N N	Same as here.
A 13.92/2:R 53/2/CD	Forest Service roadless area conservation	1			
A 13.92:C 47/CD	Chugach National Forest plan revision and draft environmental impact s	1			
A 13.92:W 15/4/CD	Final environmental impact statement North Fork Burnt River mining	1			
A 57.76:AN 8/CD	Anthropogenic soils	1			
A 77.15:150	Thistles: biology & control	1			
A 77.40:C 18	CARE: compendium of animal resourceS	1			
A 77.40:F 73/2000/CD	Continuing survey of food intakes by individuals 1994-1996, 1998	1			
A 77.40:F 73/994-96/CD	CSFII/DHKS 1994-96 data set and documentation	1			
A 77.40:F 73/995/CD	CSFII/DHKS 1995 data set and documentation	1			
A 77.40:F 73/997/CD	1994 continuing survey of food intakes by individuals (CSFII)	1			

A 77.40:F 73/CD	CSFII/DHKS 1994 data set and documentation	1				
A 77.40:N 95/	USDA nutrient database for standard reference	LATEST	http://purl.access.gpo.gov/GPO/LPS4479	N	Y	Y - same purl li
A 77.40:N95	USDA nutrient database for standard reference	LATEST	http://purl.access.gpo.gov/GPO/LPS4479			•
A 92.53/56:997	1997 census of agriculture. Volume 1, Geographic area series	1	http://purl.access.gpo.gov/GPO/LPS2794	Y PDI	FN	Y - same purl li
A 92.54:997/V.2	1997 census of agriculture. Volume 2, Subject series	1				_
AE 1.127:N 23/CD	U.S. restitution of Nazi-looted cultural treasures to the USSR, 1945-195	5 1				
AE 2.106/4-2:	Compilation, Privacy Act issuances	1	http://purl.access.gpo.gov/GPO/LPS4279	N	Y	Y - same purl li
C 1.1/8:2000	Budget & annual performance plan / Health Care Financing Administra	a 2000-				
C 1.88/2:	The National trade data bank	1996-98				
C 1.88/3:	USA trade	1998-2000				
C 1.88:	National trade data bank: the export connection	1990-				
C 1.89: AS 4	Asia Pacific commerce	1996-97				
C 1.89: D 39	Demo 1996	1				
C 21.31	USAPat	31,34-36, 38, 4	41-45, 47			
C 21.31/10:	Trademarks assist	1997, 1999-				
C 21.31/11:	USAMark	177-180, 182	2			
C 21.31/13:	Patents & Trademarks ASSIGN	2001				
C 21.31/18	Trademarks Bib	2004/2				
C 21.31/2:	Patents BIB	1999, 2003-0	4			
C 21.31/3:	Patents CLASS	2000				
C 21.31/5:	Patents ASSIST	2000				
C 21.31/6:	Patents SNAP	1997 & 98				
C 21.32:F 47/CD	EFS					
C 21.5/7:	Index of patents issued from the United States Patent and Trademark O	1 2001, 2003				
C 3.134/2	County and City Data Bank	88,94, 2000				
C 3.134/6:	USA Counties	92,94,96,98				
C 3.134/7:	Statistical abstract of the United States	1993-03				
C 3.2: M 32/2002	Mapping census 2000: the geography of U.S. diversity	1	http://www.census.gov/population/www/cen20	00 Y PDI	FN	Y w/newer pt
						Y - different purl: http://purl.acce ss.gpo.gov/GP O/LPS2877
C 3.204/4:	County business patterns	1986-2001	http://purl.access.gpo.gov/GPO/LPS547	Y PDI	F N*	
C 3.215/19:	American housing survey	985-93,97,99,	01			

C 3.223/22

Geographic Identification Code Scheme

C 3.224/12:	Current population survey annual demographic files	1988-93	
C 3.224/12-2:	Current population survey. Income and poverty	1993, 95-97	
C 3.233/6:992	1992 Truck Inventory and Use Survey	1	
C 3.266/3:	Consolidated federal funds reports	1987-96	
C 3.275/5:C37	Social and demographic characteristics of the U.S. population	1	
C 3.275:AM 3	American Indian area/Alaska Native area/Hawaiian home land (Census	1	
C 3.275:B 62/VI-T 00-BLCK-14-	Census 2000 block maps	6 DVD-ROM	s http://purl.access.gpo.gov/GPO/LPS36025 PDF N Y - same purl li
C 3.275:D 81	1988 dress rehearsal census of St. Louis City, east central Missouri and	1	
C 3.275:D 81/2/CD	Public Law 94-171 redistricting data	1	
C 3.275:D 81/3/DISC.1-2	Public Law 94-171 redistricting data: geographic products	1	
C 3.275:D 81/4/CD	Public Law 94-171 redistricting data: without correction for ICM	1	
C 3.275:EX 7/2/CD 2000	U.S. exports commodity classification	1	
C 3.275:EX 7/CD	Census mapper [electronic resource] / GIS by ESRI	1	
C 3.275:F 48/DVD	Census 2000. Summary file 1	1	Contains additional information on use of this DVD-ROM http://purl.access.gpo.g
C 3.275:G 29/CD	Geographical identification code scheme	1	
C 3.275:H 81/CD/CORR	The Comprehensive housing affordability strategy (CHAS) database	1	
C 3.275:H 81/CD/CORR2	The Comprehensive housing affordability strategy (CHAS) database	1	
C 3.275:IN 2/CD	Current population survey. Income, poverty, and health insurance 1998	1	
C 3.275:M 32/2/DVD	Census tract/BNA outline maps (recreated) (1990)	1	
C 3.275:M 32/DVD	Census tract outline maps: PDF files	1	
C 3.275:R 11/2/CD	Census 2000. Modified race data summary file [electronic resource] : b	1	
C 3.275:R 11/CD	Race and Hispanic or Latino summary file [electronic resource]: census	1	
C 3.275:R 24/DVD	Census 2000 redistricting data (Public Law 94-171). Summary file	1	http://purl.access.gpo.gov/GPO/LPS18214 N N Same as here. I
C 3.275:SU 6/CD	100-percent summary file: Census 2000 dress rehearsal	1	
C 3.275:SU 7/2/994/CD	Survey of Income and Program Participation, 1988 Full Panel Longitud	1	
C 3.275:T 28/CD No.2	Test Disc No. 2	1	
C 3.277: CD 92-AG-1B	1992 Census of Agriculture, Geographic Area Series 1B	1	
C 3.277: CD AG 92-1A	1992 census of agriculture. Geographic area series 1A	1	
C 3.277:AG 8/987/CD/SPEC.	Agriculture specialty publications and 1987 public use files	1	
C 3.277:AG 8/987/CD/SPEC./993	Agriculture specialty publications and 1987 public use files	1	
C 3.277:AG 8/987/CD/v.1/rev.2	1987 census of agriculture. Volume 1, Geographic area series. State dat	a 1	
C 3.277:C 1-3 01-NOEM-17-US 1	EconN report series, 1997-2000. Nonemployer statistics	1	
C 3.277:C 1-E 00-NOEM-17-US 1	EconN report series, 1997-2001. Nonemployer statistics	1	
C 3.277:C 1-E 97-NA 1 F-17-US 1	1997 economic census	1	
C 3.277:C 1-E 97-NA 2 D-17-US 1/2 I		1	

C 3.277:C 1-E 97-NA 3 Z-17-US 1	1997 economic census. [electronic resource] ECON97Z report series, of	di 1			
C 3.277:C 1-E 99-NOEM 17-US 1	1997 economic census	1			
C 3.277:CD 92-AG-1 C	1992 Census of Agriculture, Geographic Area Series 1C	1			
C 3.277:CD 92-AG-SPEC	1992 census of agriculture: AG specialty disc	1			
C 3.277:CD-92 AG-2 A	1992 census of agriculture. Subject series. ZIP code tabulations. Farms	1			
C 3.277:CD-EC 92-1 A	1992 economic census	1			
C 3.277:CD-EC 92-1 B	1992 economic census	1			
C 3.277:CD-EC 92-1 C	1992 economic census	1			
C 3.277:CD-EC 92-1 D	1992 economic census	1			
C 3.277:CD-EC 92-1 E	1992 economic census	1			
C 3.277:CD-EC 92-1 F	1992 economic census	1			
C 3.277:CD-EC 92-1 G	1992 economic census	1			
C 3.277:CD-EC 92-1 H	1992 economic census	1			
C 3.277:CD-EC 92-1 I	1992 economic census	1			
C 3.277:CD-EC 92-1 J	1992 economic census	1			
C 3.277:CD-EC 92-2 A	1992 economic census	1			
C 3.277:CD-EC 92-2 B	1992 economic census	1			
C 3.277:CD-EC 92-4	1992 economic census. Disc 4, Nonemployer statistics	1			
C 3.277:CD-EC 97-1/DISC.	ECON97 report series	5 CDs	http://purl.access.gpo.gov/GPO/LPS8995	PDF* N*	Same link.
C 3.277:CD-EC 97-2/DISC.	ECON97S report series	3 CDs	http://purl.access.gpo.gov/GPO/LPS8995		
C 3.277:EC 7/987/CD/	1987 Economic Censuses	4 CDs			
C 3.278/2:	U.S. imports history: historical summary	.989-02 (12CI	Os)		
C 3.278/3:	U.S. exports of merchandise	992(140+CI	Ds)		
C 3.278/3:	U.S. Exports History: historical summary	1989-2002			
C 3.278:	U.S. imports of merchandise / Foreign Trade Division	992 (160+C	(Ds)		
C 3.278:EX 7/	U.S. exports of merchandise	990-92 (28 CI	Ds)		
C 3.281/2:	1990 census of population and housing: Special Tabulation on Aging	22 CDs			
C 3.281:	1990 census of population and housing	10 CDs			
C 3.282/2: CD 90-3 A	1990 census of population and housing. Summary tape file 3A	67 CDs			
C 3.282/2: CD 90-3 B	1990 census of population and housing. Summary tape file 3B	3CDs			
C 3.282/2: CD 90-3 C	1990 census of population and housing. Summary tape file 3C	2 CDs			
C 3.282/2:V 1-D 00-S 3ST-08	Census 2000. Summary file 3, Census of population and housing	3 CDs			
C 3.282/2-2: 2000	Census 2000. Summary file 4, Census of population and housing	2 CDs			
C 3.282/2-3: 2000	Census 2000. Summary file 2, Census of population and housing	2 CDs			
C 3.282/3:	Census of population and housing (1990). Block statistics	10 CDs			
C 3.282/4:104-2	104th Congress: Congressional Districts of the United States, Summar				
C 3.282/4:105	Congressional districts of the United States: summary tape file 1D, sur	n 1			

C 3.282/4:108	108th Congressional district summary files	1	http://purl.access.gpo.gov/GPO/LPS34176	N?	<b>Y</b> ?	Same links.
C 3.282/4:CD 90-1 D-3 D-104	Congressional Districts of the United States, Summary Tape File 1D, S	ι 1				
C 3.282/5:105	Congressional district atlas					
C 3.282: 990	1990 census of population and housing. Summary tape file 1A	17 CDs				
C 3.282: 990-1 C	1990 census of population and housing. Summary tape file 1C	1				
C 3.282: CD 90-1B-PR	1990 census of population and housing. Summary tape file 1B	1				
C 3.282:CD 90-1 D-3 D	Census of population and housing (1990). Congressional districts of the	e 1				
C 3.284:CD 90-MIG-	1990 census of population and housing. County-to-county migration flo	2				
C 3.285: P/2000	Census 2000 public use microdata sample (PUMS)	1	http://www.census.gov/support/PUMSdata.ht	<u>ml</u> N?	<b>Y</b> ?	Same links.
C 3.285:CD 90-PUMSA	1990 census of population and housing. Public use microdata samples.	14 CDs				
C 3.285:CD 90-PUMSB	1990 census of population and housing. Public use microdata samples.	1 2				
C 3.286: CD 90 SSTF	1990 census of population and housing. Subject summary tape file	35				
C 3.294:	Zip code business patterns	1994-01 (8 CD	s)			
C 3.297:	The American community survey	1996-98 (3 CD	s http://purl.access.gpo.gov/GPO/LPS1258	N	Y	Same links.
C 3.301:6	LandView 6 on DVD: a viewer for EPA, Census Bureau, USGS data a	n 1	http://purl.access.gpo.gov/GPO/LPS44157	N	N	Same links.
C 3.301:L 23	LandView IV: the Federal geographic data viewer	1				
C 3.301:L 23/2	LandView 5: a viewer for EPA, Census Bureau, and USGS data and m	a 1				
C 55.216/45:900-98/v.1-2	US hourly precipitation data	1				
C 55.281/2:977-91	Global daily summary: temperature and precipitation	1				
C 55.281/2-2:	Arctic and Antarctic sea ice data	1				
C 55.281/2-2:B 88/V.1-2/CD	C-MAN and Buoy Reports and Summarized Elements	v.1-2 (1CD)				
C 55.281/2-2:C 61/CD/	Climate atlas of the United States	2000 & 2002	http://purl.access.gpo.gov/GPO/LPS37818	N	N	Same linke.
C 55.281/2-2:EN 3/CD	Engineering weather data	1	http://purl.access.gpo.gov/GPO/LPS7081	Y PI	OF N	Same links.
C 55.281/2-2:En 8/CD/PROTO	National environmental watch: prototype	1994				
C 55.281/2-2:G 51/2/CD	1961-1990 Global climate normals	1				
C 55.281/2-2:IM 1	Technical documentation with imagery and digital data	1				
C 55.281/2-2:IM 1/2/CD	NOAA KLM user's guide	1				
C 55.281/2-2:M 56/	MMR-1990 Meteorology Data	v.1-12				
C 55.281/2-2:R 11/	Radiosonde data of North America	v.1-4				
C 55.281/2-2:SA 8/CD	ISCCP, central archive, catalog of data and products	1				
C 55.281/2-2:SN 6/V.1-3/CD	United States snow climatology	v.1-3				
C 55.281/2-2:T 75/CD	Global tropical/extratropical cyclone climatic atlas	1				
C 55.281/2-3:V.1/994	U.S. Divisional and Station Climatic Data and Normals, Volume 1, De	e 1				
C 55.281/2-4:	Cooperative summary of the day	25 CD's V.1-21	+			
C 55.281/2-5:	NOAA weather charts	v.1-4 (28 CDs	)			
C 55.281/2-6:	NOAA weather charts. Chart series B, Initial analysis and forecast char	1 4 CDs				
C 55.281/2-7:	NOAA weather charts. Chart series C, Tropical strip/precipitation and					
	<del>-</del>					

C 55.297:C 61/ C 55.297:OC 2/2/ C 55.297:OC 2/V.2/CD C 55.297:OC 2/v.3/CD C 55.297:OD 3 C 55.297:T 24/ C 55.297:T 24/2/ C 55.297:T 24/3/	Climatic atlas of the Barents Sea, 1998 World ocean atlas 1998. Figures / prepared by the Ocean Climate Labor Biological atlas of the Arctic seas 2000: plankton of the Barents and Ka Hydrochemical atlas of the Sea of Okhotsk 2001 ODINAFRICA World ocean atlas 1998 World ocean atlas 1998 figures Atlas of temperature-salinity frequency distributions, North Atlantic Oc	1 1 1 1 v. 1-3 3 CDs 2 CDs	http://www.nodc.noaa.gov/OC5/WOA98F/woahttp://purl.access.gpo.gov/GPO/LPS9661http://purl.access.gpo.gov/GPO/LPS19634	f' N N N	N Y	Same links. Same links. Same links.
C 55.297:w 89/2001/	World ocean atlas 2001	v.1-3	http://purl.access.gpo.gov/GPO/LPS56270	N	N	Same link.
C 55.297:Z 7/	Zooplankton of the Arctic Seas 2002	1				
C 55.32/8	Coastal GeoTools: proceedings of the biennial Coastal GeoTools Cor	2001	http://purl.access.gpo.gov/GPO/LPS21887	N	N	Same link.
C 55.402:AE 8/5/	Aeronautical Charting Data SAMPLER II	1				
C 55.421/5:	Tide & tidal current tables	96-97 & 19	999			
C 55.54: B 44	Benthic habitats of Puerto Rico and the U.S. Virgin Islands	1	http://purl.access.gpo.gov/GPO/LPS56273	N	<b>Y</b> ?	Same link.
C 55.54: B 44/2	Benthic habitats of the main Hawaiian Islands	1	http://biogeo.nos.noaa.gov/products/hawaii%5F	<u>c</u> N	<b>Y</b> ?	Same link.
C 55.54: B 52/	A biogeographic assessment off north/central California	1	http://purl.access.gpo.gov/GPO/LPS49631	N	<b>Y</b> ?	Same link.
C 55.54: C 58/	Coastal Zone 01	1				
C 55.54: EC 7	Ecological characterization of Otter Island, South Carolina	1				
C 55.54: EC 7/2/CD	Kachemak Bay ecological characterization	1				
C 55.54:AS 3/	Characterization of the Ashepoo-Combahee-Edisto (ACE) Basin, South	1				
C 55.54:AV 5/	Preflight, understanding current capabilities, user requirements and imp16	DVD-RO	Ms			
C 55.54:B 35/	Topographic LIDAR	1				
C 55.54:B 48	Southern California Bight, Natural Resource Damage Assessment, Expe	1				
C 55.54:C 63	C-CAP: changes in land cover in the Columbia River Estuary: 1989-19	1				
C 55.54:C 63/2	C-CAP, Coastal Change Analysis Program: changes in land cover in the	1				
C 55.54:C 63/4/	South Carolina's coast: a remote sensing perspective	1				
C 55.54:C 73/	Community vulnerability assessment tool	1	http://purl.access.gpo.gov/GPO/LPS3892	N	N	Same link.
C 55.54:D 26/	Welcome to the World Ocean Circulation Experiment (WOCE) data cd	13 CDs				
C 55.54:D 65	Guidance documents for natural resource damage assessment under the	1	http://purl.access.gpo.gov/GPO/LPS55585	N&Y	<b>Y</b> ?	Same link.
C 55.54:D26/2	WOCE Global Data/WOCE International Project Office	15 CDs				
C 55.54:EX 7	Ocean explorer	1	http://oceanexplorer.noaa.gov	N	?	Same link.
C 55.54:F 52/CD	Time series of global monthly vegetation cover from NOAA/AVHRR (	1	Subsample (1985 data): http://purl.access.gpo.g	<u>c</u> N	N	Same link.
C 55.54:G 29/	Geologic hazard photos CD-ROM	v. 1-3				

C 55.54:G 51/2/CD	Global AVHRR-derived land climatology	1				
C 55.54:G 51/3/CD	Global ecosystems database. Disc B	1				
C 55.54:G 51/4/	Prototype data for GLOBE	v. 1-3	http://purl.access.gpo.gov/GPO/LPS6698	N	N	Same link. Is r
C 55.54:G 51/CD	Global Precipitation Climatology Project	1				
C 55.54:H 33/	Alabama coastal hazards assessment	1				
C 55.54:H 81/	Hourly United States weather observations 1990-1995	1				
C 55.54:IN 8/	Integrated surface hourly weather observations	v. 1-24				
C 55.54:M 27/	Magnetic anomaly data in the former Soviet Union	1				
C 55.54:M 28/	Using remote sensing to address coastal management issues	1				
C 55.54:M 32	ESI atlases. South Carolina	1				
C 55.54:M 32/2/ESI/TX	ESI atlases. Upper Texas coast	1				
C 55.54:M 32/3/ESI/FL/SOUTH	ESI atlases. South Florida	1				
C 55.54:M 32/4/ESI/FL/WEST/PT.1	ESI atlases. West Peninsular Florida. part 1	1				
C 55.54:M 44	The Maury collection	1				
C 55.54:OC 2/CD	World ocean database	98, 2001 (13 0	CDs)			
C 55.54:P 27/CD	NOAA/NASA Pathfinder climate data	1				
C 55.54:R 35/CD	Rhode Island habitat restoration site selection tools	1				
C 55.54:R 67/CD	Characterization of the Rookery Bay National Estuarine Research Research	eı 1				
C 55.54:SA 5F/CD	C-CAP, Coastal Change Analysis Program	1				
C 55.54:SE 1/CD	SeaView [electronic resource]: satellite imagery of the southeastern U	1				
C 55.54:SO 8/CD	Northern Puget Sound ecological characterization	1				
C 55.54:T 22	Coastal remote sensing: new technologies for coastal mapping	1				
C 55.54:T 24/CD	Probabilities of temperature extremes in the U.S.A.	1				
C 55.54:V 52/	Time series of global monthly vegetation cover from NOAA/AVHRR	( 1	Subsample (1985 data): http://purl.access.gpc	<u>).gc</u> N	N	Same link.
C 55.54:W 37/	International surface weather observations, 1982-1997	v.1-5				

C 59.11/5-2: National income and product accounts of the United States This link dead. )s, covers 1929- <a href="http://www.bea.doc.gov/bea/pubs.htm">http://www.bea.doc.gov/bea/pubs.htm</a> N Y REIS: regional economic information system 9-2001, 1969-2002 C 59.24: C 59.25: SPI: state personal income 929-2003 (8 CDs) Fixed assets and consumer durable goods in the United States, 1925-200 C 59.26:F 58/CD Gross product by industry for the United States and states: gross product originating for ...: gross state product for .. C 59.26:G 91/CD/977-98 C 59.27:925-97 Fixed reproducible tangible wealth of the United States, 1925-97

C 61.34/3: U.S. global trade outlook/ U.S. Department of Commerce, International 995-2000 (1 CD)

C 63.25/2:	Export administration regulations (EAR)	2002-04 (9 CDs http://purl.access.gpo.gov/GPO/LPS5135		Same link.
C: 3.279:	TIGER/Line	121 CDs		
C55.287/63:	Periodical publications	3 CDs		
C55.297:B88/	NOAA Environmental buoy data/National Oceanographic Data Center	r 7 CDs		
C59.11/1	Survey of current business	76 & Survey 92-2000		
D 1.7/1:	Department of Defense telephone directory	199-98 (9 CDs)		
D 1.95/2:	Defense acquisition deskbook	est Two issues (http://purl.access.gpo.gov/GPO/LPS1506	N N	Same link.
D 1.95:C 18/CD	Military careers: a guide to military occupations and selected military	ci 1		
D 1.95:C 73/C999/D	Common criteria for information technology security evaluation	1		
D 1.95:C 73/CD	Commercial product evaluations	1		
D 1.95:J 66/CD	Joint Union List of Periodicals (JULIP)	1		
D 1.95:L 82/CD	The Advanced Logistics Project: interactive CD	1		
D 1.95:SCI 2/	Defense science and technology strategy and plans	2		
D 1.95:ST 2/CD	Making standardization decisions	1		
D 1.95:W 84/CD	Women in the U.S. Armed Forces	1		
D 101.129/6:AR 5/BENEFI./CD	AMEDD sales. Benefits	1		
D 101.129/6:AR 5/FEATUR./CD	AMEDD sales. Features	1		
D 101.129/6:AR 5/LOCAT	AMEDD sales. Locations	4		
D 101.129/6:AS 8/CD	Breathing freely: an interactive program for patients with asthma	1		
D 101.129/6:B 19/CD	Understanding cultural landmines in the Balkans: how the land and its	h 1		
D 101.129/6:B 43/2/	RA features & benefits	4		
D 101.2:D 71/3x CD	Domestic Preparedness Training Program: instructor guide	1		
D 5.12/3:1/1	Department of Defense Dictionary of Military and Associated Terms,	D 1		
D 5.21:	Joint electronic library: approved joint publications, selected service po	ul 1 (2003-1)		
D 5.22:D 5.22:C 76/CD	World War II inter-allied conferences	1		
D 5.22:P 96/CD	Publications of the Joint History Office	2002		
D 5.358:	Vector map level 0 (VMAP0)	6 CDs		
D 5.402:G 51/3	Challenges of the global century: report of the Project on Globalizatio		Y PDF N	Same link.
D 7.41/2:	FormFlow automated forms: automated forms / Defense Logistics A			
D 7.41:	DLAPS: Defense Logistics Agency publishing system	1991 #1		
D 101.129:995	United States Army Materiel Command, AMC CD-ROM Publications			
D 101.129/6:D 44/	DEP/DTP	ersion 3.1 & 3 version 5.0		
D 101.129/6:D 83/CD	Army logistics process rock drill	1		
D 101.129/6:L 64	Army linguist: your tool for Army linguist recruiting and application p	or 1		
D 101.129/6:L 82/CD	Revolution in military logistics	1		
D 101.129/6:M 46/C 1	Basic course in occupational medicine	1		
D 101.129/3:995/1/TEST	Military Traffic Management Command Publications, February 1995	1		

D 101.129/4:995	Department of the Army, Electronic Forms, May 1995	1				
D 101.129/6:OP 7/CD	Special options	1				
D 101.129/6:OP 7/999/CD	Special options	1				
D 101.129/6:R 25/CD	RWS electronic reference guide	1				
D 101.129/6:T 68/CD	Training opportunities	1				
D 101.129/6:T 68/999/CD	Training opportunities	1				
D 101.129/16:L 61/	USAREC electronic library	2001-2003	http://purl.access.gpo.gov/GPO/LPS20777	N	N	Same link.
D 101.16/3	Consolidated publication of component lists	1997				
D 101.22:25-30/	Army electronic library	2003 (4 CDs)				
D 103.128:993	NEPA/BRAC93: National Environment Policy Act statutes, guidance,	, a 1				
D 103.2;D 366/2 cd	Delta Wetlands Project: final environmental impact statement	1				
D 103.43:1110-1-8/	Construction equipment ownership and operating expense schedule	1999, 2001	http://purl.access.gpo.gov/GPO/LPS4023	N	N	No link in ANI
D 103.135:P 96/	NDC publications and U.S. waterway data CD	V.4-5, 8-9				
D 103.135:W 29/CD/	National inventory of dams	1995-96				
D 104.36:D 65/	US Army medical doctrine publications	V. 1-5				
D 110.13:H 62/CD	Invasion, intervention, "intervasion": a concise history of the U.S. Arm	ny 1				
D 114.21:SP 1/2004/CD	The United States Army and the war with Spain	1				
D 114.21:K 84/V.1-3/2002/CD	The United States Army and the Korean War	3 CDs (2002)	)			
D 114.21:K 84/V.1-4/CD	The United States Army and the Korean War	4 CDs (2000)				
D 114.21:W 19/V.1-3/CD	The United States Army in World War I	3 CDs (1998)				
D 114.21:W 19/V.1-3/CD/2001	The United States Army in World War I	3 CDs (2001)	)			
D 114.21:W 19/2/V.1-4/SET.2/CD	The United States Army and World War II. Set 2, The Asiatic-Pacific	tł 4 CDs (2002)	)			
D 114.21:W 19/2/V.1-3/SET 3/CD	The United States Army and World War II: an overview	3 CDs (2003)				

ANTPAC record says current and past issues are available from a drop-down menu at http://purl.acce ss.gpo.gov/GP O/LPS12187. This is not the same link as the one in this document.

D 201.40:B86	Highlights of the Department of the Navy biennial budget	1998-99	http://navweb.secnav.navy.mil/	<b>Y</b> ?	YN?	
D 201.40:C 42/CD	The NAVEDTRA 130A series manuals	1				
D 201.40:AT 6/CD	U.S. Navy, Marine Climatic Atlas of the World, including Mediterranea	1				
D 201.40:F 47/	C5 G Files	v. 1-11				
D 201.40:F 62/	Fleet recreation: directives, regulations, & instructions	`2 CDs				
D 201.40:H 62	Global historical fields	ver.1.0, 1994				
D 201.40:M 56/CD	International station meteorological climate summary	ver.3.0, 1995				
D 201.40:M 56/996/CD	International station meteorological climate summary	ver.4.0, 1996				
D 201.40:T 68/CD	CANTRAC: catalog of Navy training courses	1996				
D 201.40:T 68/997/CD	CANTRAC: catalog of Navy training courses	1997				
D 201.40:T 68/2/DEMO/CD	Shipboard Training Education Advancement Morale	1				
D 203.34:SA 8	Basic satellite imagery interpretation	1				
D 203.34:W 37/CD	Master Weather Library, Message Library & Station Library, Septembe	1				
D 206.24:H 34	Operational medicine 2001: health care in military settings	1				
D 206.24:P 75/CD	Envenomations and poisonous reference / Interactive Multimedia Depar	1				
D 207.217:EL 2/MOD.1-24/CD	Navy electricity and electronics training series (NEETS). modules 1 thro	1				
D 207.217:T 68/V.1/	Navy advancement center TRAMANs and NRTCs: Volume 1	2 CDs				
D 207.310:IN 7/	COMNAVRESFOR, COMNAVAIRESFOR, COMNAVSURFRESFO	Jan-99	http://www.navres.navy.mil/navresfor/n01a5%	<u>δ</u> <b>F</b> N	N	Link to "most c
D 208.109:	Catalog / United States Naval Academy	2001-2002	http://purl.access.gpo.gov/GPO/LPS24893	?	N	Same link.
D 212.16:	Hazardous material control & management: HMC&M Hazardous material	97, 2002 disc	1-4			
D 214.13:K 84/11/CD	Marines in the Korean War commemorative series / produced by the Hi	1				

D 214.32:	Marine Corps publications electronic library	2003/04		
D 214.34:D 65/CD	Marine Corps doctrinal publications	1		
D 214.34:F 46/CD	Fixing how the Marine Corps gets to the fight	1		
D 214.34:P 96/CD	Marine Corps warfighting publications and Marine Corps reference pul	b 1		
D214.34:T68/CD	Marine Corps planning process computer-based training course	1		
D 216.11:SH 6/PACK./998/CD/	ShipCLIP 3.4c CD-ROM databases	19 CDs		
D 216.11:SH 6/T-AE	ShipCLIP, ver. 3.4b (test): T-AE ships	2		
D 216.11:SH 6/T-AFS	ShipCLIP, ver. 3.4b (test): T-AFS 1 and T-AFS 8 classes	2		
D 216.11:SH 6/T-AO	ShipCLIP, ver. 3.4b (test): T-AO class	3		
D 216.11:SH 6/T-ATF	ShipCLIP, ver. 3.4b (test): T-ATF ships	1		
D 221.18:AV 5/CD	United States naval aviation, 1910-1995	1		
D 221.18:D 56/	Dictionary of American naval aviation squadrons	Vol.1-2		
D 301.82/7:W 72/2/CD	Active Air Force wings as of 1 October 1995; USAF active flying, spa	κ 1		
D 301.116/:	Air Force electronic publications library: AFEPL	1-5 2002 (10 CI http://purl.access.gpo.gov/GPO/LPS2824	N Y	Same link.
D 301.116/3:	Air Education and Training Command electronic publishing library (Al	F 1996-97		
D 301.118:AI 7/CD	Interactive courseware	1		
D 301.118:D 34/CD	DEARAS / produced by Air Force Legal Information Services	1		
D 301.118:EN 3/	Comprehensive engine management system	1		
D 301.118:L 61/CD/	Computer-based training library of air traffic control training programs	1996 & 1997		
D 301.118:M 56/CD	Methods & procedures TOs	1		
D 301.118:P 87/SUM./CD	USAF Scientific Advisory Board, New World Vistas, Air and Space Po	o 1		
D 301.118:R 15/CYCLE 2/CD	Project Ranch Hand II: U.S. Air Force health study 1985 followup, cyc	:1 1		
D 301.118:R 15/CYCLE 3/CD	Air Force Health Study 1987 followup, cycle 3 / Project Ranch Hand II	I 1		
D 301.118:R 15/CYCLE 4/CD	Air Force Health Study 1992 followup, cycle 4 / Project Ranch Hand II	I 1		
D 301.118:R 15/CYCLE 5/CD	Air Force Health Study 1997 followup, cycle 5 / Project Ranch Hand II	I 1		
D 301.118/2:J 6 ANU 2 A	Interactive courseware	31 CDs		
D 301.118/2:J 6 AQU 2 A 071-000	Exportable ATLAS seven-level course	1		
D 301.118/2:T 28	Test generator & course critique	1		
E 1.68/2:0250 D/SUPP	Supplement to the Draft environmental impact statement for a geologic	2 1		
E 1.68/2:0539	Yucca Mountain science and engineering report: technical information	n 1		
E 1.111:EN 2/2/CD	Energy and water for sustainable living: a compendium of energy and v	http://purl.access.gpo.gov/GPO/LPS22379	Y PDF N	Same link.
E 1.111:EN 8/CD	The Office of Environmental Management technical reports: a bibliographic	a 1 <a href="http://purl.access.gpo.gov/GPO/LPS3026">http://purl.access.gpo.gov/GPO/LPS3026</a>	Y PDF N	Same link.
E 1.111:G 21	GASIS: the Department of Energy's Gas Information System / Strategi	ic 1		
E 1.111:G 83/CD/	Voluntary reporting of greenhouse gases	996-2003 (7 CD ftp://ftp.eia.doe.gov/pub/oiaf/1605/cdrom	Both N	Updated link in
E 1.111:G 83/2	Greater Green River Basin Production Improvement Project: final repo	http://purl.access.gpo.gov/GPO/LPS55274	Y?? N	Same link.
E 1.111:G 94 M/CD	Proceedings of the Gulf of Mexico Hydrates R&D Planning Workshop	1 <u>http://purl.access.gpo.gov/GPO/LPS14782</u>	Y N	Same link.
E 1.111:H 99	Hybrid fuel cell: technology overview	1		

E 1.111:P 56/991-1995/CD	Photovoltaics 1991-1995: technical documents published 1991 through	4 CDs				
E 1.111:P 56/CD	Photovoltaics 1996-1997, Technical Documents	1				
E 1.111:P 76/CD	Pollution prevention/waste minimization users guide for environmental	1	http://purl.access.gpo.gov/GPO/LPS1743	N	N	Same link.
E 1.111:R 92/CD	Russian drilling technology studies	1				
E 1.111:SCI 2	Report to Congress on the U.S. Department of Energy's Environmental	1				
E 1.111:SO 4/CD/	SECA workshop proceedings	1	http://purl.access.gpo.gov/GPO/LPS32991	N	N	Same link.
E 1.111:SO 8/	Southern Appalachian Man and The Biosphere, SAMAB, Vol. 1-5	5 CDs				
E 1.138:998	1998 reports / Office of Industrial Technologies; prepared for the Offic	1				
E 1.68/2:0540/CD	Yucca Mountain preliminary site suitability evaluation	1				
E 3.60: 6/4/Disc.1-2	Energy infoDisc	2 CDs	http://www.eia.doe.gov/	N?	<b>Y</b> ?	Same link.
E 1.8:F 95/2/2002	Fuel cell handbook	1				
ED 1.1/3-2:994-95	The National Education Goals Report, 1994-95	1				
ED 1.83:F 26/CD	Fathers' involvement in children's learning: tool kit	1				
ED 1.83:L 46	The Reading Leadership academy guidebook: grades K-3	1				
ED 1.83:L 78	Loan arranger consolidation CD	1				
ED 1.83:P 25/CD	Partnership for Family Involvement in Education: presentation material	1				
ED 1.83:P 25/2/CD	Partners for learning: preparing teachers to involve families: teacher &	1				
ED 1.83:P 25/4/CD	Partnership for Family Involvement in Education: tool kit	1				
ED 1.83:ST 9/	Student aid audio guide: student financial assistance	2003-2004	http://purl.access.gpo.gov/GPO/LPS21459	N	N	Same link.
ED 1.134:D 35/DVD	Decennial census 2000 school district tabulation (STP2) data : School E	1	http://www.nces.ed.gov	N	N	Same link.
ED 1.302:P 21/27	100 tips for parents : parent information and resource centers	12 flash card	s			
ED 1.332:SCH 6/2/	Schools and staffing survey, electronic codebook and public use data 9	90-91, 1993-	94			
ED 1.333:	National postsecondary student aid study	986-87, 89-9	90, 92-93, 95-96			
ED 1.334:980-86/CD	High School and Beyond 1980 to 1986	1				
ED 1.334/2:AL 6/CD/	NAEP data on disk: almanac viewer	1994				
ED 1.334/2:AR 7/CD	The NAEP 1997 arts report card: eighth-grade findings from the Nation	1				
ED 1.334/2:B 12/CD	Baccalaureate and beyond longitudinal study second follow-up: B&B:9	1				
ED 1.334/2:B 12/2	Baccalaureate and beyond longitudinal study, B&B:2000/01 DAS, all D	1				
ED 1.334/2:C 43	Early childhood longitudinal study: kindergarten class of 1998-1999, da	1				
ED 1.334/2:C 43/2002/CD	ECLS-K longitudinal kindergarten-first grade public-use: data files and	1				
ED 1.334/2:C 43/2004	ECLS-K third grade public-use data file: data files and electronic codeb	2004				
ED 1.334/2:C 49/	IEA civic education study: CivEd	(one is 2004	Rev.)			
ED 1.334/2:C 73/	Common core of data (CCD): school years through	987-98 (4 CD	O(s)			
ED 1.334/2:D 26/3/CD	1996 national and state summary data tables	1				
ED 1.334/2:ED 8/CD	National Education Longitudinal Study of 1988, Public Use, (CD-ROM1	CD (2 copie	s)			
ED 1.334/2:ED 8/994-2/CD	National Center for Education Statistics, NELS 88, Teachers, Students,	1				
ED 1.334/2:ED 8/988-2000/CD	National Education Longitudinal Study1: 1988-2000 data files and elect	1				

ED 1.334/2:ED 8/996/CD	National Education Longitudinal Study, 1988-94: data files and electror	1				
ED 1.334/2:ED 8/988-94/2002/CD	National Education Longitudinal Study: 1988-94 data files and electron	1				
ED 1.334/2:ED 8/999/CD	National Education Longitudinal Study, 1988-94: data files and electror	1				
ED 1.334/2:ED 8/2002/CD	Education longitudinal study: 2002 data files and electronic codebook s	1				
ED 1.334/2:F 11/CD	1993 national study of postsecondary faculty: public use faculty and ins	1				
ED 1.334/2:F 11/99/CD	National study of postsecondary faculty: NSOPF:99	1				
ED 1.334/2:H 53/2/CD	National Center for Education Statistics, High School & Beyond Fourth	1				
ED 1.334/2:M 42/CD	Video examples from the TIMSS Videotape Classroom Study: eighth gi	1				
ED 1.334/2:M 42/2/CD	Teacher change: improving K-12 mathematics	1	http://purl.access.gpo.gov/GPO/LPS3204	N	N	Same link.
ED 1.334/2:M 42/5/CD	1995 Third International Mathematics and Science Study data, user's gu	1				
ED 1.334/2:P 84/CD	Beginning postsecondary students longitudinal study second followup I	1				
ED 1.334/2:P 84/2000/CD	Beginning postsecondary students longitudinal study first followup DA'	1				
ED 1.334/2:P 84/2003/CD	Beginning postsecondary students longitudinal study second follow-up:	1	http://purl.access.gpo.gov/GPO/LPS56267	N	N	Same link.
ED 1.334/2:SCH 6/CD	Public-use data: SASS, 1987-88, 1990-91, 1993-94; TFS, 1988-89, 199	1				
ED 1.334/2:SCH 6/2/CD	Private school online directory	1				
ED 1.334/2:SCH 6/4/CD	SSOCS 2000 public-use data files, user's manual, and detailed data doci	1				
ED 1.334/2:ST 2/	EDsearch: education statistics on disk	2 copies) & 1	996 ed.			
ED 1.334/2:SU 7/CD	1991 survey of recent college graduates: public release file	1	http://purl.access.gpo.gov/GPO/LPS55748	N	N	Same link.
ED 1.334/4:	Integrated postsecondary education data system: IPEDS	1990-96				
ED 1.334/5:	National household education surveys data files and electronic codebool	991, 93, 95, 9	96			
ED 1.340/3:	ENC: a collection of curriculum standards and frameworks for mathema.	1 1996-v.3 19	998			
EP 1.2:B 81/2/2001	Road map to understanding innovative technology options for brownfie	1	http://purl.access.gpo.gov/GPO/LPS17051	Y PD	FΝ	See comments.
EP 1.2:OZ 7/17/CD	Ozone monitoring, mapping, and public outreach: delivering real-time $\boldsymbol{\varepsilon}$	1	http://purl.access.gpo.gov/GPO/LPS4113	Y PD	FN	Same link.
EP 1.2:QU 1	The QTRACER program for tracer-breakthrough curve analysis for kara	1				
EP 1.21/11:	EPA national publications catalog	2003	http://purl.access.gpo.gov/GPO/LPS586	N	Y	Same link.
EP 1.8:P 27	PATCH, a program to assist in tracking critical habitat	1				
EP 1.8:SE 4	Self-audit & inspection guide for facilities conducting cleaning, prepara	1				
EP 1.104:AQ 3/CD	Aquatox for Windows: a modular fate and effects model for aquatic eco	1				
EP 1.104:AS 8/CD	Asthma speaker's kit CD-ROM	1	http://purl.access.gpo.gov/GPO/LPS54580	N	Y	Same link.
EP1.104:B 29	BASINS	1				

EP 1.104:B 35/CD	Time-relevant beach and recreational water quality monitoring and repo	1	http://purl.access.gpo.gov/GPO/LPS35835	Y PDF N	Same link.
EP 1.104:B 96/CD	Reducing school bus idling: the key to a healthier ride	1			
EP 1.104:C 26	The case development process: channeling your resources	1			
EP 1.104: C 42/2	Chemical Emergency Preparedness and Prevention Office library on CI	1			
EP 1.104:C 42/2/2001	CEPPO on CD: a one-stop reference for chemical emergency prepared	1			
EP 1.104:C 42/3/2003	Working group on acutely toxic pesticides: annotated bibliography and	1			
EP 1.104:C 61/CD	Climate change presentation kit / EPA/NASA/NOAA Partnership	1			
EP 1.104:C 61/2000/CD	EPA's state and local climate change outreach kit / EPA State & Local (	1			
EP 1.104:C62	Onsite and clustered (decentralized) wastewater treatment system	1			
EP 1.104:C 63	Coal remining & western alkaline coal mining	1			
EP 1.104:C 68/CD/	A collection of solid waste resources	1998-2001			
EP 1.104:C 73	NPDES compliance inspection manuals	1			
EP 1.104:C 73/2004/CD	NPDES compliance inspection manual	1			
EP 1.104:C 73/DVD	Communities and Environmental laws = communidades y leyes ambien	1			
EP 1.104:C 73/2	Protecting children from exposure to secondhand smoke: community ac	1	http://purl.access.gpo.gov/GPO/LPS55273	N N	Same link.
EP 1.104:C 76/CD	Consumer confidence report writer	1			
EP 1.104:C 82/CD	FRTR cost and performance remediation case studies and related inform	200-2004			
EP 1.104:D 62	Database of sources of environmental releases of dioxin-like compound	1	http://purl.access.gpo.gov/GPO/LPS35397	N N	Same link.
EP 1.104:EM 4/985-96	National Emission Trends CD-ROM viewer	985-96 (2 CE	Os)		
EP 1.104:EM 7	The EMPACT collection	1			
EP 1.104:EN 2/CD	Energy Star Homes marketing toolkit: energy-efficient homes that save	1			
EP 1.104:EN 2/2/CD	Energy Star for homes sales toolkit	1			
EP 1.104:EN 3/CD	Engineering trade-offs program	1			
EP 1.104:EN 8/2/CD	Envirocrimes: Clear and Present Hazards, Version 1.0, May 1998	1			
EP 1.104:EN 8/3/DRAFT	EPA's draft report on the environment & draft report on the environmen	1	http://purl.access.gpo.gov/GPO/LPS35820	Y PDF N	Same link.
EP 1.104:EX 7/CD	Exposure factors handbook (EFH)	1			
EP 1.104:F11/2	Factor finder CD-ROM	1			
EP 1.104:F 45/CD	Field demonstration of permeable reactive barriers to remove dissolved	1			

EP 1.104:F 48/CD	Low pressure membrane filtration for pathogen removal	1			
EP 1.104:G 91/CD	Evaluation of demonstrated and emergin technologies for the treatment a	1			
EP 1.104:H 21	U.S. Environmental Protection Agency's introduction to hard rock minii	1			
EP 1.104:H 75/CD	This place called home: tools for sustainable communities	1			
EP 1.104:IM 1	Library of environmental images	1			
EP 1.104:IN 2/CD	Guide to industrial assessments for pollution prevention and energy effi	1	http://purl.access.gpo.gov/GPO/LPS35398	Y PDF N	Same link.
EP 1.104:IN 2/2/CD	Guide for industrial waste management / U.S. Environmental Protection	1	http://purl.access.gpo.gov/GPO/LPS35836	Y PDF Y	Same link.
EP 1.104:IN 3	Information sources for innovative remediation and site characterization	1			
EP 1.104:IN 4	Estimated per capita water ingestion in the United States: based on data	1			
EP 1.104:IN 6/CD/999	Innovative remediation and site characterization technologies resources	1			
EP 1.104:IN 7/CD	CME training system	1			
EP 1.104:IN 8	Self-paced interactive training for the hazardous organic NESHAP	1	http://purl.access.gpo.gov/GPO/LPS20555	Y PDF N	Same link.
EP 1.104:J 35/CD	Delivering timely water quality information to your community: the Jef	1			
EP 1.104:L 46/CD	Technical lead reports or documents	1			
EP 1.104:L 46/2/CD	Protect your family from lead in your home	1	http://purl.access.gpo.gov/GPO/LPS42168	Y PDF N	Same link.
EP 1.104:L 46/3/CD	Lead-safe yards: developing and implementing a monitoring, assessment	1			
EP 1.104:L 46/4/CD	Developing and implementing a lead dust outreach, monitoring, and edu	1	http://purl.access.gpo.gov/GPO/LPS45921	Y PDF N	Same link.
EP 1 104:1 78	Local limits development guidance	1	Main report http://purl.access.gpo.gov/GPO/I	PS V PDF N	Same link
EP 1.104:L 78 EP 1.104:M 56/VER 5/2004/CD	Local limits development guidance Selected Office of Water methods and guidance	1	Main report http://purl.access.gpo.gov/GPO/L	PS Y PDF N	Same link.
EP 1.104:M 56/VER.5/2004/CD	Selected Office of Water methods and guidance	1 1 1	Main report http://purl.access.gpo.gov/GPO/I	LPS Y PDF N	Same link.
EP 1.104:M 56/VER.5/2004/CD EP 1.104:M 56/2	Selected Office of Water methods and guidance The Metal Finishing Facility Risk Screening Tool (MFFRST)	1 1 1	Main report http://purl.access.gpo.gov/GPO/I	<u>.P\$</u> Y PDF N	Same link.
EP 1.104:M 56/VER.5/2004/CD EP 1.104:M 56/2 EP 1.104:M 56/3/CD	Selected Office of Water methods and guidance The Metal Finishing Facility Risk Screening Tool (MFFRST) Methane emissions from abandoned coal mines in the United States	1 1 1 1	Main report http://purl.access.gpo.gov/GPO/I	<u>.PS</u> Y PDF N	Same link.
EP 1.104:M 56/VER.5/2004/CD EP 1.104:M 56/2 EP 1.104:M 56/3/CD EP 1.104:M 58	Selected Office of Water methods and guidance The Metal Finishing Facility Risk Screening Tool (MFFRST) Methane emissions from abandoned coal mines in the United States Delivering timely water quality information to your community h: the I	1 1 1 1 1	Main report http://purl.access.gpo.gov/GPO/I	<u>.PS</u> Y PDF N	Same link.
EP 1.104:M 56/VER.5/2004/CD EP 1.104:M 56/2 EP 1.104:M 56/3/CD EP 1.104:M 58 EP 1.104:N 73/CD	Selected Office of Water methods and guidance The Metal Finishing Facility Risk Screening Tool (MFFRST) Methane emissions from abandoned coal mines in the United States Delivering timely water quality information to your community h: the I Nonhazardous waste landfill publications	1 1 1 1 1	Main report http://purl.access.gpo.gov/GPO/I	<u>.PS</u> Y PDF N	Same link.
EP 1.104:M 56/VER.5/2004/CD EP 1.104:M 56/2 EP 1.104:M 56/3/CD EP 1.104:M 58 EP 1.104:N 73/CD EP 1.104:OR 3/CD	Selected Office of Water methods and guidance The Metal Finishing Facility Risk Screening Tool (MFFRST) Methane emissions from abandoned coal mines in the United States Delivering timely water quality information to your community h: the I Nonhazardous waste landfill publications An organizational guide to pollution prevention	1 1 1 1 1 1	Main report http://purl.access.gpo.gov/GPO/I	<u>PS</u> Y PDF N	Same link.
EP 1.104:M 56/VER.5/2004/CD EP 1.104:M 56/2 EP 1.104:M 56/3/CD EP 1.104:M 58 EP 1.104:N 73/CD EP 1.104:OR 3/CD EP 1.104:P 26	Selected Office of Water methods and guidance The Metal Finishing Facility Risk Screening Tool (MFFRST) Methane emissions from abandoned coal mines in the United States Delivering timely water quality information to your community h: the I Nonhazardous waste landfill publications An organizational guide to pollution prevention Delivering timely air quality, traffic, and weather information to your co	1 1 1 1 1 1 1	Main report http://purl.access.gpo.gov/GPO/I	LPS Y PDF N	Same link.
EP 1.104:M 56/VER.5/2004/CD EP 1.104:M 56/2 EP 1.104:M 56/3/CD EP 1.104:M 58 EP 1.104:N 73/CD EP 1.104:OR 3/CD EP 1.104:P 26 EP 1.104:P 76/4/2000/CD	Selected Office of Water methods and guidance The Metal Finishing Facility Risk Screening Tool (MFFRST) Methane emissions from abandoned coal mines in the United States Delivering timely water quality information to your community h: the I Nonhazardous waste landfill publications An organizational guide to pollution prevention Delivering timely air quality, traffic, and weather information to your co Proceedings of the twenty-second annual Conference on Analysis of Po	1 1 1 1 1 1 1 1	Main report http://purl.access.gpo.gov/GPO/I	<u>PS</u> Y PDF N	Same link.
EP 1.104:M 56/VER.5/2004/CD EP 1.104:M 56/2 EP 1.104:M 56/3/CD EP 1.104:M 58 EP 1.104:N 73/CD EP 1.104:OR 3/CD EP 1.104:P 26 EP 1.104:P 76/4/2000/CD EP 1.104:P 76/5/CD	Selected Office of Water methods and guidance The Metal Finishing Facility Risk Screening Tool (MFFRST) Methane emissions from abandoned coal mines in the United States Delivering timely water quality information to your community h: the I Nonhazardous waste landfill publications An organizational guide to pollution prevention Delivering timely air quality, traffic, and weather information to your co Proceedings of the twenty-second annual Conference on Analysis of Po US EPA air pollution control: cost manual: air compliance advisor	1 1 1 1 1 1 1 1 1	Main report http://purl.access.gpo.gov/GPO/I	PS Y PDF N	Same link.
EP 1.104:M 56/VER.5/2004/CD EP 1.104:M 56/2 EP 1.104:M 56/3/CD EP 1.104:M 58 EP 1.104:N 73/CD EP 1.104:OR 3/CD EP 1.104:P 26 EP 1.104:P 76/4/2000/CD EP 1.104:P 76/5/CD EP 1.104:P 92/CD	Selected Office of Water methods and guidance The Metal Finishing Facility Risk Screening Tool (MFFRST) Methane emissions from abandoned coal mines in the United States Delivering timely water quality information to your community h: the I Nonhazardous waste landfill publications An organizational guide to pollution prevention Delivering timely air quality, traffic, and weather information to your co Proceedings of the twenty-second annual Conference on Analysis of Po US EPA air pollution control: cost manual: air compliance advisor Prevention and remediation issues in selected industrial sectors	1 1 1 1 1 1 1 1 1	Main report http://purl.access.gpo.gov/GPO/I	PS Y PDF N	Same link.
EP 1.104:M 56/VER.5/2004/CD EP 1.104:M 56/2 EP 1.104:M 56/3/CD EP 1.104:M 58 EP 1.104:N 73/CD EP 1.104:OR 3/CD EP 1.104:P 26 EP 1.104:P 76/4/2000/CD EP 1.104:P 76/5/CD EP 1.104:P 31/CD	Selected Office of Water methods and guidance The Metal Finishing Facility Risk Screening Tool (MFFRST) Methane emissions from abandoned coal mines in the United States Delivering timely water quality information to your community h: the I Nonhazardous waste landfill publications An organizational guide to pollution prevention Delivering timely air quality, traffic, and weather information to your co Proceedings of the twenty-second annual Conference on Analysis of Po US EPA air pollution control: cost manual: air compliance advisor Prevention and remediation issues in selected industrial sectors National Conference on Retrofit Opportunities for Water Resource Prot	1 1 1 1 1 1 1 1 1 1	Main report http://purl.access.gpo.gov/GPO/I	LPS Y PDF N	Same link.
EP 1.104:M 56/VER.5/2004/CD EP 1.104:M 56/2 EP 1.104:M 56/3/CD EP 1.104:M 58 EP 1.104:N 73/CD EP 1.104:OR 3/CD EP 1.104:P 26 EP 1.104:P 76/4/2000/CD EP 1.104:P 76/5/CD EP 1.104:R 31/CD EP 1.104:R 31/CD	Selected Office of Water methods and guidance The Metal Finishing Facility Risk Screening Tool (MFFRST) Methane emissions from abandoned coal mines in the United States Delivering timely water quality information to your community h: the I Nonhazardous waste landfill publications An organizational guide to pollution prevention Delivering timely air quality, traffic, and weather information to your co Proceedings of the twenty-second annual Conference on Analysis of Po US EPA air pollution control: cost manual: air compliance advisor Prevention and remediation issues in selected industrial sectors National Conference on Retrofit Opportunities for Water Resource Prot Let's reduce, reuse, and recycle	1 1 1 1 1 1 1 1 1 1 1	Main report http://purl.access.gpo.gov/GPO/I	PS Y PDF N	Same link.
EP 1.104:M 56/VER.5/2004/CD EP 1.104:M 56/2 EP 1.104:M 56/3/CD EP 1.104:M 58 EP 1.104:N 73/CD EP 1.104:OR 3/CD EP 1.104:P 26 EP 1.104:P 76/4/2000/CD EP 1.104:P 76/5/CD EP 1.104:P 31/CD	Selected Office of Water methods and guidance The Metal Finishing Facility Risk Screening Tool (MFFRST) Methane emissions from abandoned coal mines in the United States Delivering timely water quality information to your community h: the I Nonhazardous waste landfill publications An organizational guide to pollution prevention Delivering timely air quality, traffic, and weather information to your co Proceedings of the twenty-second annual Conference on Analysis of Po US EPA air pollution control: cost manual: air compliance advisor Prevention and remediation issues in selected industrial sectors National Conference on Retrofit Opportunities for Water Resource Prot Let's reduce, reuse, and recycle RMP*Submit	1 1 1 1 1 1 1 1 1 1 1	Main report http://purl.access.gpo.gov/GPO/I	PS Y PDF N	Same link.
EP 1.104:M 56/VER.5/2004/CD EP 1.104:M 56/2 EP 1.104:M 56/3/CD EP 1.104:M 58 EP 1.104:N 73/CD EP 1.104:OR 3/CD EP 1.104:P 26 EP 1.104:P 76/4/2000/CD EP 1.104:P 76/5/CD EP 1.104:R 31/CD EP 1.104:R 31/CD EP 1.104:R 51/CD	Selected Office of Water methods and guidance The Metal Finishing Facility Risk Screening Tool (MFFRST) Methane emissions from abandoned coal mines in the United States Delivering timely water quality information to your community h: the I Nonhazardous waste landfill publications An organizational guide to pollution prevention Delivering timely air quality, traffic, and weather information to your co Proceedings of the twenty-second annual Conference on Analysis of Po US EPA air pollution control: cost manual: air compliance advisor Prevention and remediation issues in selected industrial sectors National Conference on Retrofit Opportunities for Water Resource Prot Let's reduce, reuse, and recycle RMP*Submit Effective risk management of endocrine disrupting chemicals workshop	1 1 1 1 1 1 1 1 1 1 1 1	Main report http://purl.access.gpo.gov/GPO/L http://purl.access.gpo.gov/GPO/LPS56272	PS Y PDF N  N N	Same link.
EP 1.104:M 56/VER.5/2004/CD EP 1.104:M 56/2 EP 1.104:M 56/3/CD EP 1.104:M 58 EP 1.104:N 73/CD EP 1.104:OR 3/CD EP 1.104:P 26 EP 1.104:P 76/4/2000/CD EP 1.104:P 76/5/CD EP 1.104:P 31/CD EP 1.104:R 31/CD EP 1.104:R 31/CD EP 1.104:R 51/CD EP 1.104:R 51/CD EP 1.104:R 51/2/CD EP 1.104:S 08/2	Selected Office of Water methods and guidance The Metal Finishing Facility Risk Screening Tool (MFFRST) Methane emissions from abandoned coal mines in the United States Delivering timely water quality information to your community h: the I Nonhazardous waste landfill publications An organizational guide to pollution prevention Delivering timely air quality, traffic, and weather information to your co Proceedings of the twenty-second annual Conference on Analysis of Po US EPA air pollution control: cost manual: air compliance advisor Prevention and remediation issues in selected industrial sectors National Conference on Retrofit Opportunities for Water Resource Prot Let's reduce, reuse, and recycle RMP*Submit Effective risk management of endocrine disrupting chemicals workshop Annotated bibliography of source water protection materials	1 1 1 1 1 1 1 1 1 1 1 1 1	http://purl.access.gpo.gov/GPO/LPS56272		Same link.
EP 1.104:M 56/VER.5/2004/CD EP 1.104:M 56/2 EP 1.104:M 56/3/CD EP 1.104:M 58 EP 1.104:N 73/CD EP 1.104:OR 3/CD EP 1.104:P 26 EP 1.104:P 76/4/2000/CD EP 1.104:P 76/5/CD EP 1.104:R 31/CD EP 1.104:R 31/CD EP 1.104:R 51/CD EP 1.104:R 51/CD	Selected Office of Water methods and guidance The Metal Finishing Facility Risk Screening Tool (MFFRST) Methane emissions from abandoned coal mines in the United States Delivering timely water quality information to your community h: the I Nonhazardous waste landfill publications An organizational guide to pollution prevention Delivering timely air quality, traffic, and weather information to your co Proceedings of the twenty-second annual Conference on Analysis of Po US EPA air pollution control: cost manual: air compliance advisor Prevention and remediation issues in selected industrial sectors National Conference on Retrofit Opportunities for Water Resource Prot Let's reduce, reuse, and recycle RMP*Submit Effective risk management of endocrine disrupting chemicals workshop	1 1 1 1 1 1 1 1 1 1 1 1 1 1		N N	

EP 1.104:SH 4/CD	EPA SHEMD	1			
EP 1.104:SI 8	Site characterization library Volume 1	1	1 // 1 // CDO// DS55122	W DDE M	0 1: 1
EP 1.104:SM 1/CD	Small drinking water systems handbook: a guide to "packaged" filtration	1	http://purl.access.gpo.gov/GPO/LPS55122	Y PDF N	Same link.
EP 1.104:SM 7/CD	Smoke-free home pledge: planning guide for pledge events	1	http://purl.access.gpo.gov/GPO/LPS51580	N? N	Same link.
EP 1.104:SO 4	The Environmental Protection Agency Office of Solid Waste publicatio	1			
EP 1.104:SO 8	In situ enhanced source removal	1			
EP 1.104:SP 3/CD	The Endangered Species Act and oil spill response: MOA guidance and	1			
EP 1.104:ST 2/CD	Environmental statute review course	1			
EP 1.104:SU 7/2/CD	Introduction to Superfund enforcement	1	1 // 1 // ADDOM DECOME	XXX: 1 XX	0 1' 1
EP 1.104:SU 7/3/	Technology profiles / U.S. Environmental Protection Agency	2003	http://purl.access.gpo.gov/GPO/LPS9936	N Links N	Same link.
EP 1.104:T 16/CD	Water on tap: what you need to know	1	http://www.epa.gov/safewater/wot/pdfs/book%	5 N PDF N	Two ANTPAC
EP 1.104:T 16/2/DVD	Tap into prevention: drinking water information for health care provide	1	http://purl.access.gpo.gov/GPO/LPS59983		
EP 1.104:T 22/CD	EPA clean up technology systems	1			
EP 1.104:T 22/2/	NATO/CCMS pilot study reports	2002			
EP 1.104:T 27/CD	Troubleshooting guide for small ground water systems with hypochlorii	1	http://purl.access.gpo.gov/GPO/LPS29988	N PDF N	Same link.
EP 1.104:T 55/CD	Environmental tobacco smoke: a health hazard to children	1			
EP 1.104:T 61/CD	Environmental curricula handbook: tools in your schools	1			
EP 1.104:T 62/CD	Indoor air quality: tools for schools, training modules 1 & 2	1			
EP 1.104:T 62/2/CD	National Conference on Tools for Urban Water Resource Management	1			
EP 1.104:T 71/CD	ICR treatment study database for MS Access 97	1			
EP 1.104:UR 1	National Conference on Urban Storm Water: Enhancing Programs at the	1	http://purl.access.gpo.gov/GPO/LPS36732	N PDF N	Same link.
EP 1.104:UR 1/2	Urban sprawl modeling, air quality monitoring, and risk communication	1			
EP 1.104:W 29/CD	Drinking water resources: a collection of drinking water reference docu-	1			
EP 1.104:W 29/2/CD	Water supply guidance manual	1			
EP 1.104:W 29/3/CD	Delivering timely water quality information to your community: the Ch	1			
EP 1.104:W 29/4/CD	Onsite and clustered (decentralized) wastewater treatment systems: info	1			
EP 1.104:W 31/7x	Watershed academy web: training in watershed management	1	http://www.epa.gov/watertrain/	N N	Same link.
EP 1.104:W 36	WAVE-saver: water management system	1			
EP 1.104:W 36/2000/CD	WAVE-saver for hotels: water management system	1			
EP 1.104:W 36/2000/EDU	WAVE-saver for educational institutions	1			
EP 1.104:W 36/2000/OFFICE	WAVE-saver for office buildings	1			
EP 1.104:W 39/CD	2004 guidelines for water reuse	1			
EP 1.104:42/CD	Green chemistry expert system	1	http://purl.access.gpo.gov/GPO/LPS2690	na na	Same link.
EP 1.104/2:	EPADOC / Architectural Management and Planning Branch, U.S. Envir	7 CDs			
EP 1.104/4:CD 92-LV 2-	LandView II, Mapping of Selected EPA-Regulated Sites TIGER/Line 1	11 CDs			
EP 1.104/4:CD-TGR 95-LV 3-	LandView III: environmental mapping software	11 CDs			
EP 1.104/5	CERCLIS: Comprehensive Environmental Response, Compensation an	1997- 1998			
	-				

EP 1.109:	Air CHIEF: clearinghouse for information on emission factors	2003-2004			
EP 4.28:B 82	Workshop on: economic tools for sustainable brownfields redevelope	neı 1			
EP 4.28:IB 3/CD	I-BEAM: IAQ Building Education and Assessment Model	1			
EP 4.28:R 11	Breathing easy: what home buyers and sellers should know about rad	on 1			
EP 4.30:	AIRS executive plus	1998-1999 http://purl.access.gpo.gov/GPO/LPS3636	N	na	Same link.
EP 5.22:T 65/	Toxic release inventory	3 CDs			
EP 5.22/2:987-92	Toxic release inventory: Title III, emergency planning and communit	yı 2 CDs			
EP 5.22/2:987-93/PACK/CD	Toxics release inventory, 1987-1993.	2 CDs			
EP 5.22/2:987-94/PACK/CD	Toxics release inventory: Title IIIEmergency Planning and Commu	nit 2 CDs			
EP 5.22/2:987-95/PACK/CD	Toxics release inventory: Title IIIEmergency Planning and Commu				
EP 5.22/2:987-96/PACK/CD	Toxics release inventory: Title IIIEmergency Planning and Commu				
EP 5.22/2:987-97/PACK/CD	Toxics release inventory: Title IIIEmergency Planning and Commu				
EP 5.22/3:	Toxic chemical release inventory: TRI reporting software	1997-2001 http://purl.access.gpo.gov/GPO/LPS3689	N	na	Same link.
EP 5.25:AO 7/CD	AOT425StatPgm: installation files and user documentation	1 http://purl.access.gpo.gov/GPO/LPS26562	2 N	na	Same link.
EP 5.25:L 46/CD	Residential lead-based paint abatement : EPA model worker course	1	_		
EP 5.25:L 46/SPAN./CD	Curso modelo de la EPA para trabajadores de mitigacion de pintura c	on 1			
EP 9.15:C 14/CD/2002	CAMEO / National Safety Council, Oceanic and Atmospheric Admir				
GP 3.8/7:	Monthly catalog of United States government publications	996/97 - 1998/9 http://purl.access.gpo.gov/GPO/LPS844	N	Y	Same link.
GP 3.38:AC 2/CD	GPO Access: interactive training CD-ROM	1			
GP3.38/2:	Federal acquisition regulation (Title 48, CFR)	97-2002 (21 CI http://purl.access.gpo.gov/GPO/LPS3068	N	Y	No link in AN7
GP 3.38:P 96/CD	Make the connection with these PSA ads: federal depository library	1			
GP 3.38:R 11/CD	Make the connection with this PSA radio spot: federal depository libr	rar 1			
GP 3.38/3:	Federal tax products	999/Prelim & Fhttp://purl.access.gpo.gov/GPO/LPS3068	N	Y	Same link.
GS 1.35:P 94	Real property in the new millennium	1			
GS 12.15/2:	U.S. government management policy cd-rom: includes FAR/FIRMR	pli 1998 no.4			
HE 20.3013/2-4:	Biomedical research information	72-1998 (20 CI http://purl.access.gpo.gov/GPO/LPS1687	N	N	Same link.
HE 20.3065:C 33	Cell biology and cancer	1			
HE 20.3065:G 28	Human genetic variation	1			
HE 20.3065:IN 3	Emerging and re-emerging infectious diseases	1			
HE 20.3325:	U.S. renal data system annual data report, researcher's guide, refere	enc 1998-99 http://purl.access.gpo.gov/GPO/LPS2144	N	Y (has	se Same link.
HE 20.3562:	Report on carcinogens: carcinogen profiles	2000 http://purl.access.gpo.gov/GPO/LPS2395	N	N	Same link.
HE 20.3624:	Entrez	3&24 1996 (12 CDs)			
HE 20.3624/3:	UMLS∃ knowledge sources	1997 disk 1-5			
HE 20.6209/4-3:10/	National Health Interview Survey	990-97 (14 CDs http://purl.access.gpo.gov/GPO/LPS45416	N	N	Same link.
HE 20.6209/4-3:10/	National Health Interview Survey. State data files	1990-94 (4 CDs)			
HE 20.6209/4-5:13/	National Hospital Ambulatory Medical Care Survey	eries 13 (19 CDs)			
HE 20.6209/4-7:20/	Birth cohort linked birth/infant death data set	7 CDs These 3 records seem intertwined, some CDs	not cata	loged? Cor	rectly?
		'		0	•

HE 20.6209/4-7:20/ HE 20.6209/4-7:20/ HE 20.6209/4-7:20/	Fetal death data file Perinatal mortality data file Multiple cause-of-death file	1 CD 3 CDs 13 CDs	These 3 records seem intertwined, some CDs n These 3 records seem intertwined, some CDs n		-	•
HE 20.6209/4-8:11/1	National Health and Nutrition Examination Survey, III, 1988-94: public					
HE 20.6209/4-8:11/2 A	National Health and Nutrition Examination Survey III, 1988-94	1				
HE 20.6209/4-9:	National Immunization Survey	2002	http://purl.access.gpo.gov/GPO/LPS47269	N	N	Same link.
HE 20.6209/7-2:13/	National Hospital Discharge Survey	1990, 1994, 19	998			
HE 20.6209/10:23/1	National Survey of Family Growth, Cycle 4, 1990 Telephone Reintervi					
HE 20.6209/10:23/2	National Survey of Family Growth, cycle IV: 1988 and 1990 telephone					
HE 20.6209/10:23/3	National Survey of Family Growth, cycle 5: public use data on CD-RO					
HE 20.6209/11:21/1	The 1991 longitudinal followup to the 1988 National Maternal and Infa					
HE 20.6209/11:21/	•	91,96,98 (8 C	·			
HE 20.6209/12:1	Atlas of United States mortality	1	http://purl.access.gpo.gov/GPO/LPS18445	N	N	Same link.
HE 20.6210	Vital Statistics of the United States	1998 V.1				
HE 20.6231:AG 4/CD	Data warehouse on trends in health and aging	1				
HE 20.6231:H 34	Health, United States, 2002: with Chartbook on trends in the health of A					
HE 20.6231:H 34/2	Health, United States, 2003: with Chartbook on trends in the health of A		http://www.cdc.gov/nchs/hus.htm	N	N	na
HE 20.6231:H 34/2/CD	Health, United States, 2003: with Chartbook on trends in the health of A	1	http://www.cdc.gov/nchs/hus.htm	N	N	na
HE 20.6231:P 96	1997 Joint Meeting Of The Public Health Conference On Records And	1				
HE 20.6232:	National Health Interview Survey. Supplement on aging	1994 ver. 2				
HE 20.6520/3:1-15	Clinical Practice Guidelines, AHCPR	1				
HE 20.7039/2:M 31/CD	NHANES III reference manuals and reports	1				
HE 20.7039/2:M 31/CD/PROCED./DRA	ANHANES III plan and operations procedures manuals CD-ROM: draft	1				
HE 20.7039/2:M 61	Health in the new millennium: making choices, measuring impact	1	http://purl.access.gpo.gov/GPO/LPS33880	N PDI	FN	Same link.
HE 20.7039/3:997	Emerging infectious diseases: global public health communications	1				
HE 20.7041:1	The longitudinal study of aging, 1984-90	1				
HE 20.7042/7:	Publications from the National Center for Health Statistics, featuring H		0-01			
HE 20.7042/7: 1/5	Publications and other products from the National Center for Health Sta	ı 1999				
HE 20.7129:C 42/	NIOSH pocket guide to chemical hazards and other databases	99-2000, 2002	- http://www.cdc.gov/niosh/npg/npg.html	N	Search b	or This link has ch
HE 20.7129:C 86/DISC 1-2/CD	NIOSH criteria documents plus	1				
HE 20.7129:H 33/	NIOSH health hazard evaluations	V.1-2/981-89/	CD			
HE 20.7129:M 97	NIOSH musculoskeletal documents: preventing work-related disorders	1				
HE 20.7129:SA 1/CD	NIOSH safety checklist program for schools and other safety databases	1	http://purl.access.gpo.gov/GPO/LPS41747	N	N	Same link.
HE 20.7129:ST 8/DVD	Working with stress	1	http://purl.access.gpo.gov/GPO/LPS45487	N	N	Same link.
HE 20.7129:W 89/CD	Worker deaths by electrocution	1				
HE 20.7611/3:	Behavioral risk factor surveillance system survey data	1984/95- 1996	5/97			
HE 20.7616:	CDP file	October 2004	no.40			

HE 20.7919:TCE/V.BL/1 HE 22.41/2: HE 22.8/22: HE 22.414/2: HE 23.1210:C 43/CD	National Exposure Registry Trichloreothylene (TCE) Subregistry, TCB: The international classification of diseases, clinical modification HCFA's lawsTitles XI, XVII, XIX; regulationsTitles 42, 45; manuals Medicare unique physician identification number Child abuse & neglect	Baseline #1, 1 4-98, 2001-20 1999 2004 1995				
HE 25.2:C 43/CD	Supervising child protective services caseworkers	1				
HE 25.2:C 43/2/CD	Child protection in families experiencing domestic violence	1	http://purl.access.gpo.gov/GPO/LPS58599	N	N	Same link.
HH 1.2:V 82/2	A vision for change : the story of HUD's transformation	1				
HH 1.114:B 86	OUP, building partnership, building futures	1				
HH 1.114:L 46/CD	Residential lead desktop reference	1				
HH 1.114:M 32/	Research maps (R-Maps)	V.1 & V.3				
I 1.98:Y 8/4/CD	Scoping for the Yosemite Valley plan	1				
I 1.98:Y 8/5/DISC.1-2	Yosemite Valley plan: supplemental environmental impact statement	2 discs				
I 1.114:D 56/996/CD	Dictionary of mining, mineral, and related terms	1				
I 19.1/2:	U.S. Geological Survey yearbook fiscal year	1995	http://yearbook.usgs.gov	N	? Search	This link is dea
I 19.2:W 27/CD	A Topographic Field Trip of Washington, D.C., 1997	1				
I 19.4/2:1178	1998 assessment of undiscovered deposits of gold, silver, copper, lead,	1				
I 19.4/2:1179/CD	Records and history of the United States Geological Survey	1				
I 19.4/2:1181	Open skies aerial photography of selected areas in Central America affe	1				
I 19.16:1623	Catalog of Hawaiian earthquakes, 1823-1959	1	http://purl.access.gpo.gov/GPO/LPS21916	N	N	Same link.
I 19.16:1625-A	1999 resource assessment of selected tertiary coal beds and zones in the	disc 1-2				
I 19.16:1625-B	Geologic assessment of coal in the Colorado Plateau: Arizona, Colorado	disc 1-2				
I 19.16:1625-C	2000 resource assessment of selected coal beds and zones in the Norther	disc 1-2	http://purl.access.gpo.gov/GPO/LPS54436			
I 19.16:1625-D	Resource assessment of the Springfield, Herrin, Danville, and Baker Co	disc 1-2		N	N	Same link.
I 19.16:1628	Regional ground-water evapotranspiration and ground-water budgets, (	1				
I 19.16:1634	Lake Pontchartrain Basin: bottom sediments and related environmental	1	http://purl.access.gpo.gov/GPO/LPS23550	N	Y? - dro	p Same link.
I 19.42/4:97-4268	Distribution of dissolved pesticides and other water quality constituents	1				
I 19.42/4:93-4076	Hydro-climatic data network (HCDN): streamflow data set, 1874-1988	1	71-7	N	N	Same link.
I 19.42/4:99-4000/CD	Lithogeochemical character of near-surface bedrock in the Connecticut,	1	http://water.usgs.gov/pubs/wri/wri994000/index.	N	N	Same link.
I 19.42/4:99-4036	Ground-water and water-chemistry data for the Willamette Basin, Orego	1				
I 19.42/4:99-4120/CD	Data collection at U.S. Geological Survey streamgaging stations	1				
I 19.42/4:99-4188/CD	Spatial ground-water data base in Carson Valley, Douglas County, Neva	1				

I 19.42/4:99-4262	Generalized water-table and water-level data at the U.S. Air Force plant	1				
I 19.42/4:00-4036/CD/2000	Measurement of stream discharge by wading	1				
I 19.42/4:00-4089	A compilation of existing data for aquifer sensitivity and ground-water	1				
I 19.42/4:00-4095	Characterization of rainfall-runoff response and estimation of the effect	1				
I 19.42/4:00-4132/CD	Benthic flux of metals and nutrients into the water column of Lake Coei	1	http://purl.access.gpo.gov/GPO/LPS7104	PDF	N	Same link.
I 19.42/4:00-4221	Water and salt balance of Great Salt Lake, Utah, and simulation of wate	1				
I 19.42/4:00-4254	Historical water-quality data for the High Plains Regional Ground-Wate	1	http://purl.access.gpo.gov/GPO/LPS24834	PDF	N	Same link.
I 19.42/4:00-4257/CD	Stream discharge measurements under ice cover	1				
I 19.42/4:01-4002/CD	Simulation of ground-water flow in the Mojave River basin, California	1	http://purl.access.gpo.gov/GPO/LPS18333	N links	s N	Same link.
I 19.42/4:01-4089 CD	Photogrammetric data set, 1957-2000, and bathymetric measurements for	1	http://purl.access.gpo.gov/GPO/LPS22624	PDF	N	Same link.
I 19.42/4:01-4102/CD	Stream discharge measurements from Cableways	1				
I 19.42/4:03-4002/CD	Levels at streamflow gaging stations	1				
I 19.42/4:03-4070/CD	Organic carbon trends, loads, and yields to the Sacramento-San Joaquin	1	http://purl.access.gpo.gov/GPO/LPS35825	N	N	Same link.
I 19.42/4:03-4123/CD	A summary report of sediment processes in Chesapeake Bay and waters	1	http://purl.access.gpo.gov/GPO/LPS40023	PDF	N	Same link.
I 19.76:03-157	Principal facts for gravity data collected in Wisconsin: a web site and C	1	http://pubs.usgs.gov/of/2003/of03-157	N	N	ANTPAC link i
I 19.76:93-231	Data, software, and applications for education and research in geology,	1				
I 19.76:94-205/CD	U.S. Geological Survey coal quality database	1				
I 19.76:94-255/CD	Southern Lake Michigan Coastal Erosion Study: graphical display and c	1	http://woodshole.er.usgs.gov/data1/CDROM	<u>/</u> N	N	ANTPAC also
I 19.76:94-388/CD	GCIP reference data set (GREDS)	1				
I 19.76:95-727	Watershed boundaries and digital elevation model of Oklahoma derived	1				
I 19.76:96-83	R/V Cape Henlopen, 24-30 May, 1994: CH 94-12 : sidescan sonar surve	2	http://purl.access.gpo.gov/GPO/LPS17836	N	N	Same link.
I 19.76:96-96	Data base for a national mineral-resource assessment of undiscovered de	1				
I 19.76:96-323 & 96-369	Land cover data for central Nebraska, 1991	1				
I 19.76:96-513-B	Significant metalliferous and selected non-metalliferous lode deposits a	1				
I 19.76:97-23/ARCVIEW	Digital Atlas of Oklahoma, ArcView Disc, Open-File Report 97-23, Ap	1				
I 19.76:97-23/TRANS	Digital atlas of Oklahoma	1				
I 19.76:97-264	Satellite imagery of South Florida: December 1989-December 1996	1				
I 19.76:97-267-C	The U.S. Geological Survey in the early 1900s	2				
I 19.76:97-354	Topographic data sets for Texas by river basin	1				
I 19.76:97-463	Ranking of the world's oil and gas provinces by known petroleum volur	1				
I 19.76:97-470 A	Maps showing geology, oil and gas fields and geologic provinces of Afı	1	http://purl.access.gpo.gov/GPO/LPS2699	N	N	Same link.
I 19.76:97-470 A/VER.2	Map showing geology, oil and gas fields, and geologic provinces of Afr	1	http://purl.access.gpo.gov/GPO/LPS2699	N	N	Same link.
I 19.76:97-470-B	Map showing geology, oil and gas fields and geologic provinces of the	1	http://purl.access.gpo.gov/GPO/LPS2882	N	N	Same link.
I 19.76:97-470-B	Map showing geology, oil and gas fields and geologic provinces of the	ver 2	http://purl.access.gpo.gov/GPO/LPS2882	N	N	Same link.
I 19.76:97-470-C	Map showing geology, oil and gas fields and geologic provinces of Sou	1	http://purl.access.gpo.gov/GPO/LPS2700	N	N	Same link.
I 19.76:97-470-C	Map showing geology, oil and gas fields and geologic provinces of Sou	ver 2	http://purl.access.gpo.gov/GPO/LPS2700	N	N	Same link.
I 19.76:97-470-D	Maps showing geology, oil and gas fields, and geologic provinces of So	1	http://purl.access.gpo.gov/GPO/LPS4247	N	N	Same link.

I 19.76:97-470 E	Map showing geology, oil and gas fields and geologic provinces of the	1	http://purl.access.gpo.gov/GPO/LPS2789	N	N	Same link.
I 19.76:97-470 F	Maps showing geology, oil and gas fields and geologic provinces of the	1	http://purl.access.gpo.gov/GPO/LPS2884	N	N	Same link.
I 19.76:97-470-G	Map showing geology, oil and gas fields, and geologic provinces of Irar	1	http://purl.access.gpo.gov/GPO/LPS4246	N	N	Same link.
I 19.76:97-470 H	Digital geologic and geophysical data of Bangladesh	1	http://purl.access.gpo.gov/GPO/LPS52730	N	N	Same link.
I 19.76:97-470-I	Map showing geology, oil and gas fields, and geologic provinces of Eur	1	http://purl.access.gpo.gov/GPO/LPS54613	N	N	Same link.
I 19.76:97-470-K	Map showing geology, oil and gas fields, and geologic provinces of the	1	http://purl.access.gpo.gov/GPO/LPS58165	N	N	Same link.
I 19.76:97-484-E	Livengood GeoExplorer: an interactive geologic database on CD-ROM,	1				
I 19.76:97-521	Geology, mineral and energy resources, Mimbres Resource Area, New	1				
I 19.76:97-540	Atlas of GLORIA sidescan-sonar imagery of the Exclusive Economic Z	1				
I 19.76:97-558	Stream stability and scour assessments at bridges in Massachusetts	2				
I 19.76:98-34/DISC.1-2	The oil and gas resource potential of the Arctic National Wildlife Refug	2				
I 19.76:98-38	Geology, geochemistry, geophysics, mineral occurrences, and mineral r	1				
I 19.76:98-133-A	Geologic map of central (interior) Alaska	1				
I 19.76:98-136	Summary Terrane, Mineral Deposit, and Metallogenic belt maps of the	1				
I 19.76:98-138	Sea floor topographic map and perspective-view imagery of quadrangle	1	http://purl.access.gpo.gov/GPO/LPS21731	N	N	Same link.
I 19.76:98-204	High-resolution marine geologic maps showing sediment distribution or	1				
I 19.76:98-338	Contributions to the gold metallogeny of northern Nevada	1	http://caldera.wr.usgs.gov/OF98-338	N	N	Same wrong lir
I 19.76:98-344	Sea-floor topographic, backscatter, and interpretative maps and bottom	1				_
I 19.76:98-351	Archive of boomer seismic-reflection data collected aboard RV CORLI	2				
I 19.76:98-369	STATPAC archive	1				
I 19.76:98-427	Digital sidescan sonar imagery of the Manches InterioresManches Ext	1				
I 19.76:98-466	Comparative geology and geochemistry of sedimentary-rock-hosted (Ca	1	http://purl.access.gpo.gov/GPO/LPS46349	N	N	Same link.
I 19.76:98-483	Fischer assays of oil-shale drill cores and rotary cuttings from the Picea	1				
I 19.76:98-488	Seismic liquefaction features: examples from paleoseismic investigation	1	http://purl.access.gpo.gov/GPO/LPS2129	N	N	Same link.
I 19.76:98-510	Crosswell seismic tomography at the USGS Fractured Rock Research S	1				
I 19.76:98-591	Non-zero offset vertical seismic profile data recorded using a downhole	1				
I 19.76:98-622	National geochemical atlas: The geochemical landscape of the contermi	1				
I 19.76:98-774	Preliminary digital geologic map database for Honduras	1				
I 19.76:98-797	Time-series photographs of the sea floor in western Massachusetts Bay,	1				
I 19.76:98-801	Construction of digital bathymetry for the Gulf of Maine	1	http://purl.access.gpo.gov/GPO/LPS55429	N	N	Same link.
I 19.76:99-2	Revised stratigraphic and tectonic framework of the Carolina slate belt t	1				
I 19.76:99-7-A	An interpretation of the 1997 Airborne ElectroMagnetic (AEM) survey,	1	http://purl.access.gpo.gov/GPO/LPS52505	N	N	Same link.
I 19.76:99-10	Oculina Bank [electronic resource]: sidescan sonar and sediment data f	1				
I 19.76:99-21	Animations for petroleum systems [electronic resource] : 36 short MPE	1				
I 19.76:99-28	Aeromagnetic surveying in Wisconsin 1997-98 [electronic resource] : d	1				
I 19.76:99-136	A geological and geophysical setting of the gold-silver vein system of L	1	http://purl.access.gpo.gov/GPO/LPS54533	PDF	N	Same link.
I 19.76:99-149	Geology and mineral deposits of the Keweenaw Peninsula, Michigan	1				

I 19.76:99-150	Digital geologic map of Loudoun County, Virginia	1				
I 19.76:99-158	Long Valley Coring Project, 1998: preliminary stratigraphy and images	1	http://purl.access.gpo.gov/GPO/LPS54535	PDF	N	Same link.
I 19.76:99-165	Preliminary publications book 1 from Project on mineral resources, met		http://purl.access.gpo.gov/GPO/LPS54193	PDF	N	Same link.
I 19.76:99-175	Geologic map of Cades Cove and Calderwood quadrangles, Tennessee		http://purl.access.gpo.gov/Or O/Lr 354175	I DI	11	Same mik.
I 19.76:99-307	Archive of seismic-reflection data collected aboard RV CORLISS cruis					
I 19.76:99-342	Geochemical data for environmental studies of mineral deposits at Nabo		http://purl.access.gpo.gov/GPO/LPS54520	PDF	N	Same link.
I 19.76:99-363	•			N	N	Same link.
	Sun-illuminated sea floor topographic maps and perspective-view imag		http://purl.access.gpo.gov/GPO/LPS55271	IN	IN	Same mik.
I 19.76:99-372	Seismic-reflection surveys of the Blake Ridge, R/V Cape Hatteras, 1992		1-44//1	PDF+	N	Same link.
I 19.76:99-376	National coal resource assessment non-proprietary data: location, stratig		http://purl.access.gpo.gov/GPO/LPS54196	PDF+	IN	Same link.
I 19.76:99-396	Bathymetry, sidescan sonar image, surface sediments, and surfical geole		1 // // 1 // CDO // DC10 / CDO	NT	NT	0 1: 1
I 19.76:99-404	Digital aeromagnetic data from the Sandoval-Santa Fe, Belen, and Cocl	1	http://purl.access.gpo.gov/GPO/LPS18683	N	N	Same link.
I 19.76:99-416	Beach structures map series of West-Central Florida	1	http://purl.access.gpo.gov/GPO/LPS10364	N	N	Same link.
I 19.76:99-417	Bathymetry of West-Central Floria	1	http://purl.access.gpo.gov./GPO/LPS2141	N	N	Same link.
I 19.76:99-422	Geographic information systems (GIS) compilation of geophysical, geo		http://purl.access.gpo.gov/GPO/LPS54195	N	N	Same link.
I 19.76:99-426	Results of time-domain electromagnetic soundings in Everglades Nation					
I 19.76:99-430	Public review draft: Digital cartographic standard for geologic map sym		http://purl.access.gpo.gov/GPO/LPS18750	N	N	Same link.
I 19.76:99-439	A marine GIS library for Massachusetts Bay: focusing on disposal sites					
I 19.76:99-449	Seismic reflection results from the GYRE 1997 cruise of the Bryant Car					
I 19.76:99-463	Digital data sets of depth-duration frequency of precipitation for Oklaho	1				
I 19.76:99-502	Alaska aeromagnetic compilation: digital grids and survey data	1	http://purl.access.gpo.gov/GPO/LPS2141	N	N	Same link.
I 19.76:99-527	Aeromagnetic surveying in Wisconsin 1998-99: digital data files	1				
I 19.76:99-546	Digital bedrock geologic map of the Ashland and the northern part of the		http://purl.access.gpo.gov/GPO/LPS54476	N	N	Same link.
I 19.76:99-547	Preliminary digital geologic map of the Penokean (early Proterozoic) co	1	http://purl.access.gpo.gov/GPO/LPS54383	N	N	Same link.
I 19.76:99-557	Digitized aeromagnetic datasets for the conterminous United States, Ha		http://purl.access.gpo.gov/GPO/LPS54515	N	N	Same link.
I 19.76:99-558	Oil and gas plays (1995), federal lands, and land use, land cover of the	1				
I 19.76:99-562	Aerial gamma-ray surveys of the United States, including Alaska	A-M (13 CDs)	)			
I 19.76:99-576	Geochemical data for environmental studies of mercury mines in Nevac	1				
I 19.76:99-586	Archive of Datasonics SIS-1000 CHIRP subbottom data: collected dur	3				
I 19.76:99-589	West Florida shelf: sidescan-sonar and sediment data from shelf-edge h	1				
I 19.76:99-591	Archive of Chirp subbottom data: collected during USGS Cruise MCA	2				
I 19.76:99-952	Archive of Boomer and Sparker subbottom data: collected during USG	3				
I 19.76:00-006	Puerto Rico: marine sediments, terrestrial and seafloor imagery, and tec	1				
I 19.76:00-019	Gulf of Mexico GLORIA sidescan sonar geologic interpretation: arc vie	1				
I 19.76:00-45	Bedrock geologic map of the Hubbard Brook Experimental Forest, Gran		http://purl.access.gpo.gov/GPO/LPS14706	PDF	N	Same link.
I 19.76:00-049	Preliminary stratigraphic database for the subsurface Tertiary and upper					
I 19.76:00-104	Geochemical studies of mines, dumps, and tailings as sources of contain					
I 19.76:00-200	Selected data from fourteen wildcat wells in the National Petroleum Re					

I 19.76:00-224	Geographic information system analysis of topographic change in Phila	1	http://purl.access.gpo.gov/GPO/LPS10452	N	N	Same link.
I 19.76:00-261	Geology of the Mount Le Conte 7.5-minute quadrangle, Great Smoky N	1	http://purl.access.gpo.gov/GPO/LPS57322	N	?	Same link.
I 19.76:00-264	Geologic map of the Potomac River Gorge, Great Falls Park, Virginia, a	1				
I 19.76:00-286	Regional seismic lines reprocessed using post-stack processing technique	1				
I 19.76:00-297	Digital geologic map of the Harpers Ferry National Historical Park	1	http://geology.er.usgs.gov/eespteam/Harpers/	N	N	Same link.
I 19.76:00-298	Databases and spatial data model for mineralized areas, mines, and pros	1				
I 19.76:00-309	Processed thematic mapper satellite imagery for selected areas within th	3	http://purl.access.gpo.gov/GPO/LPS18808	PDF	N	Same link.
I 19.76:00-331	Gamma-ray, magnetic, and topographic data for parts of the Colorado F	1				
I 19.76:00-352	SeaMARC 1A sidescan sonar mosaic, cores and depositional interpretat	1				
I 19.76:00-358	USGS east-coast sediment analysis: procedures, database, and georefere	1				
I 19.76:00-368	Digital archive- Geological report	1				
I 19.76:00-388	A data-base of surface and ground water samples analyzed for deuteriur	1				
I 19.76:00-410	Sea floor maps showing topography, sun-illuminated topographic image	1				
I 19.76:00-415	A Microsoft Windows version of the MARK3 Monte Carlo resource sir	1				
I 19.76:00-425	A history of phosphate mining in southeastern Idaho	1	http://purl.access.gpo.gov/GPO/LPS13348	PDF	N	Same link.
I 19.76:00-427	Photographs of the sea floor of western Massachusetts Bay, offshore of	1	http://purl.access.gpo.gov/GPO/LPS11480	?	?	Same link.
I 19.76:00-429	Hierarchical systems analysis in karst terrains	1				
I 19.76:00-447	Use of InSAR to identify land-surface displacements caused by aquifer-	1	http://purl.access.gpo.gov/GPO/LPS35899	N	N	Same link.
I 19.76:00-460	Reprocessing of multi-channel seismic-reflection data collected in the B	2	http://purl.access.gpo.gov/GPO/LPS18807	N	N	Same link.
I 19.76:00-500	Aeromagnetic surveying in Wisconsin 1996: digital data files	1				
I 19.76:00-502	Digital airborne time domain electromagnetic data from surveys over C	1				
I 19.76:01-21	Precambrian basement map of the northern midcontinent, U.S.A.: a digi	1				
I 19.76:01-023	Fossil mammals of the middle Rio Grande: annotated dataset and biblio	1				
I 19.76:01-041	A laboratory manual for x-ray powder diffraction	1				
I 19.76:01-053	Magnetotelluric and audiomagnetotelluric data collected in Alaska by th	1				
I 19.76:01-55	Evaluation of the location and recency of faulting near prospective surfa	1				
I 19.76:01-66	Benthic habitat and faunal surveys of closed area II, central Georges Ba	1				
I 19.76:01-84	Concentrations for total dissolved solids, arsenic, boron, fluoride, and n	1				
I 19.76:01-89	Benthic flux of dissolved nickel into the water column of South San Fra	1	http://purl.access.gpo.gov/GPO/LPS13375	PDF	N	Same link.
I 19.76:01-104	Coal quality and resources of the former Soviet Union: an ArcView Pro	1				
I 19.76:01-127	Regional seismic lines in West Virginia: a preliminary look at the Rome	1				
I 19.76:01-128	Aerial gamma-ray surveys in Alaska	2				
I 19.76:01-135	Basin-centered gas systems of the U.S.	1				
I 19.76:01-146	A debris avalanche at Forest Falls, San Bernardino County, California,	1	http://purl.access.gpo.gov/GPO/LPS13374	PDF	N	Same link.
I 19.76:01-163	Main shock and aftershock records of the 1999 Izmit & Düzce, Turkey	2	http://purl.access.gpo.gov/GPO/LPS15860	N	N	Same link.
I 19.76:01-179	Continental shelf GIS for the Monterey Bay National Marine Sanctuary	1	http://purl.access.gpo.gov/GPO/LPS14207	N	N	Same link.
I 19.76:01-187-A	Preliminary lithogeochemical map showing near-surface rock types in tl	1				

I 19.76:01-188	Geology of the Chesapeake and Ohio Canal National Historical Park an	2				
I 19.76:01-227	Geologic map database of the Washington DC area, featuring data from	1	http://purl.access.gpo.gov/GPO/LPS46300	N	N	Same link.
I 19.76:01-235	U.S. Geological Survey Coalbed Methane Field Conference: May 9-10,	1				
I 19.76:01-252	Yosemite quadrangle, central Sierra Nevada, California, analytic data	1				
I 19.76:01-261	Dynamic computer model for the metallogenesis and tectonics of the cir	1	http://purl.access.gpo.gov/GPO/LPS53934			
I 19.76:01-272	GIS surface effects archive of underground nuclear detonations conduct	1	http://greenwood.cr.usgs.gov/pub/open-file-repo	N	N	Same link.
I 19.76:01-298	Preliminary digital geologic map of the Appalachian Piedmont and Blue	1	http://purl.access.gpo.gov/GPO/LPS35837			
I 19.76:01-306	Digital archives, Thomas M. Brown's Bighorn Basin maps, the suite of	1				
I 19.76:01-308	Hawaii Beach Monitoring Program	1	http://geopubs.wr.usgs.gov/open-file/of01-308/	N	N	Same link.
I 19.76:01-330	Reprocessing of multi-channel seismic-reflection data collected in the C	2	http://purl.access.gpo.gov/GPO/LPS18805	N	N	Same link.
I 19.76:01-359	Data model and relational database design for the New England Water-1	1	http://purl.access.gpo.gov/GPO/LPS23296	PDF	N	Same link.
I 19.76:01-473	Coalbed gas in Hungary: a preliminary report	1	http://purl.access.gpo.gov/GPO/LPS23548	PDF	N	Same link.
I 19.76:02-25	Digital archive: report upon the Colorado River of the West explored in	1				
I 19.76:02-101	Helicopter electromagnetic data from Everglades National Park and sur	1				
I 19.76:02-117	Aerial magnetic, electromagnetic, and gamma-ray survey, Berrien Cour	1				
I 19.76:02-131	Geology, geochemistry, and geophysics of sedimentary-hosted Au depo	1	http://purl.access.gpo.gov/GPO/LPS23542	N	N	Same link.
I 19.76:02-152	High-resolution Quaternary seismic stratigraphy of the New York Bight	1	http://purl.access.gpo.gov/GPO/LPS53667	N	N	Same link.
I 19.76:02-160	Detailed aerial gamma-ray surveys, Albuquerque Basin, New Mexico	1				
I 19.76:02-190	Occurrence of invertebrates at 38 stream sites in the Mississippi Embay.	1				
I 19.76:02-198	Assessment of undiscovered deposits of gold, silver, copper, lead, and z	1				
I 19.76:02-201	Java programs for using Newmark's method to model slope performanc	1				
I 19.76:02-217	Oceanographic observations in the Hudson Shelf Valley, December 199	1	http://purl.access.gpo.gov/GPO/LPS53666	N	N	Same link.
I 19.76:02-264	Digital geologic map of Sherman quadrangle, north central Texas	1				
I 19.76:02-270	Report upon the extinct vertebrata obtained in New Mexico by parties o	1				
I 19.76:02-301	An Update of Quaternary faults of central and eastern Oregon	1	http://purl.access.gpo.gov/GPO/LPS35832	N	N	Same link.
I 19.76:02-328	The Cascadia subduction zone and related subduction systems: seismic	1	http://purl.access.gpo.gov/GPO/LPS27631	PDF	N	Same link.
I 19.76:02-361	Digital Aeromagnetic Datasets for the Conterminous United States and	1	http://pubs.usgs.gov/of/2002/ofr-02-361	N	N	purl 53655
I 19.76:03-300	A bibliography of selected references to U.S. marine sand and gravel re	1	http://purl.access.gpo.gov/GPO/LPS52654	N	N	Same link.
I 19.76:03-320	Mapping the floor of Lake Mead (Nevada and Arizona)	1				
I 19.76:02-414	Digital data grids for the Magnetic anomaly map of North America	1	http://purl.access.gpo.gov/GPO/LPS53713	N	N	Same link.
I 19.76:02-431	Flood deposits of transported mill tailings in Nevada and Utah	1				
I 19.76:03-001	Surficial sediment data from the Gulf of Maine, Georges Bank, and vici		http://purl.access.gpo.gov/GPO/LPS35833	N	N	Same link.
I 19.76:03-005	Java programs for using Newmark's method and simplified decoupled a ver. 1.	.1 &1.1				
I 19.76:03-56	Audio-magnetotelluric data from the Culpeper Basin of Loudoun, Fauqi	1	http://purl.access.gpo.gov/GPO/LPS39592	N	N	No link in AN7
I 19.76:03-086	Coal-bed methane in Hungar: workshop and field trips, September 14-C	1				
I 19.76:03-147	Wisconsin potential field grids, derivative maps, and tectonic interpretal	1				
I 19.76:03-150	Geophysical surveys of Bear Lake, UtahIdaho, September 2002	1	http://purl.access.gpo.gov/GPO/LPS44490	N	N	Same link.

I 19.76:03-151	GIS surface effects map archive, Nevada Test Site, Nevada	1			
I 19.76:03-152	Geochemical data for stream sediment and surface water samples from	1	http://purl.access.gpo.gov/GPO/LPS50214	PDF	N
I 19.76:03-203	Preliminary publications book 2 from Project on mineral resources, met	1	http://purl.access.gpo.gov/GPO/LPS53300	PDF	N
I 19.76:03-220	Significant metalliferous and selected non-metalliferous lode deposits, $\varepsilon$		http://purl.access.gpo.gov/GPO/LPS53771	PDF	N
I 19.76:03-342	Berrien County, Michigan, June 2003 [electronic resource]: drilling cor				
I 19.76:03-384	Digital archive : previously unpublished expedition sketches by Henry V				
I 19.76:2004-1003	Sidescan sonar imagery and surficial geologic interpretation of the sea f				
I 19.76:2004-1016	Proceedings volume / ICDP-USGS Workshop on Deep Drilling in the C				
I 19.76:2004-1228	Bottom photographs from the Pulley Ridge deep coral reef	1			
I 19.76:2004-1229 A	Digital aeromagnetic data and derivative products from a helicopter sur	1	http://purl.access.gpo.gov/GPO/LPS53497	PDF	N
I 19.76:2004-1229 B	Digital aeromagnetic data and derivative products from a helicopter sur		http://purl.access.gpo.gov/GPO/LPS57934	PDF	N
I 19.80:SI 1	Side-Looking Airborne Radar: Joint Earth Sciences (JES-2)	1	mip in partiaccessing policy in the construction of	121	- '
I 19.120:AE 8/CD	US GeoData, APSRS Aerial Photography Summary Record System, At	1			
I 19.120:AE 8/CD/996	US GeoData, APSRS, Aerial Photography Summary Record System, M				
I 19.120:C 28/CD	US GeoData, Cartographic Catalog, June 1995	1			
I 19.120:C 76/CD	Conterminous U.S. AVHRR, Companion Disc, National Mapping Divis	1			
I 19.120:C 76/PROTO./CD	Conterminous U.S. Land Cover, Characteristics Data Set, Conservation	1			
I 19.120:D 56/area		1-14 (19 CDs	)		
I 19.120:D 56/995.OPTION.	1:2,000,000-Scale Digital Line Graph Data	1	,		
I 19.120:G 25/		5-96, 98-99 (4	CDs)		
I 19.120:L 23/CD	Landsat MSS data catalog	1			
I 19.120:M 69/DISC 1	Mississippi River Shallow Seismic Survey, Disc 1 Of 3, 1997	1			
I 19.120:M 69/DISC 2	Mississippi River Shallow Seismic Survey, Disc 2 Of 3, 1997	1			
I 19.120:M 69/DISC 3	Mississippi River Shallow Seismic Survey, Disc 3 Of 3, 1997	1			
I 19.120:OL 5/CD	Digital orthophoto sample files [electronic resource] : "Olmste[d] Coun	1			
I 19.120:ST 1/CD	Status and trends publications of the Department of the Interior	1			
I 19.120:W 64	Wildlife6.1	1			
I 19.120/2:		1990-95 (2CD:	s)		
I 19.120/3:994/4	Conterminous U.S. AVHRR, Biweekly Composites, National Mapping	1	,		
I 19.120/3:995/1	Conterminous U.S. AVHRR, Biweekly Composites, National Mapping	1			
I 19.120/3:995/2	Conterminous U.S. AVHRR, Biweekly Composites, National Mapping	1			
I 19.120/3:995/3	Conterminous U.S. AVHRR, Biweekly Composites, National Mapping	1			
I 19.120/3:995/4	Conterminous U.S. AVHRR, Biweekly Composites, National Mapping	1			
I 19.120/3:995/5	Conterminous U.S. AVHRR, Biweekly Composites, National Mapping	1			
I 19.120/3:995/6	Conterminous U.S. AVHRR, Biweekly Composites, National Mapping	1			
I 19.120/3:995/7	Conterminous U.S. AVHRR, Biweekly Composites, National Mapping	1			
I 19.120/4:	· · · · · · · · · · · · · · · · · · ·	June 2004 no.:	2		

Same link. Same link. Same link.

Same link. Same link.

I 19.121:1	National Geochemical Data Base: National Uranium Resource Evaluation	1991				
I 19.121:2	Geology of Nevada: a Digital Representation of the 1978 Geologic Mar	1991				
I 19.121:3	A Geologic Map of the Sea Floorn in Western Massachusetts Bay	1992				
I 19.121:5	National Energy Research Seismic Library-Processed Seismic Data for	1992				
I 19.121:6	Statigraphic Nomenclature Databases for the United States, its Possessic	1992				
I 19.121:6/994	Stratigraphic nomenclature databases for the United States, its possessic	1994				
I 19.121:6/996	Stratigraphic Nomenclature Databases for the United States, its Possess	1996				
I 19.121:7	Digitized Strong-Motion Accelerograms of North and Central American	1992				
I 19.121:8	Photographs from the U.S. Geological Survey Photographic Library (Ea	1992				
I 19.121:9	National geophysical data grids: gamma-ray, gravity, magnetic, and top	1993				
I 19.121:10	Modern Average Global Sea-Surface Temperature	1993				
I 19.121:11	Geology of the conterminous United States at 1:2,500,000 scale	1				
I 19.121:11/998	Geology of the conterminous United States at 1:2,500,000 scale: a digital	1	http://purl.access.gpo.gov/GPO/LPS20950	N	N	Same link.
I 19.121:12	Photographs of historical mining operations in Colorado and Utah from	1				
I 19.121:14	National geochronological and natural radioelement data bases	1				
I 19.121:15	CD-ROM atlas of the deepwater parts of the U.S. Exclusive Economic 2	1	http://purl.access.gpo.gov/GPO/LPS22470	N	N	Same link.
I 19.121:16	Deep seismic reflection studies in the Pacific Northwest United States:	1				
I 19.121:17	Geology and mineral and energy resources, Roswell Resource Area, Ne	1				
I 19.121:18-A	National geochemical data base: National Uranium Resource Evaluation	1				
I 19.121:18-B	National geochemical data base	1				
I 19.121:19	Geology and resource assessment of Costa Rica at 1:500,000 scale: a di	1	http://purl.access.gpo.gov/GPO/LPS22469	N	N	Same link.
I 19.121:19/997	Geology and Resource Assessment of Costa Rica at 1:500,000 Scale-etc	1				
I 19.121:20	Mineral resources data system (MRDS)	1	http://www.ed.gov/NCES/pubs/	?	?	Same link.
I 19.121:21/V.	Earth Science Photographs from the U.S. Geological Survey Library, D	V. 1-4				
I 19.121:23	Photoglossary of marine and continental ichnofossils	1				
I 19.121:24	Images of Kilauea East Rift zone eruption, 1983-1993	1				
I 19.121:25	500-MHz ground penetrating radar data collected during an intentional	1				
I 19.121:27	Monthly average polar sea-ice concentration	1	http://purl.access.gpo.gov/GPO/LPS21031	?	?	Same link.
I 19.121:29	The October 17, 1989, Loma Prieta, California, earthquake: selected ph	1	http://purl.access.gpo.gov/GPO/LPS20948	N	N	Same link.
I 19.121:30	1995 national assessment of United States oil and gas resources: results &	t 1996 (rele	esase 2)			
I 19.121:31	Profiles of gamma-ray and magnetic data for aerial surveys over parts o	1				
I 19.121:31/999/DISC.1-3	Profiles of gamma-ray and magnetic data from aerial surveys over the c	3				
I 19.121:32	National energy research seismic libraryPowder River Basin, Montana	2				
I 19.121:33	3-D reservoir characterization of the House Creek oil field, Powder Rive	1	http://purl.access.gpo.gov/GPO/LPS51953	N	N	Same link.
I 19.121:35	Digital map data, text, and graphical images in support of the 1995 nation	1				
I 19.121:36	Tabular data, text, and graphical images in support of the 1995 national	1				
I 19.121:37	Data from selected U.S. Geological Survey national stream water-qualit	2	http://purl.access.gpo.gov/GPO/LPS6883	N	N	Same link.

I 19.121:38	Digital representation of a map showing the thickness and character of (	1	http://purl.access.gpo.gov/GPO/LPS17074	N	Y only	in Same link.
I 19.121:39	Volcanoes of the Wrangell Mountains and Cook Inlet Region, Alaska: se	5 & 2001 (ver.	http://purl.access.gpo.gov/GPO/LPS17941	N	N	Same link.
I 19.121:40	Volcanoes of the Alaska Peninsula and Aleutian Islands: selected photo	1	http://purl.access.gpo.gov/GPO/LPS20947			
I 19.121:41	Great Basin geoscience data base	2				
I 19.121:42	Gravity data of Nevada	1	http://purl.access.gpo.gov/GPO/LPS20941	PDF	N	Same link.
I 19.121:43	Status of the Sierra Nevada: the Sierra Nevada Ecosystem Project	1	http://purl.access.gpo.gov/GPO/LPS17481	PDF	N	Same link.
I 19.121:44	Global geoscience transect 8: Quebec-Maine-Gulf of Maine transect, so	1				
I 19.121:46	Geology and mineral resource assessment of the Venezuelan Guayana S	1	http://purl.access.gpo.gov/GPO/LPS20945	?	N	Same link.
I 19.121:47	National geochemical data base: PLUTO geochemical data base for the	1				
I 19.121:50	Teaching earth science	1				
I 19.121:52	U.S. Geological Survey mineral databases, MRDS and MAS/MILS	2				
I 19.121:53	The mineral economy of Brazil = Economia mineral do Brasil	1				
I 19.121:54	Thermal maturity of sedimentary rocks in Alaska, digital resources	1	http://purl.access.gpo.gov/GPO/LPS20944	PDF	N	Same link.
I 19.121:55	Sea-floor images and data from multibeam surveys in San Francisco Ba	1	http://purl.access.gpo.gov/GPO/LPS3541	N	Y, in or	deSame link.
I 19.121:56	Aeromagnetic, gravity anomaly, and derivative maps of the Craig and $\Gamma$	1				
I 19.121:57	Stratigraphic framework of Lower and Upper Cretaceous rocks in centra	1	http://purl.access.gpo.gov/GPO/LPS583541	PDF	N	This link doesn
I 19.121:058	Geologic and geophysical characterization studies of Yucca Mountain, 1	1	http://purl.access.gpo.gov/GPO/LPS20952	PDF	N	Same link.
I 19.121:59	Organic geochemistry data of Alaska	1	http://purl.access.gpo.gov/GPO/LPS20953	*	N	Same link.
I 19.121:60	U.S. Geological Survey World Petroleum Assessment 2000 : description	4 CDs				
I 19.121:61	Año Nuevo to Santa Cruz, California: a photographic tour of the coastli	1	http://purl.access.gpo.gov/GPO/LPS5682	N	N	Same link.
I 19.121:62	Global GIS database	A-D (4 CDs)				
I 19.121:63	The Putumayo-Oriente-Maranon Province of Columbia, Ecuador, and P	1	http://purl.access.gpo.gov/GPO/LPS20957	PDF	N	Same link.
I 19.121:064	USGS mineral deposit models	1				
I 19.121:65	Montana geoenvironmental explorer	1				
I 19.121:66	Assessment of the alluvial sediments in the Big Thompson River Valley	1	http://purl.access.gpo.gov/GPO/LPS20959	PDF	N	Same link.
I 19.121:67	Geologic studies of deep natural gas resources	1	http://purl.access.gpo.gov/GPO/LPS20961	<b>PDFs</b>	N	Same link.
I 19.121:68	Coastal vulnerability to sea-level rise: a preliminary database for the U.	1	http://purl.access.gpo.gov/GPO/LPS20943	PDFs	N	Same link.
I 19.121:69-A	Petroleum systems and assessment of the South Florida Basin	1				
I 19.121:69-B	Petroleum systems and geologic assessment of oil and gas in the Uinta-l	1	http://purl.access.gpo.gov/GPO/LPS48289	PDF	N	Same link.
I 19.121:69-C	Total petroleum system and assessment of coalbed gas in the Powder Ri	1				
I 19.121:69-D	Facies analysis and sequence stratigraphic framework of Upper Campar	1				
I 19.121:70	Hydrogeochemical investigations of some historic mining areas in the w	1				
I 19.121:71	Surficial geologic maps along the riparian zone of the Animas River and	1				
I 19.121:72	2000 multibeam sonar survey of Crater Lake, Oregon: data, GIS, image	1				
I 19.121:73	Hydrogeochemical investigations of historic mining districts, central we	1	http://greenwood.cr.usgs.gov/pub/dds/dds-073/	PDF	N	Same link.*
I 19.121:75	National Petroleum ReserveAlaska (NPRA) core images and well data	4				
I 19.121:76	Hazpac: an interactive map of Pacific Rim natural hazards, population,	1	http://purl.access.gpo.gov/GPO/LPS53794	?	?	Same link.

I 19.121:77	Alaska coal geology, resources, and coalbed methane potential	1				
I 19.121:79	Coastal erosion and wetland change in Louisiana, selected USGS produ	1				
I 19.121:80	Selected images of the Pu'u 'O'-o-K-upaianaha eruption, 1983-1997	1	http://purl.access.gpo.gov/GPO/LPS37436	PDF*	N	Same link.
I 19.121:91	Depth to the Juan De Fuca slab beneath the Cascadia subduction margir	1	http://purl.access.gpo.gov/GPO/LPS56957	PDF	N	Same link.
I 19.124/5:06081	DOQ, Digital Orthophoto Quadrangle Data, San Mateo County, CA, FI	1				
I 19.128:C 17	U.S. Geological Survey, DRG, Digital Raster Graphic Data, Capital Cit	1				
I 19.128:32114	Yuma, AZ and Tinajas Altas Mountains, AZ: El Centro, CA: 32114, di	1				
I 19.128:32115/32116	El Centro, CA and El Cajon, CA: El Centro, CA and San Diego, CA: 3	1				
I 19.128:32117/32118	San Diego and San Clemente Island, CA [electronic resource]: San Die	1				
I 19.128:33115	Eagle Mountains, CA and Salton Sea, CA: Salton Sea, CA: 33115, digi	1				
I 19.128:33116	Palm Springs, CA: Santa Ana, CA: 33116, digital raster graphic data	1				
I 19.128:33117	Santa Ana, CA: Santa Ana, CA: 33117, digital raster graphic data	1				
I 19.128:34118	Lancaster, CA: Los Angeles, CA: 37118, digital raster graphic data	1				
I 19.128:36115	Indian Springs, NV and Las Vegas, NV: Las Vegas, NV: 36115, digital	1				
I 19.128:39119	Reno, NV and Carson City, NV: Reno, NV: 39119, digital raster graph	1				
I 19.128:41119	Vya, NV and High Rock Canyon, NV [electronic resource]: Vya, NV:	1				
I 19.128/2:2-	FDSN earthquake digital data	V.2 - V.5				
I 28.37/6:970-90	Statistical Compendium, U.S. Bureau of Mines, August 1994	1				
I 28.37/7:	· · · · · · · · · · · · · · · · · · ·	94-1996 (5 C	Ds)			
I 28.151:12-95/CD	Spatial data extracted from the Minerals Availability System	1995	,			
I 28.151:17 95/CD	Economic Analysis Tools for the Minerals Industry, SP 17-95, December	1				
I 28.151:96-2/CD	Indices to U.S. Bureau of Mines mineral resources records	1				
I 29.3/4-2:1/1-18/1	Park science [electronic resource] : integrating research and resource ma	2				
I 29.79/3:R 47/DRAFT/CD	Rio Grande Wild and Scenic River: draft general management plan/env	1				
I 29.79/3:SE 6/3/V.1-2/DRAFT/CD	Sequoia and Kings Canyon national parks and middle and south forks o	1				
I 29.79/6:C 85/2/DRAFT/CD	Craters of the Moon National Monument and Preserve, Idaho: draft mar	1	http://purl.access.gpo.gov/GPO/LPS49457	PDF	N	Same link.
I 29.88/3:C 12/2/CD	Comprehensive management and use plan, final environmental impact s	1				
I 49.2:C 28/2/	National Fish Strain Registry, Catfish	1				
I 49.6/2:F 52/8/PACK/	National fish strain registry, trout	1				
I 49.6/2:F 52/9/CD	National fish strain registry, paddlefish & sturgeon	1				
I 49.98/4:	National survey of fishing, hunting, and wildlife-associated recreation	1996				
I 49.108:H 11/2/CD/	Final draft environmental impact statement, and habitat conservation pla	1				
I 49.108:H 11/2/CD/FINAL/	Final draft environmental impact statement, and habitat conservation pla	2				
I 49.108:B 87	Draft recovery plan for the bull trout and proposed critical habitat	1	http://purl.access.gpo.gov/GPO/LPS56269	PDF	N	Same link.
I 49.108:L 72/	Final comprehensive conservation plan and environmental impact stater	1				
I 49.108:N 63/CD	Nisqually National Wildlife Refuge: draft comprehensive conservation	1	http://purl.access.gpo.gov/GPO/LPS26342	<b>PDFs</b>	N	Same link.
I 49.108:SP 3	Multi-species recovery plan for the threatened and endangered species c	vol. 1-2	http://purl.access.gpo.gov/GPO/LPS545	<b>PDFs</b>	N	Same link.
			<del>-</del>			

I 49.108:SP 3/2/CD	South Florida multi-species recovery plan: a species plan, an ecosystem	1	http://purl.access.gpo.gov/GPO/LPS545	PDFs	N	Same link.
I 49.108:W 27/CD	Western Washington Office 2000 accomplishments report	1				
I 49.108:W 27/2/CD	Final draft environmental impact statement, and habitat conservation pla	Nov. 2002				
I 19.210:2002-0009/CD	The brown tree snake on Guam: a comprehensive information source	1	http://purl.access.gpo.gov/GPO/LPS24879	HTMI	. N	Same link
I 19.212/10:G 29/	A Gap analysis of Georgia	4 CDs	http://purl.access.gpo.gov/GPO/LPS48063			
I 19.212/17:2003/	A Gap Analysis of Kentucky [electronic resource] : July 2003 final repo	3 CDs				
I 19.212/20:M 20	A Gap analysis of the land cover in Maryland, Delaware, and New Jerse	1	http://purl.access.gpo.gov/GPO/LPS53872	Misc.	http://	purl.access.gpo.gov
I 19.212/24:M 69 I/DISC.1-2	A Gap analysis of Mississippi: November 2003 final report	2				
I 19.212/41:2002/	A GAP analysis of South Dakota, SD-GAP: June 2002 final report and	5 CDs				
I 19.212/47:W 27/	A Gap analysis of Washington: September 1997 final report	2 CDs	http://purl.access.gpo.gov/GPO/LPS48088	N	N	Same link.
I 19.212/43:	A Gap analysis of Texas: December 2003 final report	2003 (5CDs)				
I 19.212/52:2004/DISC.1-2	A Gap analysis of Southern New England	2 CDs				
I 27.81:R 52	Vanishing river: landscapes and lives of the lower Verde Valley: the L	1				
I 49.108:W 29/CD	Waterfowl management handbook	1				
I 53.57:AL 1 B	General Land Office automated records project. Alabama: pre-1908 pate	1				
I 53.57:AR 4 K/998	General Land Office automated records project. Arkansas	1				
I 53.57:F 66	General Land Office, Automated Records Project, Pre-1908 Homestead	1				
I 53.57:F 66/2	General Land Office automated records project. Florida	1				
I 53.57:L 93	General Land Office, Automated Records Project, Pre-1908 Homestead	1				
I 53.57:M 58	General Land Office, Automated Records Project, Pre-1908 Homestead	1				
I 53.57:M 66	General Land Office, Automated Records Project, Pre-1908 Homestead	1				
I 53.57:M 69	General Land Office automated records project. Mississippi: pre-1908 p	1				
I 53.57:OH 3	General Land Office Automated Records Project, Ohio, March 1996	1				
I 53.57:W 75	General Land Office, Automated Records Project Pre-1-908 Homestead	1				
I 53.58:M 46	Measuring & monitoring plant populations	1				
I 53.63	The wildlife investigator series	Vol. 1				
I 72.19	PAAS reporter handbook	1				
IA 1.32	Infobase: MOA, manual of operations and administration	1996, 1998				
IA 1.32/2:ED 8/CD	U.S. academic explorer: a guide to higher education in the United States	1				
ITC 1.10/4	Harmonized tariff schedule of the United States	2002-2004				
J 1.14/7-8:	Crime in the United States	1995-2002	http://www.fbi.gov/ucr/ucr.htm	PDF e	v N	Antpac has PU
J 1.14/23:D 71	Domestic violence by police officers: a compilation of papers submitted	1				
J 1.14/23:F 76	Handbook of Forensic Services	1	http://purl.access.gpo.gov/GPO/LPS20135	PDF	N	Same link.
J 28.31:C41	Emergency responder chemical and biological equipment guides and da	1				
J 28.31:D 44/	DNA Grantees' Workshop	2002				
J 28.31:SCH 1	Conflict resolution for school personnel: an interactive school safety tra	2				
J 28.31:T 68	Español for law enforcement: an interactive training tool	1				
	-					

J 28.31/2:	National Criminal Justice Reference Service document data base [electrl 994	l-96 (5 CDs	s)			
J 28.31/2:	National Criminal Justice Reference Service abstracts database 1997	7-98 (2CDs	) http://purl.access.gpo.gov/GPO/LPS523	?	<b>Y</b> ?	Same link.
J 29.9/6-2:	Sourcebook of criminal justice statistics 19	994-2002	http://purl.access.gpo.gov/GPO/LPS3909	PDF e	v Y*	Antpac has two
J 29.11/13-2:	National corrections reporting program 1996	6, 1998-200	( http://sun3.lib.uci.edu/%7Edtsang/ssdacd.htm	?	?	Antpac has this
J 29.14/3	Bureau of Justice Statistics publications collection as of December 31	2003				
J 29.29:C83	The State Court Processing Statistics (SCPS) program, 1990-98 / BJS	1				
J 29.30:	Federal justice statistics program 95-2	2001 (14 CI	Os)			
J 32.23:J 98/	Juvenile offenders and victims, national report	1999	http://purl.access.gpo.gov/GPO/LPS6190	?	Y	Same link
JU 10.25:M 58	United States vs Microsoft	May-99				
JU 13.18:B 22	The Federal rules of bankruptcy procedure: computer-assisted instructic	2000				
L 1.89:W 57/CD	Whistleblower Library and Judges' Benchbooks on Alien Labor Certific O	Oct. 1994				
L 2.3/4-4:	Occupational outlook handbook 992-2	-2005 (7CD	(s)			
L 2.134:	Office of Employment and Unemployment Statistics	1				
LC 1.30/8-2:	Accessions list, Eastern and Southern Africa. Serial supplement 1992	2-96 95/96;	; 97/98			
LC 19.24:	CD BLND 197-2	2002 (20CE	Os)			
L 35.6/5:	OSHA: Occupational Safety & Health Administration: OSHA laws and	1				
L 35.26:	OSHA CD-ROM	1				
L 37.25:OC 1/CD	O*NET 98: keeping pace with today's changing workplace	1	http://purl.access.gpo.gov/GPO/LPS4232	N	Y	Same link.
L 41.8:P94/CD	Program manual for the High School/High Tech program: providing ca	1				
LC 1.54:P 84/CD	French posters from World War I: a checklist	1				
NAS 1.2:SP 1/62/CD	STS-107 tribute	1				
NAS 1.21:531	Photographic survey of the LDEF mission	1	http://purl.access.gpo.gov/GPO/LPS18094	PDF	N	Same link.
NAS 1.21:4219	From engineering science to big science: the NACA and NASA Collies	1	http://purl.access.gpo.gov/GPO/LPS26647	PDF*	N	Same link.
NAS 1.21:2001-4225	Shuttle-Mir = [Mir-shattl]: the U.S. and Russia share history's highest s	1				
NAS 1.86:AP 4/V.1-2/CD	Apollo: NASA PPMI "lessons learned"	2				
NAS 1.86:AP 4/2/CD	Remembering Apollo 11: the 30th anniversary data archive CD-ROM,	1	http://purl.access.gpo.gov/GPO/LPS49344	HTMI	N	Same link.
NAS 1.86:AP 4/2/2004/CD	Remembering Apollo 11: the 35th anniversary data archive CD-ROM	1				
NAS 1.86:AS 8/	Selected astronomical catalogs v.4	rel. 1 & 2				
NAS 1.86:B 64/	The BOREAS information system: Boreal ecosystem-atmosphere study C	CD 1-12				
NAS 1.86:C 61/v.1-4/CD	Climatology interdisciplinary data collection (CIDC): monthly means or	4 CDs				
NAS 1.86:C 73/v.1-2/CD	Compton Observatory surveying the universe with EGRET 1991-1996	2 CDs				
NAS 1.86:C 76/	CCSDS recommendations and reports / Consultative Committee for Spa7-98	3, 2000 (4 C	http://www.ccsds.org/ccsds_document_access.	<mark>ht</mark> PDF, (	es N	This link doesn
NAS 1.86:D 48/CD	Detector Development Laboratory interactive tour	1				
NAS 1.86:EA 7/CD	Welcome to the EOSDIS data sampler	1				
NAS 1.86:EA 7/2/CD	EOS science plan: the state of science in the EOS program	1	http://purl.access.gpo.gov/GPO/LPS3170	PDF	N	Same link.
NAS 1.86:EA 7/3	Welcome to NASA's Earth Science Enterprise: educational CD-ROM	1				
NAS 1.86:EA 7/3/2000/CD	Welcome to NASA's Earth Science Enterprise: educational CD-ROM	1				

NAS 1.86:EA 7/4/CD	EOSDIS terra data sampler #1: western U.S. wildfires 2000	1			
NAS 1.86:EA 7/5/CD	Welcome to NASA's Earth Science Enterprise	1			
NAS 1.86:EC 4/CD	Imagers: interactive multimedia adventures for grade school education	ι 1	http://purl.access.gpo.gov/GPO/LPS15834	HTML N	Same link.
NAS 1.86:ED 8/CD	SIR-C education program: pre-launch CD-ROM	1			
NAS 1.86:G 29/CD	Geomorphology from space: a global overview of regional landforms	1	http://purl.access.gpo.gov/GPO/LPS3828	HTML N	Same link.
NAS 1.86:G 51/2/	Pacific exploratory mission in the north western Pacific phase A & B:	P 2			
NAS 1.86:G 51/CD	Pacific exploratory mission in the tropical Pacific phase A (PEM-tropi	c 1			
NAS 1.86:G 51/3/CD	Transport & atmospheric chemistry near the equator-Atlantic	1			
NAS 1.86:G 78/CD	GRACE: interactive CD-ROM	1			
NAS 1.86:H 99/2001/CD	Earth Observing-1 Hyperion & Advanced Land Imager (ALI) Data Us	se 1			
NAS 1.86:IM 1/CD	The first forty years: a collection of selected images	1			
NAS 1.86:IN 8/DISK 1-2/CD	International course: remote sensing of the Earth's environment from	Γε 2			
NAS 1.86:M 27/CD	Magnetospheric constellation	1			
NAS 1.86:M 72/CD	Introductory MODIS multidisciplinary data set (MMDS)	1	http://purl.access.gpo.gov/GPO/LPS5729	<u>7</u> ? ?	Same link.
NAS 1.86:M 75/CD	The Asian monsooon and data assimilation	1			
NAS 1.86:M 91/DVD	Multisensor fire observations	1			
NAS 1.86:OC 2/CD	Visit to an ocean planet	1			
NAS 1.86:P 69	Welcome to the planets	1			
NAS 1.86:P 94/CD	Program tasks and bibliography for FY 1999	1			
NAS 1.86:R 28/CD	Remote sensing tutorial online handbook	1	http://purl.access.gpo.gov/GPO/LPS5125	HTML N	Same link.
NAS 1.86:R 43/CD/	Proceedings of the Annual NRO-OSL/GSFC-ATS Rideshare Confe	re 1999/1st			
NAS 1.86:R 67/	ROSAT x-ray images	V.8			
NAS 1.86:S 04/CD	SORCE [electronic resource] : solar radiation and climate experiment	1			
NAS 1.86:SA 1/CD/	SAFARI 2000: Southern African Regional Science Initiative. vol. 1	v.1 no.1-2			
NAS 1.86:SO 2/V.1-2/CD	Soho: NASA PPMI "leassons learned"	2			
NAS 1.86:SO 2/2/	Proceedings of the annual Software Engineering Workshop	l&24th (1998	& 99)		
NAS 1.86:SP 1	ST-5 PDR, June 19-20, 2001	1			
NAS 1.86:SP 2/CD	Spacelab Accomplishments Forum	1			
NAS 1.86:SP 2/2/CD	The future of space simulation testing in the 21st century	1			
NAS 1.86:ST 8/2/	Stratospheric aerosol and gas experiment II: Sage II	v.1-2			
NAS 1.86:Su7/CD	The dynamic sun: a multimedia presentation on the sun for Windows a	an ver 2.0 & 3.0	)		
NAS 1.86:SU 7/2/CD	Making sun-earth connections	1	http://purl.access.gpo.gov/GPO/LPS9651	HTMLIN	Same link.
NAS 1.86:SU 7/3/CD/	The sun-earth connection: report to the Associate Administrator Office	e · 1	http://purl.access.gpo.gov/GPO/LPS11866	HTML N	Same link.
NAS 1.86:T 22/CD	Techno agent	1			
NAS 1.86:T 27/CD	TERRA: the EOS flagship	2			
NAS 1.86:T 27/2/	Terra MODIS oceans data	V.2 (2 CDs)			
NAS 1.86:T 75/CD	Tropical rainfall measuring mission: monitoring the global tropics for	3 1			

NAS 1.86:UN 3/CD	Imagine the universe!	1	http://imagine.gsfc.nasa.gov/	11 other links li	sted
NAS1.86:UN3/999/CD	Imagine the universe	2			
NAS 1.86:UN 3/2/CD/2001	Exploring the extreme Universe!	1			
NAS 1.86:UN 3/3/CD	"Viewing the violent universe": the Compton Gamma Ray Observatory	y 1			
NAS 1.86:SU 7/2002/CD	The dynamic sun: a multimedia presentation on the sun for Windows a	n 2002			
NAS 1.86/3:	International Solar-Terrestrial Physics Program	41 CDs			
NS 1.38:	Initial reports of the Deep Sea Drilling Project; a project planned by an	ć 2			
NS 1.38/2:	Ocean Drilling Program proceedings. Scientific results	31	http://www-odp.tamu.edu/publications/pubs.htm	n HTML N	Different links.
NS 1.38/2:	Log & core data / ODP	25	http://www.ldeo.columbia.edu/BRG/ODP/ODF	'/ HTML N	Same link.
PE 1.13:SH 2/CD	Sharing promising practices	1			
PM 1.59:AD 2	Addressing and resolving poor performance	1			
PM 1.59:L 47/CD	Leadership guide FY 2005: seminars and programs of the Federal Exec	ci 1			
PM 1.59:M 31/CD	Interactive catalog of products and services	1			
PM 1.59/2:	HRCD	99 & 2002 (30	CDs)		
PR 42.13:AG 4/CD	White House Conference on Aging, May 2-5, 1995: WHCoA CD-RON	M 1			
PR 42.13:C 88	Crossroads, The Future of Entitlements in America, Made With M Ma	c 1			
PR 43.2:SE 1/R 53/ADD./STRUC./CD	Road map for national security: addendum on structure and process an	a 1			
PREX 2.4:A-11/2/	Preparation, submission, and execution of the budget	2002			
PREX 2.8/1:	The budget of the United States Government	996-2006 (110	CI http://purl.access.gpo.gov/GPO/LPS2343	http://wY	Same link.
PREX 2.20:	Catalog of federal domestic assistance	2003	http://purl.access.gpo.gov/GPO/LPS1729	(Web v <sub>1</sub> Y	Same link.
PREX 3.15/2:	The world factbook	5, 1997-98 (3	C http://purl.access.gpo.gov/GPO/LPS552	HTML Y	Same link.
PREX 7.10/3:	FBIS publications / Foreign Broadcast Information Service	#13(1996) - #	26(1999); #28(2000)-#37(02); #40(02); #48(03)-	#51(04)	
PRVP 42:17:G 83/2	Greening the government: a guide to implementing Executive Order 13	3 1			
S 1.2:C 81	A global forum on fighting corruption : safeguarding integrity among j	u 1	http://purl.access.gpo.gov/GPO/LPS3631	PDF N	Same link.
S 1.142/2:	U.S. foreign affairs on CD-ROM: USFAC	1990-98 (7 CD	Os)		
SI 1.49:EA 7	Earthquakes and eruptions	1			
SI 1.49:V 88	Volcanoes of Indonesia	1			
SSA 1.8/4:	Social Security Administration CD-ROM publications	July-Aug. 200	03		
T 1.66:B 64	U.S. savings bonds payroll savings resource guide: your informational				
T 1.66:F 49/CD	Financial Crimes Enforcement Network (FinCEN): interactive CD-RO	N 1			
T 1.66:IN 8	Commission hearings, September 9, 1999 to February 2, 2000	1			
T 1.66:M 74/PACK/	What's new about your money?: it's safer, smarter, more secure	1	http://purl.access.gpo.gov/GPO/LPS46679	http://purl.acces	s.gpo.gov/GPO/L
T 12.19:EX 1/	Examiner's library	2003/Jan			
T 12.19:F 49	Survey of financial activities and attitudes: public use file codebook	1	http://purl.access.gpo.gov/GPO/LPS54583	PDF N	Same link.
T 22.2/15:9512/CD	Internal revenue manual Pilot Ver.1 & 2	(2CDs)			
T 22.2/15-3:	Internal revenue manual (DOS version)	97-2002 (11 C	•		
T 22.44/2: 1466/	Small Business Tax Education Program	1996-98 (3 CD	Os)		

T 22.44/2:26757x	The small business resource guide 2001: what you need to know about	ut 1		
T 22.51/4:	Federal tax forms	1993-96 (5 CDs http://www.irs.ustreas.gov/plain/cover.html	? ?	This link doesn
T 22.51/4:	Federal tax products	)97-2000 (7 CD http://purl.access.gpo.gov/GPO/LPS3068		
T 22.51/4:	Tax products CD-ROM	2001-04 (5 CDs http://purl.access.gpo.gov/GPO/LPS3068		
T 22.69:EL 2	Everything you've ever wanted to know about EFTPS: for business and	nd 1		
T 22.69:R 44/CD	Taxpayer rights & alternative dispute resolution: CD-ROM 2001	1		
T 22.69:T 19	Intro to federal taxes for small business/self-employed	1		
T 22.69:T 19/2	Tax talk today highlights	1		
T 22.69:V 81	A virtual small business workshop: small business and self-employed,	, v 1		
T 63.130:G 82/CD	Green book 2000	1 http://purl.access.gpo.gov/GPO/LPS4942	HTML Y	Same link.
T 63.217:2000	BondPro: U.S. Savings Bond pricing system	1		
TD 1.56:AT 6/	National transportation atlas databases: NTAD	1995 & 2000		
TD 1.56:D 26	Transportation data sampler	1		
TD 1.56:N 21	Nationwide personal transportation survey 1983 and 1990	1		
TD 1.56:T 67/996	Traffic safety CD-ROM, 1996	1		
TD 1.56:W 31	United States waterway data: a compilation of waterway databases, re	epc 1		
TD 1.56:W 31/996	United States waterway data CD-ROM	1		
TD 1.56/2:BTS-CD-02-	1990 Census Transportation Planning Package, Bureau of Transportation	io 1		
TD 1.56/3:988-93/ASCII	Traffic safety data, 1988-1993: a compilation of traffic safety reports a	an 1		
TD 1.56/3:988-93/SAS	Traffic Safety Data: 1988-1993, SAS	1		
TD 1.56/5:	TIGER/Line	994-95 (12 CDs)		
TD 2.73:C 74/CD	Concrete pavement design details & construction practices	1		
TD 2.73:C 76/CD	HMA construction overlay design: course no. 13132: instructor's guid	de 1		
TD 2.73:D 83/CD	Physician's guide to assessing and counseling older drivers	1		
TD 2.73: P27	Pavement preservation: selecting pavements for prevention maintenan	nce 1		
TD 2.73:P 27/2	HMA pavement evaluation and rehabilitation	1		
TD 2.73:T 68/	The National Highway Institute transportation training resources catalogue	loş 2002		
TD 4.76:EL 2/	Electronic document system	1999/1		
TD 4.76:L 61/CD	Air Traffic Publications Library	1		
TD 4.213:	Encyclopedia of medical program data	1995/1 & 1996/4		
TD 5.67:N 22/STUD./INSTR./CD	United States Coast Guard Auxiliary: specialty course on CD-ROM	1		
TD 5.67:SE 1/CD	United States Coast Guard seamanship study aid CD-ROM	1		
TD 8.2:SCH 6/9/CD	School bus driver	1		
TD 8.27/3:	Traffic safety materials catalog	2003-2004 <a href="http://purl.access.gpo.gov/GPO/LPS1595">http://purl.access.gpo.gov/GPO/LPS1595</a>	also use HTMI	and Interactive
TD 8.64:AM 1	Emergency vehicle operator course: ambulance : national standard cur	rri 1		
TD 8.64:B 47	Bicycle safety resource guide	1		
TD 8.64:C 43	Child safety seat manufacturer's instructions 1996-1998	1		

TD 8.64:C 69/	Automotive collision avoidance system field operational test	2000	http://www.nhtsa.dot.gov/people/injury/research	HTML N	Same link.
TD 8.64:D 78	Impaired driving information resource CD	1			
TD 8.64:D 83	Designated driver, safe ride program: community action guide	1			
TD 8.64:D 84/CD	Put the brakes on the next drunk driver: alcohol screening and brief into	e 1			
TD 8.64:L 44	Resource guide on laws related to pedestrian and bicycle safety: a com-	p 1	http://purl.access.gpo.gov/GPO/LPS54437	? N?	Same link.
TD 8.64:P 34/SPAN./ENG	Seguridad para peatones, ciclistas y autobuses escolares [electronic rese	o 1			
TD 8.64:SP 3	Speed management resources	1			
TD 8.64:T 67	The Traffic safety box	1			
TD 12.17:AT 6	NTAD 2000: a collection of geospatial data for use in GIS-based applications of the collection of geospatial data for use in GIS-based applications.	2001			
TD 12.17:AT 6/2002	NTAD 2002: a collection of geospatial data for use in GIS-based applications of the collection of geospatial data for use in GIS-based applications.				
TD25.O7 O73	Annual report / Orange County Sanitation District, California	2002			
VA 1.95:AC 2/	Annual accountability report	2000	http://purl.access.gpo.gov/GPO/LPS23633	PDF an N	Same link.
VA 1.95:SE 7	Annual reports of the Secretary of Veterans Affairs, 1980-1996	1			
VA 1.95:V 64	Vetpop 2000	1			
XJH:		l (1991)-107th	( http://lcweb2.loc.gov/ammem/amlaw/lwhj.html	http://pi Y	Purl links in Al
Y 1.1/3:	Appropriations, budget estimates, etc.	h V.1-2, 105th			
Y 1.2/5-2:	United States code	1998 & 2002			
Y 3.OC 1:10-2/	Administrative Law Judge and Commission decisions from	/98-2003(17C	Lhttp://purl.access.gpo.gov/GPO/LPS2926	HTML Y	Same link, plus
Y 3.C 76/3:29/C 62/CD	Final report on electric clothes dryers and lint ignition characteristics	2003	http://purl.access.gpo.gov/GPO/LPS36563	PDF N	Same link.
Y 3.ET 3:16/	The ethics CD: a collection of Federal executive branch ethics laws, ex	€)01-2002 (2 C	Ds)		
Y 3.L 61:15/T 76/CD	Trust and terror: new demands for crisis information dissemination and	l 1	http://purl.access.gpo.gov/GPO/LPS56268	PDF N	Same link.
Y 3.T 22/2:2 L 52/V.1-5/CD	OTA legacy	5 CDs			
Y 3.2:G 14	The National Gambling Impact Study Commission: final report	2 CDs	http://www.ngisc.gov/reports/fullrpt.html	http://pi N	Same purl link.
Y 3.2:N 21 X	National security for the 21st century	1			
Y 3.N 88:10/0980/	Nuclear regulatory legislation	v.1/2:no.5 199	9		
Y 3.N 88:61/F 95/CD	Reexamination of spent fuel shipment risk estimates	Mar-00			
Y 3.N 88:61/R 29/CD	Final report of NRC AP600 research conducted at Oregon State Univer	s Aug-99			
Y 3.P 38/2:13/SE 2/CD	A predictable, secure pension for life	1	http://purl.access.gpo.gov/GPO/LPS2508	PDF N	Same link.
Y 3.2:T 67/C 31	The U.S. trade deficit: causes, consequences, and recommendations fo	r 1	http://purl.access.gpo.gov/GPO/LPS10859	PDF N	Same link.
Y 4.C 73/8:T 55/CD/	Additional documents relating to the committee's hearing on the propos	s 44 CDs	http://www.house.gov/commerce/TobaccoDocs/	/docume1 http://p	url.access.gpo.gov
Y 4.C 73/8:105-P/	Documents relating to the committee's hearing on the proposed tobacco	) 1	http://www.house.gov/commerce/TobaccoDocs/	docume http://p	url.access.gpo.gov
Y 4.IN 8/16:R 27/13/	Annual report on international religious freedom	2000			<del>-</del>
Y 4.W 36:F 98	The future of social security for this generation and the next: hearings f	fi 1			
Y 4.W 36:10-7/994	1994 Green Book, Overview of Entitlement Programs, Committee on V	λ 1			


Web updates courses. Seems to use CDs. Antpac Dates on web vary. Send CD to SRLF

Has a working PURL: http://purl.access.gpo.gov/GPO/LPS1063. Need to check for ASCII or EXCEL of CD

Previous title Grazing Statistics for paper, mf Send to SRLF This link is to the user's manual, not to the plan.

This link (and on Antpac) lead to what looks like the opening CD screen. (One page.) None of the links leads anywhere.

Link takes you the the Malheru Natl Forest welcom page. Click on Planning Documents ..., then on Monument Fire FEIR, then to a document w/dead links.



ink.	
Link (http://purl.access.gpo.gov/GPO/LPS20134) leads to page w/link to American FactFinder.	
Link leads to instructions for downloading software and using CD-ROM. Graphics not working.	

Explanations and links to PDF tables/documents. File type: computer data. Seems the same as above.

Link leads to a webpage, w/multiple links.
Link leads to a "disk product support" webpage, w/links, hence the "Y" for interactive.
Web page, with query box and links to data tables, etc.  Product information - no data.
Documentation only.

Documentation only.		
Web site, w/links to information	and	data
Web site - links.		

Link leads to what appears to be documentation. Link to website (also cataloged) is http://purl.access.gpo.gov/GPO/LPS40773

Link takes you to the 2007 conference info.

Link goes to searchable web site. The second result (http://ccma.nos.noaa.gov/products/biogeography/benthic/htm/mosaic.htm) linked to a PDF.

Link goes to the same site as above. You must query for this report. Results can be confusing - many look the same. Not all lead to the PDF manual. Many links.

Link goes to the same site as the two above (http://ccma.nos.noaa.gov/about/biogeography/). Querying for the title brings up 5 results. One takes you to a database with hyperlinks, as well as a link to the PDF.

"About this CD ROM.

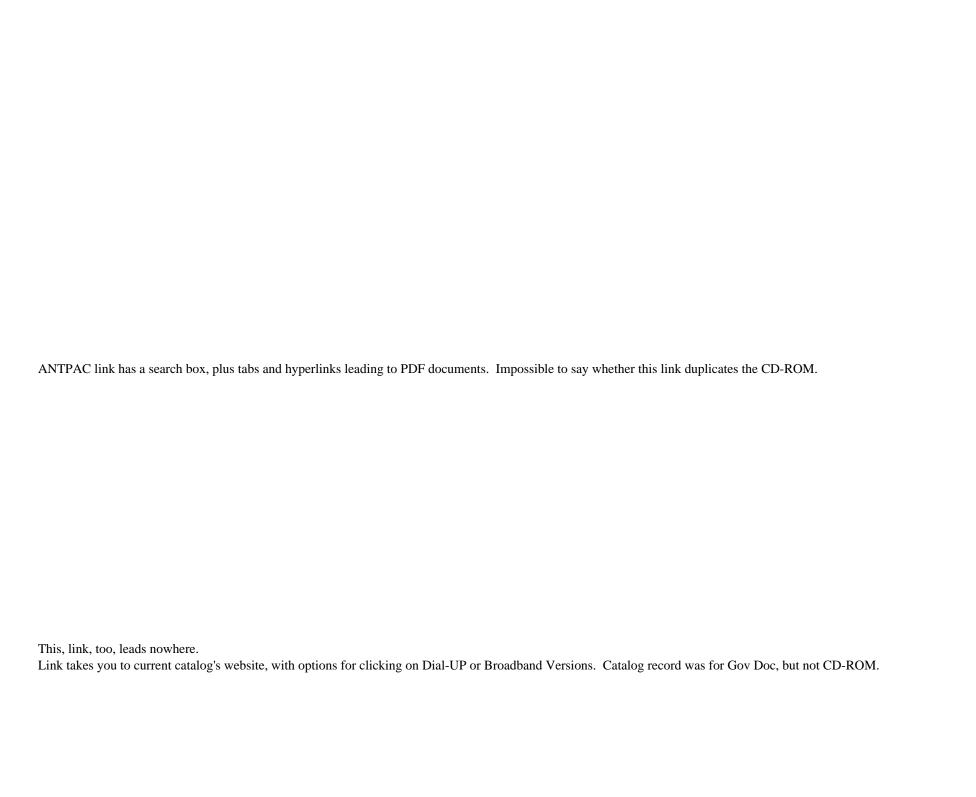
Link takes you to page, w/other links to the guidance documents, in PDF, and w/a choice of going section by section or getting all at once. Some files zipped. Not intuitive.

Difficult to tell how to get from the linked webpage to the contents of the CD. Only a subsample.

Without comparing the the CD, it's hard to know if this is the same.	When you click on the link to order the CD, you	u find the option to use the free online resource, wh	ich in turn links to this same updated link: http:/
Links to a subsample.			
ANTPAC link is http://purl.access.gpo.gov/GPO/LPS2825 Catalog record says "Recent annual and quarterly NIPA estimates." However, it will take you to an interactive table of all NIPA tables.			



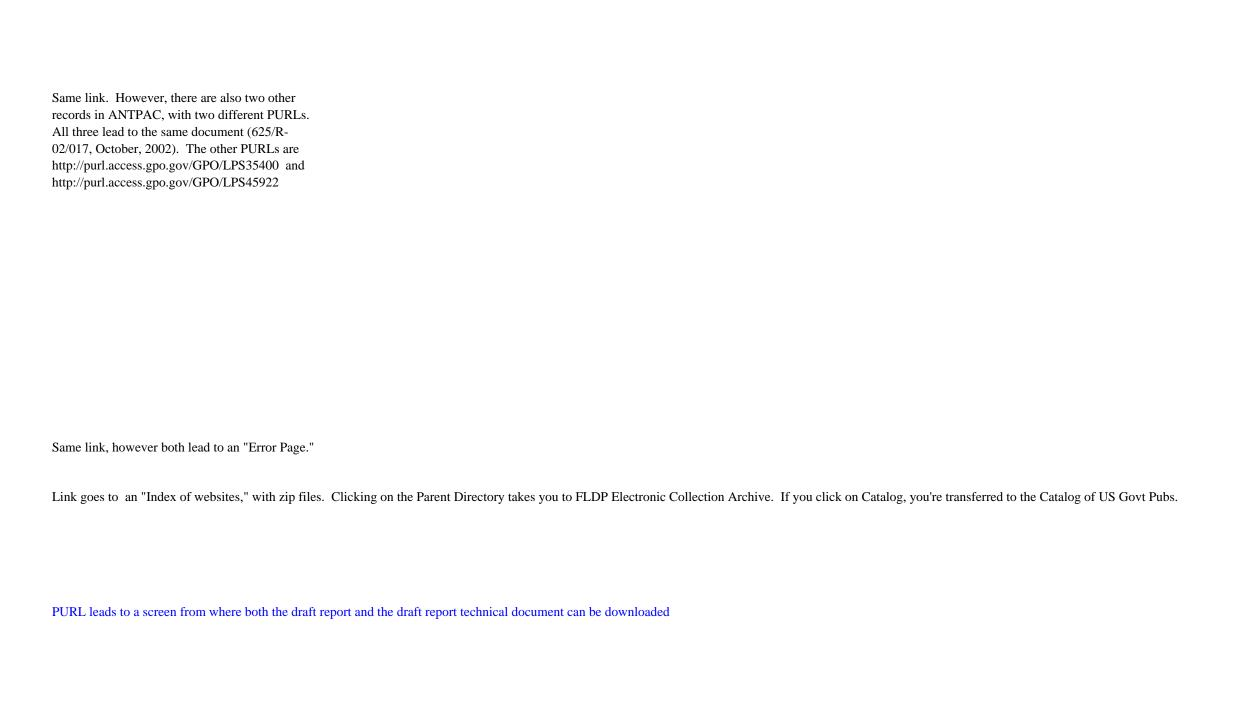






Link leads to a subject portals page, with three links, none of which seem to lead to this document.
Same link, and both are bad.
Link leads to page (w/query box) and many links. Which one(s) are the ones on our CD??
Our record says 2003-2004. The link leads to audios for 2005-2006 and 2006-2007. Link leads to the National Center for Education Statistics website. I wasn't able to find this table.

Eisenhower National Clearinghouse no longer funded by US Dept of Edu. Linking to new site (http://www.goenc.com/) brings up webpage requiring password.
Link leads to ordering information page for CD.
Link leads to a page with a link to download the ZIP file. I didn't "unzip." Perhaps it IS a PDF Mono file.
This link is for the 2001 edition. There are other records for this title, incl Gov Docs, CDs, & Internet.
Website. Searchable database.
Difficult to say whether this mirrors the CD-ROM. There is a query box, and links to online resources that the CD-ROM probably couldn't provide.





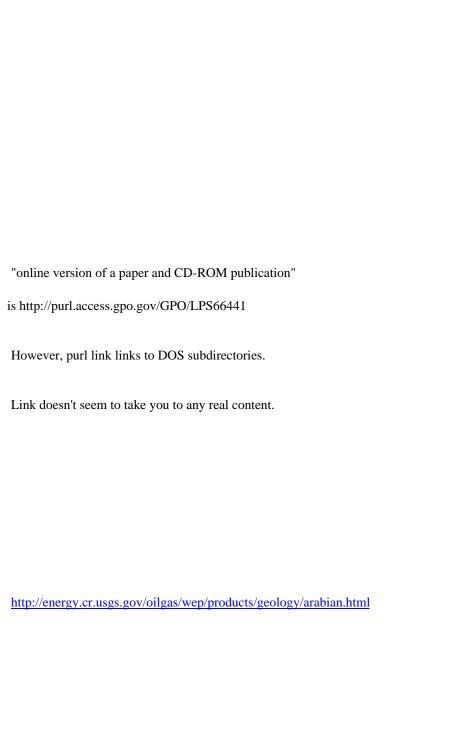
Link goes to CAMEO web site - no bibliography in sight. Can't tell if the web site mirrors the CD.

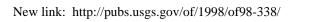
Seems more like an HTML document. Spanish version, change PURL to/LPS51582
2003 One record has this link. The other has a PURL link to this document and a PURL link to Drinking Water from Household Wells.
Document has links to either pdf or html text.
Same link, but neither leads to the document.

Link takes you to installation/downloading instructions for this discontinued product.  Link goes to software download links.  In catalog, also a link to the software documentation.
· · · · · · · · · · · · · · · · · · ·
· · · · · · · · · · · · · · · · · · ·
This link takes you to the "Forms and Publications" link on the IRS home page.
Link goes to the "Forms and Publications" link on the IRS home page.
Link is to CRISP. ANTPAC record also has a link to http://grants.nih.gov/grants/oer.htm
ANTPAC also has Latest edition: http://www.knovel.com/knovel2/Toc.jsp?BookID=554



Site has changed to http://www.childwelfare.gov/pubs/usermanuals/d omesticviolence/domesticviolence.pdf ANTPAC's record has http://purl.access.gpo.gov/GPO/LPS49602 Link is changed - takes you to http://pubs.usgs.gov/pp/pp1623/ - a series of links to .xls documents Links to chapters in .pdf and to data in compressed files.





Purl address links to several web links. Not sure if same as CD.

Purl goes to page which links to 14-page PDF file, plus other links.

Links to webpage entitled "Geophysics of the Rio Grande Basins."

"Requested PURL deactivated and can not be resolved."

Links, by year, to open-file reports (1990-2004 and prior) lead to Publications Warehouse Basic Search. Web page w/links to readme, documentation (PDF), and version-history files.

Web page with multiple links to PDF files.

Links, by year, to open-file reports (1990-2004 and prior) lead to Publications Warehouse Basic Search.

Web page, with text, PDF, zip file links. Web page, with maps and zip file links. Web page, with links to each state.

Page, w/links to the PDF report, plus other misc. links.

Some links, but hard to tell if they duplicate the CD.  Document with side-bar links. Separate PURL for pdf of geologic map.
Links to PDF map(s), plus metadata zip file.
Links to PDF file, w/texts, tables, figures.
Links directly to 10-page PDF document.  Interactive, in that each section is linked and must be clicked. Text, plus photos.
Links to web document, w/text graphics. Also, a link to the identical 1-page PDF document. Doesn't seem to include the CD contents.
Web page links to full 50-page PDF document.
Links directly to PDF document, w/figures, etc. Web-page format, with many links. Web-page format, with many links.

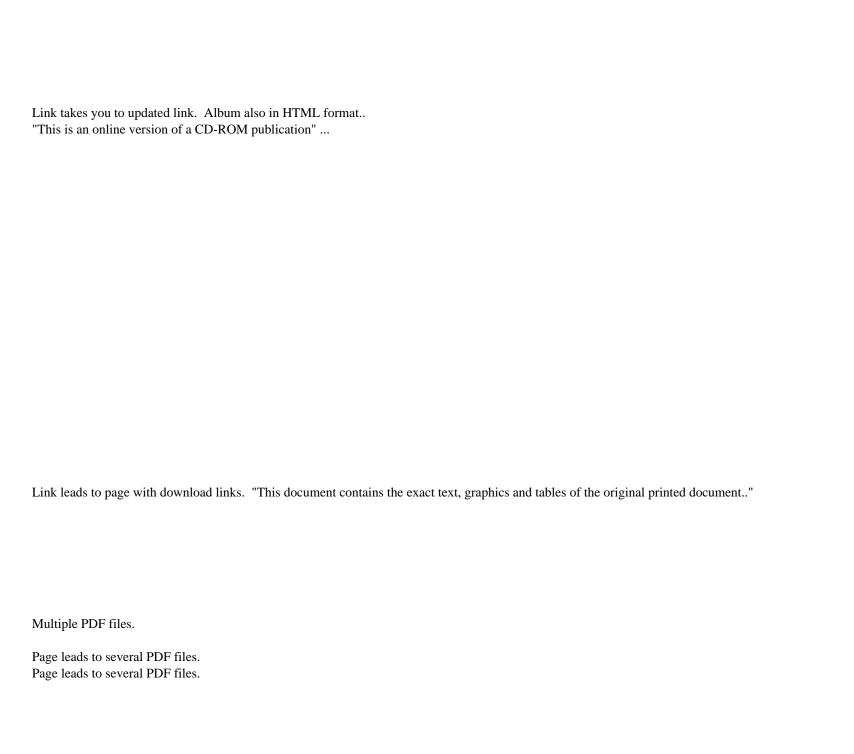
Links to various components of CD content. Links to pamphlet and maps in separate files. Webpage layout. Seems to be just a description of the contents of the CD Open-file report. Links to open-file PDF report DVD link contents. Webpage format, w/sidebar links to contents. DVD link contents. Webpage format, w/sidebar links to contents. Links to misc-types of files, w/many links dead. Link to Online Report - To view through the contents of the DVD on-line Link on page leads to open-file PDF report and bibliography. Link on page leads to open-file PDF booklet and map file. Webpage layout, with sidebar links to content. Links to content. Page gives CD content description - not clear if link has all the content.

Page links to PDF report
Page links to Web version of the CD-ROM publication
Page links to PDF report

Page links to PDF report Page links to PDF report

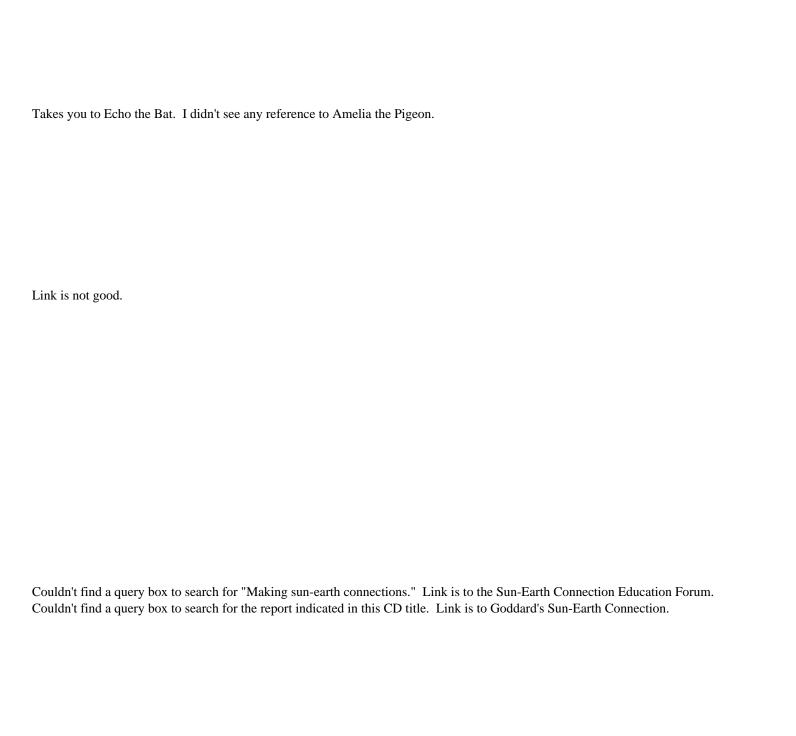
Links to text or PDF files, some with, some w/out graphics.
Links to various types of files, with wierd extensions.
Page has option to "download entire CD" - a .tar.Z compressed file.
"You are not authorized to view this page."
Couldn't find a link to the actual content.  "This publication consists of the online version of a CD-ROM publication." Mostly photos, with captions and option to view in greater detail.
Webpage format, with many links.
Many links, and sub-links, but difficult to tell if actual report is included.

Images
Also links to .ISO data files. Multiple PDF files, after multiple clicks.
Links to compressed .tar files.
ANTPAC link is PURL 58373, which connects to the text of this report in Portable Document Format. Links to PDF document.  *The AOGDB database documentation is provided in multiple formats (Word, RTF, ANS, and HTML)
Page has multiple links to images, maps, etc.
Page links to PDF report
Link leads directly to PDF document.  Page has multiple links to the multiple chapters, etc., all in PDF.  Links to PDFs, plus ArcExplorer projects, ArcView projects, ArcView shape files, and ArcInfo export files
Three PDF files, plus one GIS data/metadata.
*Same link. However, a parallel record shows PURL 23546. A <b>large</b> PDF file, w/a text-only PDF file as well.
Dead link.



Page leads to several PDF files.
Page leads to multiple links.
Three PURL links shown in Antpac. However, they point to the MD file, which is a series of folders in various formats.
Index of folders, many zip.
Links goes to "Uniform Crime Reports," which links to - among others - "Crime in the United States," which then lets you pick the year, then a section of the report (PDF).
Link goes directly to PDF document.

Link takes you to a search page for the NCJRS. Not sure what to search for!  *Search box. Many links to many PDF documents.  Can't tell how to get to the CD ROM content.
Link goes to Publications/Products search box.
Link goes to O*Net Online, w/search box and options for further searching / browsing.
PDF, I think, but the link doesn't really work: no graphics, no way to page through document.
Web page, w/sidebar links. I didn't find the CD title anywhere on the page, although the content seems right.
PURL # is 860, and is the CCSDS Publications page. Takes you to links, which eventually take you to various PDF documents.
Takes you to Earth Observing System's 1999 EOS Science Plan; TOC in R column, with final documents in PDF.



,	Twelve different links on ANTPAC record. Not sure how to compare.
	ANTPAC (PURL) link goes to a list multiple volumes. Eventually, parts of reports are available in either HTML or PDF. All the links I tried led to HTML documents.
2	Fiscal Year 2007 2005. Links lead to PDF documents. Links is to latest version only.
]	Links to page w/links to PDF sections.
,	The 46679 link is to the poster. PURL 46688 is titled "The New Color of Money "

This call number brings up 7 records in ANTPAC.

See above.

See above.

L	Link leads to link to instructions for downloading (WinZip file).
L	Link is for current year only.
Α	Also purl 2564.
	PURL 2926 is to search decisions by keyword. Also links which lead to documents in either html or pdf. ANTPAC also gives purl 18719 - the browsable ve "Appendices not available online."
A	Also a link to the brochure: PURL 29334
P	PDF.
	HTML document links lead to PDF.
	PURL #1887 link leads to index of untitled .pdf files.
r	PURL #1887 link leads to index of untitled .pdf files.

 -		

