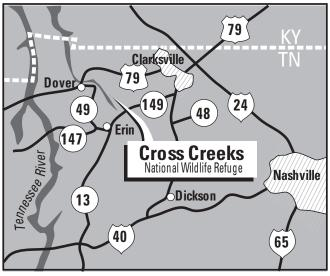
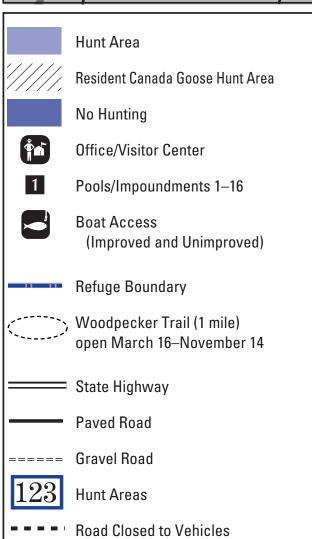
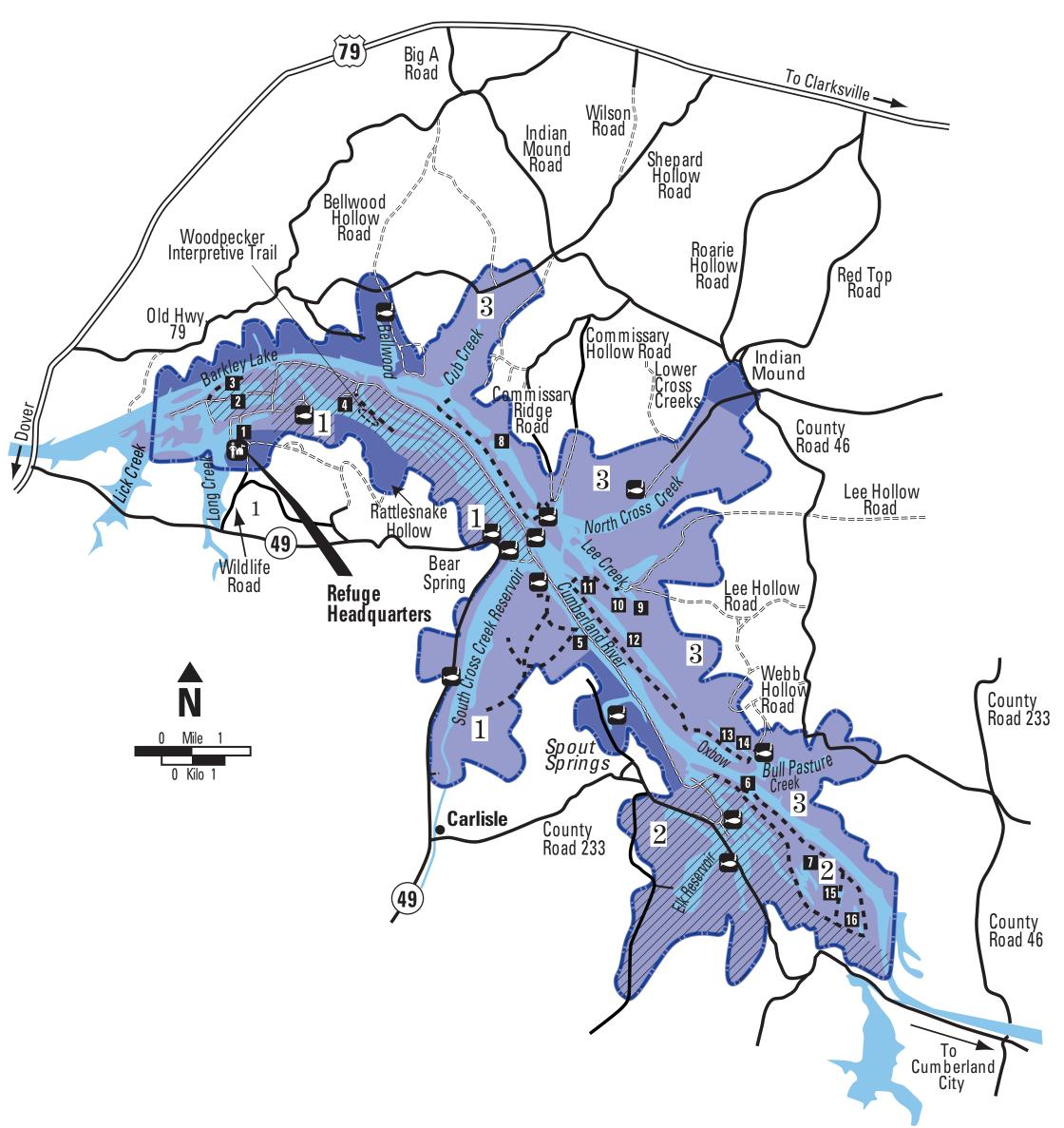
# Cross Creeks National Wildlife Refuge







### **Hunt Area**

Mark only one 1<sup>st</sup> choice, one 2<sup>nd</sup> choice and one 3<sup>rd</sup> choice. If you do not have a hunt area preference, leave this section blank and the computer will assign an area. Please see Map and Hunt Area table below for Hunt Area choices.

### **Application**

Name, address, etc. must be completed for each hunter in the group. Please fill in ovals for **ALL** information. Provide all requested information by printing clearly in the appropriate squares and then darkening the corresponding oval below each square. Be sure to leave a space between street number and street name. **Applications that are not completed will be returned!** 

Hunt Area Location	Hunt Area Number	Permits Available (per quota hunt)
South Side: Northwest of Pool 5 Bridge	1	40
South Side: Southeast of Pool 5 Bridge	2	40
North Side of the Cumberland River	3	70

### **Closed Areas**

- 1. Area around Office, Visitor Center, and Maintenance Area closed to hunting.
- 2. From the east most location of Bellwood Road going west along the north side of the river until north boundary intersects with the river.
- 3. Land adjacent to the town of Indian Mound.
- 4. Pool 5 bridge to Elk gate reservoir bridge.

## Please respect the following signs

Millions of people visit national wildlife refuges each year. The impact of human activity, if not regulated, can degrade these wild lands. Signs help control recreational activities and respect private property while protecting natural resources on the refuge.



This sign and yellow paint clearly marks all refuge property. It is your responsibility to know where the property lines are and hunt within the boundaries.



This area is closed to all entry. No entering, hunting or sightseeing is permitted. No roads or trails beyond this sign are open to the public. Some of these signs may have dates indicating the length of time the area is closed.



This area is closed to **all** hunting. Firearms and archery equipment are strictly prohibited. (See map.)