1	4 National Parks			
2				
3				
4				
5				
6	Authors			
7				
8	Lead Author			
9	Jill S. Baron, U.S. Geological Survey and Colorado State University			
10				
11	Contributing Authors			
12	Craig D. Allen, U.S. Geological Survey			
13	Erica Fleishman, National Center for Ecological Analysis and Synthesis			
14	Lance Gunderson, Emory University			
15	Don McKenzie, U.S.D.A. Forest Service			
16	Laura Meyerson, University of Rhode Island			
17	Jill Oropeza, Colorado State University			
18 19	Nate Stephenson, U.S. Geological Survey			
19 20				
20				
21				
22				
24				
25	NOTE: This information is distributed solely for the purpose of pre-dissemination			
26	peer review under applicable information quality guidelines. It has not been			
27	formally disseminated by the U.S. Environmental Protection Agency. It does not			
28	represent and should not be construed to represent any agency determination or			
29	policy.			

1	Chapter Co	ontents	
2			
3	4.1 B	ackground and History	4-4
4	4.1.1	Legal History	
5	4.1.2	Interpretation of Goals	
6	4.2 Current Status of Management Systems		
7	4.2.1	Key Ecosystem Characteristics on Which Goals Depend	
8	4.2.2	Stressors of Concern	
9	4.2.3	Current Approaches to NPS Natural Resource Management	4-17
10	4.2.4	Sensitivity of NPS Goals to Climate Change	
11	4.3 A	dapting to Climate Change	
12	4.3.1	Coming to Terms with Uncertainty	
13	4.3.2	Approaches to Management Given Uncertainty	
14	4.3.3	Incorporating Climate Change Considerations into Natural Reso	ource
15	Management		
16	4.4 C	ase Study: Rocky Mountain National Park	
17	4.4.1	Park Description and Management Goals	
18	4.4.2	Observed Climate Change in the Western U.S.	
19	4.4.3	Observed and Projected Effects of Climate Change in Rocky Me	ountain
20	Nation	al Park	
21	4.4.4	Adapting to Climate Change	
22	4.4.5	Needed: A New Approach Toward Resource Management	
23	4.5 C	onclusions	
24	4.6 R	eferences	
25	4.7 A	cknowledgements	
26	4.8 T	ext Boxes	
27	4.9 Fi	gures	
28			

Chapter Structure

4.1 Background and History

Describes the origins of the National Park System (NPS), its single-agency governance structure, and the evolution of its management philosophy

4.2 Current Status of Management System

Reviews existing system stressors, management practices currently used to address the most widespread and influential system disturbances, and how NPS goals may be affected by climate change

4.3 Adapting to Climate Change

Discusses approaches to adaptation for planning and management in the context of climate change

4.4 Case Study: Rocky Mountain National Park

Explores methods for and challenges to incorporating climate change into Rocky Mountain National Park management activities and plans

4.5 Conclusions

1

1 4.1 Background and History

The U.S. National Parks trace their distinctive origins to the early 19th century. The artist 2 3 George Catlin is credited with initiating the uniquely American idea of protected national 4 parks. While traveling through the Dakota territories in 1832, he expressed concern over 5 the impact of westward expansion on wildlife, wilderness, and Indian civilization; he suggested they might be preserved "by some great protecting policy of government... in a 6 7 magnificent park...A nation's park, containing man and beast, in all the wild and 8 freshness of their nature's beauty" (Pitcaithley, 2001). In 1872, the United States 9 Congress created the world's first national park, Yellowstone, in Wyoming and Montana 10 territories "as a public park or pleasuring ground for the benefit and enjoyment of the 11 people" (U.S. Congress, 1871). Other spectacular natural areas soon followed as 12 Congress designated Sequoia, Yosemite, Mount Rainier, Crater Lake, and Glacier as 13 national parks in an idealistic impulse to preserve nature (Baron, 2004). 14 15 The U.S. National Park System today includes a diverse set of ecological landscapes that 16 form an ecological and cultural bridge between the past and the future. Covering about 17 4% of the United States, the 338,000 km² of protected areas in the park system contain 18 representative landscapes of many of the world's biomes and ecosystems. U.S. national 19 parks are found across a temperature gradient from the tropics to the tundra, and across 20 an elevational gradient from the sea to the mountains. These parklands are dynamic 21 systems, containing features that reflect processes operating over time scales from 22 seconds to millennia. For example, over millions of years, seasonal variation in flows and 23 sediment in the Colorado River, which flows through Grand Canyon National Park, 24 produced an unusual river ecosystem surrounded by rock walls that demonstrate 25 countless annual cycles of snowmelt and erosion (Fig. 4.1). At the other end of the 26 geologic spectrum are 'new' park ecosystems such as the Everglades that is less than 27 10,000 years old. Seasonal patterns of water coursing through the sloughs in the 28 Everglades, as in the Grand Canyon, produced an ecosystem with plants and animals that 29 requires the ebb and flow of water to persist (Fig. 4.2). 30 31 32 33 Figure 4.1. Photograph looking up from the Colorado River at the Grand Canyon, 34 courtesy of Jeffrey Lovich, USGS. 35 36 37 38 Figure 4.2. Everglades National Park, Photo courtesy of National Park Service; 39 photo by Rodney Cammauf. 40 41 National park managers are confronting recent issues of climate change in the larger 42 context of the many temporal and spatial scales at which geological and biological 43 changes occur. For example, globally, 11 of the last 12 years (1995–2006) rank among 44 the 12 warmest years since 1850, mountain glaciers have diminished all over the world, 45 global average sea level is rising, and the maximum area covered by seasonally frozen

ground has decreased, while the upper levels of permafrost have warmed (IPCC, 2007). 1 2 Documented biological responses in North America include the northward range 3 expansion of butterflies, birds, some shrub species, marine zooplankton, and fish. Long-4 term data for at least one species, Edith's Checkerspot butterfly, demonstrate that its 5 range has shifted nearly 100 km north and 125 m higher in elevation since the beginning 6 of the 20th century (Walther *et al.*, 2002). Parmesan (2006) summarized 866 studies that 7 revealed changes in the phenology and distribution of representative species in all well-8 known groups of plants and animals in terrestrial, freshwater, and marine systems that 9 were consistent with predictions on the basis of global increases in temperature. Changes 10 in phenology, such as earlier dates of spring appearance of birds and butterflies and a lengthening of the vegetative growing season in the Northern Hemisphere, accounted for 11 12 the majority of observed responses to climate change. Interactions between carnivorous 13 and herbivorous predators and their prey also have been affected when the responses of 14 predators and prey to climate change have varied. Disruption of coevolved species 15 interactions, such as interdependence of flowering plants and their pollinators, can occur 16 if one species responds to temperature while the other responds to day length. Some 17 populations, especially those at interiors of species' ranges, have adapted genetically to higher temperatures during the past several decades. Examples from the literature include 18 19 genetic adaptations in algal symbionts of coral reefs, wild populations of fruit flies, and 20 the pitcher plant mosquito that so far have allowed the populations to remain in the same 21 location (Parmesan, 2006). At the edges of species' ranges, by contrast, evolution seems 22 to favor greater dispersal of individuals to locations where temperature patterns more 23 closely resemble historic conditions. Contractions in geographic range have been most 24 pronounced in species restricted to montane or polar environments because these species 25 cannot disperse to higher elevations or more northern latitudes.

26

27 As greenhouse gases continue to accumulate in the atmosphere, the effects of climate 28 change on the environment will only increase. Ecological changes will range from the 29 emergence of new ecosystems to the disappearance of others. Few natural ecosystems 30 remain in the United States; the National Park Service (NPS) is steward of some of the 31 most intact representatives of these systems. However, changes in climate that are now 32 being driven by human activities are likely to profoundly alter national parks as we know 33 them. Some iconic species are at high risk of extinction. For example, the Joshua tree is 34 likely to disappear from both Joshua Tree National Monument and the southern two 35 thirds of its range, where it is already restricted to isolated areas that meet its fairly narrow winter minimum temperature requirements (Cole et al., 2005) (Fig. 4.3). The 36 37 distributions of many other species of plants and animals will likely shift across the 38 American landscape, independent of the borders of protected areas. National Parks that 39 have special places in the American psyche will remain parks, but their look and feel may 40 change dramatically. For example, the glaciers in Glacier National Park are expected to 41 melt by 2030 (Hall and Fagre, 2003). Therefore, the time is ripe for the NPS, the 42 Department of the Interior, and the American public to revisit our collective vision of the 43 purpose of parks. 44

- 45
- 43
- 46

Figure 4.3. Photograph of Joshua tree in Joshua Tree National Park. Photo courtesy of National Park Service.

- 3 4 Now is also the time to evaluate what can and should be done to minimize the effects of 5 climate change on park resources, and to maximize opportunities for wildlife, vegetation, 6 and the processes that support them to survive in the face of climate change. National 7 parks increasingly are isolated by developed lands, and climate change is inseparable 8 from the many other phenomena that degrade natural resources in national parks. Using 9 climate change scenarios, we can realistically reevaluate current management efforts to 10 reduce habitat fragmentation, remove or manage invasive species, maintain or restore 11 natural disturbance regimes, and maximize air and water quality. Positive and negative 12 feedbacks between contemporary changes in climate and resource management priorities 13 must be carefully considered.
- 14

1

2

15 This chapter is directed specifically at the 270 national park areas with natural resource 16 responsibilities, as opposed to cultural or historical parks. In this chapter, we suggest how 17 national park managers might increase the probability that their resources and operations will adapt successfully to climate change. Successful adaptation begins by moving away 18 19 from traditional ways of managing resources. We discuss strategies to stimulate proactive 20 modes of thinking and acting in the face of climate change and other environmental 21 changes. These strategies include broadening the portfolio of management approaches, 22 increasing the capacity to learn from management successes and failures, and examining 23 and responding to the multiple scales at which species and processes function. Strategies 24 also include catalyzing ecoregional coordination among federal, state, and private 25 entities, valuing human resources, and understanding what climate change means for 26 interpreting the language of the NPS Organic Act. By modifying and expanding its 27 current monitoring systems, NPS can expand its capacity to (1) document and understand 28 ecological responses to climate change and management interventions, and (2) increase 29 natural resilience by minimizing the negative effects from other current stressors. The 30 primary message of this document is that the onset and continuance of climate change 31 over the next century requires NPS managers to think differently about park ecosystems 32 than they have in the past. Preparing for and adapting to climate change is as much a 33 cultural and intellectual challenge as it is an ecological one.

34 4.1.1 Legal History

35 The U.S. NPS Organic Act established the National Park System in 1916 "to conserve the

36 scenery and the natural and historic objects and the wild life therein and to provide for

37 the enjoyment of the same in such manner and by such means as will leave them

38 unimpaired for the enjoyment of future generations" (U.S. Congress, 1916). This

39 visionary legislation set aside lands in the public trust and created "a splendid system of

40 parks for all Americans (Albright and Schenck, 1999)." The U.S. National Park System

41 today includes more than 390 natural and cultural units and has been emulated

42 worldwide. The National Park System has the warm support of the American people, and

43 parks are often the embodiment of widespread public sentiment for conservation and

44 protection of the environment (Winks, 1997).

45

SAP 4.4. Adaptation Options for Climate-Sensitive Ecosystems and Resources | National Parks

1 The intent of Congress for management of national parks was initially set out in the 2 Organic Act (see Fig. 4.4). The 1970 General Authorities Act and the 1978 "Redwood 3 Amendment" to the Organic Act strengthened the Service's mission of conservation by 4 clarifying that the "fundamental purpose" of the national park system is the mandate to 5 conserve park resources and values. This mandate is independent of the separate 6 prohibition on impairment. Park managers have the authority to allow and manage human 7 uses, provided that those uses will not cause impairment, which is an unacceptable 8 impact. Enabling legislation and park strategic and general management plans are used to 9 guide decisions about whether specific activities will cause impairment (National Park 10 Service, 2006a). 11 12 13 14 Figure 4.4. Historical timeline of the National Park Service. Adapted from the 15 National Park Service (2007b). 16 17 Other acts passed by Congress have extended the roles and responsibilities of national 18 parks. National parks are included in the Wilderness Act of 1964 (for parks that include 19 wilderness or proposed wilderness), the Wild and Scenic Rivers Act of 1968, the Clean 20 Water Act of 1972, the Endangered Species Act of 1973, and the Clean Air Act of 1990. 21 These acts, along with the Organic Act, are translated into management guidelines and 22 policies in the 2006 Management Policies guide. Historian Robin Winks identified three 23 additional acts that help to define the role of NPS in natural resource protection: the 24 National Environmental Policy Act (NEPA) of 1972, the National Forest Management 25 Act of 1976, and the Federal Land Policy and Management Act of 1976 (Winks, 1997). 26 27 Although its overarching mission has remained mostly unchanged, the NPS has 28 undergone substantial evolution in management philosophy since 1916. For instance, 29 national park status is not necessarily conferred in perpetuity. Twenty-four units of the 30 national park system were either deauthorized or transferred to other management 31 custody for a number of reasons, demonstrating that designation of national park status is 32 not necessarily permanent (NPS Bureau Historian, 2006). While fifteen areas were 33 transferred to other agencies because their national significance was marginal, others 34 were deauthorized because their location was inaccessible to the public, and the 35 management of five reservoirs was handed over to the Bureau of Reclamation (National 36 Park Service, 2003). Fossil Cycad National Monument in South Dakota, however, was 37 deauthorized by Congress in 1957 due to near-complete loss of the fossil resource to 38 collectors (National Park Service, 1998). 39 40 Prior to the 1960s the NPS "practiced a curious combination of active management and 41 passive acceptance of natural systems and processes, while becoming a superb visitor 42 services agency (National Park Service, 1999)." The parks actively practiced fire 43 suppression, aggressive wildlife management (which included culling some species and 44 providing supplemental food to others), and spraying with pesticides to prevent irruptions 45 of native insects. Development of ski slopes and golf courses within park boundaries was congruent with visitor enjoyment. During the 1960s, the Leopold Report on Wildlife 46

1 Management in National Parks, the 1964 Wilderness Act, and the growth of the

2 environmental movement ushered in a different management philosophy (Leopold,

3 1963). Managers began to consider natural controls on the size of wildlife populations.

4 Some park managers decided skiing and golf were not congruent with their mission, and

5 closed ski lifts and golf courses. The Wilderness Act of 1964 restricted mechanized and

6 many other activities in designated or proposed wilderness areas within parks.

7 Throughout its history, NPS has changed its priorities and management strategies in

8 response to increased scientific understanding of ecological systems, public opinion, and

9 new laws and administrative directives. Today, confronted not only with climate change

10 but with many other threats to natural resources from within and outside park boundaries,

11 the Park Service again has the opportunity to revisit resource management practices and

12 policies.

13 **4.1.2** Interpretation of Goals

14 The aggregate federal laws described above strongly suggest that the intent of Congress 15 is not only to "conserve unimpaired" but also to minimize human-caused disturbances, 16 and to restore and maintain the ecological integrity of the National Parks. The NPS 17 mission remains much as it was in 1916 (Box 4.1). In general, the Secretary of the 18 Interior, and by extension, the Director of the NPS, have been given broad discretion in 19 management and regulation provided that the fundamental purpose of conservation of 20 park resources and values is met. Although individual park-enabling legislation may 21 differ somewhat from park to park, all parks are bound by the NPS Organic Act, the 22 Redwood National Park Expansion Act, and other legislation described above. The 23 enabling language of the Organic Act creates a dilemma that complicates the Park 24 Service's ability to define key ecosystem characteristics upon which the goals depend: for 25 example, what is the definition of "unimpaired?" Interpretations of how to manage to 26 maintain unimpaired conditions have changed over time, from benign neglect early in the 27 history of the national parks to restoring vignettes of primitive America and enhancing visitor enjoyment through much of the 20th century. The definition of "unimpaired" is 28 29 central to how well NPS confronts and adapts its resources to climate change.

30

31 To accomplish its mission, NPS employs more than 14,000 permanent personnel and 32 some 4,000 temporary seasonal personnel (Fig. 4.5). Parks receive more than 270 million 33 visitors each year. Operations and management occur at three levels of organization: 34 national, regional, and individual park. Service-wide policy is issued by the Director of 35 the NPS, and may also be issued by the President, Congress, the Secretary of the Interior, 36 or the Assistant Secretary for Fish, Wildlife, and Parks. Many of the programs that make 37 up or are supplemented by the Natural Resource Challenge, described below, are 38 administered from the national headquarters, called the Washington Office. Seven 39 regional offices divide the National Park System by geography (Northeast, National Capital, Southeast, Midwest, Intermountain, Pacific West, and Alaska Regions). Regional

Capital, Southeast, Midwest, Intermountain, Pacific West, and Alaska Regions). Regiona
 offices provide administrative services and oversight to parks and serve as conduits for

offices provide administrative services and oversight to parks and serve as conduits for
 information between the Washington Office and parks. Two national-level offices, the

information between the Washington Office and parks. Two national-level offices, the
 Denver (Colorado) Service Center and the Interpretive Design Center at Harpers Ferry,

45 Deriver (Colorado) Service Center and the Interpretive Design Center at Harpers Ferry, 44 West Virginia, provide professional architectural and engineering services, and media

1 products (e.g., publications, exhibits, interactive presentations, and audio-visual displays) 2 to individual parks. 3 4 5 6 Figure 4.5. Organizational chart of National Park Service. Adapted from the 7 National Park Service (2007d). 8 9 There are more than 14 different categories of park units within the National Park 10 System, including national parks, national scenic rivers, lakeshores, seashores, historic sites, and recreation areas (Fig. 4.6). The parks in each category offer different 11 12 experiences for visitors. In addition to the overarching NPS mission, certain activities can 13 take place within individual park units depending on specific Congressional enabling 14 legislation at the time of establishment. For example, public hunting is recognized as a 15 legitimate recreational activity within the boundaries of many national lakeshores, 16 seashores, recreation areas, and preserves because of the legislation that established those 17 specific park units. 18 19 20 21 Figure 4.6. Map of the National Park System. Data courtesy of National Park 22 Service, Harpers Ferry Center (2007). 23 24 Approximately 270 national park system areas contain significant natural resources. The 25 Natural Resource Challenge, an action plan for preserving natural resources in national 26 parks, was established in 2000 in the recognition that knowledge of the condition and 27 trends of NPS natural resources was insufficient to effectively manage them (National 28 Park Service, 1999). The Natural Resource Challenge has already enabled a significant 29 advancement in inventory, monitoring, and understanding of resources. There are four 30 natural resource action plan goals (Box 4.2). These goals are aligned with the NPS 31 Strategic Plan, which emphasizes the role of natural resource stewardship and has as its 32 first goal the preservation of park resources. Central to the Natural Resource Challenge is 33 the application of scientific knowledge to resource management. 34 35 The Natural Resource Challenge includes the Inventory and Monitoring Program 36 (including NPS Resource Inventories and Vital Signs Monitoring Networks), the 37 Biological Resources Management Program, and the Air Quality, Water Resources, and 38 Geologic Resources Programs. Natural Resource Challenge programs mostly provide 39 information, management guidance, and expertise, to parks, as opposed to active 40 management, although an exception is the Invasive Plant Management Teams. Individual 41 parks set their own resource management agendas, which they carry out with permanent 42 and seasonal staff and money from the park, the Natural Resource Preservation Program 43 (a competitive research fund), and the Park Oriented Biological Support, (a joint 44 USGS/NPS program). Many parks also encourage or invite researchers to study specific 45 issues facilitated by two NPS entities-the Cooperative Ecosystem Studies Units and the

46 Research Learning Centers.

1

2 Most parks operate under a General Management Plan, a broad planning document that

3 creates a vision for the park for a 15- to 20-year period. The General Management Plan

- 4 provides guidance for fulfilling the park's purpose and protecting the park's fundamental
- 5 resources and values. As part of the General Management Plan, or sometimes developed
- 6 as an addendum to the General Management Plan, Desired Conditions Plans articulate
- 7 ideal future conditions that a park strives to attain. Individual parks may have up to 40
- 8 additional specific resource- or place-based management plans (an example is Rocky
- 9 Mountain National Park's Elk and Vegetation Management Plan). These natural resource

10 management plans are increasingly science driven. However, despite having guidance

11 and policies for natural resource management planning, there are still many parks that

12 have no planning documents identifying desired future conditions, and many of the General Management Plans are out of date.

- 13
- 14

15 Public input, review, and comment are encouraged, and increasingly required, in all park

16 planning activities. Increasingly, park planning activities take place in regional contexts

17 and in consultation with other federal, state, and private land and natural resource

18 managers.

4.2 Current Status of Management Systems 19

20 4.2.1 Key Ecosystem Characteristics on Which Goals Depend

21 National parks are found in every major biome of the United States. Parks with managed

22 natural resources range from large intact (or nearly intact) ecosystems with a full

23 complement of native species—including top predators, such as some Alaskan parks,

24 Yellowstone, and Glacier (Stanford and Ellis, 2002)-to those diminished by

25 disturbances such as within-park or surrounding-area legacies of land use, invasive

26 species, pollution, or regional manipulation of resources (e.g., hydrologic flow regimes).

27

28 Current NPS policy calls for management to preserve fundamental physical and

29 biological processes, as well as individual species, features, and plant and animal

communities (National Park Service, 2006a). "The Service recognizes that natural 30

31 processes and species are evolving, and NPS will allow this evolution to continue —

32 minimally influenced by human actions" (National Park Service, 2006a). Resources,

33 processes, systems, and values are defined in NPS Management Policies (National Park 34 Service, 2006a) as:

35

40

43

- 36 Physical resources such as water, air, soils, topographic features, geologic 37 features, paleontological resources, and natural soundscapes and clear skies, both 38 during the day and at night;
- 39 Physical processes such as weather, erosion, cave formation, and wildland fire;
 - Biological resources such as native plants, animals, and communities;
- 41 Biological processes such as photosynthesis, succession, and evolution;
- 42 Ecosystems; and
 - Highly valued associated characteristics such as scenic views.

1 4.2.2 Stressors of Concern

Despite mandates to manage national parks to maintain their unimpaired condition, there 2 3 are many contemporary human-caused disturbances (as opposed to natural disturbances) 4 that create obstacles for restoring, maintaining, or approximating the natural conditions of 5 ecosystems. The current condition of park resources can be a legacy of past human 6 activities or can be caused by activities that take place outside park boundaries. We 7 grouped the most widespread and influential of the disturbances that affect park condition 8 into four broad classes: altered disturbance regimes, habitat fragmentation and loss, 9 invasive species, and pollution.

10

11 These four classes of stressors interact. For example, alteration of the nitrogen cycle via

12 atmospheric nitrogen deposition can facilitate invasion of non-native grasses. In

13 terrestrial systems, invasion of nonnative grasses can alter fire regimes, ultimately

14 leading to vegetation-type conversions and effective loss or fragmentation of wildlife

15 habitat (Brooks, 1999; Brooks et al., 2004). Climate change is expected to interact with

16 these pressures, exacerbating their effects. Climate change is already contributing to

17 increasing frequency and intensity of wildfires in the western United States, potentially

18 accelerating the rate of vegetation-type conversions that are being driven by invasive

19 species (Mckenzie et al., 2004; Westerling et al., 2006). Two illustrations are presented

20 in Boxes 4.3 and 4.4 of complex stressor interactions: fire and climate interactions in

21 western parks, and myriad stressor interactions in the Everglades.

22 4.2.2.1 Altered Disturbance Regimes

23 Natural disturbance processes such as fire, insect outbreaks, floods, avalanches, and 24 forest blowdowns are essential drivers of ecosystem patterns (e.g., species composition 25 and age structure of forests) and processes (e.g., nutrient cycling dynamics). Disturbance 26 regimes are characterized by the spatial and temporal patterns of disturbance processes, 27 such as the frequency, severity, and spatial extent of fire. Many natural disturbance 28 regimes are strongly modulated by climate variability, particularly extreme climate 29 events, as well as by human land uses. Thus, climate change is expected to alter 30 disturbance regimes in ways that will profoundly change national park ecosystems. Three 31 types of natural disturbances whose frequency and magnitude have been altered in the 32 past century include fire, soil erosion, and natural flow regimes. 33

34 Fire

35 Historic fire exclusion in or around many national parks has sometimes increased the 36 potential for higher severity fires and mortality of fire-resistant species. Fire-resistant tree 37 species that may have had their natural fire frequencies suppressed include giant sequoias 38 (Sequoia sempervirens) in Yosemite, Sequoia, and Kings Canyon National Parks; 39 ponderosa pine (Pinus ponderosa) in Grand Canyon and other southwestern parks; and 40 southwestern white pine (Pinus stobiformis) in Guadalupe Mountains National Park. In 41 other areas, such as Yellowstone or the subalpine forests of Rocky Mountain National 42 Park, fires are driven almost completely by historically infrequent weather events and 43 post-fire forest regrowth (Romme and Despain, 1989). Recent land use or fire 44 suppression have had little effect on fire regimes in the latter parks.

1

2 Soil Erosion

3 Soils provide a critical foundation for ecosystems, and soil development occurs in 4 geologic time. Natural soil erosion can also occur slowly, over eons, but rapid soil loss 5 can happen in response to extreme physical and climatic events. Many of the changes in 6 soil erosion rates in the parks are a legacy of human land use. Soil erosion rates are also 7 influenced by interacting stressors, such as fire and climate change. Historic land uses 8 such as grazing by domestic livestock have accelerated water and wind erosion in some 9 semiarid national parks when overgrazing has occurred. This erosion has had long-term 10 effects on ecosystem productivity and sustainability (Sydoriak, Allen, and Jacobs, 2000). 11 In Canyonlands National Park, soils at sites grazed from the late 1800s until the 1970s 12 have lost much of their vegetative cover. These soils have lower soil fertility than soils 13 that never were exposed to livestock grazing (Belnap, 2003). Erosion after fires also can 14 lead to soil loss, which reduces options for revegetation, and contributes sediment loads 15 to streams and lakes. Excessive sediment loading degrades aquatic habitat. Long-term 16 erosion in a humid environment like that in Redwood National Park is a direct legacy of 17 intensive logging and road development (National Park Service, 2006d).

18

19 Altered Flow Regimes

20 Freshwater ecosystems are already among the most imperiled of natural environments 21 worldwide due to human appropriation of freshwater (Gleick, 2006). Few natural area 22 national parks have rivers that are unaltered or unaffected by upstream manipulations. Reservoirs in several national parks have flooded valleys where rivers once existed. 23 24 Examples of large impoundments include Hetch Hetchy Reservoir in Yosemite National 25 Park, Lakes Powell and Mead on the Colorado River of Glen Canyon and Lake Mead 26 National Recreation Areas, and Lake Fontana in Great Smoky Mountains National Park. 27 There are many smaller dams and reservoirs in other national parks. Parks below dams 28 and diversions, such as Big Bend National Park, are subject to flow regulation from many 29 miles upstream. Irrigation structures, such as the Grand Ditch in Rocky Mountain 30 National Park, divert annual runoff away from the Colorado River headwaters each year (National Park Service, 2007e). Volume, flow dynamics, temperature, and water quality 31 32 are often highly altered below dams and diversions (Poff et al., 2007). Everglades 33 National Park now receives much less water than it did before upstream drainage canals 34 and diversions were constructed to divert water for agriculture. Natural hydrologic cycles 35 have been disrupted and the water that Everglades now receives is of lower quality due to 36 agricultural runoff. Altered hydrologic regimes promote shifts in vegetation, facilitate the 37 invasion of non-native species such as tamarisk, Russian olive, and watermilfoil, and 38 promote colonization by native species like cattail. 39

Groundwater depletion, which influences replenishment of springs, has been suggested as
 a cause of decreased artesian flows at Chickasaw National Recreation Area and in desert

41 a cause of decreased artesian nows at Cinckasaw National Recreation Area and in desert 42 parks such as Organ Pipe Cactus and Death Valley (*e.g.*, Knowles, 2003). Groundwater

42 barks such as Organ Fipe Cactus and Death Valley (e.g., Knowles, 2005). Groundwate 43 depletion also directly affects phreatophytes, or water-loving riparian and wetland

45 depletion also directly affects phreatophytes, of water-loving fiparian and wetland 44 species. Groundwater depletion increasingly is occurring throughout the United States,

44 species. Groundwater depiction increasingly is occurring throughout the Onited States, 45 even in the southeastern parks such as Chattahoochee National River National Recreation

46 Area (Lettenmaier *et al.*, 1999).

1

2 Land use, particularly urbanization, alters flow regimes through creation of impervious

3 surfaces. Water that previously percolated through soils and was assimilated by native

4 vegetation runs rapidly off paved surfaces, increasing the probability that streams and

5 rivers will flood in response to storms. Flooding is a management concern in urban parks

6 such as Rock Creek Park in Washington, DC. When Rock Creek was established in 1890,

7 it was at the edge of the city; its watershed is now wholly urbanized.

8 4.2.2.2 Habitat Alteration: Fragmentation and Homogenization

9 "Wild life" is identified specifically in the NPS enabling legislation, and regardless of

10 whether the framers of the Organic Act intended the words to mean only birds and

11 mammals, or all wild living things, large mammals have long been a central focus of NPS

12 management and public discourse. Many wildlife challenges within parks stem from past 13

extirpation of predators and overexploitation of game species, such as elk, and furbearers,

14 such as beaver and wolverine. Restoration of species that were extirpated, and control of

15 species that in the absence of predators have greatly expanded their populations, are

- 16 important issues in many of the 270 natural area parks (Tomback and Kendall, 2002).
- 17

18 National parks may be affected by landscape alterations occurring either within or

19 beyond their boundaries. Both fragmentation and landscape homogenization pose serious 20 challenges to maintaining biodiversity. Roads, trails, campsites and recreational use can

21 lead to fragmentation of habitat for various species. Fragmentation can directly or

22

indirectly deter or prevent animal species from accessing food sources or accessing 23 mating or birthing grounds (e.g., some species of birds will not return to their nests when

24 humans are present nearby, e.g., Rodgers, Jr. and Smith, 1995). Moreover, fragmentation 25 can impede dispersal of plant seeds or other propagules and migration of plant and animal 26 populations that live along boundaries of national parks. However, fragmentation can 27 also increase the amount and quality of habitat for some species, such as white-tailed

28 deer, which, while native, are now considered a nuisance because of high numbers in 29 many parts of the eastern United States.

30

31 Causes of fragmentation include road building and resource extraction such as timber

32 harvest, mines, oil and gas wells, water wells, power lines, and pipelines. In lands

33 adjacent to parks, fragmentation increasingly is driven by exurban development-low-

34 density rural home development within a landscape still dominated by native vegetation.

- 35 Since 1950, exurban development has rapidly outpaced suburban and urban development
- 36 in the conterminous United States, and now constitutes approximately 50% of total land

37 cover (Brown et al., 2005; Hansen et al., 2005). The effects of fragmentation are highly

38 dependent on the spatial scale of disturbance and the particular taxonomic group being

39 affected. And while there have been many studies on the effects of fragmentation on

- 40 biodiversity, results of empirical studies are often difficult to interpret because they were
- 41 conducted at patch scales rather than landscape scales, and did not distinguish between
- 42 fragmentation and habitat loss (Fahrig, 2003) However, some known ecological effects
- 43 include shifts in the distribution and composition of species, altered mosaics of land
- 44 cover, modified disturbance regimes, and perturbations of biogeochemical cycles. Roads,
- 45 ornamental vegetation, domestic animals, and recreational use serve as conduits for non-

1 native invasive species, and the effects of exurban and other development may extend for

- 2 large distances from those features.
- 3

4 Management activities that homogenize landscapes have also contributed to changes in

5 species composition and ecological processes. Landscape homogenization can select

6 against local adaptation, reducing the ability of species to evolve in response to

7 environmental change. For example, reductions in the naturally variable rates of

8 freshwater inflows and increases in nutrients have converted much of the vegetation of

9 Florida Bay in Everglades National Park from sea grasses to algae (Unger, 1999). Fire

10 exclusion has created large tracts of even-aged forest and woodland in many western and

11 midwestern parks, reducing heterogeneity of land cover and species richness (Keane *et*

12 *al.*, 2002).

13 4.2.2.3 Invasive Species

14 The deliberate or inadvertent introduction of species with the capability to become

15 nuisances or invaders is a major challenge to management throughout the national park

16 system and is likely to be exacerbated by climate change. These types of organisms are

17 defined as invasive, whether or not they are non-native. Invasive plants are present across

18 some 2.6 million acres in the national parks. Invasive animals are present in 243 parks

19 (National Park Service, 2004c). The NPS has identified control of invasive species as one

20 of its most significant land management issues and has established a highly coordinated

21 and aggressive invasive plant management program. Efforts to restore native plants also

22 occur, but at much lower levels than control of invasive plants.

23 4.2.2.4 Air and Water Pollution

24 Air Pollution

25 Atmospheric processes link park ecosystems to sources of air and water pollution that

26 may be hundreds of miles away. These pollutants diminish both the recreational

experience for park visitors and the ecological status of many park and wildernessecosystems.

29

30 Ozone pollution from airsheds upwind of parks compromises the productivity and

31 viability of trees and other vegetation. Because not all species are equally affected,

32 competitive relationships are changed, leading to winners as well as losers. Ozone is also

33 a human health hazard: during 2006, ozone health advisories were posted once each in

34 Acadia and Great Smoky Mountains National Parks; and multiple times each in Sequoia,

35 Kings Canyon, and Rocky Mountain National Parks (National Park Service, 2006b).

36 Ozone concentrations are increasing in Congaree Swamp and ten western park units,

37 including Canyonlands, North Cascades, and Craters of the Moon (National Park Service,

- 38 2006c).
- 39

40 Acid precipitation is still a concern in many eastern parks. While sulfur dioxide emissions

41 have decreased significantly in response to the Clean Air Act Amendments of 1990, the

- 42 legacy of soil, lake, and stream acidification persists (Driscoll et al., 2001). Acadia, Great
- 43 Smoky Mountains, and Shenandoah National Parks have active monitoring programs that

1 track stream acidity and biological responses. Acidic waters from air pollution in

2 Shenandoah are responsible for the loss of native trout populations and decline in fish

3 species richness (MacAvoy and Bulger, 1995; Bulger, Cosby, and Webb, 2000). Warmer

4 future climate conditions, economic growth, and increasing populations will create more

5 requirements for energy, and if the energy is derived from fossil fuels, there is the

6 potential for increasing acid rain.

7

8 Atmospheric nitrogen deposition, which is attributable to motor vehicles, energy 9 production, industrial activities, and agriculture, contributes to acidification and also to 10 fertilization of ecosystems because nitrogen is an essential nutrient whose supply is often 11 limited. Nitrogen saturation, or unnaturally high concentrations of nitrogen in lakes and 12 streams, is of great concern to many national parks. Although nitrogen oxide emissions 13 are decreasing in the eastern United States, nitrogen emissions and deposition are 14 increasing in many western parks as human density increases. Gila Cliff Dwellings, 15 Grand Canyon, Yellowstone, and Denali National Parks reported increased nitrogen 16 deposition over the period 1995–2004 (National Park Service, 2006c). Some classes of 17 plants, especially many weedy herbs, may benefit from N-fertilization (Stohlgren et al., 18 2002). Effects of excess nitrogen in Rocky Mountain National Park include changes in 19 the composition of alpine tundra plant communities, increases in nutrient cycling and the 20 nitrogen content of forests, and increased algal productivity and changes to species 21 assemblages in lakes (Baron et al., 2000; Bowman et al., 2006).

22

22

23 The heavy metal mercury impairs streams and lakes in parks across the United States. 24 Mercury is a byproduct of coal-fired energy production, incineration, mining, and other 25 industrial activities. Mercury concentrations in fish are so high that many national parks 26 are under fish advisories that limit or prohibit fish consumption. Parks in which levels of 27 mercury in fish are dangerous to human health include Everglades, Big Cypress, Acadia, 28 Isle Royale, and Voyageurs. Managers at many other parks, including Shenandoah, Great 29 Smoky Mountains, and Mammoth Cave, have found significant bioaccumulation of 30 mercury in taxonomic groups other than fish, including amphibians, bats, raptors, and 31 songbirds. In Everglades, elevated mercury has been linked to mortality of endangered

- 32 Florida panthers (Barron, Duvall, and Barron, 2004).
- 33

34 Water Quality

Water quality in national parks is influenced not only by air pollution, but also by current or past land use activities and pollution sources within the watersheds in which national parks are located. Currently, agricultural runoff that includes nutrients, manure and coliform bacteria, pesticides, and herbicides affects waters in nearly every park downstream from where agriculture or grazing is located. Discharges from other nonpoint sources of pollution—such as landfills, septic systems, and golf courses—also cause problems for park resources, as they have for Cape Cod National Seashore, which

- 42 now has degraded surface and groundwater quality.
- 43

44 At least 10 parks, mostly in Alaska, are affected by past land-use activities and are

45 designated as EPA Superfund sites. Severely polluted waters in Cuyahoga Valley

46 National Park, in which surface oil and debris ignited in 1969, were an impetus for the

1 Clean Water Act of 1972. Although the Cuyahoga River has become cleaner in the past

2 three decades, it still receives discharges of storm water combined-sewer overflows, and

- 3 partially treated wastewater from urban areas upstream of the park. Beaches of lakes and
- 4 seashores, such as Indiana Dunes National Lakeshore, are sometimes affected by high

5 levels of bacteria from urban runoff and wastewater after heavy rainfall events.

6 4.2.2.5 Direct Impacts of Climate Change

7 There will be some direct effects of climate change, as well as many interactive effects of 8 climate change with the other major disruptions of natural processes described above. In 9 addition to warming trends, climate change will influence the timing and rate of 10 precipitation events. Both storms and droughts are expected to become less predictable 11 and more intense. There will be direct effects on glaciers and hydrologic processes. 12 Because of warming, glaciers are predicted to disappear from Glacier National Park by 13 2030 (Hall and Fagre, 2003). In North Cascades National Park similar glacial attrition is 14 being observed (Granshaw and Fountain, 2006). The retreating Van Trump glacier on 15 Mount Rainier has produced four debris flows between 2001-2006, filling the Nisqually 16 River with sediment and raising the river bed at least six feet. Future high flow events 17 will spread farther from the river banks because of the raised bed (Halmon et al., 2006). 18 Data already show that climate change is modifying hydrologic patterns in seasonally 19 snow-dominated systems (Mote, 2006). Snowmelt now occurs earlier throughout much of 20 the United States (Huntington et al., 2004; Stewart, Cayan, and Dettinger, 2005; 21 Hodgkins and Dudley, 2006). Sea level rise has great potential to disturb coastal 22 ecosystems.

23

24 Climatic changes will have both direct and indirect effects on vegetation. With rapidly 25 warming temperatures, more productive species from lower elevations that are currently 26 limited by short growing seasons and heavy snowpack may eventually replace upper-27 elevation tree species (Hessl and Baker, 1997). Similarly, alpine meadows will be subject 28 to invasion by native tree species (Fagre, Peterson, and Hessl, 2003). Subalpine fir is 29 already invading the Paradise flower fields at Mt. Rainier National Park, taking 30 advantage of mild years to establish, and forming tree islands that buffer individual trees 31 against cold and snow. In Tuolumne Meadows, at 2,900 m in Yosemite National Park, 32 lodgepole pine is rapidly establishing, and indeed is colonizing other more remote 33 meadows above 3,000 m (Yosemite National Park, 2006). Vegetation will be 34 redistributed along north-south gradients, as well as along elevation gradients, facilitated 35 by dieback in southern ranges and possible expansion to cooler latitudes. Piñon pine forests of the southwest are illustrative of how severe drought and unusual warmth 36 37 exceeded species-specific physiological thresholds, causing piñon mortality across 38 millions of hectares in recent years (Allen, In Press). Piñon pines are not dying in their 39 northern range, according to the Forest Inventory Analysis (Shaw, Steed, and DeBlander, 40 2005), and model results suggest that their range could expand in Colorado over the next 41 100 years (Ironside et al., 2007). Where vegetation dieback occurs, it can interact with 42 wildfire activity, and both fires and plant mortality can enhance erosion (Allen, In Press). 43

Climate change will influence fire regimes throughout the country. Extended fire seasonsand increased fire intensity have already been observed to correlate directly with climate

1 in the western US, and these are projected to continue (Westerling *et al.*, 2006). Air

2 quality is likely to be adversely affected by warmer climates, brought about by increased

- 3 smoke from fires and ozone, whose production is enhanced with rising temperature
- 4 (Langner, Bergström, and Foltescu, 2005; McKenzie et al., 2006). Water quality is likely
- 5 to decrease with climate change. Post-fire erosion will introduce sediment to rivers, lakes,
- 6 and reservoirs; warmer temperatures will increase anoxia of eutrophic waters and
- 7 enhance the bioaccumulation of contaminants and toxins (Murdoch, Baron, and Miller,
- 8 2000). Reduced flows, either from increased evapotranspiration or increased human
- 9 consumptive uses, will reduce the dilution of pollutants in rivers and streams (Murdoch,
- 10 Baron, and Miller, 2000).

11 4.2.3 Current Approaches to NPS Natural Resource Management

To date, only a few individual parks address climate change in their General Management Plans, Resource Management Plans, Strategic Plans, or Wilderness Plans. Dry Tortugas' General Management Plan lists climate change as an external force that is degrading park coral reefs and sea grass meadows, but considers climate change beyond the scope of park management authority. Sequoia and Kings Canyon National Park's Resource

17 Management Plan specifically references climate change as a restraint to achieving

desired future conditions and notes the need for inventory and monitoring to enabledecision making.

20

21 NPS has made significant progress in recent years in gathering basic information,

22 developing a rigorous structure for monitoring changes, and raising natural resource

- 23 management to the highest level of importance. Decisions about the extent and degree of
- 24 management actions that are taken to protect or restore park ecosystems are increasingly
- 25 supported by management objectives and credible science (National Park Service,
- 26 2006a). NPS management approaches to altered disturbance regimes, habitat
- 27 fragmentation, invasive species, and pollution are described below.
- 28

Fire management in the NPS, while conducted in close coordination with other agencies,

- 30 is driven by five-year prescribed burn plans in individual parks and suppression responses
- 31 to fire seasons that have become increasingly severe. The use of fire as an ecological
- 32 management tool and the decision to let naturally ignited fires burn is highly constrained
- by human settlements and infrastructure. Park managers apply preemptive approaches
- 34 including mechanical thinning and prescribed burns to reduce the risk of anomalously
- 35 severe crown fires in forest ecosystems in which fires historically have been frequent
- 36 low-severity events. These treatments appear to work in some systems, including the
- 37 Rincon Wilderness in Saguaro National Park (Allen *et al.*, 2002; Finney, McHugh, and
- 38 Grenfell, 2004).
- 39
- 40 Erosion is prevented or repaired by necessity on a site by site basis. Terrestrial ecosystem
- 41 restoration often uses heavy machinery in an effort to repair severely damaged wetlands,
- 42 stream banks, and coastal dunes, and to restore landforms and connectivity among
- 43 landscapes disturbed by roads. Restoration treatments after severe fire can increase
- 44 herbaceous ground cover and thus resistance to accelerated runoff and erosion, as

1 exemplified by work at Bandelier National Monument in New Mexico (Sydoriak, Allen,

- 2 and Jacobs, 2000).
- 3

4 There are no national summaries of the extent of hydrologic alteration in national parks. 5 Technical assistance and research on flow regimes is supplied by the NPS Water 6 Resource Division and the U.S. Geological Survey to individual parks. For downstream 7 parks that have extensive upstream watershed development, there is no management of 8 altered hydrology (e.g., Cuyahoga Valley NRA, Big Bend National Park). In other 9 locations, research is being conducted on hydrologic alterations and management options. 10 For example, at Organ Pipe Cactus National Monument, scientists and managers are 11 identifying groundwater source areas. Upper Delaware Scenic and Recreational River is 12 quantifying minimum flows necessary for protecting endangered dwarf wedgemussels. 13 Adaptive management using experimental flows in Grand Canyon National Park below 14 Glen Canyon Dam is helping to develop a flow regime that supports endangered fish, 15 sediment, recreation, and hydropower generation. Some park units are actively removing 16 dams (e.g., Glines Canyon and Elwha Dams in Olympic National Park), purchasing water 17 rights from previous owners in order to protect water flows (e.g., Zion National Park, 18 Cedar Breaks National Monument, Craters of the Moon National Monument), and 19 restoring wetlands, stream banks, and wildlife habitat in areas affected by logging (e.g.,20 Redwoods National Park, St Croix National Scenic Riverway) or road construction (e.g., 21 Klondike Gold Rush NHP).

22

23 Current wildlife management policies in national parks have been shaped by a 24 combination of strong criticism of past wildlife management practices in Yellowstone 25 and Rocky Mountain National Parks (Sellars, 1999) and by scientific research that has 26 highlighted the role of parks as refuges for native wildlife. Individual parks manage their 27 wildlife differently on the basis of history, current land use adjacent to the park, 28 ecological feasibility, public sentiment, and legal directives. Large ungulates and 29 carnivores attract much management attention, and there have been many studies on 30 carrying capacity and the feasibility of reintroducing certain species in national parks. 31 Reintroduction of gray wolves into Yellowstone National Park was accomplished in 1995 32 and 1996 after extensive study and environmental assessment. The number of packs and 33 reproduction of individual wolves has increased substantially since the reintroductions. 34 There have been remarkable effects to the entire trophic cascade and Yellowstone 35 ecosystem as a result of the wolves' hunting tactics and behavioral changes among 36 ungulates. Changes have occurred in vegetation and habitat for many other species, 37 including songbirds, beaver, and willows in response to restructuring the Yellowstone 38 food chain (Ripple and Beschta, 2005). 39 40 Restoration of bighorn sheep illustrates another successful application of contemporary 41 wildlife ecology to park management. A geospatial assessment of the existence and

41 when ecology to park management. A geospatial assessment of the existence and 42 quality of habitat for bighorn sheep within 14 western national parks from which bighorn

43 sheep had been extirpated found that only 32% of the available area could support

44 reintroduced populations (Singer, Bleich, and Gudorf, 2000). By reintroducing bighorn

45 sheep only to areas with adequate habitat quality and quantity, managers have facilitated

46 establishment of stable reproducing populations.

SAP 4.4. Adaptation Options for Climate-Sensitive Ecosystems and Resources | National Parks

1

2 Many other examples, from restoring nesting populations of Kemp's Ridley sea turtles at 3 Padre Island National Seashore to directing more NPS funding toward protecting listed 4 species whose need is most immediate, illustrate species-specific management activities 5 that occur within park boundaries (Fig. 4.7). Management summaries have been 6 completed for almost all of the 284 threatened and endangered species that occur in the 7 national parks. The summaries that relate basic biological information to recovery goals 8 for species are posted on a Web site in a form that is accessible to resource managers 9 (National Park Service, 2004d). 10 11 12 13 Figure 4.7. Kemp's Ridley hatchlings heading for the water at a hatchling release. 14 Photo courtesy National Park Service, Padre Island National Seashore. 15 16 At least two parks, Great Smoky Mountains and Point Reyes National Seashore, have

17 embarked on All-Taxa Biodiversity Inventories (ATBIs) to catalog all living species of 18 plants, vertebrates, invertebrates, bacteria, and fungi. Inventories are a critical first step 19 toward tracking and understanding changes in species richness and composition. Through 20 the Natural Resource Challenge, more than 1,750 park inventory data sets have recently 21 been compiled. For all natural national parks, these sets of data include natural resource 22 bibliographies, vertebrate and vascular plant species lists, base cartography, air and water 23 quality measures, the location and type of water bodies, and meteorology. Additional 24 inventories of geologic and vegetation maps, soils, land cover types, geographic 25 distributions and status of vertebrates and vascular plants, and location of air quality

26 monitoring stations are in progress.

27

Efforts to address regional landscape and hydrologic alteration occur in some park areas,
and have been initiated either by individual parks or their regional partners. The Greater
Yellowstone Coordinating Committee (Box 4.5), and the Comprehensive Everglades
Restoration Plan—which includes Everglades, Big Cypress National Preserve, and
Biscayne National Parks—are two examples of large multi-agency efforts targeting
landscape and hydrologic rehabilitation or protection. Some management within park

units has also attempted to alleviate fragmentation. For example, road underpasses have
 been constructed for desert tortoises in Joshua Tree National Monument.

36

As part of the NPS commitments within the National Invasive Species Management Plan,
Seventeen Exotic Plant Management Teams operating under the principles of adaptive
management serve more than 200 park units (National Invasive Species Council, 2001).
Exotic Plant Management Teams identify, develop, conduct, and evaluate invasive

41 species removal projects. Modeled after rapid response fire management teams, crews

42 aggressively control unwanted plants. Mechanical, chemical, and cultural management

43 methods and biological control techniques are all used in the effort to rapidly remove

44 unwanted plant species. Exotic plant management teams work collaboratively with the

U.S. Department of Agriculture, other bureaus in the Department of the Interior, state and
 local governments, and non-governmental organizations such as the Rocky Mountain Elk

DRAFT: DO NOT QUOTE OR CITE

1 Foundation to control invasive plants, many of which are common across extensive areas.

- 2 In 2004, 6,782 acres with invasive plants were treated in national park units, and 387
- 3 were restored (National Park Service, 2004b).
- 4

5 If invasive insects, either native or alien, are considered a threat to structures or the

- 6 survival of valued flora, they may be treated aggressively. Direct management
- 7 interventions include use of biocides, biological control, and plant removal in
- 8 "frontcountry" areas where safety and visitor perception are paramount. Non-native
- 9 diseases are another major threat to native plants and animals. White pine blister rust
- 10 (Cronartium ribicola), for instance, has caused die-offs of five-needled pines in western
- 11 and Midwestern parks.
- 12

13 Because most sources of pollution are outside national park boundaries, NPS air and 14 water managers work with state and federal regulatory agencies that have the authority to 15 implement pollution control by requiring best management practices and adhering to air 16 and water quality standards. Unlike many resource management programs that operate in 17 individual parks, there is national oversight of air quality issues for all national parks. The 18 Clean Air Act and the Wilderness Act set stringent standards for air quality in all 49 19 Class I Parks (those parks with the highest level of air quality protection), and the NPS 20 Air Quality Program actively monitors and evaluates air quality in these parks, notifying 21 the states and EPA when impairment or declining trends in air quality are observed. 22 Rocky Mountain National Park provides an example of a successful program to reduce 23 nitrogen deposition. A synthesis of published research found many environmental 24 changes caused by increasing atmospheric nitrogen deposition. NPS used the information 25 to convince the state of Colorado to take action, and NPS, Colorado, and EPA now have 26 a plan in place to reverse deposition trends at the park. The Air Quality Program recently 27 completed a risk assessment of the effects of increasing ozone concentrations to plants 28 for all 270 natural resource parks (Kohut, 2007), and has planned a similar risk 29 assessment of the potential for damage from atmospheric nitrogen deposition. 30 31 A baseline water quality inventory and assessment for all natural resource national parks

is scheduled for completion in 2007, and 235 of 270 park reports were completed as of
2006. Reports are accessible online (National Park Service, 2004a), and electronic data
are provided to individual parks for planning purposes. Measurement, evaluation of
sources of water pollution, and assessment of biological effects currently are carried out
by individual parks, with support from the NPS and USGS Water Resources Divisions.

- 37 Most routine water quality monitoring is related to human health considerations.
- 38

A number of low-lying coastal areas and islands are at high risk of inundation as climate
 changes. The NPS Geologic Resources Division, in partnership with the USGS,

- 41 conducted assessments of potential future changes in sea level. The two agencies used
- 42 results of the assessments to create vulnerability maps to assist NPS in managing its
- 43 nearly 7,500 miles of shoreline along oceans and lakes. Vulnerability was based on risk
- 44 of inundation. For example, the USGS coastal vulnerability index has rated six of seven
- 45 barrier islands at Gulf Islands National Seashore highly vulnerable to sea level rise; the
- 46 seventh island was rated moderately vulnerable (Pendleton *et al.*, 2007).

1 4.2.4 Sensitivity of NPS Goals to Climate Change

Climate change will severely challenge NPS as it strives to protect natural processes and
resources. The goals in the enabling language of the NPS, including the words
"conserve" and "unimpaired," have a much better chance of being met when scientific
principles are applied (Parsons, 2004). Science-based management principles will be
even more important as park managers attempt to achieve these goals in the context of
climate change.

8

9 One of the biggest challenges revolves around protection and restoration of native 10 species. The Natural Resource Challenge distinguishes between native and nonnative 11 plants, animals, and other organisms, and recommends non-natives are to be controlled 12 where they jeopardize natural communities in parks. However, species distributions will 13 change, and indeed are already changing, as the climate warms. Changing distributions 14 are evident in observations of gradual migrations (e.g., northward and higher elevation 15 observations of many species; Edwards et al., 2005; Parmesan, 2006) and in massive 16 diebacks (e.g., piñon mortality in Bandelier National Monument; Allen, In Press). A 17 recent study suggests that by 2100 between 4% and 39% of the worlds land areas will 18 experience combinations of climate variables that do not currently exist anywhere on 19 Earth, and a biological response unprecedented in human history (Williams, Jackson, and 20 Kutzbach, 2007). Individual species, constrained by different environmental factors, will 21 respond differently, with the result that some species may vanish, others stay in place, 22 and new arrivals appear (Saxon et al., 2005). This type of ecosystem reshuffling will 23 occur in national parks as well as other places, straining the ability of NPS to meet its 24 goals.

25

26 Resistance to change in an attempt to maintain desired species assemblages is certainly 27 being contemplated, if not actually practiced in many parks. Yet even if maintenance of 28 representative current biotic communities is possible as climate changes, such 29 maintenance may not be desirable. A community composition and structure that is 30 maintained entirely by human intervention may be inherently unstable to novel 31 environmental conditions and prone to sudden, complete loss, with potentially 32 undesirable cascading effects (Harris et al., 2006). For example, if active management 33 maintains a certain vegetation association in a given location despite significant climatic 34 changes, all vegetation cover might be lost if a precipitating event such as a drought, fire,

- 35 or pathogen outbreak occurs.
- 36

37 NPS goals of providing visitor services such as interpretation and protection will not be 38 directly altered by climate change, although programs will need to adapt. National parks 39 will remain highly desirable places for people to visit, but climate change may cause 40 visitation patterns to shift in season or location. Climate change will alter the length of 41 visitor seasons in many parks; coastal and mountain parks may see increased visitation, 42 while desert parks may see decreased visitation during summer months. Unpredictable 43 weather may strain visitor safety services. Interpretation efforts can play an important 44 role in educating park visitors about changes occurring in national parks and what the 45 park is doing to manage or reduce the impacts of those changes. Interpretation may also

be a good way to engage the public in meaningful discussions about what climate change
 means for ecosystems and valued species within them.

3 4.3 Adapting to Climate Change

4 4.3.1 Coming to Terms with Uncertainty

5 Predicting climate change and its effects poses a variety of challenges to park managers. What is likely to happen? What potentially could happen? Do we have any control over 6 7 what happens? The answers to these questions are associated with substantial 8 uncertainties, including uncertainties particular to management of natural resources 9 (Rittel and Webber, 1973; Lee, 1993; Regan, Colyvan, and Burgman, 2002). Resource 10 uncertainties can be separated into two categories (Lee, 1993): the first type, technical 11 and scientific uncertainty, centers on what we do and do not know about future climate 12 change effects and our ability to ameliorate them. The second type, *social uncertainty*, 13 focuses on our cultural and organizational capability to respond. 14 15 There is considerable uncertainty in predictions, understanding, and interpretation of 16 climate change and its effects. Managers must consider at least three different categories 17 of climate change impacts, each associated with a different level of uncertainty: 18 foreseeable or tractable changes, imagined or surprising changes, and unknown changes. 19 20 Predictions of climate change are generally accepted if changes are foreseeable; evidence 21 already exists that many of these predictions are accurate. For instance, we can predict 22 with high confidence that atmospheric carbon dioxide concentrations will increase, sea 23 levels will rise, snow packs across most of North America will shrink, global temperature 24 will increase, fire seasons will become longer and more severe, and the severity of storms 25 will increase (IPCC, 2007). We refer to a given change as foreseeable if there is a fairly 26 robust model (or models) describing relationships between system components and 27 drivers, and sufficient theory, data, and understanding to develop credible projections 28 over the appropriate scales. We cannot project precisely the magnitude of foreseeable 29 changes, but we can quantify the distribution of probable outcomes. For example, a 40-30 year record shows that snow is melting increasingly earlier in the spring in the Sierra 31 Nevada, Cascade Range, and New England (Stewart, Cayan, and Dettinger, 2005; 32 Hodgkins and Dudley, 2006). We also have understanding from the physical sciences of 33 why the timing of snowmelt is likely to change in regions with winter and spring 34 temperatures between -3 and 0°C as the climate warms (Knowles, Dettinger, and Cayan, 35 2006). Foreseeable changes are sufficiently certain that park managers can begin 36 planning now for effects of earlier snowmelt on river flow, fishes and other aquatic 37 species, and fire potential. Such plans for aquatic organisms could include establishing 38 refugia for valued species at risk, removing barriers for natural species migrations, or 39 even conducting assisted migrations. As the risk of fire increases, planners might 40 consider moving infrastructure out of fire-prone areas and restricting visitor access to 41 fire-prone areas during fire seasons for safety reasons. Planners may also need to consider 42 how to manage for increased smoke-related health alerts and possibly increased 43 respiratory emergencies in parks.

44

The second category of climate change includes changes that are known or imaginable, 1 2 but difficult to predict with high certainty and may include changes with which we have 3 little or no past experience or history. It can also include effects of changes in systems for 4 which there is a great deal of experience. For example, nonlinear interactions among 5 system components and drivers could reduce the certainty of predictions and generate 6 unexpected or surprising dynamics. Surprises may present crises when the ecological 7 system abruptly changes into a qualitatively different state. For example, a November 8 2006 storm that caused severe flooding and damage in Mount Rainier National Park was 9 surprising, because a storm of this magnitude had not been observed previously. An 10 example of change that is known but difficult to project is rapid and extensive dieback of 11 forests and woodlands from climate-induced physiological stress, and in some cases, 12 associated insect outbreaks. Forest mortality in the Jemez Mountains of northern New 13 Mexico had occurred before; the lower extent of the ponderosa pine zone in Bandelier 14 National Monument retreated upslope by as much as 2 km in less than five years in response to severe drought and an associated outbreak of bark beetles in the 1950s (Allen 15 16 and Breshears, 1998; Allen, In Press). Planning for these rare but major events requires 17 that mechanisms be put in place to reduce the damage caused by those events. In some 18 instances, minimizing the ecological effects of sudden changes in system state might 19 require removing infrastructure or maintaining corridors for species migration. 20 21 The third category of climate change is unknown or unknowable changes. This group 22 includes changes and associated effects that have not previously been experienced by 23 humans. Perhaps the greatest uncertainties in predicting climate change and its effects are 24 associated with the interaction of climate change and other human activities. The 25 synergistic and cumulative interactions among multiple system components and stressors, 26 such as new barriers or pathways to species movement, disruption of nutrient cycles, or

- the emergence of new diseases, will create emerging ecosystems unlike any ever seen
- 28 before.
- 29

30 **4.3.2** Approaches to Management Given Uncertainty

31 When confronting a complex issue, it is tempting to defer action until more information 32 or understanding is gained. Continuing studies and evaluations almost always are 33 warranted, but not all actions can or should be deferred until there is unequivocal 34 scientific information. Scenario planning and knowledge gained from research and 35 adaptive management practices can help with decision-making and point toward 36 implementation of actions to manage natural resources in the face of substantial 37 uncertainty. Ideally, actions should be taken that are robust to acknowledged uncertainty. 38 It is critical to develop and implement frameworks that allow the NPS to learn from 39 implementation of policies, regulations, and actions. 40

- 41 National parks are complex systems. John Muir wrote "When we try to pick out anything
- 42 by itself, we find it hitched to everything else in the universe" (Muir, 1911). Species co-
- 43 occur, influenced by physical, chemical, and biological conditions. Parks are surrounded
- 44 by lands that are managed with different goals and objectives. Although few problems
- 45 can be solved easily, the adoption of a systems approach to management, where living

1 resources are evaluated in connection with the environment with which they interact, 2 increases the probability of achieving park objectives. The two major factors that 3 influence selection of strategies for managing complex resource systems are the degree 4 (and type) of uncertainty and the extent to which key ecological processes can be 5 controlled (Fig. 4.8). Uncertainty can be qualitatively evaluated as low or high. Ability to control an ecological process depends on the process itself, the responsible management 6 7 organization or institution, and the available technology. For example, supply of surface 8 water can be manipulated upstream from some national parks, such as Everglades or 9 Grand Canyon. 10 11 12 13 Figure 4.8. Scenario planning is appropriate for systems in which there is a lot of 14 uncertainty that is not controllable. In other cases optimal control, hedging, or 15 adaptive management may be appropriate responses. Reprinted from Peterson, 16 Cumming, and Carpenter (2003). 17 18 **Optimal Control and Hedging** 19 The strategic approaches in Fig. 4.8 provide a broad set of tools for resource 20 management. Each tool is appropriate for certain types of management, and while not 21 interchangeable, the lessons learned from application of one can and should inform the 22 decisions on whether and how to employ the others. Most approaches toward current 23 resource management in the NPS are appropriate when uncertainty is low. That is, most 24 management is based on either an optimal control approach or a hedging approach. 25 However, the attributes and effects of climate change present sufficient uncertainties to 26 NPS managers that adaptive management or scenario development are much more 27 appropriate than optimal control or hedging. 28 29 Fire and wildlife management as currently practiced are examples of optimal control. 30 Many fire management plans are developed and implemented by controlling the timing— 31 and hence the probable impact-of fire to achieve an optimal set of resource conditions. 32 Control of wildlife populations through culling, birth control, or reintroduction of top 33 predators is based on concepts about limits such as carrying capacity. Physical removal of 34 invasive plants exemplifies optimal control. Hedging strategies involve management that 35 may improve fitness or survival of species. For example, placing large woody debris in a 36 stream to improve fish habitat is essentially a hedging strategy. 37 38 **Scenario-Based Planning** 39 Scenario-based planning is a qualitative, or sometimes quantitative process that involves 40 exploration and articulation of a wide set of possible or alternative futures (Carpenter, 41 2002; Peterson, Cumming, and Carpenter, 2003; Raskin, 2005). Each of these alternative

- 42 scenarios is developed through a discourse among knowledgeable persons, and is
- 43 informed by data and either conceptual or simulation models. Scenarios are plausible—
- 44 yet uncertain—stories or narratives about what might happen in the future. Scenario
- 45 development is used routinely to assess a variety of environmental resource issues
- 46 (National Research Council, 1999). Park Service managers, along with subject-matter

1 experts, apply existing knowledge to conduct scenario planning related to climate change

2 and resources of interest. Research into the rate, extent, or permanence of climate change-

3 induced impacts on species and ecosystems of interest can inform the scenarios. Either

4 passive or active contingency plans can be deployed for both (1) trends that are observed

5 and have a high probability of continuing, and (2) events with low probability but high

6 risk that result from any combination of climate change and other stressors.

7

8 Scenario planning and development of contingency plans can lead to several levels of
9 preparedness. For example, plans can be constructed to trigger action if a threshold is
10 crossed, similar to current air quality regulations for ozone. In addition to mandatory

reductions in ozone precursor emissions, there are strong economic penalties imposed on

12 the ozone-producing region by EPA when allowable ozone levels are exceeded. Plans

13 could include management "drills" to prepare for low, but real, probabilities of an

14 extreme event (fire drills are an example we are all familiar with). Scenarios should be

15 built around consideration of how climate change will affect current resource

16 management issues. If current habitat recovery plans for endangered species, for instance,

17 do not take future climate change into account, recovery goals may not be met.

18

19 Adaptive Environmental Assessment and Management

20 Adaptive environmental assessment and management refers to a set of processes to

21 integrate learning with management actions (Holling, 1978; Walters, 1986; Lee, 1993).

22 The processes focus on developing hypotheses or explanations to describe 1) how

23 specific ecological dynamics operate and 2) how human interventions may affect the

24 ecosystem. Adaptive environmental assessment is substantially different from

25 environmental assessments routinely conducted within frameworks such as NEPA. The

26 NEPA process presumes certainty of impacts and outcomes, and generally minimizes or

27 ignores uncertainties. Adaptive environmental assessment and management, by contrast,

highlights uncertainty. Managers design actions that specifically test uncertainties about

ecosystem dynamics and outcomes of proposed interventions. The objectives of

30 management actions explicitly include learning (hence reduction of uncertainty).

31 Adaptive management views policies as hypotheses and management actions as

32 treatments that are structured to "test" desired outcomes.

33

34 Adaptive management can be either active or passive. Active adaptive management

35 involves direct manipulation of key ecological processes to test understanding of

36 relationships among system components and drivers and to examine the effects of

37 policies or decisions, such as the flood release experiments of 1996 and 2004 in the

38 Grand Canyon (Walters *et al.*, 2000). Passive adaptive management uses natural

39 variability in ecological processes to evaluate how systems might respond to

40 interventions such as an experimental water delivery program in the Everglades (Walters,

41 Gunderson, and Holling, 1992; Light, Gunderson, and Holling, 1995). Whether active or

42 passive, information gathered throughout the iterative adaptive management cycle is used

43 to assess hypotheses, increase ecological understanding, and refine management (Walters

44 and Holling, 1990).

45

1 Adaptive management has been successful in large-scale systems that meet both

- 2 ecological and social criteria: sufficient ecological resilience to deterministic and
- 3 stochastic change, and a willingness to experiment and participate in a formal structure
- 4 for learning. Ecological resilience, or the capacity for renewal in a dynamic environment,
- 5 buffers the system from the potential failure of management actions that unavoidably
- 6 were based upon incomplete understanding. Resilience allows managers the latitude to
- 7 learn and change. Trust, cooperation, and other forms of social capital are necessary for
- 8 implementing management actions that are designed to meet learning and other social
- 9 objectives.
- 10

11 Safe-to-Fail Strategies

12 Because the uncertainties associated with predictions of climate change and its effects are 13 substantial, expected outcomes or targets of agency policies and actions have some

- 14 probability of being incorrect. Accordingly, NPS could take the robust approach of
- 15 designing actions that are "safe to fail." That is, even though managers intend to
- 16 implement a "correct" action, they and their supervisors recognize that failure may occur.
- 17 A safe-to-fail policy or action is one in which the system can recover without irreversible
- 18 damage to either natural resources or human resources (*e.g.*, careers and livelihoods).
- 19 This type of approach is employed in other fields, such as engineering systems (e.g., air
- 20 traffic control, or electric power distribution) where uncertainty is actively managed
- 21 through flexible designs that adjust to changing conditions (Neufville, 2003). One low
- tech example of where safe to fail strategies are already used in NPS resource
- 23 management is in attempting to control invasive feral hogs. Feral hogs are common to
- 24 many parks in the southeastern United States, California, the Virgin Islands, and Hawaii.
- The hogs are opportunistic omnivores whose rooting profoundly disrupts natural
 communities and individual populations, and facilitates establishment of invasive plants.
- 27 Hogs compete directly with native wildlife for mast, prey on nests of ground-nesting
- birds and sea turtles, and serve as reservoirs for a variety of serious wildlife diseases and
- 29 parasites. Fencing, hunting, and trapping efforts to eliminate feral hog populations in
- 30 national parks often fail; either removal operations are unsuccessful or native plant and
- 31 animal populations do not recover. Yet control tactics and restoration activities can be
- 32 modified and managed adaptively as information accrues on probabilities of success
- associated with different sets of ecological conditions and interventions.
- 34

Although not desired, failures provide tremendous opportunities for learning. Learning
 from mistakes and successes is a critical part of adaptation to climate change. As climate
 changes, even the most well-reasoned actions have some potential to go awry. The
 wisdom, experience, and empirical data of front line managers, resource management
 personnel, and scientific staff needs to be protected, preserved, and expanded.

- 40
- 41 Acceptance of a gradient between success and failure might foster greater creativity in
- 42 resource management and remove the need to assign blame. Shifting attitudes about
- 43 failure increases institutional capacity to capture and expand learning. Punishing
- 44 managers whose proactive management efforts fail may create an environment in which
- 45 managers are risk-averse and act only on the basis of what is known with certainty.

14.3.3Incorporating Climate Change Considerations into Natural Resource2Management

3 Given that recent climate changes and climate variations are already beginning to have 4 effects on natural systems, and warming trends are projected into the next century (IPCC, 5 2007), it is prudent to begin to implement adaptation strategies as soon as possible. The 6 importance of action in national parks extends well beyond the parks themselves. The 7 value of national parks as minimally disturbed refugia for natural processes and 8 biodiversity becomes more important with increasing alteration of other lands and waters. 9 Many parks have received international recognition as Biosphere Reserves or World 10 Heritage sites because of their transcendent value worldwide. If protection of natural 11 resources and processes is to be achieved during the coming decades of climate change, 12 Park Service managers need to first identify what is at risk, define the baselines, or 13 reference conditions, that constitute "unimpaired" in a changing world, decide the 14 appropriate scales at which to manage the processes and resources of national parks, and 15 finally set measurable targets of protection by which to measure success or failure over time (Box 4.6). All of these actions require intimate and iterative connection between 16 17 scientific research and resource management. Managers define research needs in consultation with scientists; researchers evaluate the trends and the range of possible 18 19 outcomes from climate change using long-term data, regional surveys, experiments, and 20 models. Continuous dialog between scientists and managers will build the greatest 21 possible understanding of the threats, consequences, and possible actions related to 22 climate change (Box 4.7).

23

24 Identify Resources and Processes at Risk from Climate Change

25 The first activity is to identify the important park processes and resources that are likely 26 to change as a result of climate change. This should take place within each park, but the 27 exercise should occur at the network, regional, and national scale as well, in order to 28 prioritize which resources will respond most rapidly, thus warranting immediate 29 attention. It begins with characterizing potential future climate changes, and 30 systematically considering resources susceptible to change under future climates. This 31 can be accomplished through summaries of the literature, guided research, gatherings of 32 experts, and workshops where scientists and managers engage in discussing risks to 33 resources. Some of this may have already been done during the process of identifying 34 vital signs for the Inventory and Monitoring Program. Park managers may wish to rank 35 resources and processes according to how susceptible they are to changes in climate 36 based on the rapidity of expected response, the potential for adaptation opportunities (or 37 conversely, the threat of endangerment), the "keystone" effect (*i.e.*, species or processes 38 that have disproportionate effects on other resources), and the importance of the species 39 or resources to meeting the park's management goals.

40

41 Develop Monitoring and Assessment Programs for Resources at Risk from Climate 42 Change

43 In periods of accelerated change, it is critical to understand and evaluate the nature of

- 44 change. As part of the NPS Inventory and Monitoring Program, every national park has
- 45 established a number of vital signs for monitoring change over time; these vital signs lists
- should be reviewed in order to ensure they are adequate to capture climate-caused

1 changes. If they are not, the list of vital signs and the frequency with which they are

2 measured may need to be amended. Increasingly, ground-based monitoring can and

- 3 should be augmented with new technologies and remote sensing. NPS maintains 64 sites
- 4 as part of the Global Fiducial Program, which collects high-resolution geospatial data for
- 5 predetermined sites over a period of years to decades (National Park Service, 2007c).
- 6 Global Fiducial represents an important, and underutilized, type of information that has
- 7 much to offer to national parks. Collaborations with universities and other agencies can
- 8 accelerate the ability of NPS to obtain useful data that can be incorporated into adaptive
- 9 management. Collaborations with other information gathering and assessment
- 10 programs—such as programs of the USGS and National Science Foundation, including
- 11 the NEON and the LTER networks—present benefits to all partners by developing broad
- 12 integrated analyses.
- 13

14 Assessment involves tracking the vital signs and their major drivers of change to evaluate 15 the presence of trends or thresholds. While it is important to look at the data that show 16 what happened in the past, it is critically important to use monitored information to 17 forecast potential future trends or events. Forecasting allows management intervention in 18 advance of some undesired change, and can be conducted with simple extrapolations of 19 monitored data. Simulation and statistical models are invaluable tools for forecasting 20 future events, but they need to be parameterized with physical and biological information, 21 and validated against existing records. The data requirements for models, therefore, need

- 22
- 23

24 Define Baselines or Reference Conditions for Protection or Restoration

to be considered when choosing which environmental attributes to monitor.

25 As the change in biological assemblages plays out in our national parks, certain common 26 sense actions should be undertaken, among them establishment of quantifiable and 27 measurable baseline conditions that describe current or unimpaired (not necessarily the 28 same thing) conditions, and routine monitoring of select indicators that can be used to 29 measure change. Philosophical discussions will need to take place regarding the 30 legitimacy of novel ecosystems made up of previously unrepresented species (Hobbs et 31 al., 2006). Natural migrations of plants and animals from outside park boundaries will 32 occur, indeed will need to occur, as individual species seek favorable climatic conditions. 33 The distinction between "welcome" and "unwelcome" new arrivals will need to be 34 addressed.

35

36 As part of this exercise, national park managers may need to address whether protecting 37 or recovering certain processes or resources will be possible and what the ramifications 38 are if such ends are not attainable. Individual species, such as the pika-a small-bodied 39 mammal related to rabbits and hares that lives on isolated mountains in the Great Basin, 40 Rocky Mountains, and Sierra Nevada-or features, such as glaciers in Glacier National 41 Park, are extremely vulnerable to climate change (Beever, Brussard, and Berger, 2003; 42 Hall and Fagre, 2003; Grayson, 2005). Ramifications are economic as well as ecological. 43 With limited resources, NPS will have hard decisions in the coming years over how to 44 manage most effectively.

45

46 Develop and Implement Management Strategies for Adaptation

1 Developing and implementing strategies for adaptation to climate change will require

2 NPS managers to adopt a broad array of tools well beyond control and hedging strategies.

- 3 Current management practices may not be effective under future climates. Some4 strategies include:
- 5

22

6 Diversify the portfolio of management approaches. Because climate change is 7 complex and predictions often have high levels of uncertainty, diverse 8 management strategies and actions will be needed. It is important to think broadly 9 about potential environmental changes and management responses and not be 10 constrained by history, existing policies and their interpretation, current practices, and traditions. Initial assessments of effective approaches in general or specific 11 12 environmental circumstances can be informed by the degree of uncertainty in 13 management outcomes and the potential for control through human intervention. 14 Managers can hedge bets and optimize practices in situations where system 15 dynamics and responses are fairly certain. In situations with greater uncertainty, 16 adaptive management can be undertaken if key ecosystem processes can be 17 manipulated. In all situations, capacity to project changes and manage adaptively will be enhanced by scenario development, planning, and clear goals. Scenario 18 19 development can rely primarily on qualitative conceptual models, but is more 20 likely to be effective when data are available to characterize key system 21 components, drivers, and mechanisms of responses.

23 Plan, and manage, for inevitable changes. New climate conditions and 24 assemblages are likely to favor opportunistic species such as non-native grasses, 25 pests, and diseases (Lovejoy, 2007). It is possible that invasive species cannot be controlled before native species are extirpated (Box 4.8). Potential responses may 26 27 include aggressive efforts to prevent invasion of non-native species in specific 28 locations at which they currently are absent and future conditions may remain 29 favorable for native species. Managers might "help" individuals of a favored 30 species through transplanting them, or perhaps consider conceding the loss of the 31 species. 32

33 Although in many cases restoration and maintenance of natural biotic 34 communities may become impossible or undesirable, useful efforts might be 35 directed toward maintenance of ecosystem function and regional native species assemblages. For example, even if a particular vegetation community on a 36 landscape is "unnatural" in the sense that it had no past analog (and may even 37 38 contain some non-native species and "displaced natives," species native to nearby 39 bioregions that for the first time have migrated into a particular protected area in 40 response to climatic changes), it may serve to maintain regional native 41 biodiversity. Of at least equal importance, the "unnatural" vegetation maintains 42 ecosystem functions such as providing food and habitat for wildlife, preserving 43 soil, and regulating hydrologic processes. 44

Accelerate the capacity for learning. Given the magnitude of potential climate
 changes and the degree of uncertainties about specific changes and their effects on

1

2

3

4

5

6

7

8

9

national parks, park managers, decision makers, scientists, and the public will need to learn quickly. Some amount of uncertainty should not be an excuse for inaction, since inaction can sometimes lead to greater harm than actions based on incomplete knowledge. Adaptive management—the integration of ongoing research, monitoring, and management in a framework of testing and evaluation—will facilitate that learning. Bringing together experts at issuespecific workshops can rapidly build understanding. Application of safe-to-fail approaches also will increase capacity for learning and effective management.

- 10 Assess, plan, and manage at multiple scales. Complex ecological systems in national parks operate and change at multiple spatial and temporal scales. As 11 12 climate changes, for example, the ranges of some species will shrink, whereas the 13 ranges of others will expand beyond park borders. The scales at which ecological 14 processes operate often will dictate the scales at which management institutions 15 must be developed. Migratory bird management, for instance, requires 16 international collaboration; large ungulates and carnivores require regional 17 collaboration; both are examples of where park managers cannot be effective working solely within park boundaries. Similarly, preparation for rapid events 18 19 such as floods will be managed very differently than responses to climate impacts 20 that occur over decades. Species may be able to move to favorable climates and 21 habitats over time if there is appropriate habitat and connectivity. There are 22 several examples of management of park resources within larger regional or 23 ecosystem contexts. The Greater Yellowstone Coordinating Committee, and the 24 Southern Appalachian Man and the Biosphere (SAMAB) Program are building 25 relationships across jurisdictional boundaries that will allow effective planning for species and processes to adapt to climate change. These ecoregional consortia 26 27 should serve as models for other park areas as they begin to address the multiple 28 challenges that emanate from outside park boundaries (Box 4.9). 29
- 30 *Reduce other human-caused stressors to park ecosystems.* In addition to the direct 31 consequences of climate change to park resources, we know that interactions of 32 climate with other stressors will have major influences on national park resources 33 (McKenzie et al., 2006). Therefore, one of the most basic actions park managers 34 can take to slow or mitigate some effects of climatic change is to reduce the 35 magnitude of other disturbances to park ecosystems (e.g., Hansen, Biringer, and Hoffman, 2003; Welch, 2005). Minimizing sources of pollution, competition 36 37 between non-native and native species, spread of disease, and alteration of natural 38 disturbance regimes should increase ecosystem resilience to changing climate. 39 Some combination of these stressors affects every one of the 270 natural national 40 parks either directly or indirectly. Reducing threats and repairing damage to 41 natural resources is the major purpose of the Natural Resource Challenge, among 42 other NPS programs; the synergistic effect of other disturbances with climate 43 change increases the urgency for getting other threats under control. The 44 interactions between these drivers and climate change can lead to nonlinear 45 ecological dynamics, sometimes causing unexpected or undesired changes in populations or processes (Burkett et al., 2005). Once an ecosystem shifts from 46

2 3

1

one state to another, it may be very difficult to return it to its prior desirable state (Gunderson and Holling, 2002). Strategies that enable natural processes and species to adapt naturally to climate change should be pursued to the greatest extent possible.

4 5 6

7

8

9

10

11

12

13

Nurture and cultivate human resources. The NPS is endowed with a wealth of human resources in terms of the wisdom, experience, dedication and understanding of its staff and affiliated personnel (such as advisory groups, research scientists, and volunteers). That human capital should be protected and preserved concurrent with natural resources. Promote training, continuous inquiry, an atmosphere of respect, allowance for periodic failure, and personal initiative. Allow time, also, for managers and resource practitioners to step back from their daily routines once or twice a year to take in broad strategic views of national park resources, their stressors, and management approaches.

14 15

16 Use Parks to Demonstrate Responses to Climate Change

17 The goodwill of Americans toward national parks means that they can be used as 18 examples for appropriate behavior, including mitigation strategies, education, and 19 adaptive natural resource management. The NPS is well aware of its ability to serve as an 20 example, and is rapidly becoming a "green" leader through its Climate Friendly Parks 21 Program, a partnership between NPS and EPA (Box 4.10). There is an initial cost to 22 change operations in response to climate change, but the tradeoff between that cost and a 23 high certainty of long-term tangible benefits makes decisions easier to make and 24 implement. It is also fairly easy to incorporate information about the causes and effects of 25 climate change into park education and interpretation activities. National parks offer 26 tremendous opportunities for increasing ecological literacy, and park staff rely on sound 27 science in their public education efforts.

28

No-regrets activities for national park operations, education, and outreach have already
begun. The Climate Friendly Parks program is visionary in its efforts to inventory
greenhouse gas emissions from parks, provide park-specific suggestions to reduce
greenhouse gas emissions, and help parks set realistic emissions reduction goals.

33 Education and outreach are addressed in the Climate Friendly Parks program with

34 materials for educating staff and visitors about climate change. NPS's Pacific West

35 Regional Office has been proactive in educating western park managers on the issues

related to climate change, as well as promoting messages for communication to the public

and actions for addressing the challenge of climate change. Expansion of this type of

38 proactive leadership is needed.

39 **4.4 Case Study: Rocky Mountain National Park**

40 Rocky Mountain National Park (RMNP), Colorado, is just beginning to consider how to

41 meet its mission in a rapidly changing climate. Park managers know RMNP has some

42 highly vulnerable, and visible, resources, including glaciers and alpine tundra

43 communities, but there is high uncertainty regarding just how vulnerable they are, how

- 44 rapidly change might occur, or what to do. As such, RMNP is a good example of the state
- 45 at which most parks find themselves as they confront resource management in the face of

climate change. The following case study describes RMNP's first attempt to take stock of
 the park with respect to climate change, and begin to think about management.

3 4.4.1 Park Description and Management Goals

4 RMNP was established in 1915 and "is dedicated and set apart as a public park for the benefit and enjoyment of the people of the United States ... with regulations primarily 5 aimed at the freest use of the said park and for the preservation of natural conditions and 6 7 scenic beauties..." (U.S. Congress, 1915). The park is located in the Front Range of the 8 Rocky Mountains, the first mountain range west of the Great Plains. RMNP's wide 9 elevation gradient-from 8,000 to more than 14,000 feet-includes montane forests and 10 grasslands, old-growth subalpine forests, and the largest expanse of alpine tundra in the 11 lower 48 states. More than 150 lakes and 450 miles of streams form the headwaters of the 12 Colorado River to the west, and the South Platte River to the east. Rich wetlands and 13 riparian areas are regional hotspots of native biodiversity. Several small glaciers and rock 14 glaciers persist in east-facing circue basins along the Continental Divide. The snow that 15 accumulates in these basins each winter provides water that supports downstream cities 16 and agricultural activities in Colorado and neighboring states. The park is home to 17 populations of migratory elk, mule deer, and bighorn sheep; many plant and animal 18 species that live in the alpine, including white-tailed ptarmigan, pika, and yellow-bellied 19 marmot; and several endangered species, including the boreal toad and the greenback 20 cutthroat trout.

 $\frac{1}{21}$

22 Rocky Mountain National Park is not large compared with other western national parks; 23 it is slightly larger than 415 square miles. Yellowstone, for comparison, is 3,432 square 24 miles. RMNP is bordered on all four sides by national forests. The Roosevelt National 25 Forest surrounds the park on the north and east, the Routt National Forest is found to the 26 northwest, and the Arapahoe National Forest surrounds the southwest, southern, and 27 eastern park boundaries. Approximately half of the adjacent Forest Service land is in 28 wilderness designation (Comanche Peak Wilderness, Neota Wilderness, Never Summer 29 Wilderness, and Indian Peaks Wilderness), and 95% of Rocky Mountain National Park is 30 managed as if it was wilderness. A primary goal for RMNP, therefore, is to protect and 31 manage the park in its natural condition (see Box 4.11). Wilderness status has been 32 proposed since 1974, and legislation is pending. RMNP is also designated a Clean Air 33 Act Class I Area, meaning the superintendent has a responsibility to protect air-quality 34 related values, including vegetation, visibility, water quality, wildlife, historic and 35 prehistoric structures and objects, cultural landscapes, and most other elements of a park environment that are sensitive to air pollution. Several endangered species, such as the 36 37 boreal toad and the greenback cutthroat trout, have management plans for enhancement 38 and recovery. Other current management issues include fire, elk, and invasive exotic 39 species. All told, there are more than 30 planning documents (Acts, Executive Orders, 40 Plans, and Recommendations) that guide RMNP operations.

41

42 The towns of Estes Park and Grand Lake form gateway communities, and are connected

- 43 by Trail Ridge Road, which is open for traffic during the summer and fall months. The
- 44 park receives more than three million visitors each year, 25% of whom come from
- 45 Colorado. Most visitor use is in the summer, when hiking, camping, mountain climbing,

1 and sightseeing are common. Fall visitation is also popular to view aspen leaves and

2 watch and listen to elk go through their mating rituals.

3 4.4.2 Observed Climate Change in the Western U.S.

4 There have been many observed signals of climate warming in the western United States, 5 but not all of them have been exhibited in the southern Rocky Mountains or in RMNP. Strong trends in winter warming, increased proportions of winter precipitation falling as 6 7 rain instead of snow, and earlier snowmelt from mountains are found throughout the 8 western United States (Stewart, Cayan, and Dettinger, 2005; Knowles, Dettinger, and 9 Cayan, 2006; Mote, 2006). All of these trends are more pronounced in the Pacific 10 Northwest and the Sierra Nevada than they are in the Colorado Front Range of the 11 southern Rocky Mountains. The less pronounced evidence for RMNP compared with the 12 rest of western U.S. mountains should not be interpreted as a lack of climate change 13 potential within the park. The high (and thus cold) elevations and a shift over the past 40 14 years from more even annual distribution of precipitation into more winter precipitation 15 have contributed to Front Range mountain weather going against the trend seen across 16 much of the rest of the West (Knowles, Dettinger, and Cayan, 2006). 17 18 Summer warming has been observed in RMNP, where July temperatures increased 19 approximately 3°C, as measured at three high elevation sites from 1991-2001 (Clow et

al., 2003). Rocky Mountain National Park, along with most of the rest of the western

21 U.S. experienced record-breaking extreme March temperatures and coincident early

22 melting of winter snowpack in 2004. While not directly attributed to climate change,

23 extreme heat events are consistent with climate change theory that suggests a warmer

atmosphere will engender more extreme events (Pagano *et al.*, 2004).

4.4.3 Observed and Projected Effects of Climate Change in Rocky Mountain National Park

27 Regional phenological trends and mountain glacier retreat are evidence that climate 28 warming is occurring. A long-term study of the timing of marmot emergence from 29 hibernation in central Colorado found marmots emerge on average 38 days earlier than 30 they did in 1977 (Inouye et al., 2000). The arrival of migratory robins two weeks earlier 31 now than in 1977 to Crested Butte, Colorado, also signals biological changes in response 32 to climate (Inouve *et al.*, 2000). Arapahoe Glacier, located 10 miles south of the park on 33 the Continental Divide, has thinned by more than 40 m since 1960 (Fig. 4.9). Photograph 34 pairs of Rowe Glacier in RMNP also show the loss of ice mass over time (Fig. 4.10). 35 36 37 38 Figure 4.9. Photos of Arapahoe Glacier in 1898 and 2004 (NSIDC/WDC for 39 Glaciology, Boulder, Compiler, 2006). 40 41

42

- **Figure 4.10.** Photo pair of Rowe Glacier, with permissions, NSIDC and leachfam website (Lee, 1916; Leach, 1994).
- 2 3 4

5

6

7

8

9

10

11

12

13

14

1

A number of species of plants and animals may be vulnerable to climate change. Dwarf larkspur (*Delphinium nuttalianum*) shows a strong positive correlation between snowpack and flower production (Saavedra *et al.*, 2003). Research findings suggest that reduced snowpacks that accompany global warming might reduce fitness of this flowering plant. Local weather, as opposed to regional patterns, exerts a strong influence on several species of birds found in the park, including white-tailed ptarmigan (*Lagopus leucarus*) and dippers (*Cinclus mexicanus*) (Saether *et al.*, 2000; Wang *et al.*, 2002b). The median hatch rates of ptarmigan advanced significantly from 1975–1999 in response to warmer April and May temperatures, but population numbers have been declining along Trail Ridge Road, where they are routinely monitored (Wang *et al.*, 2002a). Population growth rates were negatively correlated with warmer winter minimum temperatures for

- 15 both ptarmigan and dippers.
- 16

17 Some studies of animal responses to climate change in the park reveal positive responses. 18 Elk populations were projected to double under climate scenarios of warmer winters and 19 possibly wetter summers, while model results for warmer winters with drier summers 20 projected an increase in the elk population of 50% (Wang et al., 2002c). Greenback 21 cutthroat trout, an endangered species, have been translocated into streams and lakes in 22 Rocky Mountain National Park as part of a recovery effort. Water temperatures in many 23 of the translocation streams are colder than optimal for greenback cutthroat trout growth 24 and reproduction. Of the ten streams where the fish were reintroduced by the Colorado 25 Division of Wildlife, only three had temperatures within the range for successful growth 26 and reproduction at the time of translocation. A modeling scenario that postulated 27 warmer stream temperatures suggested that three additional streams would sustain 28 sufficient temperature increases to raise the probability of translocation success to >70%. 29 In at least one of these streams, however, temperatures are projected to also warm enough 30 to allow the establishment of whirling disease, caused by Myxobolus cerebralis, a 31 parasite that is fatal to young trout (Cooney, 2005).

32

33 Other studies suggest that climate warming will diminish opportunities for willow

34 establishment along riparian areas in Rocky Mountain National Park (Cooper *et al.*,

35 2006), and the occurrence of longer and more severe fire seasons will increase throughout

- 36 the western United States (Westerling *et al.*, 2006).
- 37

38 An analysis of recreation preferences under climate change scenarios projected a

39 relatively small increase (10-15%) in visitation to Rocky Mountain National Park for

40 climate-related reasons under climate warming scenarios (Richardson and Loomis, 2004).

- 41 An economic study of whether such an increased visitation would affect the economy and
- 42 employment outlook for Estes Park similarly did not find climate change to be very
- 43 important (Weiler *et al.*, 2002). A more important driver of economic change for the

44 Town of Estes Park was projected increases in human population numbers within the

45 State of Colorado (Weiler *et al.*, 2002).

1 4.4.4 Adapting to Climate Change

2 Rocky Mountain National Park is relatively rich in information about its ecosystems and 3 natural resources, and has benefited from long-term research and monitoring projects and 4 climate change assessments. Examples include research and monitoring, in Loch Vale 5 Watershed (Natural Resource Ecology Laboratory, 2007), and the focused assessment of 6 the effects of climate change on Rocky Mountain National Park and its Gateway 7 Community (Natural Resource Ecology Laboratory, 2002). Even so, planning and 8 resource management in the park does not include considerations of climate change. A 9 workshop in March 2007 provided the opportunity for park managers and community 10 members to begin thinking about the steps to take to increase preparedness for a climate 11 that will be warmer and less predictable. Results of the workshop are summarized below. 12 13 In many ways, effective science-based management in RMNP has enhanced the ability of 14 park natural resources to adapt to climate change. Most of the water rights have been 15 purchased, dams and ditches have been removed, and many streams and lakes have been 16 restored to free-flowing status since 1980. An exception is the Grand River Ditch. Park 17 managers have also been proactive in removing or preventing invasive species such as 18 leafy spurge, and invasive non-native species such as mountain goats; managing fire 19 through controlled burns and thinning; reducing regional air pollution through

20 partnerships with regulatory agencies; and preparing a plan to reduce elk populations to

- 21 appropriate numbers.
- 22

23 Despite the actions above, Rocky Mountain National Park managers are concerned over 24 the potential for catastrophic wildfire, increasing insect infestations and outbreaks, and 25 damage from large storm events with increasing climate change. A flooding event in the 26 Grand River Ditch, while not necessarily caused by climate change, serves as an example 27 of the potential effects from future storm-caused floods. The Grand Ditch diverts a 28 significant percentage of annual Colorado River tributary streamflow into the east-29 flowing Poudre River. It was developed in 1894, and is privately owned and managed. A

- 30 breach of the ditch during snowmelt in May 2003 caused significant erosion and damage to Kawuneechee Valley forests, wetlands, trails, bridges, and campsites.
- 31 32

33 Park managers are also concerned about the future of alpine tundra and species that live above treeline, but do not have much information about current alpine species

34

35 populations and trends. Modest baseline data and monitoring programs are currently in

36 place. While regional biogeographic models suggest that the treeline will rise and some

37 alpine areas will diminish or disappear, the future for the alpine in Rocky Mountain 38

National Park is unknown (Neilson and Drapek, 1998). Reduced tundra area, or the 39 separation of continuous tundra by trees, could endanger many obligate tundra plants and

40 animals. Species such as pika, white-tailed ptarmigan, and marmots are already known to

41 be responsive to climate change (Inouye et al., 2000; Wang et al., 2002a; Beever,

- 42 Brussard, and Berger, 2003).
- 43

44 RMNP managers have identified a strategy for increasing their ability to adapt to climate

45 change built on their current activities, what they know, and what they do not know about 1 experts and regional resource managers together in a series of workshops to share

- 2 information and help identify resources and processes that may be most susceptible to
- 3 climate change. Support for high resolution models that project possible changes to
- 4 species and processes can be used to establish scenarios of future ecological conditions.
- 5 Regularly held workshops with scientific experts offer the opportunity to develop
- 6 planning scenarios, propose adaptive experiments and management opportunities, and
- 7 keep abreast of the state of knowledge regarding climate change and its effects.
- 8

9 Managers also propose establishing a Rocky Mountain National Park Science Advisory

- 10 Board. A Science Advisory Board could serve as a springboard for thinking strategically
- 11 and enabling the park to anticipate climate-related events. RMNP managers recognize the
- 12 need to develop baselines for species or processes of highest concern (or of greatest
- 13 indicator value) and plan to establish monitoring programs to track changes over time.
- 14 The vital signs that have been identified for the park need to be reviewed and possibly
- 15 revised in order to capture effects that will occur with climate change.
- 16

17 Park managers identified a critical need to develop a series of learning activities and

- 18 opportunities for all park employees to increase their knowledge of climate change-
- 19 related natural resource issues within RMNP. The Continental Divide Learning Center

20 was recognized as an ideal venue for these activities. Managers have proposed that the

- 21 Center be used as a hub for adaptive learning, articulating the value of natural resources
- 22 better, and turning managers into consumers of science.
- 23

24 Finally, park mangers have recognized the importance of building greater collaborations 25 with regional partners in order to facilitate regional planning, especially for issues that 26 cross park boundaries. RMNP already has strong working relations with the Town of 27 Estes Park, the Colorado Department of Public Health and Environment, the Colorado 28 Division of Wildlife, the U.S. Fish and Wildlife Service, Larimer and Boulder Counties, 29 and many local organizations and schools. Opportunities to work more closely with the 30 Routt, Arapaho, and Roosevelt National Forest managers could be pursued with the 31 objective of discussing shared management goals.

32

33 In summary, RMNP managers propose to continue current resource management

- 34 activities to minimize damage from other threats, increase their knowledge of which
- 35 species and ecosystems are subject to change from climate change, monitor rates of
- change for select species and processes, and work with experts to consider what 36
- 37 management actions are appropriate to their protection. By developing working relations
- 38 with neighboring and regional resource managers, the park keeps its options open for
- 39 allowing species to migrate in and our of the park, considering assisted migrations, and
- 40 promotes regional approaches toward fire management (Box 4.12).

41 4.4.5 Needed: A New Approach Toward Resource Management

- 42 RMNP, like other national parks, often operates in reactive mode, with limited
- 43 opportunity for long-term planning. Reactive management has a number of causes, only
- 44 some of which are related to tight budgets and restrictive funding mechanisms. Partly
- 45 because national parks are so visible to the public, there are public expectations and

- 1 political pressures that trigger short-term management activities (tree thinning in
- 2 lodgepole pine forest is one example of an activity that is visible to many, but of
- 3 questionable value in reducing the risk of catastrophic fire). Natural resource issues are
- 4 increasingly complex, and climate change adds greatly to this complexity.
- 5

6 RMNP managers have been proactive in addressing many of the resource issues faced by 7 the park. Yet they recognize there is still more to be done, particularly in human resource 8 management. Complex issues require broad and flexible ways of thinking about them, 9 and creative new tools for their management. Professional development programs for 10 current resource managers, rangers, and park managers could be strengthened so that all 11 employees understand the natural resources that are under the protection of the NPS, the 12 causes and consequences of threats to these resources, and the various management 13 options that are available.

14

15 The skill sets for new NPS employees should reflect broad systems training. University 16 programs for natural resource management could shift from traditional training in 17 fisheries, wildlife, or recreational management to providing more holistic ecosystems 18 management training. Curricula at universities and colleges could also emphasize critical 19 and strategic thinking that embraces science and scientific tools for managing adaptively, 20 and recognizes the need for lifelong learning. Climate change can serve as the catalyst for 21 this new way of managing national park resources. Indeed, if the natural resources 22 entrusted to Rocky Mountain National Park—and other parks—are to persist and thrive 23 under future climates, the Park Service will need managers that see the whole as well as 24 the parts, and act accordingly.

4.5 Conclusions 25

26 The National Park System contains some of the least degraded ecosystems in the United 27 States. Protecting national parks for their naturally functioning ecosystems becomes 28 increasingly important as these systems become more rare (Baron, 2004). However, all 29 ecosystems are changing due to climate change and other human-caused disturbances, 30 including those in national parks. Climate changes that have already been documented, 31 coupled with other threats to national parks—including invasive species, habitat 32 fragmentation, pollution, and alteration of natural disturbance regimes—constitute true 33 global change. All natural resource managers are challenged to evaluate the possible 34 ramifications, both desirable and undesirable, to the resources under their protection, and 35 to develop strategies for minimizing harm under changing global conditions. 36 "Unimpaired" becomes a moving target as the baseline changes in response to human 37 activities.

38

39 The challenges to the National Park Service posed by climate change are daunting. This

- 40 chapter has highlighted those challenges to both the natural resources within parks and
- 41 the social system linked to those parks. NPS is the crucial linchpin in these linked
- 42 ecological and social systems, and has the opportunity to respond and adapt to
- 43 unprecedented changes in our global environment. The NPS has the capacity to adapt, but
- 44 adaptation will require mobilization of already scarce resources. Adaptation may involve
- 45 prioritizing which resources, and possibly which parks, should receive immediate

- 1 attention, while recognizing that the physical and biological changes that will accompany
- 2 warming trends and increasing occurrences of extreme events will affect every one of the
- 3 270 natural national parks in the coming century. Effective adaptations will go beyond
- 4 policy evaluation, and include the need for collaborative evaluation of alternative
- 5 scenarios of change. This will require working together with other land and resource
- 6 management entities. Uncertainties about how ecosystems will change, as well as the
- 7 organizational responses to climate change will need to be confronted, acknowledged,
- 8 and incorporated into decision-making processes. Adaptation will be facilitated by
- 9 development of rigorous adaptive management plans in which collection of data is
- 10 explicitly designed to evaluate the effects of alternative, feasible, management
- 11 interventions. These and other strategies are available to confront the complexities of
- 12 climate change, but with climate change upon us, there is precious little time to wait.
- 13

1 4.6 References

- Albright, H.M. and M.A. Schenck, 1999: *Creating the National Park Service*. Norman
 Publishing.
- Allen, C.D., In Press: Cross-scale interactions among forest dieback, fire, and erosion in northern New Mexico landscapes. *Ecosystems*.

Allen, C.D., M. Savage, D.A. Falk, K.F. Suckling, T. Schulke, T.W. Swetnam, P.B. Stacey, P. Morgan, M. Hoffman, and J.T. Klingel, 2002: Ecological restoration of southwestern ponderosa pine ecosystems: a broad perspective. *Ecological Applications*, 12(5), 1418-1433.

- Allen, C.D. and D.D. Breshears, 1998: Drought-induced shift of a forest-woodland
 ecotone: rapid landscape response to climate variation. *PNAS*, 95(25), 14839 14842.
- 13 Baron, J.S., 2004: Research in National Parks. *Ecological Applications*, 14(1), 3-4.

Baron, J.S., H.M. Rueth, A.M. Wolfe, K.R. Nydick, E.J. Allstott, J.T. Minear, and B. Moraska, 2000: Ecosystem responses to nitrogen deposition in the Colorado Front Range. *Ecosystems*, 3(4), 352-368.

Barron, M.G., S.E. Duvall, and K.J. Barron, 2004: Retrospective and current risks of
 mercury to panthers in the Florida Everglades. *Ecotoxicology*, 13(3), 223-229.

Beckage, B., L.J. Gross, and W.J. Platt, 2006: Modelling responses of pine savannas to climate change and large-scale disturbance. *Applied Vegetation Science*, 9(1), 75 82.

Beever, E.A., P.F. Brussard, and J. Berger, 2003: Patterns of apparent extirpation among isolated populations of pikas(Ochotona princeps) in the Great Basin. *Journal of Mammalogy*, 84(1), 37-54.

- Belnap, J., 2003: The world at your feet: desert biological soil crusts. *Frontiers in Ecology and the Environment*, 1(4), 181-189.
- Bowman, W.D., J.R. Gartner, K. Holland, and M. Wiedermann, 2006: Nitrogen critical
 loads for alpine vegetation and terrestrial ecosystem response: are we there yet?
 Ecological Applications, 16(3), 1183-1193.
- Brooks, M.L., 1999: Habitat invasibility and dominance by alien annual plants in the
 western Mojave Desert. *Biological Invasions*, 1(4), 325-337.

1 2 3	Brooks, M.L., C.M. D'Antonio, D.M. Richardson, J.B. Grace, J.E. Keeley, J.M. DiTomaso, R.J. Hobbs, M. Pellant, and D. Pyke, 2004: Effects of invasive alien plants on fire regimes. <i>BioScience</i> , 54(7), 677-688.
4 5 6	 Brown, D.G., K.M. Johnson, T.R. Loveland, and D.M. Theobald, 2005: Rural land-use trends in the conterminous United States, 1950-2000. <i>Ecological Applications</i>, 15(6), 1851-1863.
7 8 9	Bulger , A.J., B.J. Cosby, and J.R. Webb, 2000: Current, reconstructed past, and projected future status of brook trout (<i>Salvelinus fontinalis</i>) streams in Virginia. <i>Canadian Journal of Fisheries and Aquatic Sciences</i> , 57 (7), 1515-1523.
10 11 12 13	Burkett , V., D. Wilcox, R. Stottlemyer, W. Barrow, D. Fagre, J. Baron, J. Price, J.L. Nielsen, C.D. Allen, D.L. Peterson, G. Ruggerone, and T. Doyle, 2005: Nonlinear dynamics in ecosystem response to climatic change: case studies and policy implications. <i>Ecological Complexity</i> , 2 (4), 357-394.
14 15	Carpenter, S.R., 2002: Ecological futures: building an ecology of the long now. <i>Ecology</i> , 83(8) , 2069-2083.
16 17 18	Clow, D.W., L. Schrott, R. Webb, D.H. Campbell, A. Torizzo, and M. Dornblaser, 2003: Ground water occurrence and contributions to streamflow in an alpine catchment, Colorado front range. <i>Ground Water</i> , 41 (7), 937-950.
19 20 21 22	Cole , K.L., K. Larsen, P. Duffy, and S. Arundel, 2005: Transient dynamics of vegetation response to past and future major climatic changes in the Southwestern United States. Proceedings of the Workshop on Climate Science in Support of Decision Making, Online poster report,
23 24	Cooney , S., 2005: Modeling global warming scenarios in greenback cutthroat trout(Oncorhynchus clarki stomias) streams: implications for species recovery.
25 26 27	Cooper , D.J., J. Dickens, N. Thompson Hobbs, L. Christensen, and L. Landrum, 2006: Hydrologic, geomorphic and climatic processes controlling willow establishment in a montane ecosystem. <i>Hydrological Processes</i> , 20(8) , 1845-1864.
28 29 30	Dale , V.H., L.A. Joyce, S. McNulty, R.P. Neilson, M.P. Ayres, M.D. Flannigan, P.J. Hanson, L.C. Irland, A.E. Lugo, and C.J. Peterson, 2001: Climate change and forest disturbances. <i>BioScience</i> .
31 32 33	Davis , S.M., D.L. Childers, J.J. Lorenz, H.R. Wanless, and T.E. Hopkins, 2005: A conceptual model of ecological interactions in the mangrove estuaries of the Florida Everglades. <i>Wetlands</i> , 25 (4), 832-842.

1	Driscoll, C.T., G.B. Lawrence, A.J. Bulger, T.J. Butler, C.S. Cronan, C. Eagar, K.F.
2	Lambert, G.E. Likens, J.L. Stoddard, and K.C. Weathers, 2001: Acidic deposition
3	in the Northeastern United States: Sources and inputs, ecosystem effects, and
4	management strategies. <i>BioScience</i> , 51(3) , 180-198.
5	Edwards, M.E., L.B. Brubaker, A.V. Lozhkin, and P.M. Anderson, 2005: Structurally
6	novel biomes: a response to past warming in Beringia. Ecology, 86(7), 1696-
7	1703.
8	Fagre, D.B., D.L. Peterson, and A.E. Hessl, 2003: Taking the pulse of mountains:
9	ecosystem responses to climatic variability. <i>Climatic Change</i> , 59(1-2) , 263-282.
10	Fahrig, L., 2003: Effects of habitat fragmentation on biodiversity. Annual Review of
11	Ecology, Evolution and Systematics, 34 , 487-515.
12	Finney, M.A., C.W. McHugh, and I.C. Grenfell, 2004: Stand- and landscape-level effects
13	of prescribed burning on two Arizona wildfires. Canadian Journal of Forest
14	Research, 35 (7), 1714-1722.
15	Gleick, P.H., 2006: The World's Water 2006-2007: the Biennial Report on Freshwater
16	Resources. Island Press, Washington, DC.
17	Granshaw, F.D. and A.G. Fountain, 2006: Glacier change (1958-1998) in the North
18	Cascades National Park Complex, Washington, USA. Journal of Glaciology,
19	52(177) , 251-256.
20	Grayson, D.K., 2005: A brief history of Great Basin pikas. Journal of Biogeography,
21	32(12) , 2103-2111.
22	Greater Yellowstone Coordinating Committee, 2007: Greater Yellowstone area:
23	Administrative boundaries. Greater Yellowstone Coordinating Committee
24	Website, http://bsi.montana.edu/web/gycc, accessed on 5-21-2007.
25	Gunderson, L.H., 2001: Managing surprising ecosystems in southern Florida. Ecological
26	Economics, 37(3) , 371-378.
27	Gunderson, L.H. and C.S. Holling, 2002: Panarchy: Understanding Transformations in
28	Systems of Humans and Nature. Island Press, Washington, DC.
29	Hall, M.H.P. and D.B. Fagre, 2003: Modeled climate-induced glacier change in Glacier
30	National Park, 1850-2100. <i>BioScience</i> , 53(2) , 131-140.

1 2 3 4	Halmon, S., P. Kennard, S. Beason, E. Beaulieu, and L. Mitchell, 2006: River bed Elevation Changes and Increasing Flood Hazards in the Nisqually River at Mount Rainier National Park, Washington. American Geophysical Union, Fall Meeting 2006.
5 6 7	Hansen, A.J., R.L. Knight, J.M. Marzluff, S. Powell, K. Brown, P.H. Gude, and K. Jones, 2005: Effects of exurban development on biodiversity: patterns, mechanisms, and research needs. <i>Ecological Applications</i> , 15 (6), 1893-1905.
8 9 10	Hansen, L.J., J.L. Biringer, and J.R. Hoffman, 2003: <i>Buying Time: a User's Manual for Building Resistance and Resilience to Climate Change in Natural Systems</i> . World Wildlife Foundation, Washington, DC.
11 12	Harris, J.A., R.J. Hobbs, E. Higgs, and J. Aronson, 2006: Ecological restoration and global climate change. <i>Restoration Ecology</i> , 14(2), 170-176.
13 14 15	Hessl, A.E. and W.L. Baker, 1997: Spruce-fir growth form changes in the forest-tundra ecotone of Rocky Mountain National Park, Colorado, USA. <i>Ecography</i> , 20(4), 356-367.
16 17 18 19 20	 Hobbs, R.J., S. Arico, J. Aronson, J.S. Baron, P. Bridgewater, V.A. Cramer, P.R. Epstein, J.J. Ewel, C.A. Klink, A.E. Lugo, D. Norton, D. Ojima, D.M. Richardson, E.W. Sanderson, F. Valladares, M. Vilà, R. Zamora, and M. Zobel, 2006: Novel ecosystems: theoretical and management aspects of the new ecological world order. <i>Global Ecology and Biogeography</i>, 15, 1-7.
21 22 23	 Hodgkins, G.A. and R.W. Dudley, 2006: Changes in the timing of winter-spring streamflows in eastern North America, 1913-2002. <i>Geophysical Research Letters</i>, 33(6).
24 25	Holling, C.S., 1978: Adaptive Environmental Assessment and Management. Blackburn Press, Caldwell, NJ.
26 27 28	Huntington, T.G., G.A. Hodgkins, B.D. Keim, and R.W. Dudley, 2004: Changes in the proportion of precipitation occurring as snow in New England (1949-2000). <i>Journal of Climate</i> , 17 (13), 2626-2636.
29 30 31	Inouye , D.W., B. Barr, K.B. Armitage, and B.D. Inouye, 2000: Climate change is affecting altitudinal migrants and hibernating species. <i>Proceedings of the National Academy of Sciences of the United States of America</i> , 97(4) , 1630-1633.
32	IPCC , 2007: Climate Change 2007: the Physical Science Basis. Summary for

33 *Policymakers.*

1 2 2	Ironside , K., K.L. Cole, N. Cobb, J.D. Shaw, and P. Duffy, 2007: Modeling the future redistribution of pinyon-juniper woodland species. In: <i>Climate-Induced Forest</i>
3 4	Dieback As an Emergent Global Phenomenon: Patterns, Mechanisms, and Projections . Proceedings of the ESA/SER Joint Meeting, 5, August 2007,
5 6	Keane, R.E., K.C. Ryan, T.T. Veblen, C.D. Allen, J. Logan, and B. Hawkes, 2002: Cascading Effects of Fire Exclusion in the Rocky Mountain Ecosystems: a
7	<i>Literature Review.</i> General Technical Report RMRSGTR-91, U.S. Department of
8	Agriculture, Forest Service, Rocky Mountain Research Station, Fort Collins, CO,
8 9	pp.1-24.
10 11	Knowles, G., 2003: Aquatic life in the Sonoran Desert. <i>Endangered Species Bulletin</i> , 28(3), 22-23.
11	20(3), 22-23.
12 13	Knowles , N., M.D. Dettinger, and D.R. Cayan, 2006: Trends in snowfall versus rainfall in the Western United States. <i>Journal of Climate</i> , 19 (18), 4545-4559.
14	Kohut, R.J., 2007: Ozone Risk Assessments for Vital Signs Monitoring Networks,
15	Appalachian National Scenic Trail, and Natchez Trace National Scenic Trail.
16	Natural Resource Report NPS/NRPC/ARD/NRTR-2007/001, US Department of
17	Interior, National Park Service, Fort Collins, Colorado.
18	Langner, J., R. Bergström, and V. Foltescu, 2005: Impact of climate change on surface
19	ozone and deposition of sulphur and nitrogen in Europe. Atmospheric
20	Environment, 39(6) , 1129-1141.
21	Leach, A., 1994: Rowe Glacier.
22	Lee, K.N., 1993: Compass and Gyroscope: Integrating Science and Politics for the
23	Environment. Island Press, Washington, DC.
24	Lee, W.T., 1916: Rowe Glacier.
25	Leopold, A.S., 1963: Wildlife Management in the National Parks. Report submitted by
26	Advisory Board on Wildlife Management, appointed by Secretary of the Interior
27	Udall, pp.1-23.
28	Lettenmaier, D.P., A.W. Wood, R.N. Palmer, E.F. Wood, and E.Z. Stakhiv, 1999: Water
29	resources implications of global warming: a U.S. regional perspective. Climatic
30	<i>Change</i> , 43 (3), 537-579.
31	Light, S.S., L. H. Gunderson, and C. S. Holling, 1995: The Everglades: evolution of
32	management in a turbulent environment, In: <i>Barriers and Bridges to the Renewal</i>

1 2	of Ecosystems and Institutions, [Gunderson, L.H., C.S. Holling, and S.S. Light (eds.)]. Columbia University Press, New York, NY, pp. 103-168.
3	Lovejoy, T.E., 2007: Testimony to hearing on climate change and wildlife.
4 5 6	MacAvoy, S.E. and A.J. Bulger, 1995: Survival of brook trout (<i>Salvelinus fontinalis</i>) embryos and fry in streams of different acid sensitivity in Shenandoah National Park, USA. <i>Water, Air, & Soil Pollution</i> , 85(2), 445-450.
7 8	Mckenzie, D., Z. Gedalof, D.L. Peterson, and P. Mote, 2004: Climatic change, wildfire, and conservation. <i>Conservation Biology</i> , 18(4) , 890-902.
9 10 11	McKenzie, D.H., S. O'Neill, N.K. Larkin, and R.A. Norheim, 2006: How will climatic change affect air quality in parks and wilderness? In: <i>Proceedings of the 2005 George Wright Society Annual Meeting</i> [Harmon, D. (ed.)]
12 13	Mote, P.W., 2006: Climate-driven variability and trends in mountain snowpack in western North America. <i>Journal of Climate</i> , 19(23) , 6209-2220.
14	Muir, J., 1911: My First Summer in the Sierra. Houghton Mifflin Company, New York.
15 16 17	Murdoch, P.S., J.S. Baron, and T.L. Miller, 2000: Potential effects of climate change on surface-water quality in North America. <i>Journal of the American Water</i> <i>Resources Association</i> , 36(2), 347-366.
18 19	National Invasive Species Council , 2001: <i>Meeting the Invasive Species Challenge:</i> <i>National Invasive Species Management Plan.</i> pp.1-80.
20 21	National Park Service, 1998: <i>Natural Resource Year in Review, 1997</i> . Publication D-1247, Department of the Interior.
22 23 24	National Park Service, 1999: Natural Resource Challenge: The National Park Service's Action Plan for Preserving Natural Resources. Natural Resource Information Division, National Park Service, Fort Collins, CO.
25 26 27 28	National Park Service, 2003: National Park Service history: former National Park System units: an analysis. National Park Service, <u>http://www.nps.gov/history/history/hisnps/NPSHistory/formerparks.htm,</u> accessed on 7-13-2007.
29 30	National Park Service, 2004a: Baseline water quality data inventory & analysis reports. National Park Service, <u>http://www.nature.nps.gov/water/horizon.cfm</u> , accessed on

31 4-6-2007a.

1 2 3	National Park Service, 2004b: <i>Funding the Natural Resource Challenge</i> . Report to Congress Fiscal Year 2004, National Park Service, US Department of Interior., Washington, D.C
4 5	National Park Service, 2004c: Invasive species management. National Park Service, <u>http://www.nature.nps.gov/biology/invasivespecies/</u> , accessed on 5-15-2007c.
6 7 8 9	National Park Service, 2004d: Threatened and endangered species. National Park Service, <u>http://www.nature.nps.gov/biology/endangeredspecies/database/search.cfm,</u> accessed on 5-15-2007d.
10 11	National Park Service, 2006a: <i>Management Policies 2006</i> . U.S. Department of the Interior, National Park Service.
12 13 14	National Park Service, 2006b: Ozone health advisory program yearly summaries. National Park Service, <u>http://www2.nature.nps.gov/air/data/O3AdvisSum.cfm</u> , accessed on 5-15-2007b.
15 16 17	National Park Service, 2006c: Performance measures. National Park Service, <u>http://www2.nature.nps.gov/air/who/npsPerfMeasures.cfm</u> , accessed on 5-15-2007c.
18 19 20	National Park Service, 2006d: Redwood National and State Parks. National Park Service, <u>http://www.nps.gov/redw/naturescience/environmentalfactors.htm.</u> accessed on 5-15-2007d.
21 22	National Park Service, 2007a: Climate friendly parks. National Park Service, <u>http://www.nps.gov/climatefriendlyparks/</u> , accessed on 7-12-2007a.
23 24	National Park Service, 2007b: History. National Park Service, http://www.nps.gov/aboutus/history.htm, accessed on 4-10-2007b.
25 26	National Park Service, 2007c: OCIO factsheets Global Fiducial Program. National Park Service, <u>http://www.nps.gov/gis/factsheets/fiducial.html</u> , accessed on 5-16-2007c.
27 28	National Park Service, 2007d: Organization. National Park Service, http://www.nps.gov/aboutus/organization.htm, accessed on 4-10-2007d.
29 30 31	National Park Service, 2007e: Rocky Mountain National Park - hydrologic activity. National Park Service, <u>http://www.us-parks.com/rocky/hydrologic_activity.html</u> , accessed on 4-6-2007e.

1	National Park Service, Harpers Ferry Center, 2007: Harpers Ferry Center: NPS maps.
2	National Park Service, http://home.nps.gov/applications/hafe/hfc/carto-
3	detail.cfm?Alpha=nps, accessed on 4-10-2007.
4	National Research Council, 1999: Our Common Journey: a Transition Toward
5	Sustainability. National Academy Press, Washington, DC.
6	Natural Resource Ecology Laboratory, 2002: Science to achieve results. Colorado
7	State University, http://www.nrel.colostate.edu/projects/star/index.html, accessed
8	on 4-6-2007.
9	Natural Resource Ecology Laboratory, 2007: Loch Vale Watershed research project.
10	Colorado State University, <u>www.nrel.colostate.edu/projects/lvws</u> , accessed on 5-
11	15-2007.
12	Neilson, R.P. and R.J. Drapek, 1998: Potentially complex biosphere responses to
13	transient global warming. Global Change Biology, 4(5), 505-521.
14	Neufville, R., 2003: Real options: dealing with uncertainty in systems planning and
15	design. Integrated Assessment, 4(1), 26-34.
16	NPS Bureau Historian, 2006: Former National Park System units: an analysis. National
17	Park Service, http://www.cr.nps.gov/history/hisnps/NPSHistory/formerparks.htm,
18	accessed on 4-6-2007.
19	NSIDC/WDC for Glaciology, Boulder, Compiler, 2006: Online glacier photograph
20	database. National Snow and Ice Data Center.
21	Pagano, T., P. Pasteris, M. Dettinger, D. Cayan, and K. Redmond, 2004: Water year
22	2004: western water managers feel the heat. EOS Transactions, 85(40), 385-392.
23	Paine, R.T., M.J. Tegner, and E.A. Johnson, 1998: Compounded perturbations yield
24	ecological surprises. <i>Ecosystems</i> , 1(6), 535-545.
25	Parmesan, C., 2006: Ecological and evolutionary responses to recent climate change.
26	Annual Review of Ecology, Evolution and Systematics, 37 , 637-669.
27	Parsons , D.J., 2004: Supporting basic ecological research in U.S. National Parks:
28	challenges and opportunities. <i>Ecological Applications</i> , 14(1) , 5-13.
29	Pendleton, E.A., E.S. Hammar-Klose, E.R. Thieler, and S.J. Williams, 2007: Relative
30	coastal vulnerability assessment of Gulf Islands National Seashore (GUIS) to sea-

1 2	level rise. U.S. Geological Survey, <u>http://woodshole.er.usgs.gov/project-pages/nps-cvi/parks/GUIS.htm</u> , accessed on 4-6-2007.
3 4	Peterson, G.D., G.S. Cumming, and S.R. Carpenter, 2003: Scenario planning: a tool for conservation in an uncertain world. <i>Conservation Biology</i> , 17 (2), 358-366.
5	Pitcaithley, D.T., 2001: Philosophical underpinnings of the National Park idea. Ranger.
6 7 8 9	Poff, N.L.R., J.D. Olden, D.M. Merritt, and D.M. Pepin, 2007: Homogenization of regional river dynamics by dams and global biodiversity implications. <i>Proceedings of the National Academy of Sciences of the United States of America</i> , 104(14), 5732-5737.
10 11	Raskin, P.D., 2005: Global scenarios: background review for the Millennium Ecosystem Assessment. <i>Ecosystems</i> , 8(2), 133-142.
12 13 14	Regan, H.M., M. Colyvan, and M.A. Burgman, 2002: A taxonomy and treatment of uncertainty for ecology and conservation biology. <i>Ecological Applications</i> , 12(2), 618-628.
15 16	Richardson , R.B. and J.B. Loomis, 2004: Adaptive recreation planning and climate change: a contingent visitation approach. <i>Ecological Economics</i> , 50 , 83-99.
17 18	Ripple , W.J. and R.L. Beschta, 2005: Linking wolves and plants: Aldo Leopold on trophic cascades. <i>BioScience</i> , 55 (7), 613-621.
19 20	Rittel, H.W.J. and M.M. Webber, 1973: Dilemmas in a general theory of planning. <i>Policy Sciences</i> , 4 (2), 155-169.
21 22	Rodgers , J.A., Jr. and H.T. Smith, 1995: Set-back distances to protect nesting bird colonies from human disturbance in Florida. <i>Conservation Biology</i> , 9 (1), 89-99.
23 24	Romme, W.H. and D.G. Despain, 1989: Historical perspective on the Yellowstone firs of 1988. <i>BioScience</i> , 39(10) , 695-699.
25 26 27	Saavedra, F., D.W. Inouye, M.V. Price, and J. Harte, 2003: Changes in flowering and abundance of <i>Delphinium nuttallianum</i> (Ranunculaceae) in response to a subalpine climate warming experiment. <i>Global Change Biology</i> , 9(6), 885-894.
28 29 30	Saether, B.E., J. Tufto, S. Engen, K. Jerstad, O.W. Roestad, and J.E. Skaatan, 2000: Population dynamical consequences of climate change for a small temperate songbird. <i>Science</i> , 287(5454), 854-856.

1 2 3	Saxon, E., B. Baker, W. Hargrove, F. Hoffman, and C. Zganjar, 2005: Mapping environments at risk under different global climate change scenarios. <i>Ecology</i> <i>Letters</i> , 8(1), 53-60.
4 5	Sellars, R.W., 1999: Preserving Nature in the National Parks: a History. Yale University Press.
6 7 8	Shaw, J.D., B.E. Steed, and L.T. DeBlander, 2005: Forest inventory and analysis (FIA) annual inventory answers the question: what is happening to pinyon-juniper woodlands? <i>Journal of Forestry</i> , 103(6) , 280-285.
9 10 11	Singer, J.F., C.V. Bleich, and A.M. Gudorf, 2000: Restoration of bighorn sheep metapopulations in and near western National Parks. <i>Restoration Ecology</i> , 8(4), 14-24.
12 13 14	Smith, S.M., D.E. Gawlik, K. Rutchey, G.E. Crozier, and S. Gray, 2003: Assessing drought-related ecological risk in the Florida Everglades. <i>Journal of</i> <i>Environmental Management</i> , 68(4), 355-366.
15 16 17	Southern Appalachian Man and the Biosphere, 2007: SAMAB home page. Southern Appalachian Man and the Biosphere Website, <u>http://samab.org/</u> , accessed on 5-21-2007.
18 19 20 21	Stanford, J.A. and B. K. Ellis, 2002: Natural and cultural influences on ecosystem processes in the Flathead River Basin (Montana, British Columbia), In: <i>Rocky</i> <i>Mountain Futures: an Ecological Perspective</i> , Island Press, Covelo, CA, pp. 269- 284.
22 23	Stewart, I.T., D.R. Cayan, and M.D. Dettinger, 2005: Changes toward earlier streamflow timing across western North America. <i>Journal of Climate</i> , 18 (8), 1136-1155.
24 25 26 27	Stohlgren, T.J., G.W. Chong, L.D. Schell, K.A. Rimar, Y. Otsuki, M. Lee, M.A. Kalkhan, and C.A. Villa, 2002: Assessing vulnerability to invasion by nonnative plant species at multiple spatial scales. <i>Environmental Management</i> , 29(4), 566-577.
28 29 30 31 32 33	 Sydoriak, C.A., C.D. Allen, and B.F. Jacobs, 2000: Would ecological landscape restoration make the Bandelier Wilderness more or less of a wilderness? In: <i>Proceedings: Wilderness Science in a Time of Change Conference-Volume 5: Wilderness Ecosystems, Threats, and Management</i> [Cole, D.N., S.F. McCool, W.T. Borrie, and F. O'Loughlin (eds.)]May 1999, USDA Forest Service, Rocky Mountain Research Station, pp. 209-215.

1 Tomback, D.F. and K. C. Kendall, 2002: Rocky road in the Rockies: challenges to 2 biodiversity, In: Rocky Mountain Futures, an Ecological Perspective, [Baron, J. 3 (ed.)]. Island Press, Washington, DC, pp. 153-180. 4 U.S. Congress, 1871: House Bill 764. part I, ch. xxiv. Original Statues of the United States, 1871-1872, 42nd Congress, 2nd session. 5 6 U.S. Congress, 1915: National Parks, Military Parks, Monuments, and Seashores. US 7 Code Title 16191 US Code Title 16191. 8 **U.S. Congress**, 1916: The National Park Service Organic Act. *National Park Service*, 16 9 U.S.C. 1, 2, 3, and 4. 10 U.S. Congress, 1964: Wilderness Act. 16 U.S. C. 1131-1136-Public Law 88-577 88th 11 Congress. 12 **Unger**, S., 1999: *The Restoration of an Ecosystem*. Everglades National Park. 13 Walters, C., 1986: Adaptive Management of Renewable Resources. McGraw Hill, New 14 York. 15 Walters, C., L. Gunderson, and S.C. Holling, 1992: Experimental policies for water 16 management in the Everglades. Ecological Applications, 2, 189-202. 17 Walters, C., J. Korman, L.E. Stevens, and B. Gold, 2000: Ecosystem modeling for 18 evaluation of adaptive management policies in the Grand Canyon. Conservation 19 Ecology, 4(2)1 (online). 20 Walters, C.J. and C.S. Holling, 1990: Large-scale management experiments and learning 21 by doing. *Ecology*, **71(6)**, 2060-2068. 22 Walther, G.R., E. Post, P. Convey, A. Menzel, C. Parmesan, T.J.C. Beebee, J.M. 23 Fromentin, O. Hoegh-Guldberg, and F. Bairlein, 2002: Ecological responses to 24 recent climate change. Nature, 416(6879), 389-395. 25 Wang, G., N.T. Hobbs, K.M. Giesen, H. Galbraith, D.S. Ojima, and C.E. Braun, 2002a: 26 Relationships between climate and population dynamics of white-tailed ptarmigan 27 (Lagopus leucurus) in Rocky Mountain National Park, Colorado, USA. Climate 28 Research, 23, 81-87. Wang, G., N.T. Hobbs, H. Galbraith, and K.M. Giesen, 2002b: Signatures of large-scale 29 30 and local climates on the demography of white-tailed ptarmigans in Rocky

1 2	Mountain National Park, Colorado, USA. <i>International Journal of Biometeorology</i> , 46 , 197-201.
3 4 5	Wang, G., N.T. Hobbs, F.J. Singer, D.S. Ojima, and B.C. Lubow, 2002c: Impacts of climate changes on elk population dynamics in Rocky Mountain National Park, Colorado, U.S.A. <i>Climate Change</i> , 54(1-2), 205-224.
6 7 8	Weiler, S., J. Loomis, R. Richardson, and S. Shwiff, 2002: Driving regional economic models with a statistical model: hypothesis testing for economic impact analysis. <i>Review of Regional Studies</i> , 32(1), 97-111.
9 10	Weiss, J.L. and J.T. Overpeck, 2005: Is the Sonoran Desert losing its cool? <i>Global Change Biology</i> , 11(12) , 2065-2077.
11 12	Welch, D., 2005: What should protected areas managers do in the face of climate change? <i>The George Wright Forum</i> , 22(1), 75-93.
13 14 15	Westerling, A.L., H.G. Hidalgo, D.R. Cayan, and T.W. Swetnam, 2006: Warming and earlier spring increase western U.S. forest wildfire activity. <i>Science</i> , 313 (5789), 940-943.
16 17 18	Williams, J.W., S.T. Jackson, and J.E. Kutzbach, 2007: Projected distributions of novel and disappearing climates by 2100 AD. <i>Proceedings of the National Academy of Sciences of the United States of America</i> , 104(14) , 5738-5742.
19 20	Winks, R.W., 1997: The National Park Service Act of 1916: a contradictory mandate? Denver University Law Review, 74(3) , 575-623.
21 22 23 24 25	Yosemite National Park , 2006: Tuolumne Meadows lodgepole pine removal. National Park Service, <u>www.nps.gov/archive/yose/planning/projects/tmtrees.pdf</u> , accessed on 4-13-2007.

1 4.7 Acknowledgements

2 Authors' Acknowledgements

- 3 We wish to acknowledge the U.S.G.S. Western Mountain Initiative, and advice,
- 4 comments, and reviews from Abby Miller, Bob Krumenaker, David Graber, Vaughn
- 5 Baker, Jeff Connor, and Ben Bobowski. Participants in the November 2006 workshop
- 6 provided valuable comments and context.
- 7 8

Workshop Participants

9 10

- Stan Austin, Rocky Mountain National Park
- Gillian Bowser, National Park Service and Texas A&M University
- 12 John Dennis, National Park Service
- 13 David Graber, Sequoia and Kings Canyon National Parks
- 14 John Gross, National Park Service Vital Signs Program
- 15 Elizabeth Johnson, National Park Service Northeast Regional Office
- 16 Sharon Klewinsky, National Park Service
- 17 Bob Krumenaker, Apostle Islands National Lakeshore
- 18 Abby Miller, The Coalition of National Park Service Retirees
- 19 Shawn Norton, National Park Service
- 20 Mike Soukup, National Park Service
- 21 Lee Tarnay, Yosemite National Park
- 22 Julie Thomas, National Park Service
- 23 Leigh Welling, Crown of the Continent Research Learning Center
- 24 Mark Wenzler, National Parks Conservation Association
- 25
- 26
- 27

1 **4.8 Boxes**

and cu for the genera extence conset	ational Park Service preserves unimpaired the natural altural resources and values of the national park system e enjoyment, education, and inspiration of this and future ations. The Park Service cooperates with partners to I the benefits of natural and cultural resource evation and outdoor recreation throughout this country e world.
Box 4 1.	2. Natural Resource Action Plan Goals National parks are preserved so that this generation and
-	National parks are preserved so that this generation and generations can enjoy, benefit, and learn from them.
1.	National parks are preserved so that this generation and generations can enjoy, benefit, and learn from them. Management of the national parks is improved through greater reliance on scientific knowledge.

27 28

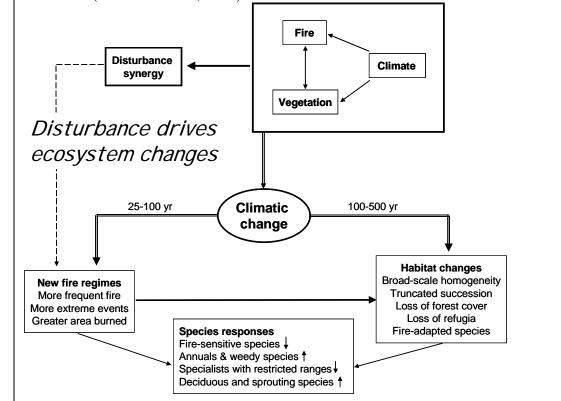
29

30

31

32 33 Box 4.3. Interactions of fire with other stressors and resources

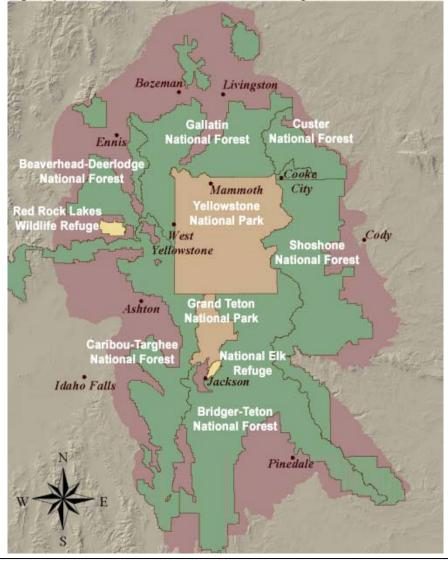
4 Future increases in the size and severity of wildland fires are likely not just in the 5 western park areas, but across the United States (Dale *et al.*, 2001). Such increases 6 would have direct impacts on infrastructure and air quality. There would also be short-7 and long-term consequences for conservation of valued species and their habitats. 8 McKenzie et al. (2004) presented a conceptual model of how interactions between 9 naturally functioning ecosystems with some recurrence interval of fire can be perturbed 10 under conditions of climate change (see below). Warmer and drier summers are likely to 11 produce more frequent and more extensive fires. Trees and other vegetation are also 12 likely to be stressed by drought and increasing insect attacks, since stressed vegetation 13 is predisposed toward other stressors (Paine, Tegner, and Johnson, 1998). Insect-caused 14 mortality can lead to large areas with accumulations of woody fuels, enhancing the 15 16 probability of large fires. More frequent and more extensive fires will lead to greater area burned. Over time this can alter existing forest structure. Depending on the 17 location, homogeneous forest stands can regenerate. Savannahs or grasslands may 18 replace trees in some areas. Increased erosion on slopes may affect forest fertility and 19 stream or lake water quality. Increased fire frequency-indeed, any kind of land 20 disturbance-favors opportunistic and weedy species. Annual weeds, such as cheatgrass 21 22 and buffelgrass in the western United States, regenerate rapidly after fire and produce abundant fuel for future fires. The number of native fire-sensitive species decreases. 23 Vegetation types that are at risk from either fire or the combination of fire and invasive 24 species put obligate bird, mammal, and insect species at risk of local or regional 25 extinction (Mckenzie et al., 2004). 26



species, and climate change
From the freshwater marshes of the Everglades to the shallow waters of Florida Bay, human alterations have resulted in dramatic ecosystem changes—changes that are likely to become exaggerated by climate change. Nutrient enrichment of freshwater sawgrass marshes have led to marshes now dominated by cattails (Unger,
1999). The soil phosphorous content defines these alternate sawgrass or cattail states, and several types of disturbances (fires, drought, or freezes) can trigger a switch between states (Gunderson, 2001). Downstream, the Florida Bay system has flipped from a clear-water, seagrass-dominated state to one of murky water, algal blooms, and
recurrently stirred-up sediments. Hurricane frequency, reduced freshwater flow entering the Bay, higher nutrient concentrations, removal of large grazers such as sea turtles and manatees, sea-level rise, and construction activities that restrict circulation in the Bay
have all contributed to the observed changes (Gunderson, 2001). A balance between freshwater inflows and sea levels maintains the salinity gradients necessary for mangrove ecosystems, which are important for mangrove fish populations, wood stork (<i>Mycteria americana</i>) and roseate spoonbill (<i>Platelea ajaja</i>) nesting colonies, and estuarine crocodiles.
Although there are intensive efforts to increase hydrologic flows to and through the Everglades, climate change is expected to increase the difficulty of meeting restoration goals. Interactions of fire, atmospheric CO ₂ , and hurricanes may favor certain tree species, possibly pushing open Everglades pine savannahs toward closed pin
forests (Beckage, Gross, and Platt, 2006). Tree islands, which are hotspots of biodiversity, and peatlands that make up much of the Everglades landscape, may be additionally stressed by drought and peat fires. Animals that rely on these communities may see their habitat decrease (Smith <i>et al.</i> , 2003). Mangroves may be able to
persist and move inland with climate change, but that will depend or the rates of sea level rise (Davis <i>et al.</i> , 2005).

Box 4.5. The Greater Yellowstone Coordinating Committee (2007)

The Greater Yellowstone Coordinating Committee, established in 1964, has been highly effective at working on public lands issues for the nearly 14 million acres of public lands that include Yellowstone and Grand Teton National Parks, John D. Rockefeller, Jr. Memorial Parkway, five national forests, and two national wildlife refuges (see map below). Subcommittees of managers from federal agencies as well as state and private entities work on a wide variety of cross-boundary issues, including land cover and land use patterns and fragmentation, watershed management, invasive species, conservation of whitebark pine and cutthroat trout, threatened and endangered species, recreation, and air quality. Shared data, information, and equipment have been effective in coordinating specific activities including acquiring and protecting private lands through deeds and conservation easements, raising public awareness, providing tools such as a vehicle washer, and increasing purchasing power. These activities have helped combat the spread of invasive plants, restore fish passageways, conserve energy, reduce waste streams, educate the public, and develop a collective capacity for sustainability across the federal agencies.



Box 4.6. Process for Adaptations of Parks and the Park Service to Climate Change

- Identify resources and processes at risk from climate change
 - o Characterize potential future climate changes
 - Identify which resources are susceptible to change under future climates.
- Develop monitoring and assessment programs for resources and processes at risk from climate change
- Define baselines or reference conditions for protection or restoration
- Develop and implement management strategies for adaptation
 - Consider whether current management practices will be effective under future climates
 - Diversify the portfolio of management approaches
 - Accelerate the capacity for learning
 - Assess, plan, and manage at multiple scales
 - Let the issues define appropriate scales of time and space
 - Form partnerships with other resource management entities
 - Reduce other human-caused stressors to park ecosystems
 - Nurture and cultivate human and natural capital

Box 4.7. Adaptation Options for Resource Managers

National Parks: Adaptation Options for Resource Managers

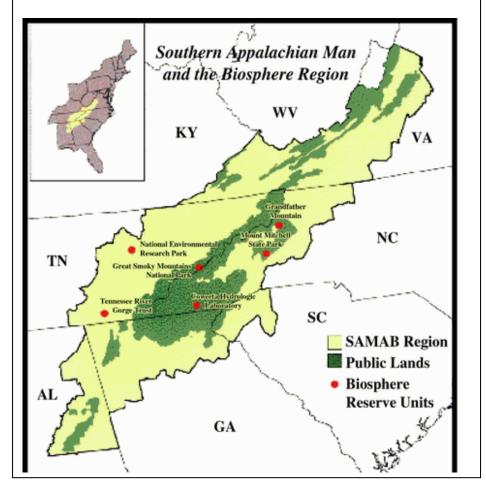
- ✓ Aggressively prevent establishment of invasive non-native species that threaten native species or current ecosystem function.
- ✓ Allow the persistence of non-native species that maintain or enhance ecosystem function.
- ✓ Minimize the spread of disease and alteration of natural disturbance regimes.
- ✓ Maintain species migration corridors.
- ✓ Move or remove human infrastructure to minimize the ecological effects of sudden changes in system state.
- ✓ Minimize sources of pollution and the alteration of natural disturbance regimes.
- ✓ Create refugia for valued aquatic species at risk to the effects of early snowmelt on river flow.
- ✓ Assist in species migrations and transplant species.
- ✓ Allow the establishment of species that are non-native locally, but maintain native biodiversity in the overall region.
- ✓ Restore ecosystems with vegetation that is no longer present locally, but is native to the overall region.

2 3 4

Box 4.8. Examples of Invasive Species Impacts

Buffelgrass (*Pennisetum ciliare*), an African bunchgrass, is spreading rapidly across the Sonoran Desert in southern and central Arizona. The Mojave Desert and Great Basin counterparts to buffelgrass, the brome grasses (*Bromus* spp.) and Arabian Schismus (*Schismus* spp.), cover millions of acres. Brome and Schismus grasses are highly flammable and spread rapidly after fires; their invasion into deserts that evolved with infrequent, low-intensity fires is hastening loss of native species. Among the many charismatic species at risk are saguaro cactuses, Joshua trees, and desert tortoises. Buffelgrass and the Mediterranean annual grasses thrive under most temperature regimes so they are likely to continue expanding (Weiss and Overpeck, 2005). **Box 4.9.** Southern Appalachian Man and the Biosphere Program (2007)

The Southern Appalachian Man and the Biosphere (SAMAB) Program is a public/private partnership that focuses on the Southern Appalachian Biosphere Reserve. The program encourages the use of ecosystem and adaptive management principles. SAMAB's vision is to foster a harmonious relationship between people and the Southern Appalachian environment. Its mission is to promote the environmental health and stewardship of natural, economic, and cultural resources in the Southern Appalachians. It encourages community-based solutions to critical regional issues through cooperation among partners, information-gathering and sharing, integrated assessments, and demonstration projects. The SAMAB Reserve was designated by the United Nations Educational, Scientific, and Cultural Organization (UNESCO) in 1988 as a multiunit regional biosphere reserve. Its "zone of cooperation" covers the Appalachian parts of six states: Tennessee, North Carolina, South Carolina, Georgia, Alabama, and Virginia, and includes Great Smoky Mountains National Park.



Box 4.10. Climate Friendly Parks

With support from EPA, the National Park Service began the Climate Friendly Parks initiative in 2002 (National Park Service, 2007a). The Climate Friendly Parks program provides tools for parks to mitigate their own contributions to climate change and increase energy efficiency. The program also aims to provide park visitors with examples of environmental excellence and leadership that can be emulated in communities, organizations, and corporations across the country. Parks begin with a baseline inventory of their own greenhouse gas emissions, using inventories and models developed by EPA. The baseline assessment is used to set management goals, prioritize activities, and demonstrate how to reduce emissions, both at the level of individual parks and servicewide. Solid waste reduction, environmental purchasing, management of transportation demands (e.g., increasing vehicle efficiency, reducing motorized vehicle use and total miles traveled), and alternative energy and energy conservation measures are considered in developing action plans for emissions reductions by individual parks. In addition, the NPS will extend these efforts to air pollutants regulated under the Clean Air Act, including hydrocarbons, carbon monoxide, sulfur dioxide, nitrogen dioxide, and particulate matter. Education and outreach are strong components of the Climate Friendly Parks Program.

Box 4.11. Definition of Wilderness

A wilderness, in contrast with those areas where man and his own works dominate the landscape, is hereby recognized as an area where the earth and its community of life are untrammeled by man, where man himself is a visitor who does not remain. For the purposes of this chapter, an area of wilderness is further defined to mean an area of undeveloped Federal land retaining its primeval character and influence, without permanent improvements or human habitation, which is protected and managed so as to preserve its natural conditions and which (1) generally appears to have been affected primarily by the forces of nature, with the imprint of man's work substantially unnoticeable; (2) has outstanding opportunities for solitude or a primitive and unconfined type of recreation; (3) has at least five thousand acres of land or is of sufficient size as to make practicable its preservation and use in an unimpaired condition; and (4) may also contain ecological, geological, or other features of scientific, educational, scenic, or historical value (U.S. Congress, 1964).

Box 4.12. Opportunities and Barriers for Rocky Mountain National Park in Adapting to Climate Change

Opportunities:

- Cadre of highly trained natural resource professionals
- Extensive scientifically grounded knowledge of many natural resources and processes
- Continental Divide Learning Center serves as hub of learning and training
- Plan to establish a Science Advisory Board
- Climate Friendly Parks Program has enhanced climate change awareness
- Good working relations with city, county, state, and federal land and resource managers
- RMNP is surrounded on nearly all sides by protected national forest lands, including wilderness.
- Regionally, mountain and high valley lands to the north, west, and south of RMNP are mostly publicly owned and protected, or sparsely populated ranch and second home developments.
- RMNP is a headwater park and controls most of the water rights within its boundaries. As such, it has direct control over its aquatic ecosystems and water quality.

Barriers:

- Insufficient knowledge about individual species' status and trends
- Limited opportunity for long-term strategic planning
- Limited interagency coordination of management programs
- The large and growing urban, suburban, exurban Front Range urban corridor may hinder migration of species into or out of RMNP from the Great Plains and Foothills to the east.

1 4.9 Figures

- 2 **Figure 4.1.** Photograph looking up from the Colorado River at the Grand Canyon,
- 3 courtesy of Jeffrey Lovich, USGS.



- 1 **Figure 4.2.** Everglades National Park, Photo courtesy of National Park Service; photo by
- 2 Rodney Cammauf.



- 1 **Figure 4.3.** Photograph of Joshua tree in Joshua Tree National Park. Photo courtesy of
- 2 National Park Service.



1 **Figure 4.4.** Historical timeline of the National Park Service. Adapted from the National

2 Park Service (2007b).

Two executive orders transferred the War Department's parks and monuments and the Forest Service's monuments to the NPS.		The National Trails System Act provided for the establishment of national trails and designated two national scenic trails.		dwood National rk Expansion Act couraged the tection of national ks from external eats. The National rks and Recreation	The Vail Agenda addressed the status and needs of the national parks in the 21st Century and made an urgent call for park management grounded in scientific research.		
The Organic Act established the NPS and placed all the existing parks under its management. Yellowstone National Park Act established Yellowstone NP "as a public park or pleasuring- ground for the benefit and enjoyment of the people" under control of the Secretary of the Interior.	Mission 66, program, up facilities, str resource m throughout i The Wilderness Act established a National Wilderness Preservation System that would be administered in a way that would leave them unimpaired fi the use and enjoyment.	ograded affing, and anagement the System. The Land and Water Conservation Fund Act established a fund for acquiring new recreation lands either within or adjacent to park units.	adc to t	national parks, including the responsibility to participate in the decision making the determines the qua of the air affecting parks. or The Alaska National Interest Lands the Conservation Act added more than 47	National Park Omnibus Management Act provided	There are nearly 400 National Parks.	
1872 1876 1906 1933 1964 ₁₉₅₆₋ 1965 1968 1970 1978 1980 1990 1992 1998 1999 2007 1966							

- 1
- 2 **Figure 4.5.** Organizational chart of National Park Service. Adapted from the National
- 3 Park Service (2007d).

Level of Organization	Jurisdiction
U.S. Department of Interior National Park Service	National Park Service (NPS) headquarters provides national level leadership and advocacy, policy and regulatory formulation and direction, program guidance, budget formulation, legislative support, accountability for all programs and activities, and management for Servicewide programs. This includes oversight of the 32 Inventory and Monitoring Network Offices. National Program Centers within the headquarters office provide professional and technical support services to regions and park units.
Regional Offices ——	The seven regions in the NPS are each headed by a regional director (who reports to a Deputy Director at the NPS Headquarters). NPS regional directors for each of the seven NPS regions are responsible for strategic planning and direction, policy oversight, and assistance in public involvement, media relations, and strategies for parks and programs within the region. Regional directors are also responsible for program coordination, budget formulation, and financial management.
National Parks	 Each National Park is headed by a superintendent or park manager who manages all park operations to achieve program goals and also directs and controls all program activities. The nearly 400 National Parks include: national parks, national preserves, national monuments, national memorials, national historic sites, national seashores, and national battlefields.

4

- 1 Figure 4.6. Map of the National Park System. Data courtesy of National Park Service,
- 2 Harpers Ferry Center (2007).
- 2 3

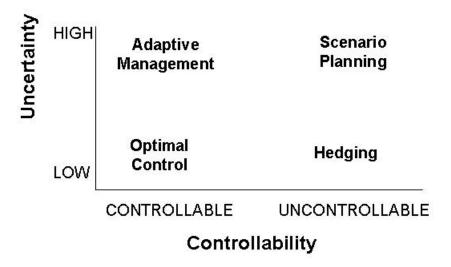


- 1 **Figure 4.7.** Kemp's Ridley hatchlings heading for the water at a hatchling release. Photo
- 2 courtesy National Park Service, Padre Island National Seashore.



SAP 4.4. Adaptation Options for Climate-Sensitive Ecosystems and Resources | National Parks

- 1 **Figure 4.8.** Scenario planning is appropriate for systems in which there is a lot of
- 2 uncertainty that is not controllable. In other cases optimal control, hedging, or adaptive
- 3 management may be appropriate responses. Reprinted from Peterson, Cumming, and
- 4 Carpenter (2003).



- 1 **Figure 4.9.** Photos of Arapahoe Glacier in 1898 and 2004 (NSIDC/WDC for Glaciology,
- 2 Boulder, Compiler, 2006).



Arapahoe Glacier 1898

Arapahoe Glacier 2004

- 1 **Figure 4.10.** Photo pair of Rowe Glacier, with permissions, NSIDC and leachfam
- 2 website (Lee, 1916; Leach, 1994).



