1 2

## 8 Enhancing Capabilities to Measure and Monitor Greenhouse Gases

3 The sources of greenhouse gas (GHG) emissions are varied and complex, as are the potential mitigation 4 strategies afforded by advanced climate change technologies, such as those presented in the previous 5 chapters. Measurement and monitoring systems will be needed to complement these technologies in 6 order to assess their efficacy and sustainability and guide future enhancements. Contributing 7 measurement and monitoring systems cover a wide array of GHG sensors, measurement platforms, 8 monitoring and inventorying systems, and associated analytical tools, including databases, models and 9 inference methods. Development and application of such systems can provide accurate characterizations 10 of advanced technologies, enable increased understanding of performance, guide further research, reduce 11 costs, and improve effectiveness. Research and development (R&D) on these systems is required to 12 increase their capabilities and facilitate and accelerate their adoption.

13 Observations using measurement and monitoring technologies can be used to establish informational

14 baselines necessary for analytical comparisons, and to measure carbon storage and GHG fluxes across a

15 range of scales, from individual locations to large geographic regions. If such baselines are established,

16 the effectiveness of implemented GHG-reduction technologies can be assessed against a background of

17 prior or existing conditions and other natural indicators. Many of the measurement and monitoring

18 technologies and the systems they can enable benefit from the ongoing R&D under the aegis of the

19 Climate Change Science Program (CCSP), and from other Earth observation activities that are underway.

20 All such measurement and monitoring systems could be improved through further development as

21 outlined below, and constitute an important component of a comprehensive Climate Change Technology

22 Program (CCTP) R&D portfolio.

23 On February 16, 2005, 55 countries endorsed a 10-year plan to develop and implement the Global Earth

24 Observation System of Systems (GEOSS) for the purpose of achieving comprehensive, coordinated, and

sustained observations of the Earth system. The U.S. contribution to GEOSS is the Integrated Earth

Observation System (IEOS). IEOS will meet U.S. needs for high-quality, global, sustained information on the state of the Earth as a basis for policy and decision making in every sector of society. A strategic

plan for IEOS<sup>1</sup> was developed by the United States Group on Earth Observation (USGEO), a Subcommit-

28 plan for IEOS was developed by the Onited States Group on Earth Observation (USGEO), a Subcommit-29 tee reporting to the National Science and Technology Council's Committee on Environment and Natural

Resources and released in April 2005. Both the GEOSS and the IEOS are focused around societal

benefits, including climate variability and change, weather forecasting, energy resources, water resources,

32 land resources, and ocean resources - all of which are relevant to the Climate Change Science and

33 Technology Program.

## **8.1 Potential Role of Technology**

35 Measurement and monitoring systems are important to addressing uncertainties associated with cycling of

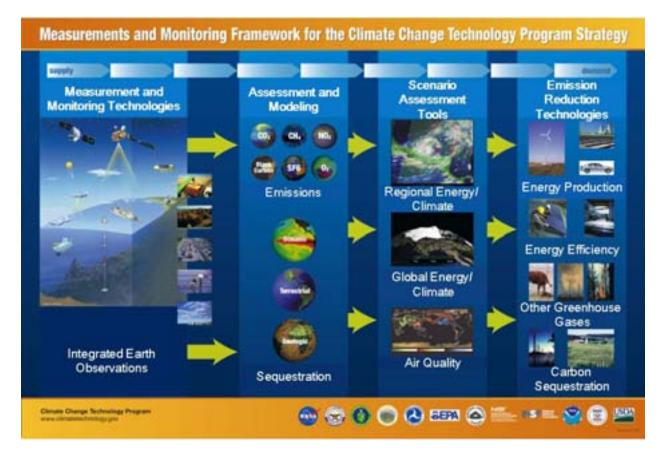
36 GHGs through the land, atmosphere, and oceans, as well as in measuring and monitoring GHG-related

37 performance of various advanced climate change technologies. These systems offer the potential to:

<sup>&</sup>lt;sup>1</sup> Accessible at <u>http://iwgeo.ssc.nasa.gov</u>

- Characterize inventories, concentrations, and cross-boundary fluxes of carbon dioxide (CO<sub>2</sub>) and
   other greenhouse compounds, including the size and variability of the fluxes.
- Characterize the efficacy and durability of particular mitigation technologies or other actions, and
   verify and validate claims for results.
- Measure (directly or indirectly through proxy measurements) anthropogenic changes in sources and
   sinks of GHGs and relate them to causes, to better understand the role of various technologies and
   strategies for mitigation.
- Identify opportunities and plans for guiding research investments in GHG measurement and monitoring methods, technologies, and strategies.
- Explore relationships among changes in GHG emissions, fluxes and inventories due to changes in surrounding environments.
- Optimize the efficiency, reliability, and quality of measurement and monitoring that maximizes
   support for understanding and decision making while minimizing the transaction costs of mitigation
   activities.
- 15 Ideally, an integrated observation system strategy would be employed to measure and monitor the sources
- 16 and sinks of all gases that have an impact on climate change, using the most cost-effective mix of
- 17 techniques ranging from local *in situ* sensors to global remote sensing satellites. This would involve
- 18 technologies aimed at a spectrum of applications, including CO<sub>2</sub> from energy-related activities (such as
- 19 end-use, infrastructure, energy supply, and  $CO_2$  capture and storage) and GHGs other than  $CO_2$  (including
- 20 methane, nitrous oxide, fluorocarbons, ozone, and other GHG-related substances, such as black carbon
- aerosol). An integrating system architecture serves as a guide for many of the step-by-step development
- 22 activities required in these areas. It could establish a framework for R&D that places measurement and
- 23 monitoring technologies in context with the Integrated Earth Observation System (IEOS) and other CCTP
- 24 technologies (see Figure 8-1).
- 25 Such a framework facilitates coordinated progress over time toward effective solutions and common
- 26 interfaces of the gathered data and assessment systems. An integrating architecture would function within
- the context of and in coordination with other federal programs (e.g., CCSP and the U.S. Group on Earth
- 28 Observations) and international programs (e.g., the World Meteorological Organization and the
- 29 Intergovernmental Panel on Climate Change) that provide or use complementary measurement and
- 30 monitoring capabilities across a hierarchy of temporal and spatial scales. It could, therefore, take
- advantage of the synergy between observations to measure and monitor GHG mitigation strategies and
- 32 the research observation systems for the CCSP, as well as the operational observations systems for
- 33 weather forecasting, as described more fully in the CCTP report, *Technology Options for the Near and*
- 34 *Long Term* (DOE CCTP 2003).
- 35 In the near term, opportunities for advancing GHG measuring and monitoring systems present themselves
- as integral elements of the CCTP R&D programs and initiatives. Efforts must focus on the significant
- emission sources and sinks and on measurement and monitoring of carbon sequestration and storage.

1



# Figure 8-1. Measurement and Monitoring Technologies for Assessing the Efficacy, Durability, and Environmental Effects of Emission Reduction and Stabilization Technologies

5 Technology can be developed to address knowledge gaps in GHG emissions and to improve inventories.
6 In some cases it is not necessary or cost-effective to measure emissions directly. In such cases, emissions
7 can be measured indirectly by measuring other parameters as proxies, such as feedstock, fuel, or energy
8 flows (referred to as "parametric" or "accounting-based" estimates); or by measuring changes in carbon
9 stocks. Under CCTP, there is a benefit to undertaking research to test, validate, quantify uncertainties,
10 and certify such uses of proxy measurements.

11 The long-term approach is to evaluate data needs and pursue the development of an integrated and

12 overarching system architecture that focuses on the most critical and supplementary data needs. Common

13 databases would provide measurements for models that could estimate additions and removals of various

- 14 GHG inventories, forecast the long-term fates of various GHGs, and integrate results into relevant
- 15 decision support tools and global-scale monitoring systems. This approach would include protocols for
- 16 calibrated and interoperable (easily exchanged) data products, emissions accounting methods develop-
- 17 ment, and coordination of basic science research in collaboration with CCSP. Tools would be validated
- 18 by experimentation to benchmark protocols (to quantify the improvements that the tools provide), so that
- 19 they would be recognized and accepted by the community-of-practice for emissions-related processes.

1 The measurement and monitoring technologies that are emphasized in the following sections are based on

- 2 their capacity to address one or more of the following criteria:
- Measurement and monitoring technology that support the successful implementation and validation
   of a technological option that mitigates a substantial quantity of GHG emissions, on the order of a
   gigaton of carbon equivalent or more over the course of a decade from the United States.
- Measurement and monitoring technology capacity to reduce a key uncertainty associated with a mitigation option.
- Measurement and monitoring technology sufficiently differentiated from, or adequately integrated
   with, comparable research efforts in the CCSP, IEOS, or other operational Earth observation
   systems.
- Measurement and monitoring technology helping to assure that a proposed advanced climate change
   technology does not threaten either human health or the environment.

## **8.2 Energy Production and Efficiency Technologies**

14 Measurement and monitoring systems provide the capability to evaluate the efficacy of efforts in reducing GHG emissions through the use of (1) low-emission fossil-based power systems; (2) potentially GHG-15 neutral energy supply technologies, such as biomass energy systems (see Chapter 6) and other renewable 16 17 energy technologies, including geothermal energy; and (3) technologies to more efficiently carry and/or 18 transmit energy to the point of use. In this section, the measurement and monitoring R&D portfolio for 19 energy production and efficiency technologies is presented. Each of these technology sections includes a 20 sub-section describing the current portfolio. The technology descriptions include a link to an updated 21 version of the CCTP report, Technology Options for the Near and Long Term. The full report is available 22 at http://www.climatetechnology.gov/library/2005/tech-options/index.htm

## 23 8.2.1 Technology Strategy

24 Measurement and monitoring technologies can enhance and provide direct and indirect emissions meas-25 urements at point and mobile sources of GHG emissions. Point sources can range from electric genera-26 tion plants to industrial facilities, while mobile sources typically refer to vehicles. Table 8.1 summarizes 27 the nature of point and mobile sources and the potential roles for measurement and monitoring technolo-28 gies, which are broadly applicable across the range of emission sources and scales. The technology strat-29 egy emphasizes the potential role of measurement and monitoring technologies in applications across a 30 range of scales, from the individual vehicle to the larger power plant or industrial facility, as well as the 31 balance between those measurement and monitoring technologies needed in both the near and long terms. 32 In the near term, the strategy focuses on technologies that measure multiple gases across spatial 33 dimensions. In the long term, the strategy focuses on development of a system of systems for remote, 34 continuous, and global measurement and monitoring that facilitates emissions accounting from the local

35 to the global level.

#### 1 2

## Table 8-1. Proposed R&D Portfolio for Measurement and Monitoring of Energy Production and Use Technologies

GHG Emission Source	Nature of Emissions and Scale	R&D Portfolio of Measurement and Monitoring Technology
Power Generation	Large point sources	Component and system-level technologies to enable and demonstrate direct measurements, continuous emission monitoring, on-board diagnostics, remote sensing, data transmission and archiving, inventory-based reporting, and decision support systems.
Industrial Facility	Many different processes, but mostly point sources	As above.
Transportation	Many mobile sources and widely distributed	As above.

## 3 8.2.2 Current Portfolio

R&D programs for measurement and monitoring technologies spanning the federal complex are focused
 on a number of areas including:

- High-temperature sensors for NO<sub>x</sub> and ozone, ammonia and other gas emissions, with application in caustic industrial environments (e.g., steel mills, pulp and paper industries)
- 8 Fast-response mass spectrometers, and field deployable isotope analysis systems
- Continuous emissions monitors (CEMs) for measuring multiple gases at point sources (linked with
   energy use statistics at a facility)
- 11 Light Detection and Ranging (LIDAR) for remote monitoring of truck and aviation emissions.
- 12 The overall goals are to develop sensors and data transmission systems that allow quantification of
- 13 emission reductions resulting from energy efficiency improvements. For more details on the current
- 14 R&D activities, see (CCTP 2005):
- 15 http://www.climatetechnology.gov/library/2005/tech-options/index.htm

### 16 **8.2.3 Future Research Directions**

- 17 The current portfolio supports the main components of the technology development strategy and
- 18 addresses the highest priority current investment opportunities in this technology area. For the future,
- 19 CCTP seeks to consider a full array of promising technology options. From diverse sources, suggestions
- 20 for future research have come to CCTP's attention. Some of these, and others, are currently being
- 21 explored and under consideration for the future R&D portfolio. These include:
- Improvements in performance, longevity, autonomy, spatial resolution of measurements, and data transmission of CEMs with the ability to measure multiple gases.

- More thorough process knowledge and life-cycle analysis for the estimation of changes in emission
   factors as a function of time and process.
- Satellite-based sensors for direct measurement of CO<sub>2</sub> and other gases or indicators, tracers, and isotopic ratios.
- Low-cost, multiple wireless micro sensor networks to monitor migration, uptake, and distribution
   patterns of CO<sub>2</sub> and other GHGs in soil and forests.
- Data protocols and analytical methods for producing and archiving specific types of data to enable
   interoperability and long-term maintenance of data records, data production models, and emission
   coefficients that are used in estimating emissions.
- Direct measurements to replace proxies and estimates when these measurements are more cost effective in order to optimize emissions from sources and improve understanding of the processes
   behind the formation of GHGs.
- 13 The public is invited to comment on the current CCTP portfolio, including future research directions, and
- 14 identify potential gaps or significant opportunities. No assurance can be provided that any suggested
- 15 concept would meet the criteria for investment. However, CCTP can be assisted by such comments in its
- 16 desire to consider a full array of promising technology options.

## 17 8.3 CO<sub>2</sub> Capture and Sequestration

- 18 As discussed in Chapter 6, capture, storage, and sequestration of CO<sub>2</sub> can be accomplished by various
- 19 approaches, including capture from point sources, accompanied by geologic or oceanic storage, and
- 20 terrestrial sequestration. Advanced technologies can make significant contributions to measuring and
- 21 monitoring GHG emissions that are captured, stored, and sequestered.
- 22 Innovations to assess the integrity of geologic structure, leakage from reservoirs, and accounting of
- 23 sequestered GHGs are useful. Also useful are integrated carbon sequestration measurements of different
- components (e.g., geologic, oceanic, and terrestrial) across a range of scales and time, from the point of
- 25 use at the present time to regional or larger scales over the future to provide a consistent net accounting of
- 26 GHG inventories, emissions, and sinks. Advanced measurement and monitoring technologies can
- 27 provide histories of CO<sub>2</sub> concentration profiles near the sites of sequestration and track the potential
- 28 release of  $CO_2$  into the atmosphere. Different measurement and monitoring strategies associated with the
- 29 three alternative storage and sequestration approaches are described in the sections that follow.

## 30 8.3.1 Geologic Sequestration

- 31 Measurement and monitoring technologies are useful to assess the performance and efficacy of geologic
- 32 storage systems. They will be critically important in assessing the integrity of geologic structures,
- transportation, and pipeline systems, the potential of leakage of sequestered GHGs in geologic structures,
- and in fully accounting for GHG emissions.

## 1 8.3.1.1 Technology Strategy

- 2 Realizing the possibilities of these technologies employs a research portfolio that embraces a combination
- 3 of measurement and monitoring technologies that focuses on separation and capture, transportation, and
- 4 geologic storage. In the near term, technologies can be improved to measure efficacy of separation and
- 5 capture, and the integrity of geologic formations for long-term storage. Within the constraints of
- 6 available resources, a balanced portfolio addresses the objectives shown in Table 8-2.

## Table 8-2. Proposed R&D Portfolio for Measurement and Monitoring Systems for Geologic Sequestration

System Concepts	R&D Portfolio	
Separation and Capture	<ul> <li>Monitors for CO<sub>2</sub> emissions using process knowledge</li> <li>Sensors to monitor fugitive emissions around facilities</li> </ul>	
Transportation	<ul> <li>Leak detection systems from pipelines and other transportation</li> <li>Pressure transducers</li> <li>Remote detectors</li> <li>Gaseous tracers enabling remote leakage detection</li> </ul>	
Geologic Storage	<ul> <li>Detectors for surface leakage</li> <li>Indicators of leakage based on natural and induced tracers</li> <li>Seismic/electromagnetic/electrical resistivity/pressure monitoring networks</li> </ul>	

## 9 8.3.1.2 Current Portfolio

10 Recent progress has been made in developing measurement and monitoring technologies for geologic

- 11 carbon sequestration. There are many technologies for monitoring and measuring that exist today.
- 12 However they may need to be modified to meet the requirements of  $CO_2$  storage. The goal is to develop
- 13 the ability to assess the continuing integrity of subsurface reservoirs using integrated system of sensors,
- 14 indicators, and models; improve leak detection from separation and capture pipeline systems; apply
- 15 remote sensors to fugitive emissions from reservoirs and capture facilities; improve, develop, and
- 16 implement tracer addition and monitoring programs; evaluate microbial mechanisms for monitoring and
- 17 mitigating diffuse GHG leakage from geologic formations; and more. For more information on the
- 18 current R&D activities, see Section 5.3 (CCTP 2005):
- 19 http://www.climatetechnology.gov/library/2005/tech-options/tor2005-53.pdf
- 20 Both surface and subsurface measurement systems for  $CO_2$  leak detection and reservoir integrity
- 21 estimates have been employed at sites currently storing CO<sub>2</sub>. Large measurement and monitoring efforts
- 22 have taken place at Weyburn, Alberta, and at Sleipner in the North Sea. Within the measurement systems
- employed at these sites, seismic imaging using temporal analyses of 3-dimensional (3D) seismic
- structures (called 4D seismic analyses) have been commonly employed to characterize the reservoir,
- 25 determine changes in reservoir structure and integrity, and to determine locations of CO<sub>2</sub> that have been
- 26 pumped downhole. At the Sleipner site, for example, efforts to quantify the CO<sub>2</sub> have been undertaken
- 27 through 4D seismic research. Other methods of subsurface reservoir analyses are cross-well seismic
- tomography, passive and active doublet analyses, microseismic analyses, and electromagenetic analyses.

- 1 Leak detection of CO<sub>2</sub> from storage reservoirs has been performed in the subsurface and surface regions.
- 2 Within the subsurface, groundwater chemistry, precipitation of calcite, and subsurface CO<sub>2</sub> concentration
- 3 measurements have been used to detect small gas emissions from reservoirs. At the ground surface,  $CO_2$
- 4 flux changes, isotopes of  $CO_2$  and other tracers, and vegetation changes have been monitored to detect
- 5 surface leaks of  $CO_2$  and identify the source.
- 7 Specific examples include four ongoing experiments: 9 (1) Seismic methods are being used at the Sleipner test 11 site to map the location of  $CO_2$  storage. (2) Models, geophysical methods, and tracer indicators are being 13 15 developed through the GEO-SEO project (see 17 Box 8-1). (3) Detection of  $CO_2$  emissions from natural 19 reservoirs has been investigated by researchers at the 21 Colorado School of Mines, University of Utah, and the 23 Utah Geological Survey, including isotopic discrimina-25 tion of biogenic CO<sub>2</sub> from magmatic, oceanographic, 27 atmospheric, and natural gas sources. (4) Fundamental
- 29 research on high-resolution seismic and electromag-
- 31 netic imaging and on geochemical reactivity of high
- 33 partial-pressure  $CO_2$  fluids is being conducted.

## 35 8.3.1.3 Future Research Directions

Box 8-1 **Geological Sequestration of Carbon Dioxide** (GEO-SEQ) is a comprehensive program examining a range of issues that include cost optimization, monitoring, modeling, and capacity estimation, associated with CO<sub>2</sub> sequestration in geological formations. The GEO-SEQ Project is a public-private applied R&D partnership, formed with the goal of developing the technology and information needed to enable safe and cost-effective geologic sequestration by the year 2015. The effort, supported by DOE and involving several of its national laboratories, as well as universities and industry, conducts applied research and development to reduce the cost and potential risk of sequestration, as well as to decrease the time to implementation. See DOE-NETL (2004).

- 36 The current portfolio supports the main components of the technology development strategy and
- 37 addresses the highest priority current investment opportunities in this technology area. For the future,
- 38 CCTP seeks to consider a full array of promising technology options. From diverse sources, suggestions
- 39 for future research have come to CCTP's attention. Some of these, and others, are currently being
- 40 explored and under consideration for the future R&D portfolio. These include:
- Tying the experimental research to the process models for geological storage systems, where fate and transport of the stored CO<sub>2</sub> are measured and verified with models. This contributes to verification of CO<sub>2</sub> storage in geologic structures in both the near and long terms.
- The ability to assess the continuing integrity of subsurface reservoirs using an integrated system of
   sensors, indicators, and models. The heterogeneity of leakage pathways and probable changes over
   time make detection and quantification difficult.
- Indicators such as seismic, electromagnetic imaging, and tracers are needed for quantitative
   determination of CO<sub>2</sub> stored and specific locations of where the CO<sub>2</sub> is located underground.
- Improvements in leak detection from separation and capture and pipeline systems. Low leakage
   rates occurring at spatially separated locations make full detection difficult.
- 51 The public is invited to comment on the current CCTP portfolio, including future research directions, and
- 52 identify potential gaps or significant opportunities. No assurance can be provided that any suggested
- 53 concept would meet the criteria for investment. However, CCTP can be assisted by such comments in its
- 54 desire to consider a full array of promising technology options.

## 1 8.3.2 Terrestrial Sequestration

2 Sequestering carbon in terrestrial ecosystems (forests, pastures, grasslands, croplands, etc.) increases the 3 total amount of carbon retained in biomass, soils, and wood products. Methods used to measure and 4 monitor terrestrial sequestration of carbon should address both the capture and retention of carbon in both 5 above- and below-ground components of ecosystems. Determining measures of the desired levels of net 6 sequestration will depend on evaluation of GHG emissions as a function of management practices and 7 naturally occurring environmental factors (Post et al. 2004).

## 8 8.3.2.1 Technology Strategy

9 Measurement and monitoring systems employ an R&D portfolio that provides for integrated, hierarchical

10 systems of ground-based and remote sensing technologies of different system components over a range of

scales. A system's utility is based on its applicability to a wide range of potential activities and a very

12 diverse land base, an accuracy that satisfies reporting requirements of the 1605(b) voluntary reporting

13 system (EIA 2004), and a cost of deployment such that measurement and monitoring does not outweigh

- the value of the sequestered carbon. A balanced portfolio should address (1) remote sensing and related technology for land cover and land cover change analysis, biomass and net productivity measurements.
- technology for land cover and land cover change analysis, biomass and net productivity measurements, vegetation structure, etc.; (2) low-cost portable, rapid analysis systems for *in situ* soil carbon measure-
- 17 ments; (3) flux measurement systems; (4) advanced biometrics from carbon inventories; (5) carbon and
- nutrient sink/source tracing and movement, including using isotope markers; and (6) analysis systems that
- relate management practices (e.g., life-cycle wood products, changes in agriculture rotations, energy use
- in ecosystem management, and others) to net changes in emissions and sinks over time (e.g., changes in

21 agriculture rotations, energy use in ecosystem management, and others).

## 22 8.3.2.2 Current Portfolio

23 Current research activities associated with terrestrial sequestration are found across a number of federal

24 agencies. The goals of the current activities are to provide an integrated hierarchical system of ground-

25 based and remote sensing for carbon pools and CO<sub>2</sub> and other GHG flux measurements; reduce

- 26 uncertainty on regional-to-country scale inventories of carbon stocks; develop low-cost, portable, rapid
- analysis systems for in situ soil carbon measurements; and develop standard estimates that relate to
- 28 management practices to net changes in emissions/sinks over time.
- 29 For a detailed discussion on technologies and current research activities, see Section 5.4
- 30 http://www.climatetechnology.gov/library/2005/tech-options/tor2005-54.pdf,
- 31 Section 3.2.3.1 <u>http://www.climatetechnology.gov/library/2005/tech-options/tor2005-3231.pdf</u>, and

32 Section 3.2.3.2 <u>http://www.climatetechnology.gov/library/2005/tech-options/tor2005-3232.pdf</u>

- 33 (CCTP 2005).
- 34 The current portfolio includes the following:
- EPA, with assistance from the U.S. Department of Agriculture's (USDA's) Forest Service, prepares
- 36 national inventories of emissions and sequestration from managed lands. These inventories capture
- 37 changes in the characteristics and activities related to land uses, and are subject to ongoing
- 38 improvements and verification procedures.

- 2 The USDA Forest Service Forest Inventory and 4 Analysis Program and the Natural Resources 6 Conservation Service's National Resources 8 Inventory provide baseline information to assess 10 the management, structure, and condition of 12 U.S. forests, croplands, pastures, and grasslands. This information is then converted to State, 14 16 regional, and national carbon inventories. 18 Hierarchical, integrated monitoring systems are being designed in pilot studies such as the 20 Delaware River Basin interagency research 22
- 24 initiative.
- Prototype soil carbon analysis systems have been developed and are undergoing preliminary
   field testing.
- Methods are being developed for the use of
  Synthetic Aperture Radar in estimating forest bole
  volume at landscape scale.
- Satellite and low-altitude remote sensing systems have been developed that can quantify agricultural land features at spatial resolution of approximately 0.5 square meters and measure indicators of the carbon sequestration capacity of land use.
- Prototype versions of web-based tools are being
  developed for estimating carbon budgets for
  regions.
- Multidisciplinary studies are providing increased
   accuracy of carbon sequestration estimates related
   to land management and full accounting of
   land/atmosphere carbon exchange.
- 62 The Agriflux and AmeriFlux programs (see 64 Boxes 8-2 and 8-3) are being implemented to improve the understanding of carbon pools and 66 68 fluxes in large-scale, long-term monitoring areas. 70 The flux measurements provide quantitative data 72 for calibrating/validating remote sensing and other 74 estimates of carbon sequestration. Approaches for scaling these results to regional estimates are 76 under development (DOE-ORNL 2003). 78

#### Box 8-2 Agriflux

The Agriflux network is being developed by the USDA to measure the effects of environmental conditions and agricultural management decisions on carbon exchange between the land and the atmosphere. The network now comprises more than 125 sites in North and South America. Studies will identify crop management practices to optimize crop yield, crop quality, and carbon sequestration and other environmental conditions. Research will lead to new ways for prediction and early detection of drought in agricultural systems based on weekly and monthly climate forecasts.



Box 8-3 AmeriFlux

Flux towers such as the one pictured above are taking long-term measurements of CO<sub>2</sub> and water vapor fluxes in over 250 sites throughout the world, including the United States. Data gathered from these measurement sites are important to understand interactions between the atmospheric and terrestrial systems. The network (<u>http://public.ornl.gov/ameriflux/</u>) is part of an international scientific program of flux measurement networks (e.g., FLUXNET-Canada, CarboEurope, and AsiaFlux) that seeks to better understand the role of the terrestrial biosphere carbon cycle. See <u>http://www.fluxnet.ornl.gov/fluxnet/index.cfm</u> for a global listing of flux towers.

- Other aerospace research activities focusing on imaging and remote sensing methods include LIDAR 1 2 and RADAR, used for 3D imaging of forest structure for the estimation of carbon content in standing 3 forests.
- 4 • Isotopes are being used to assess sequestration potentials by monitoring fluxes and pools of carbon in 5 natural ecosystems.
- 6 Increased accuracy of carbon sequestration estimates is being accomplished for use in land 7 management and full carbon accounting procedures.
- 8 Ongoing tillage and land conservation practices offer test beds for ground-based and remote sensing 9 methods, as well as verification of rules of thumb for emission factors.
- 11 Many of the DOE National 13 Laboratories are conducting R&D on in situ and remote sensing technologies 15 17 and laser-based diagnostics, supported 19 by a variety of federal agencies. 21 These diagnostics include microbial 23 indicators, Laser Induced Breakdown 25 Spectroscopy (LIBS), LIDAR, 27 Fourier Transform Infrared (FTIR) 29 Spectroscopy, and a variety of satellite 31
- Earth observation programs (see
- 33 Box 8-4).

#### 35 8.3.2.3 **Future Research** 37 **Directions**

- 39 The current portfolio supports the main
- components of the technology development 41
- 43 strategy and addresses the highest priority
- 45 current investment opportunities in this
- 47 technology area. For the future, CCTP
- 49 seeks to consider a full array of promising
- 51 technology options. From diverse sources,
- 53 suggestions for future research have come
- 55 to CCTP's attention. Some of these, and
- 57 others, are currently being explored and
- under consideration for the future R&D 59
- 61 portfolio. These include:

#### Box 8-4 **Diagnostic Technologies**

Laser Induced Breakdown Spectroscopy (LIBS) is a robust chemical analysis technique that has found application in a range of areas where rapid, remote and semi-quantitative analysis of chemical composition is needed. The technique in its essential form is guite simple. Light is used to ionize a small portion of the analyte and the spectral emission (characteristic of the electronic energy levels) from the species in the resulting plasma is collected to determine the chemical constituents. Most often the light comes from a laser since high photon fluxes can be obtained readily with this type of light source. By focusing the light from the laser to a small spot, highly localized chemical analysis can be performed.

Light Detection and Ranging (LIDAR) uses the same principle as RADAR. The LIDAR instrument transmits light out to a target. The transmitted light interacts with and is changed by the target. Some of this light is reflected/ scattered back to the instrument where it is analyzed. The change in the properties of the light enables some property of the target to be determined. The time for the light to travel out to the target and back to the LIDAR is used to determine the distance to the target.

Fourier Transform Infrared Spectroscopy (FTIR) technology has the capability to measure more than 100 of the 189 Hazardous Air Pollutants (HAPs) listed in Title III of the Clean Air Act Amendments of 1990. FTIR has the capability of measuring multiple compounds simultaneously, thus providing an advantage over current measurement methods which measure only one or several HAPs. FTIR can provide a distinct cost advantage since it can be used to replace several traditional methods.

- 63 • Further development of imaging and
- 64 volume measurement sensors for land use/land cover and biomass estimates.
- 65 • Development of low-cost, practical methods to measure net carbon gain by ecosystems, and life 66 cycle analysis of wood products, at multiple scales of agriculture and forest carbon sequestration.

- Isotope markers to identify and distinguish between natural and human sources and determine
   movement of GHGs in geological, terrestrial, and oceanic systems.
- Identification of new measurement technology needs that support novel sequestration concepts such as enhanced mechanisms for CO<sub>2</sub> capture from free air, new sequestration products from genome sequencing, and modification of natural biogeochemical processes.
- 6 The public is invited to comment on the current CCTP portfolio, including future research directions, and
- 7 identify potential gaps or significant opportunities. No assurance can be provided that any suggested
- 8 concept would meet the criteria for investment. However, CCTP can be assisted by such comments in its
- 9 desire to consider a full array of promising technology options.

## 10 8.3.3 Oceanic Sequestration

- 11 Sequestering carbon in oceans generally refers to two techniques: direct injection of CO<sub>2</sub> to the deep
- 12 ocean waters and fertilization of surface waters with nutrients. For direct injection, CO<sub>2</sub> streams are
- 13 separated, captured, and transported using processes similar to those for geologic sequestration, and
- 14 injected below the main oceanic thermocline (depths of greater than 1,000 to 1,500 meters). Fertilization
- 15 of the oceans with iron, a nutrient required by phytoplankton, is a potential strategy to accelerate the
- 16 ocean's biological carbon pump and thereby enhance the draw-down of  $CO_2$  from the atmosphere. For a
- 17 description of oceanic sequestration approaches, see Section 6.4 in Chapter 6.
- 18 Measuring and monitoring technologies associated with CO<sub>2</sub> injection are directed towards the perform-
- ance of the quantities of CO<sub>2</sub> injected and dispersion of the concentrated CO<sub>2</sub> plume. Measurement and
- 20 monitoring technologies associated with ocean fertilization are focused on the quantity of carbon exported
- 21 deeper in the water column and the stability and endurance of the carbon sink. Carbon sequestration in
- 22 oceans can be enhanced significantly, but this has yet to be demonstrated, and the environmental impact
- 23 of such an approach has not been fully evaluated.

## 24 8.3.3.1 Technology Strategy

- 25 These technologies could be advanced through R&D in direct measurement and model analysis, as well
- as indirect indicators that can be used across spatial scales for obtaining process information and for
- 27 ocean-wide observations. In the near term, possible advances include: (1) measurement of
- comprehensive trace gas parameters (total CO<sub>2</sub>, total alkalinity, partial pressure of CO<sub>2</sub>, and pH) to
- 29 monitor the  $CO_2$  concentration in seawater; (2) development of indirect indicators of fertilization
- 30 effectiveness using remote sensing technology; and (3) development of  $CO_2$  sensors that "track" the
- 31 dissolved CO<sub>2</sub> plume from injection locations. In the long term, advances could include a system that
- 32 monitors  $CO_2$  in the oceans, temporally and spatially, using integrated measurement and monitoring
- 33 concepts, satellite-based sensors, and other analysis systems that can avoid costly ship time.

## 34 8.3.3.2 Current Portfolio

- 35 The goal of the current research in support of measurement and monitoring technologies associated with
- 36 ocean sequestration is to develop integrated concepts that include direct measurement, model analysis,
- 37 and indirect indicators that can be used across scales; data transmission and analysis systems that avoid
- 38 costly shipping time; quantitative satellite-based sensors; and development of plume dispersion models

- 1 for direct injection of CO<sub>2</sub>. Research
- 2 activities in support of measurement and
- 3 monitoring technologies associated with
- 4 ocean sequestration have been underway for
- 5 several years. See Section 5.5
- 6 (CCTP 2005):
- 7 <u>http://www.climatetechnology.gov/library/2</u>
- 8 <u>005/tech-options/tor2005-55.pdf</u>
- 9 For example, for more than 13 years, DOE
- 10 and the National Oceanic and Atmospheric
- 11 Administration (NOAA) sponsored the
- 12 ocean carbon dioxide survey during the
- 13 World Ocean Circulation Experiment,
- 14 monitoring the carbon concentration in the
- 15 Indian, Pacific, and Atlantic Oceans from
- 16 oceanographic ships (Box 8-5).
- 17 Another R&D effort underway is to develop
- 18 low-cost discrete measurement sensors that
- 19 can be used in conjunction with the conduc-
- 20 tivity, temperature, depth, and oxygen
- 21 sensors to measure the ocean profile on
- 22 oceanographic stations.

### 23 **8.3.3.3** Future Research Directions

#### Box 8-5 World Ocean Circulation Experiment

The **World Ocean Circulation Experiment (WOCE)** was a component of the World Climate Research Program (WCRP) designed to investigate the ocean's role in decadal climate change. NSF, NASA, NOAA, the Office of Naval Research (ONR), and DOE supported U.S. participation in WOCE. Scientists from more than 30 countries collaborated during the WOCE field program to sample the ocean on a global scale with the aim of describing its large-scale circulation patterns, its effect on gas storage, and how it interacts with the atmosphere. As the data are collected and archived, they are being used to construct improved models of ocean circulation and the combined ocean-atmosphere system that should improve global climate forecasts.

In 2004, as its final activity, the WOCE program published a series of four atlases, concentrating respectively on the hydrograph of the Pacific, Indian, Atlantic, and Southern Oceans. The Southern Ocean is given a separate volume because of the importance of the circumpolar flow on the transport of heat, freshwater, and dissolved components. The volumes each have three main components: full-depth sections, horizontal maps of properties on density surfaces and depth levels, and property-property plots. The vertical sections feature potential temperature, salinity, potential density, neutral density, oxygen, nitrate, phosphate, silicate, CFC-11, 3He, tritium, 14C, 13C, total alkalinity and total carbon dioxide, against depth along the WOCE Hydrographic Program one-time lines.

- 24 The current portfolio supports the main
- 25 components of the technology development strategy and addresses the highest priority current investment
- 26 opportunities in this technology area. For the future, CCTP seeks to consider a full array of promising
- technology options. From diverse sources, suggestions for future research have come to CCTP's
- attention. Some of these, and others, are currently being explored and under consideration for the future
- 29 R&D portfolio. These include:
- Measurement of injected CO<sub>2</sub>, and the tracking and dispersion of the concentrated CO<sub>2</sub> plume.
- Monitoring of the plume or pool to verify trajectory and lack of contact with the mixed layer.
- Monitoring of the local fauna for adverse effects of enhanced acidity or alkalinity and/or pH changes.
- 34 With iron fertilization, it is not well understood whether the excess production stimulated by iron
- 35 fertilization is exported out of the mixed layer, and on what time scale it remains out of contact with the
- 36 atmosphere. To better understand this, the following R&D investments in measurement technologies
- 37 would help:
- Measurement of the amount of CO<sub>2</sub> drawn down per unit of fertilization effort.

- Characterization of the fate and transport of organic carbon exported deeper in the water column and its longevity from using fertilization technologies, including the spatial and temporal CO<sub>2</sub>
   concentration histories.
- Technologies that can provide accurate monitoring of local CO<sub>2</sub> concentrations and pH. Monitoring of fauna most likely will involve sampling bacterial populations using advanced biological techniques, but may also include macrofauna as appropriate.
- In addition to the specific measurements noted above, it will also be necessary to conduct ocean circulation studies and modeling support selection of injection and fertilization site and estimating storage timescale. As in deep ocean injection, the impact of fertilization on the ocean's biota and chemistry can be monitored carefully to determine the behavior and possible impacts (e.g., pH changes, fish behavior) to deep ocean systems, including the effects of nutrient fluxes on plankton biogeochemistry.
- 13 The public is invited to comment on the current CCTP portfolio, including future research directions, and
- 14 identify potential gaps or significant opportunities. No assurance can be provided that any suggested
- 15 concept would meet the criteria for investment. However, CCTP can be assisted by such comments in its
- 16 desire to consider a full array of promising technology options.

## 17 **8.4 Other Greenhouse Gases**

- 18 As discussed in Chapter 7, a wide variety of substances other than CO<sub>2</sub> contribute to the atmospheric
- 19 burden of GHGs. Other GHGs include methane, nitrous oxide, chlorofluorocarbons, perfluorocarbons,
- 20 sulfur hexaflourine (SF<sub>6</sub>), hydrofluorocarbons (HFCs), tropospheric ozone precursors, and black carbon
- 21 aerosols. These gases are emitted from both point sources (industrial plants) and diffuse sources (open
- 22 pit coal mines, landfills, rice paddies, and others), and offer unique challenges for measurement and
- 23 monitoring emissions due to their spatial and temporal variations. A robust R&D program should
- 24 consider direct measurements of emissions and reporting methods and will become part of a larger
- 25 integrated system. Moreover, the program should consider the needs for measurement and monitoring
- both for point sources, and for the extensive and important diffuse sources, such as those associated with
- agriculture.

## 28 8.4.1 Technology Strategy

- 29 Advanced technologies can make important contributions to direct and indirect measurement and
- 30 monitoring approaches for point and diffused sources of emissions. Realizing the contributions of these
- 31 technologies employ an R&D portfolio that combines a number of areas.
- 32 In the near term, technical improvements to measurement equipment and sampling procedures can
- 33 improve extended period sampling capabilities that would allow better spatial and temporal resolution of
- 34 emissions estimates. Software development that allows further integration of measurement data with
- 35 emission modeling processes can lead to improved estimates. In addition, instruments to measure from
- 36 stand-off distances (tower measurements), and airborne and space-borne sensors to address regional,
- 37 continental, and global reductions of GHG emissions can be developed.

- 1 In the long term, development of inexpensive CEMs, satellite-based sensors, and improved accounting
- 2 estimates of emissions offer promise. Integrating modeling techniques, including inverse modeling
- 3 procedures that integrate bottom-up and top-down emissions data, regional or global data are also
- 4 desirable to identify data gaps or confirm source levels. To facilitate the delivery of cost-effective
- 5 solutions, the strategy will couple academic and national laboratory R&D to benchmarking and transfer to
- 6 industry for production and deployment.

## 7 8.4.2 Current Portfolio

- 8 There is a wide range of ongoing R&D programs in the area of measurement and monitoring of emissions
- 9 of other GHGs. The goals of these programs are to develop an integrated system that meshes observa-
- 10 tions (and estimations) from point sources, diffuse sources, regional sources, and national scales;
- 11 inexpensive and easily deployed sensors for a variety of applications, such as stack emissions, N<sub>2</sub>O
- 12 emissions across agricultural systems, CO<sub>2</sub> fluxes across forested regions, CO<sub>2</sub> and other GHG emissions
- 13 from transportation vehicles; accurate "rules-of-thumb" (reporting/accounting rules) for practices that
- 14 reduce emissions or increase sinks; a high-resolution system that captures process-level details of sources
- and sinks (e.g.  $CO_2$  or  $CO_2$ , isotopes) and a methodology to scale it up reliably; and data archiving and
- 16 analysis system-to-integration observations and reporting information. A detailed review of these R&D
- 17 activities can be found in Section 5.6 (CCTP 2005):
- 18 <u>http://www.climatetechnology.gov/library/2005/tech-options/tor2005-56.pdf</u>
- 19 The following is a summary of some of these programs:
- Annual national inventories prepared by EPA rely on both indirect modeling techniques and direct
   measurement data. These inventories capture changes in the characteristics and activities related to
   each source, and are subject to ongoing improvements and verification procedures. The indirect
   modeling procedures developed for these inventories are particularly important to capture emissions
   from diffuse area sources where individual measurements are not practical.
- 25 Through the Advanced Global Atmospheric Gases Experiment (AGAGE) Network and other 26 university-led measurement programs, NASA Earth science research includes measuring global 27 distributions and temporal behavior of biogenic and anthropogenic gases important for both 28 stratospheric ozone and climate. These include CFCs, HCFCs, HFCs, halons, nitrous oxide, 29 methane, hydrogen, and carbon monoxide. Measurements made at the sites in the NASA-sponsored 30 AGAGE network, along with sites in cooperative international programs, are used in international 31 assessments for updating global ozone depletion and climate forcing estimates and in NASA's 32 triennial report to the Congress and the EPA on atmospheric abundances of chlorine and bromine 33 chemicals.
- NOAA monitors the global atmospheric concentration of methane, nitrous oxide,
   chlorofluorocarbons (CFCs), HFCs, halons and SF<sub>6</sub>, in addition to CO<sub>2</sub>, through its network of
   observatories and global cooperative programs. Through these measurements the global climate
   forcing by GHGs is updated annually.
- There are generally well-established measurement procedures for energy and industrial point
   sources, as well as for diffuse sources that are involved with voluntary programs of reduction (e.g.,
   natural gas, coal mines) or are subject to monitoring through regulatory programs for other gases

(e.g., landfills). There is ongoing integration of these direct measurement results with indirect
 modeling procedures as part of the national inventory process.

- Recent activities for sources such as agricultural soils, livestock, and manure waste focus on
- 4 advanced modeling of emissions with verification and validation by direct measurements.
- 5 Improvements to sampling and measurement techniques are a current priority for these sources.
- A number of measurement technologies have evolved to address the diffuse nature of many of the
   non-CO<sub>2</sub> sources. These include advanced chamber techniques for *in situ* sensors, FTIR, tracer gas,
   micrometeorological methods, and leak detection systems. The results of these measurements are
   being used to verify and feed back to emission factor development.
- Black carbon and tropospheric ozone precursor emissions are an emerging area of importance.
   Although there is long history of monitoring particulate matter and ozone precursor emissions for
   criteria pollutant inventories, investigations into the particular sources, speciated forms, and fate of
   these gases and aerosols that are most applicable to climate forcing potential have become a priority
   research area.
- EPA is conducting analysis and research to improve GHG inventories and emissions estimation
   methods, implementing formalized quality control/quality assurance procedures and uncertainty
   estimation. This concentrated effort will improve all emission estimates for all source categories by
   identifying areas where to target improved or expanded measurement and monitoring efforts.

## 19 **8.4.3 Future Research Directions**

20 The current portfolio supports the main components of the technology development strategy and

- addresses the highest priority current investment opportunities in this technology area. For the future,
- 22 CCTP seeks to consider a full array of promising technology options. From diverse sources, suggestions
- 23 for future research have come to CCTP's attention. Some of these, and others, are currently being

24 explored and under consideration for the future R&D portfolio. These include:

- Further development of measurement, monitoring, and sampling techniques for agricultural sources, particularly in the area of nitrous oxide (N<sub>2</sub>O) from agricultural soils and methane (CH<sub>4</sub>) and N<sub>2</sub>O
   from manure waste. These techniques would address the temporal and spatial variation that is
   inherent to these emission sources.
- Development of high quality and current emission factors for black carbon, and, to some extent,
   tropospheric ozone precursors where there is limited measurement data available.
- CEMs that can measure multiple gases are well developed, but improvements in performance,
   longevity, autonomy, spatial resolution of measurements, and data transmission would improve
   measurement of multiple gases. CEMs have particular application to the industrial and point
   sources; however, applying CEM technology to more diffuse sources is also an area for further
   research.

- 1 • Modeling activities that increase the accuracy 2 of spatial and temporal estimates of CH<sub>4</sub> and 3 N<sub>2</sub>O from area-type sources such as wetlands, 4 wastewater treatment plants, livestock, and 5 agricultural soils. These are sources that are 6 typically too numerous to measure and 7 monitor on an individual basis, but can be 8 addressed through indirect modeling 9 techniques to account for global, national, and regional emissions. More sophisticated 10 modeling practices could improve the 11 12 accuracy of the estimates, particularly in 13 terms of greater representation of changing 14 conditions of operation. 15 The National Aeronautic and Space Administration (NASA) Earth system science
- Administration (NASA) Earth system science
  research program is developing space-based
  technologies for long-term monitoring of the
  global distribution and transport of black
  carbon aerosols and other aerosol types (see
  Box 8-6).

#### Box 8-6 Concepts for Global CO<sub>2</sub> and Black Carbon Measurements

As part of its scientific research mission supporting the Climate Change Science Program, NASA conducts R&D of aerospace science and technology that is relevant to CCTP measurement and monitoring needs. Several new measurement concepts have been developed by NASA. The Orbiting Carbon Observatory (OCO) concept involves space-based observations of atmospheric carbon dioxide (CO<sub>2</sub>) and generates the knowledge needed.

An Aerosol Polarimetery Sensor (APS) is being designed to provide improvements in monitoring of black carbon aerosols compared to the legacy satellite instruments that only measure the intensity of reflected sunlight.

Studies indicate that multi-angle spectro-polarimetric imager (MSPI) and a high spectral resolution LIDAR (HSRL) would have the capacity to provide column average estimates of aerosol optical depth, particle size distribution, single scattering albedo, sizeresolved real refractive index, and particle shape to distinguish natural and anthropogenic aerosols and improve projections of future atmospheric CO<sub>2</sub>.

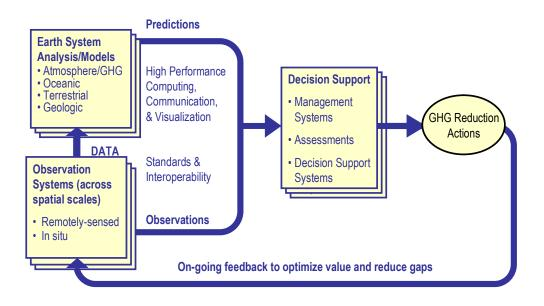
- In addition to measuring CO<sub>2</sub>, the NASA
   Orbiting Carbon Observatory (OCO) will serve as a proof of concept for the measurements needed to
   derive surface sources and sinks of other GHGs, including CH<sub>4</sub>, on regional scales. This
   measurement approach will have applications to future spaceborne measurements of GHGs. Planned
   collaborations with international partners—e.g., the Japan Aerospace Exploration Agency's GOSAT
   mission—will lead to a more complete suite of global GHG observations.
- Sophisticated modeling procedures that can fingerprint large-scale measurements to unique sources
   could help integrate continental and global measurements with regional and local emissions data.
- Collaborative research between EPA's National Vehicle and Fuels Emission Laboratory (NVFEL),
   manufacturers of vehicles/engines, emission control technology, and analytical equipment
   manufacturers on developing N<sub>2</sub>O measurement techniques for emerging gasoline and diesel engines
   and their emission control systems. Measurement technology applies to both laboratory and field
   measurement.
- Science questions driving future development of technologies for climate change measurement andmonitoring include:
- What effects do anthropogenic activities have on aerosol radiative forcing, at accuracies sufficient to establish climate sensitivity, i.e., < 1 W/m<sup>2</sup>?

- What are the separate impacts of anthropogenic and natural processes, including urban activities,
   fuel-use changes, emission controls, forest fires, and volcanoes, on trends in particulate pollution
   near the surface?
- What connections are there between cloud properties and aerosol amount and type?

5 The public is invited to comment on the current CCTP portfolio, including future research directions, and 6 identify potential gaps or significant opportunities. No assurance can be provided that any suggested 7 concept would meet the criteria for investment. However, CCTP can be assisted by such comments in its 8 desire to consider a full array of promising technology options.

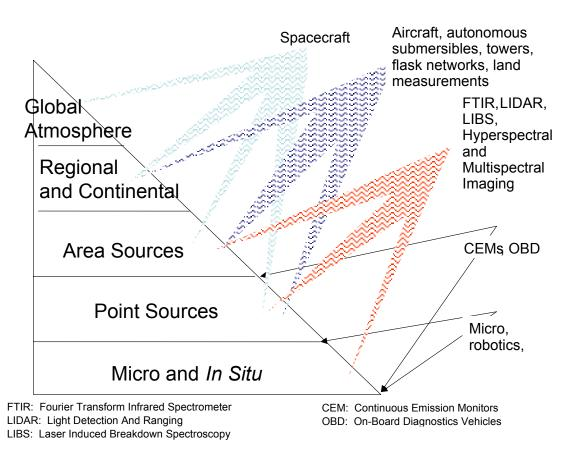
## 9 8.5 Integrated Measurement and Monitoring System Architecture

- 10 The integrated system architecture established the context of a systems approach to delivering the
- 11 information needed to plan, implement, and assess GHG reduction actions (see Figure 8-2). This
- 12 architecture provides a framework for assessing measurement and monitoring technology developments
- 13 in the context of their contribution to observation systems that support integrated system solutions for
- 14 GHG reduction actions and helps in identifying more cost-effective solutions. It enables the
- 15 benchmarking of planned improvements against current capabilities.
- 16 An integrated measurement and monitoring capability has the ability to integrate across spatial and
- 17 temporal scales and at many levels, ranging from carbon measurements in soils to emissions from
- 18 vehicles, from large point sources to diffused area sources, from landfills to geographic regions. This
- 19 capability is graphically depicted in Figure 8-3. The integrated system builds on existing and planned
- 20 observing and monitoring technologies of the CCSP and includes new technologies emerging from the
- 21 CCTP R&D portfolio.



22

Figure 8-2. Integrating System Architectural Linking Measurement and Monitoring
 Observation Systems to Greenhouse Gas Reduction Actions



## 1 Figure 8-3. Hierarchical Layers of Spatial Observation Technologies and Capabilities

Advanced measurement and monitoring technologies offer the potential to collect and merge global and regional data from sensors deployed on satellite and aircraft platforms with other data from ground networks, point-source sensors, and other *in-situ* configurations. Wireless microsensor networks can be used to gather relevant data and send to compact, high-performance computing central ground stations that merge other data from aircraft and satellite platforms for analysis and decision making. An

- 8 integrated system provides the benefits of compatibility, efficiency, and reliability while minimizing the
- 9 total cost of measurement and monitoring.

## 10 8.5.1 Technology Strategy

11 The strategy for developing an integrated system is to focus on the most important measurement needs

- 12 and apply the integrated concept design to ongoing technology opportunities as they arise. The near term
- 13 focuses on development of observation systems at various scales. The longer term focuses on merging
- 14 these spatial systems into an integrated approach employing IEOS. IEOS will enable and facilitate
- sharing, integration, and application of global, regional, and local data from satellites, ocean buoys,
- weather stations, and other surface and airborne Earth observing instruments (IEOS 2005). Although
   IEOS serves multiple purposes, one outcome will be the strengthening of U.S. capabilities to measure and
- 18 monitor GHG emissions and fluxes.

## 1 8.5.2 Current Portfolio

2 The current Federal R&D portfolio has been targeted at a number of developments, with the goal to

3 develop an integrated system that meshes observations (and estimations) from point sources (e.g., power

4 plant or geologic storage site), diffuse sources (e.g., from commercial and agricultural systems), regional

5 sources (e.g., city/county), and national scales so that checks and balances up and down these scales can

- 6 be accomplished. The system should be able to attribute emissions/sinks to both national level activities
- and individual/corporate activities and provide verification for reporting activities. The system must be
   inexpensive and easily deployed sensors for a variety of applications (stack emissions, N<sub>2</sub>O emissions)
- across agricultural systems, CO<sub>2</sub> fluxes across forested regions, CO<sub>2</sub> and other GHG emissions from

transportation vehicles. In addition, the integrated system should have data archiving and analysis

11 capability for system-to-integration observations and reporting information.

12 For a detailed analysis of the current research, see Section 5.1 (CCTP 2005):

13 http://www.climatetechnology.gov/library/2005/tech-options/tor2005-51.pdf

- 14 Some examples of the current R&D activities include
- Global. R&D programs enabled by NASA's Earth Observation System research satellites, NOAA's operational weather and climate satellites, and NOAA's distributed ground networks (including the Mauna Loa observatory) support improved understanding and measurements and monitoring capabilities relevant to CCSP and CCTP. The transition of NASA's research to NOAA operational use (referred to as "Research & Operations") enhances program planning and budget execution capabilities for the U.S. Earth Observation System.
- Continental. Recent research has tried to determine the net emissions for the North American
   continent using different approaches: inversion analysis based on CO<sub>2</sub> monitoring equipment as

23 currently arrayed, remote sensing coupled 24 with ecosystem modeling, and compilation of land inventory information. European 25 26 researchers have embarked on a similar track 27 by combining meteorological transport 28 models with time-dependent emission 29 inventories provided by member states of the 30 European Union.

31 **Regional**. Advanced technology, such as • 32 satellites, is being developed to monitor 33 and/or verify a country's anthropogenic and 34 natural emissions. NOAA is building an 35 atmospheric carbon monitoring system under 36 the CCSP using small aircraft and tall 37 communications towers that will be capable of determining emissions and uptake on a 38 39 1000-km scale (Box 8-7).

Box 8-7 NOAA Regional Carbon Monitoring

As part of the Climate Change Science Program (CCSP) and the North American Carbon Program (NACP), NOAA is building a Carbon Cycle Atmospheric Observing System mainly across the United States in order to reduce the uncertainty in the North American carbon sink. To measure carbon fluxes on a 1000-km scale over land, vertical profiling is necessary. From about 24 sites, small aircraft will, on a weekly basis, carry automatic flask sampling systems. These systems will collect 12 samples for analysis of carbon gases and isotopic carbon ratios at predetermined altitudes from the surface to about 8 km. In conjunction, tall communications towers (~ 500 m) will sample carbon and other GHGs continuously from about 12 U.S. sites. This technique will be capable of determining regional carbon sources and sinks and may have applications in the Climate Change Technology Program (CCTP) for monitoring the effectiveness of, for example, sequestration activities.

Local (micro or individual). A number of techniques are currently used to directly or indirectly
 estimate emissions from individual sites and/or source sectors, such as mass balance techniques,
 eddy covariance methods (i.e., AmeriFlux sites, source identification using isotope signatures),
 application of emissions factors derived from experimentation, forestry survey methods, and CEMs
 in the utility sector.

## 6 8.5.3 Future Research Directions

7 The current portfolio supports the main components of the technology development strategy and

8 addresses the highest priority current investment opportunities in this technology area. For the future,

9 CCTP seeks to consider a full array of promising technology options. From diverse sources, suggestions

10 for future research have come to CCTP's attention. Some of these, and others, are currently being

11 explored and under consideration for the future R&D portfolio.

12 From diverse sources, including technical workshops, R&D program reviews, scientific advisory panels,

and expert inputs, a number of such ideas have been brought to CCTP's attention. One idea is to develop

14 a system that merges data from across the spectrum of measurement and monitoring systems, with

15 information from one layer helping to calibrate, constrain, and verify information in other layers. Data

16 fusion and integration technologies enable the integration of information from numerous sources, such as

- 17 satellite observations, real-time surface indicators, and reported emissions inventories. Data integration
- 18 could be advanced through innovative technology capacity in the area of data handling and processing,
- and through the development of innovative sensors, platforms, and computational models and systems;
- and their integration into decision support resources. Cross-verification of these data elements is based on
- 21 coordination with national and international standards-setting bodies to develop protocols for interopera-
- bility of datasets. Data systems allow for integrating and comparing data among hierarchical layers of the

system and for application of the measurement and monitoring technologies. Some measurements are averaged or processed to reflect the variability in emissions rates or volumes, as well as spatial and

averaged or processed to reflect the variability in emissions rates or volumes, as well as spatial ar

25 temporal variability.

26 Another idea is to develop and use platforms for all spatial scales and measurement layers, for example,

- 27 from new types of global sensors on satellite platforms and from new airborne platforms (e.g., remotely
- 28 operated or autonomous) facilitated by IEOS. GHG emission sources and geologic sequestration would
- 29 be supported by development of portable platforms for sensors and autonomous units that measure,
- 30 analyze, and report emissions, while ocean sequestration would be supported by development and
- 31 deployment of autonomous submersible systems with appropriate sensors and reporting capabilities.

32 A final concept is to develop decision support tools to incorporate the data and information created from

the measurement and monitoring systems (e.g., change in emissions, regional or continental information,

34 fate of sequestered gases), along with model sensitivities and model predictions generated by CCSP

35 activities into interactive tools for decision makers. These tools would provide the basis for "what-if"

- 36 scenario assessments of alternative emission reductions technologies (e.g., sequestration, emission
- 37 control, differential technology implementation time schedules in key countries of the developing world).
- 38 The public is invited to comment on the current CCTP portfolio, including future research directions, and
- 39 identify potential gaps or significant opportunities. No assurance can be provided that any suggested
- 40 concept would meet the criteria for investment. However, CCTP can be assisted by such comments in its
- 41 desire to consider a full array of promising technology options.

## 1 8.6 Conclusions

- 2 Meeting the GHG measuring and monitoring challenge is possible with a thoughtful system design that
- 3 includes near- and long-term advances in measurement and monitoring technologies. Near-term
- 4 opportunities for R&D include, but are not limited to: (1) incorporating transportation measurement and
- 5 monitoring sensors into the onboard diagnostic and control systems of production vehicles; (2) preparing
- 6 geologic sequestration measurement and monitoring technologies for deployment with planned
- 7 demonstration projects; (3) exploiting observations and measurements from current and planned Earth
- 8 observing systems to measure atmospheric concentrations and profiles of GHGs from planned satellites;
- 9 (4) undertaking designs and deploying the foundation components for a national, multi-tiered monitoring
- 10 system with optimized measuring, monitoring, and verification systems; (5) deploying sounding instru-
- 11 ments, biological and chemical markers (either isotopic or fluorescence), and ocean sensors on a global
- 12 basis to monitor changes in ocean chemistry; (6) maintaining *in situ* observing systems to characterize
- 13 local-scale dynamics of the carbon cycle under changing climatic conditions; and (7) maintaining *in situ*
- 14 observing systems to monitor the effectiveness and stability of CO<sub>2</sub> sequestration activities.
- 15 Through sustained investments, the United States can: (1) enhance its ability to model emissions based
- 16 on a dynamic combination of human activity patterns, source procedures, energy sources, and chemical
- 17 processing; (2) develop process-based models that reproduce the atmospheric physical and chemical
- 18 processes (including transport and transformation pathways) that lead to the observed vertical profiles of
- 19 GHG concentrations due to surface emissions; (3) determine to what degree natural exchanges with the
- 20 surface affect the net national emissions of GHGs; (4) develop a combination of space-borne, airborne
- 21 (including satellite, aircraft, and unmanned aerial vehicles), and surface-based scanning and remote
- sensing technologies to produce 3D, real-time mapping of atmospheric GHG concentrations; (5) develop
- 23 specific technologies for sensing of global methane "surface" emissions with resolution of 10 km;
- 24 (6) develop remote sensing methods to determine spatially resolved vertical GHG profiles rather than
- column averaged profiles; and (7) develop space-borne and airborne monitoring for soil moisture at
- 26 resolutions suitable for measurement and monitoring activities.
- 27 With continuing progress in GHG measuring and monitoring systems, field data can guide and inform
- 28 policy decisions and research plans for the development and deployment of advanced climate change
- 29 technologies. The technology components of future strategies to reduce, avoid, capture or sequester  $CO_2$
- 30 and other GHG emissions, can be better supported, enabled and evaluated.

## 31 8.7 References

- 32 Energy Information Administration (EIA). 2004. *Voluntary reporting of greenhouse gases 2002*.
- 33 DOE/EIA-0608(2002). Washington, DC: Energy Information Administration. January.
- 34 <u>http://www.eia.doe.gov/oiaf/1605/vrrpt/</u>. For additional information on reporting requirements, see:
- 35 EIA 1994. General guidelines for the voluntary reporting of greenhouse gases under Section 1605(b) of
- 36 the Energy Act Policy of 1992. Washington, DC: Energy Information Administration.
- 37 http://www.eia.doe.gov/oiaf/1605/1605b.html
- 38 Integrated Earth Observation System (IEOS). 2005. Strategic Plan for the U.S. Integrated Earth
- 39 Observation System. <u>http://ostp.gov/html/EOCStrategic\_Plan.pdf</u>

- 1 Post, W.M., R.C. Izaurralde, J.D. Jastrow, B.A. McCarl, J.E. Amonette, V.L. Bailey, P.M. Jardine,
- 2 T.O. West, and J. Zhou. 2004. Enhancement of carbon sequestration in US soils.
- *Bioscience* 54:895-908.
- 4 U.S. Climate Change Technology Program (CCTP). 2003. *Technology options for the near and long*
- 5 *term.* DOE/PI-0002. Washington, DC: U.S. Department of Energy.
- 6 <u>http://www.climatetechnology.gov/library/2003/tech-options/index.htm</u>
- 7 Update is at <u>http://www.climatetechnology.gov/library/2005/tech-options/index.htm</u>
- 8 U.S. Department of Energy (DOE), National Energy Technology Laboratory (NETL). 2004. Geological
- 9 sequestration of CO2: the GEO-SEQ project.
- 10 http://www.netl.doe.gov/publications/factsheets/project/Proj287.pdf
- 11 U.S. Department of Energy (DOE), Oak Ridge National Laboratory (ORNL). 2003. Ameriflux.
- 12 <u>http://public.ornl.gov/ameriflux/</u>
- 13

This page intentionally left blank