Appendix E – EDR NEPACheck		



EDR NEPACheck®

Chrisman Illinois Site EA 104 W. Madison Avenue Chrisman, IL 61924

Inquiry Number: 1556619.7s

November 16, 2005

The Standard in Environmental Risk Management Information

440 Wheelers Farms Road Milford, Connecticut 06461

Nationwide Customer Service

Telephone: 1-800-352-0050 Fax: 1-800-231-6802 Internet: www.edrnet.com

TABLE OF CONTENTS

<u>SECTION</u>	PAGE
EDR NEPACheck® Description	. 1
Map Findings Summary	2
Natural Areas	. 3
Historic Sites	5
Flood Plain	8
Wetlands	10
Wetlands Classification System	12
FCC & FAA Sites	16
Key Contacts and Government Records Searched	20

Thank you for your business.

Please contact EDR at 1-800-352-0050 with any questions or comments.

Disclaimer - Copyright and Trademark Notice

This Report contains certain information obtained from a variety of public and other sources reasonably available to Environmental Data Resources, Inc. It cannot be concluded from this Report that coverage information for the target and surrounding properties does not exist from other sources. NO WARRANTY EXPRESSED OR IMPLIED, IS MADE WHATSOEVER IN CONNECTION WITH THIS REPORT. ENVIRONMENTAL DATA RESOURCES, INC. SPECIFICALLY DISCLAIMS THE MAKING OF ANY SUCH WARRANTIES, INCLUDING WITHOUT LIMITATION, MERCHANTABILITY OR FITNESS FOR A PARTICULAR USE OR PURPOSE. ALL RISK IS ASSUMED BY THE USER. IN NO EVENT SHALL ENVIRONMENTAL DATA RESOURCES, INC. BE LIABLE TO ANYONE, WHETHER ARISING OUT OF ERRORS OR OMISSIONS, NEGLIGENCE, ACCIDENT OR ANY OTHER CAUSE, FOR ANY LOSS OF DAMAGE, INCLUDING, WITHOUT LIMITATION, SPECIAL, INCIDENTAL, CONSEQUENTIAL, OR EXEMPLARY DAMAGES. ANY LIABILITY ON THE PART OF ENVIRONMENTAL DATA RESOURCES, INC. IS STRICTLY LIMITED TO A REFUND OF THE AMOUNT PAID FOR THIS REPORT. Purchaser accepts this Report "AS IS". Any analyses, estimates, ratings, environmental risk levels or risk codes provided in this Report are provided for illustrative purposes only, and are not intended to provide, nor should they be interpreted as providing any facts regarding, or prediction or forecast of, any environmental risk for any property. Only a Phase I Environmental Site Assessment performed by an environmental professional can provide information regarding the environmental risk for any property. Additionally, the information provided in this Report is not to be construed as legal advice.

Copyright 2005 by Environmental Data Resources, Inc. All rights reserved. Reproduction in any media or format, in whole or in part, of any report or map of Environmental Data Resources, Inc., or its affiliates, is prohibited without prior written permission.

EDR and its logos (including Sanborn and Sanborn Map) are trademarks of Environmental Data Resources, Inc. or its affiliates. All other trademarks used herein are the property of their respective owners.

EDR NEPACheck® DESCRIPTION

The National Environmental Policy Act of 1969 (NEPA) requires that Federal agencies include in their decision-making processes appropriate and careful consideration of all environmental effects and actions, analyze potential environmental effects of proposed actions and their alternatives for public understanding and scrutiny, avoid or minimize adverse effects of proposed actions, and restore and enhance environmental quality as much as possible.

The EDR NEPACheck provides information which may be used, in conjunction with additional research, to determine whether a proposed site or action will have significant environmental effect.

The report provides maps and data for the following items (where available). Search results are provided in the Map Findings Summary on page 2 of this report.

Section Natural Areas Map • Federal Lands Data:	Regulation
 Officially designated wilderness areas Officially designated wildlife preserves, sanctuaries and refuges 	47 CFR 1.1307(1) 47 CFR 1.1307(2)
 Wild and scenic rivers Fish and Wildlife Threatened or Endangered Species, Fish and Wildlife, Critical Habitat Data (where available) 	40 CFR 6.302(e) 40 CFR 6.302 47 CFR 1.1307(3); 40 CFR 6.302
Historic Sites Map • National Register of Historic Places • State Historic Places (where available) • Indian Reservations	47 CFR 1.1307(4); 40 CFR 6.302
Flood Plain Map • National Flood Plain Data (where available)	47 CFR 1.1307(6); 40 CFR 6.302
Wetlands Map • National Wetlands Inventory Data (where available)	47 CFR 1.1307(7); 40 CFR 6.302
 FCC & FAA Map FCC antenna/tower sites, AM Radio Towers, FAA Markings and Obstructions, AM Radio Interference Zones, Airports, Topographic gradient 	47 CFR 1.1307(8)

Key Contacts and Government Records Searched

MAP FINDINGS SUMMARY

Inquiry #: 1556619.7s

Date: 11/16/5

The databases searched in this report are listed below. Database descriptions and other agency contact information is contained in the Key Contacts and Government Records Searched section on page 20 of this report.

TARGET PROPERTY ADDRESS

CHRISMAN ILLINOIS SITE EA 104 W. MADISON AVENUE

CHRISMAN, IL 61924

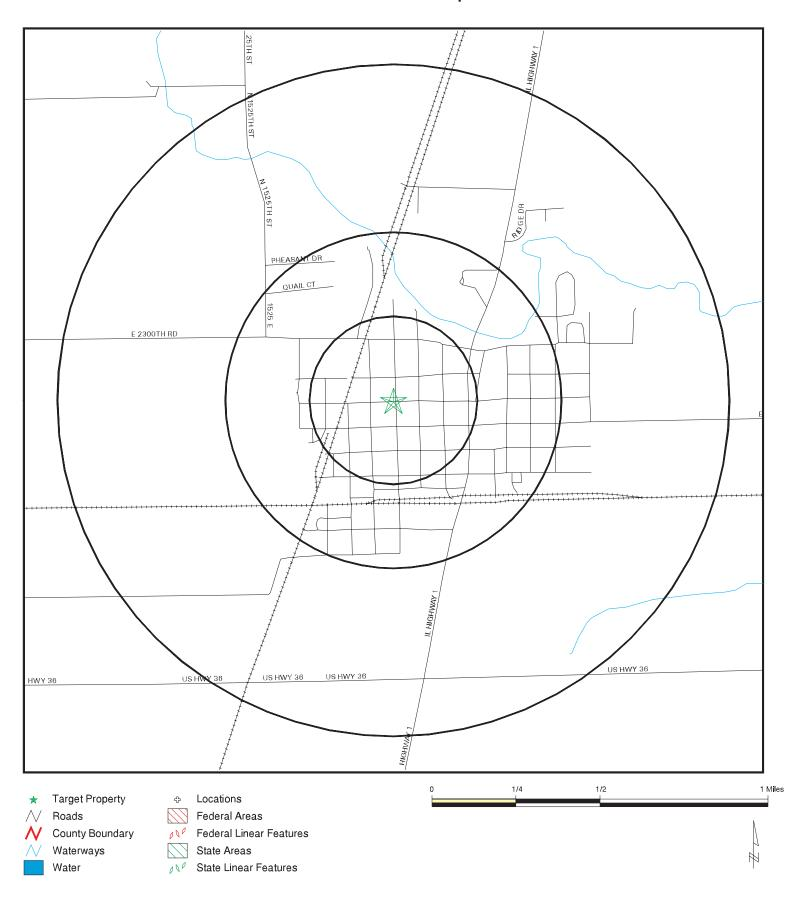
TARGET PROPERTY COORDINATES

Latitude (North): 39.804600 - 39° 48' 16.6" Longitude (West): 87.677803 - 87° 40' 40.1"

Universal Tranverse Mercator: Zone 16 UTM X (Meters): 441976.8 UTM Y (Meters): 4406080.0

Applicable Develope (see 47 OFD/FOO Objective)	Dutakasa	Search Distance	Within	Within
Applicable Regulation from 47 CFR/FCC Checklist	Database	(Miles)	Search	1/8 Mile
NATURAL AREAS MAP				
1.1307a (1) Officially Designated Wilderness Area	US Federal Lands	1.00	NO	NO
1.1307a (2) Officially Designated Wildlife Preserve	US Federal Lands	1.00	NO	NO
1.1307a (2) Officially Designated Wildlife Preserve	IL Fish and Wildlife	1.00	NO	NO
1.1307a (2) Officially Designated Wildlife Preserve	IL State Conservation Area	1.00	NO	NO
1.1307a (2) Officially Designated Wildlife Preserve	IL Nature Preserve	1.00	NO	NO
1.1307a (2) Officially Designated Wildlife Preserve	IL Natural Areas	1.00	NO	NO
1.1307a (3) Threatened or Endangered Species or Critical Habitat	IL Endangered Species	1.00	NO	NO
1.1307a (3) Threatened or Endangered Species or Critical Habitat	County Endangered Species	County	YES	N/A
HISTORIC SITES MAP				
1.1307a (4) Listed or eligible for National Register	National Register Hist. Places	1.00	NO	NO
1.1307a (4) Listed or eligible for National Register	IL Historic Sites	1.00	NO	NO
()	Indian Reservation	1.00	NO	NO
FLOODPLAIN MAP				
1.1307 (6) Located in a Flood Plain	FLOODPLAIN	1.00	NO	NO
WETLANDS MAP				
1.1307 (7) Change in surface features (wetland fill)	NWI	1.00	YES	NO
FCC & FAA SITES MAP				
	FCC Cellular	1.00	NO	NO
	FCC Antenna	1.00	NO	NO
	FCC Tower	1.00	NO	NO
	FCC AM Tower	1.00	NO	NO
	FAA DOF	1.00	NO	NO
	Airports	1.00	NO	NO
	Power Lines	1.00	NO	NO

Natural Areas Map



TARGET PROPERTY: ADDRESS: CITY/STATE/ZIP: LAT/LONG: Chrisman Illinois Site EA 104 W. Madison Avenue Chrisman IL 61924 39.8046 / 87.6778 CUSTOMER: Andrews Env. Engineering CONTACT: Mahlon Hewitt

INQUIRY #: 1556619.7s
DATE: November 16, 2

November 16, 2005 TC1556619.7s Page 3 of 26

NATURAL AREAS MAP FINDINGS

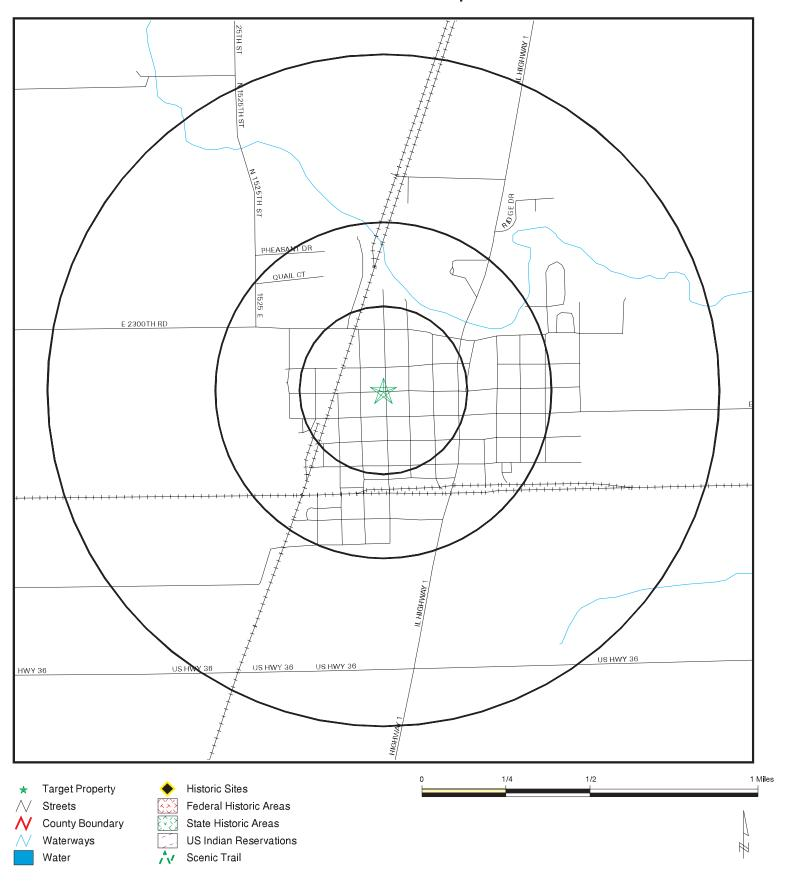
Endangered Species Listed for: EDGAR County, IL.
Source: EPA Endangered Species Protection Program Database MAMMAL: BAT, INDIANA

Map ID Direction Distance Distance (ft.)

EDR ID **Database**

No mapped sites were found in EDR's search of available government records within the search radius around the target property.

Historic Sites Map



TARGET PROPERTY: ADDRESS: CITY/STATE/ZIP: LAT/LONG: Chrisman Illinois Site EA 104 W. Madison Avenue Chrisman IL 61924 39.8046 / 87.6778 CUSTOMER: Andrews Env. Engineering CONTACT: Mahlon Hewitt

INQUIRY #: 1556619.7s
DATE: November 16

November 16, 2005 TC1556619.7s Page 5 of 26

HISTORIC SITES MAP FINDINGS

Map ID Direction Distance Distance (ft.)

EDR ID Database

No mapped sites were found in EDR's search of available government records within the search radius around the target property.

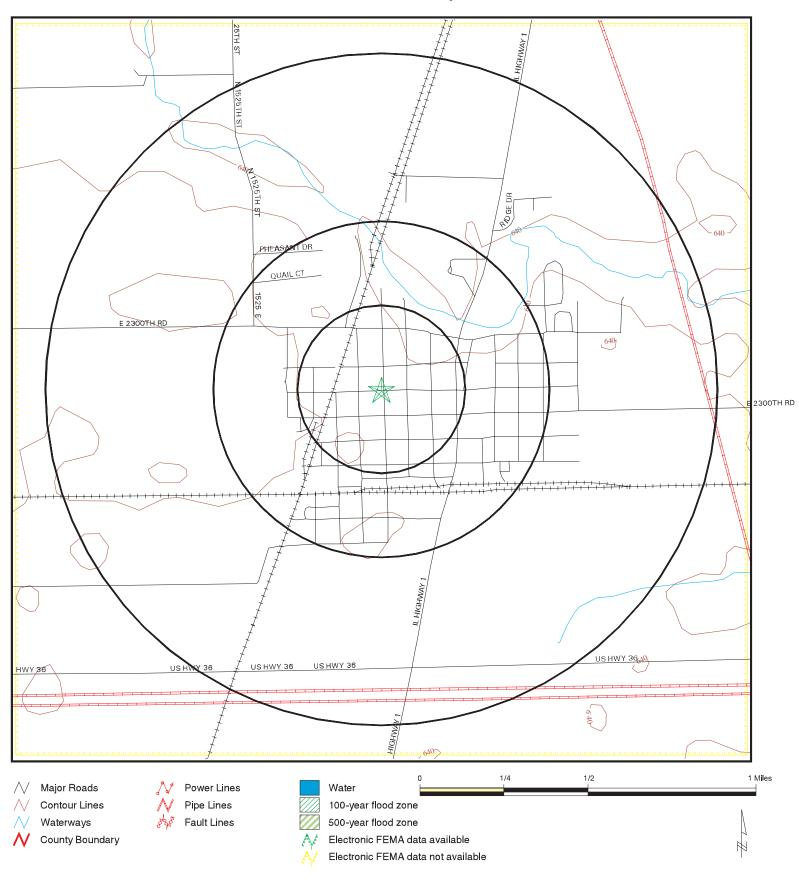
UNMAPPABLE HISTORIC SITES

Due to poor or inadequate address information, the following sites were not mapped:

Status EDR ID Database

No unmapped sites were found in EDR's search of available government records.

Flood Plain Map



TARGET PROPERTY: ADDRESS: CITY/STATE/ZIP: LAT/LONG: Chrisman Illinois Site EA 104 W. Madison Avenue Chrisman IL 61924 39.8046 / 87.6778 CUSTOMER: Andrews Env. Engineering

CONTACT: Mahlon Hewitt INQUIRY #: 1556619.7s

DATE:

November 16, 2005 TC1556619.7s Page 8 of 26

FLOOD PLAIN MAP FINDINGS

Source: FEMA Q3 Flood Data

County FEMA flood data electronic coverage

EDGAR, IL NO

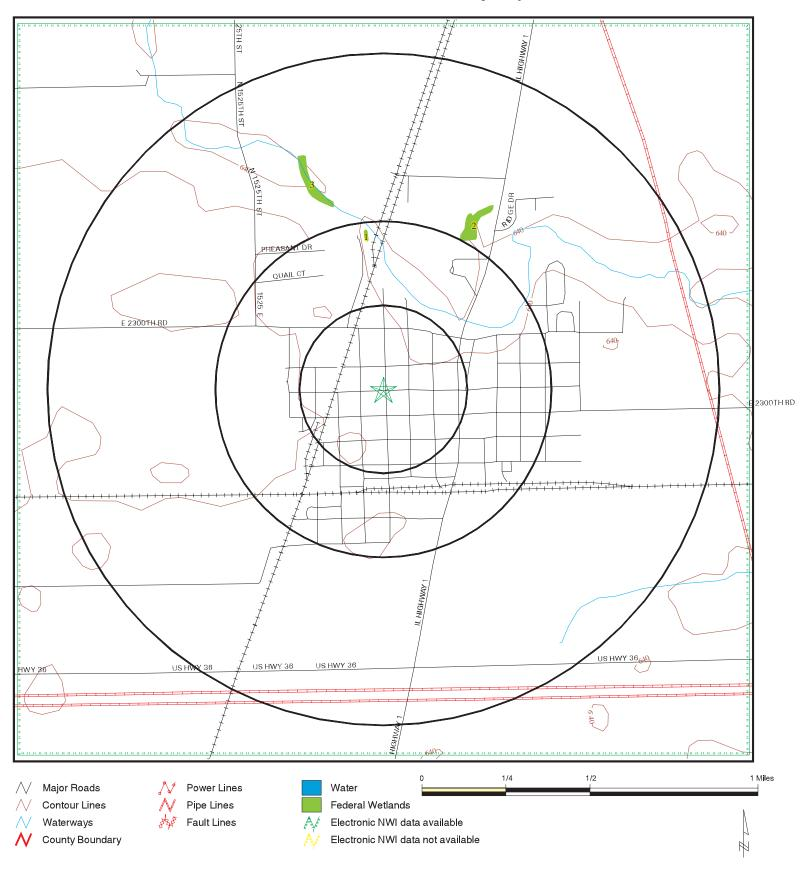
Flood Plain panel at target property:

Additional Flood Plain panel(s) in search area:

None Reported

None Reported

National Wetlands Inventory Map



TARGET PROPERTY: ADDRESS: CITY/STATE/ZIP: LAT/LONG: Chrisman Illinois Site EA 104 W. Madison Avenue Chrisman IL 61924 39.8046 / 87.6778 CUSTOMER: Andrews Env. Engineering CONTACT: Mahlon Hewitt

INQUIRY #: 1556619.7s
DATE: November 16, 2

November 16, 2005 TC1556619.7s Page 10 of 26

WETLANDS MAP FINDINGS

Source: Fish and Wildlife Service NWI data

NWI hardcopy map at target property: Chrisman Additional NWI hardcopy map(s) in search area: Not reported in source data

Map ID Direction Distance

Distance (ft.)		Code and Description*	Database	
1 North 1/4-1/2 mi 2337	PUBGH Description not reported		NWI	
2 NNE 1/2-1 mi 2645	PUBGH Description not reported		NWI	
3 NNW 1/2-1 mi 2969	PFO1A [P] Palustrine, [FO] Fores	ted, [1] Broad-Leaved Deciduous, [A] Temporarily Flooded	NWI	

WETLANDS CLASSIFICATION SYSTEM

National Wetland Inventory Maps are produced by the U.S. Fish and Wildlife Service, a sub-department of the U.S. Department of the Interior. In 1974, the U.S. Fish and Wildlife Service developed a criteria for wetland classification with four long range objectives:

- · to describe ecological units that have certain homogeneous natural attributes,
- · to arrange these units in a system that will aid decisions about resource management,
- · to furnish units for inventory and mapping, and
- to provide uniformity in concepts and terminology throughout the U.S.

High altitude infrared photographs, soil maps, topographic maps and site visits are the methods used to gather data for the productions of these maps. In the infrared photos, wetlands appear as different colors and these wetlands are then classified by type. Using a hierarchical classification, the maps identify wetland and deepwater habitats according to:

- system
- subsystem
- · class
- subclass
- modifiers

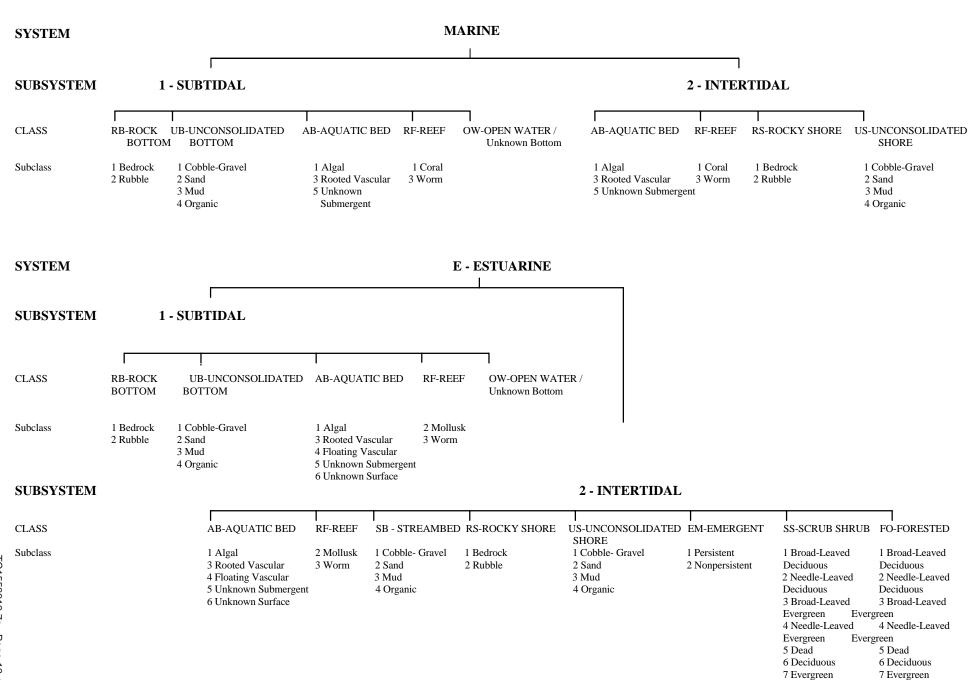
(as defined by Cowardin, et al. U.S. Fish and Wildlife Service FWS/OBS 79/31. 1979.)

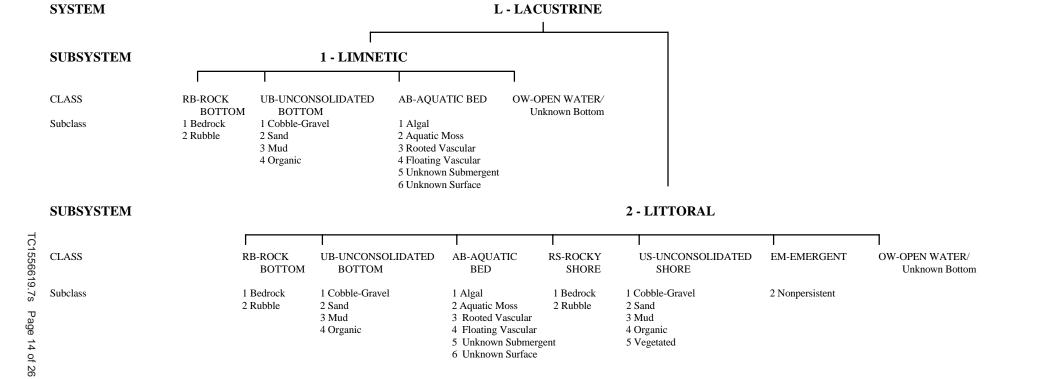
The classification system consists of five systems:

- 1. marine
- 2. estuarine
- 3. riverine
- 4. lacustrine
- 5. palustrine

The marine system consists of deep water tidal habitats and adjacent tidal wetlands. The riverine system consists of all wetlands contained within a channel. The lacustrine systems includes all nontidal wetlands related to swamps, bogs & marshes. The estuarine system consists of deepwater tidal habitats and where ocean water is diluted by fresh water. The palustrine system includes nontidal wetlands dominated by trees and shrubs and where salinity is below .5% in tidal areas. All of these systems are divided in subsystems and then further divided into class.

National Wetland Inventory Maps are produced by transferring gathered data on a standard 7.5 minute U.S.G.S. topographic map. Approximately 52 square miles are covered on a National Wetland Inventory map at a scale of 1:24,000. Electronic data is compiled by digitizing these National Wetland Inventory Maps.





^{*} STREAMBED is limited to TIDAL and INTERMITTENT SUBSYSTEMS, and comprises the only CLASS in the INTERMITTENT SUBSYSTEM.

^{**}EMERGENT is limited to TIDAL and LOWER PERENNIAL SUBSYSTEMS.

MODIFIERS

7 Evergreen

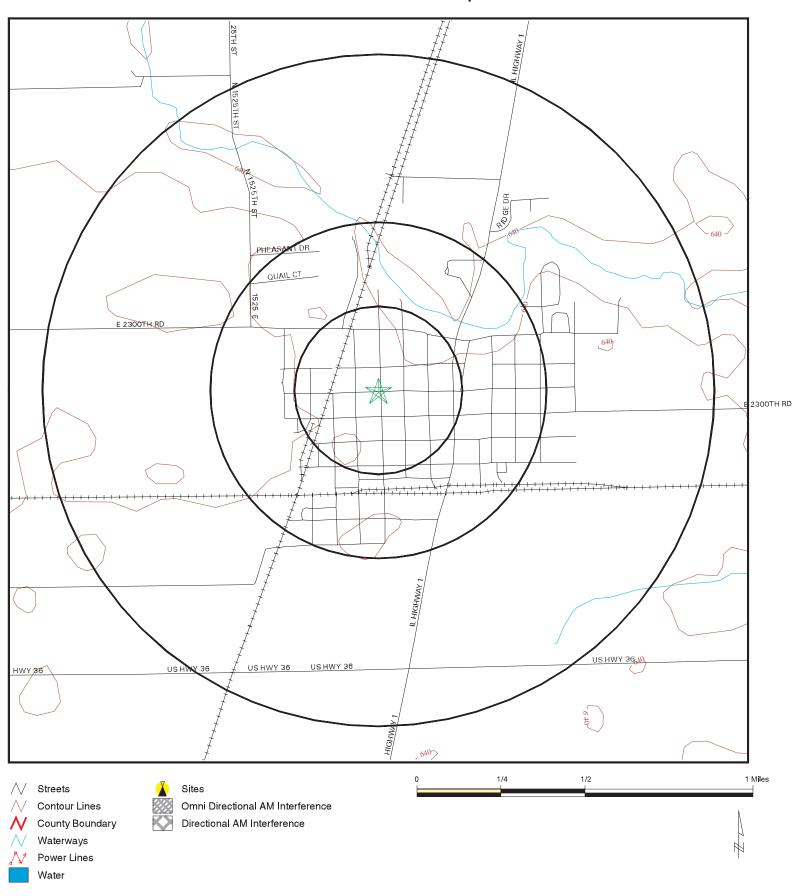
7 Evergreen

In order to more adequately describe wetland and deepwater habitats one or more of the water regime, water chemistry, soil, or special modifiers may be applied at the class or lower level in the hierarchy. The farmed modifier may also be applied to the ecological system.

WATER REGIME			WATER CHEMISTRY			SOIL	SPECIAL MODIFIERS	
Non-Tidal A Temporarily Flooded B Saturated C Seasonally Flooded D Seasonally Flooded/ Well Drained E Seasonally Flooded/		linityInlandSalinitypHMod K Artificially Flooded L Subtidal M Irregularly Exposed N Regularly Flooded P Irregularly Flooded		1 Hyperhaline 2 Euhaline 3 Mixohaline (Brackish) 4 Polyhaline 5 Mesohaline 6 Oligohaline	7 Hypersaline 8 Eusaline	all Fresh Water a Acid t Circumneutral i Alkaline	g Organic n Mineral	b Beaver d Partially Drained/Ditched f Farmed h Diked/Impounded r Artificial Substrate s Spoil
Saturated F Semipermanently Flooded G Intermittently Exposed	Seasonal Z Intermittently Exposed/Permanent U Unknown	- C	imes are only used in bd, freshwater systems.	0 Fresh				x Excavated

Source: U.S. Department of the Interior Fish and Wildlife Service National Wetlands Inventory

FCC & FAA Sites Map



TARGET PROPERTY: ADDRESS: CITY/STATE/ZIP: LAT/LONG: Chrisman Illinois Site EA 104 W. Madison Avenue Chrisman IL 61924 39.8046 / 87.6778 CUSTOMER: Andrews Env. Engineering CONTACT: Mahlon Hewitt

INQUIRY#: 1556619.7s DATE: November 16,

November 16, 2005 TC1556619.7s Page 16 of 26

FCC & FAA SITES MAP FINDINGS TOWERS

Map ID Direction Distance Distance (ft.)

EDR ID Database

No Sites Reported.

FCC & FAA SITES MAP FINDINGS AIRPORTS

EDR ID Database

No Sites Reported.

FCC & FAA SITES MAP FINDINGS POWERLINES

EDR ID Database

No Sites Reported.

Various Federal laws and executive orders address specific environmental concerns. NEPA requires the responsible offices to integrate to the greatest practical extent the applicable procedures required by these laws and executive orders. EDR provides key contacts at agencies charged with implementing these laws and executive orders to supplement the information contained in this report.

NATURAL AREAS

Officially designated wilderness areas

Government Records Searched in This Report

FED LAND: Federal Lands

Source: USGS

Telephone: 703-648-5094

Federal data from Bureau of Land Management, National Park Service, Forest Service, and Fish and Wildlife

Service.

- National Parks

- Forests
- Monuments
- Wildlife Sanctuaries, Preserves, Refuges
- Federal Wilderness Areas.

Date of Government Version: 12/31/2004

Federal Contacts for Additional Information

National Park Service, Midwest Region 1709 Jackson Street Omaha, NE 68102 402-221-3471

USDA Forest Service, Eastern 310 West Wisconsin Avenue Milwaukee, WI 53203 414-297-3693

BLM - Eastern States Office 7450 Boston Blvd. Springfield, VA 22153 703-440-1713

Fish & Wildlife Service, Region 3 BHW Federal Building One Federal Drive Fort Snelling, MN 55111-4056 612-713-5230

Officially designated wildlife preserves, sanctuaries and refuges

Government Records Searched in This Report

FED_LAND: Federal Lands

Source: USGS

Telephone: 703-648-5094

Federal data from Bureau of Land Management, National Park Service, Forest Service, and Fish and Wildlife

Service.

- National Parks
- Forests
- Monuments
- Wildlife Sanctuaries, Preserves, Refuges
- Federal Wilderness Areas.

Date of Government Version: 12/31/2004

IL Natural Areas: Natural Areas

Source: Department of Natural Resources.

Telephone: 217-785-8586

IL Nature Preserve: Nature Preserves

A nature preserve is an area of land or water in public or private ownership that is formally dedicateed pursuant

to the terms of the law, to be maintained in its natural condition.

Source: Department of Natural Resources.

Telephone: 217-785-8586

IL State Conservation Area: State Conservation Areas

Conservation areas in Illinois

Source: Department of Natural Resources.

Telephone: 217-785-8586

IL Fish and Wildlife: State Fish and Wildlife Areas

Source: Department of Natural Resources.

Telephone: 217-785-8586

Federal Contacts for Additional Information

Fish & Wildlife Service, Region 3 BHW Federal Building One Federal Drive Fort Snelling, MN 55111-4056 612-713-5230

State Contacts for Additional Information

Dept. of Natural Resources 217-782-6302

Wild and scenic rivers

Government Records Searched in This Report

FED_LAND: Federal Lands

Source: USGS

Telephone: 703-648-5094

Federal data from Bureau of Land Management, National Park Service, Forest Service, and Fish and Wildlife

Service.

- National Parks
- Forests
- Monuments
- Wildlife Sanctuaries, Preserves, Refuges
- Federal Wilderness Areas.

Date of Government Version: 12/31/2004

Federal Contacts for Additional Information

Fish & Wildlife Service, Region 3 BHW Federal Building One Federal Drive Fort Snelling, MN 55111-4056 612-713-5230

Endangered Species

Government Records Searched in This Report

Endangered Species Protection Program Database A listing of endangered species by county. Source: Environmental Protection Agency

Telephone: 703-305-5239

IL Endangered Species: Natural Heritage Database

Source: Dept of Natural Resources.

Telephone: 217-785-8774

Federal Contacts for Additional Information

Fish & Wildlife Service, Region 3 BHW Federal Building One Federal Drive Fort Snelling, MN 55111-4056 612-713-5230

State Contacts for Additional Information

Natural Heritage Division, Dept. of Natural Resources 217-785-8774

LANDMARKS, HISTORICAL, AND ARCHEOLOGICAL SITES Historic Places

Government Records Searched in This Report

National Register of Historic Places:

The National Register of Historic Places is the official federal list of districts, sites, buildings, structures, and objects significant in American history, architecture, archeology, engineering, and culture. These contribute to an understanding of the historical and cultural foundations of the nation. The National Register includes:

- All prehistoric and historic units of the National Park System;

- National Historic Landmarks, which are properties recognized by the Secretary of the Interior as possessing national significance; and

- Properties significant in American, state, or local prehistory and history that have been nominated by State Historic Preservation Officers, federal agencies, and others, and have been approved for listing by the National Park Service.

Date of Government Version: 03/15/2000

IL Historic Sites: State Historic Sites

Listing of historic sites included on the State Register.

Source: Illinois Historic Preservation Agency.

Telephone: 217-785-1511

IL Historic Sites: National Register of Historic Places

Listing of historic sites included on the National Register of Historic Places for Illinois

Source: IL Historic Preservation Agency.

Telephone: 217-785-1511

Federal Contacts for Additional Information

Park Service; Advisory Council on Historic Preservation

1849 C Street NW Washington, DC 20240 Phone: (202) 208-6843

State Contacts for Additional Information

Illinois Historic Preservation Agency 217-785-1153

Indian Religious Sites

Government Records Searched in This Report

Indian Reservations:

This map layer portrays Indian administrated lands of the United States that have any area equal to or greater than 640 acres.

Source: USGS Phone: 888-275-8747

Date of Government Version: 10/01/2003

Federal Contacts for Additional Information

Department of the Interior- Bureau of Indian Affairs Office of Public Affairs 1849 C Street, NW Washington, DC 20240-0001

Office: 202-208-3711 Fax: 202-501-1516

National Association of Tribal Historic Preservation Officers 1411 K Street NW, Suite 700 Washington, DC 20005

Phone: 202-628-8476 Fax: 202-628-2241

State Contacts for Additional Information

A listing of local Tribal Leaders and Bureau of Indian Affairs Representatives can be found at: http://www.doi.gov/bia/areas/agency.html

FLOOD PLAIN, WETLANDS AND COASTAL ZONE

Flood Plain Management

Government Records Searched in This Report

Flood Zone Data: This data, available in select counties across the country, was obtained by EDR in 1999 from the Federal Emergency Management Agency (FEMA). Data depicts 100-year and 500-year flood zones as defined by FEMA.

Federal Contacts for Additional Information

Federal Emergency Management Agency 877-3362-627

State Contacts for Additional Information

Illinois Emergency Management Agency 217-782-7860

Wetlands Protection

Government Records Searched in This Report

NWI: National Wetlands Inventory. This data, available in select counties across the country, was obtained by EDR in 2002 from the U.S. Fish and Wildlife Service.

Federal Contacts for Additional Information

Fish & Wildlife Service 813-570-5412

State Contacts for Additional Information

Dept. of Natural Resources 217-782-6302

Coastal Zone Management

Government Records Searched in This Report

CAMA Management Areas Dept. of Env., Health & Natural Resources 919-733-2293

Federal Contacts for Additional Information

Office of Ocean and Coastal Resource Management N/ORM, SSMC4 1305 East-West Highway Silver Spring, Maryland 20910 301-713-3102

State Contacts for Additional Information

FCC & FAA SITES MAP

For NEPA actions that come under the authority of the FCC, the FCC requires evaluation of Antenna towers and/or supporting structures that are to be equipped with high intensity white lights which are to be located in residential neighborhoods, as defined by the applicable zoning law.

Government Records Searched in This Report

Cellular

Federal Communications Commission
Mass Media Bureau
2nd Floor - 445 12th Street SW
Washington DC 20554 USA
Telephone (202) 418-2700
Portions convigint (2) 4000 Person Corporation. All rich

Portions copyright (C) 1999 Percon Corporation. All rights reserved.

Tower

Federal Communications Commission
Mass Media Bureau
2nd Floor - 445 12th Street SW
Washington DC 20554 USA
Telephone (202) 418-2700
Portions copyright (C) 1999 Percon Corporation. All rights reserved.

Antenna Registration

Federal Communications Commission
Mass Media Bureau
2nd Floor - 445 12th Street SW
Washington DC 20554 USA
Telephone (202) 418-2700
Portions copyright (C) 1999 Percon Corporation. All rights reserved.

AM Tower

Federal Communications Commission Mass Media Bureau 2nd Floor - 445 12th Street SW Washington DC 20554 USA Telephone (202) 418-2700

FAA Digital Obstacle File

National Oceanic and Atmospheric Administration

Telephone: 301-436-8301

Describes known obstacles of interest to aviation users in the US. Used by the Federal Aviation Administration (FAA) and the National Oceanic and Atmospheric Administration to manage the National Airspace System.

Airport Landing Facilities

Federal Aviation Administration Telephone (800) 457-6656 Private and public use landing facilities.

Electric Power Transmission Line Data

PennWell Corporation

Telephone: (800) 823-6277

This map includes information copyrighted by PennWell Corporation. This information is provided on a best effort basis and PennWell Corporation does not guarantee its accuracy nor warrant its fitness for any particular purpose. Such information has been reprinted with the permission of PennWell.

Excessive Radio Frequency Emission

For NEPA actions that come under the authority of the FCC, Commission actions granting construction permits, licenses to transmit or renewals thereof, equipment authorizations or modifications in existing facilities, require the determination of whether the particular facility, operation or transmitter would cause human exposure to levels of radio frequency in excess of certain limits.

Federal Contacts for Additional Information

Office of Engineering and Technology Federal Communications Commission 445 12th Street SW Washington, DC 20554 Phone: 202-418-2470

OTHER CONTACT SOURCES

NEPA Single Point of Contact

State Contacts for Additional Information
Department of Commerce & Community Affairs
James R. Thompson Center
100 West Randolph
Suite 3-400
Chicago, IL 60601
312-814-6028

STREET AND ADDRESS INFORMATION

(c) 2004 Geographic Data Technology, Inc., Rel. 07/2004. This product contains proprietary and confidential property of Geographic Data Technology, Inc. Unauthorized use, including copying for other than testing and standard backup procedures, of this product is expressly prohibited.