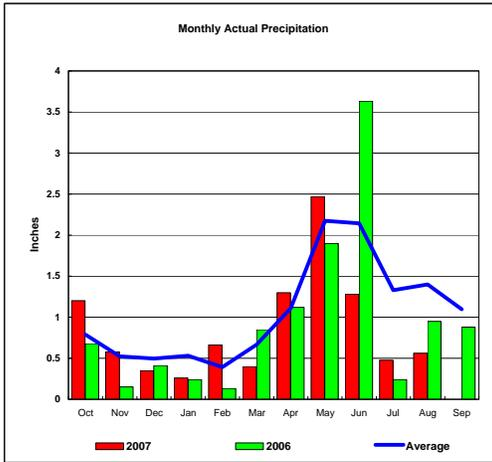
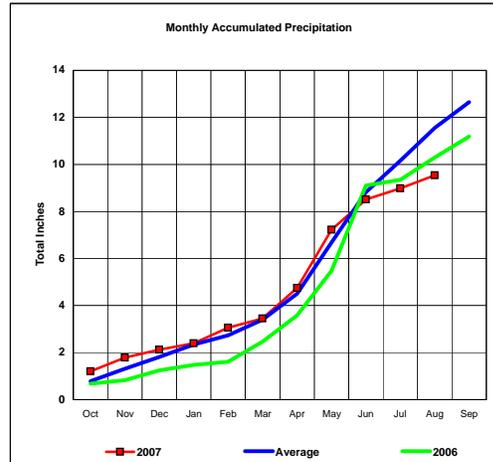


Table 1-A
BASIN PRECIPITATION - ACTUAL MONTHLY vs AVERAGE MONTHLY TOTALS
 Data for the month of August 2007

Upper Missouri River Basin

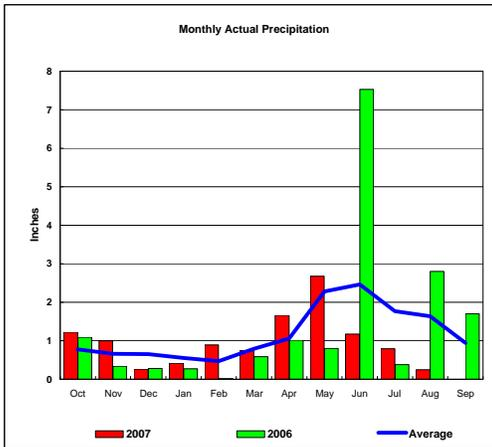


Total Actual Precipitation thru Aug (Inch.) - 9.54

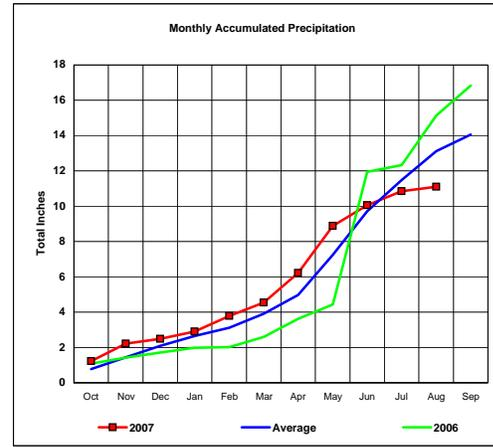


Total Average Precipitation thru Aug (Inch.) - 11.55
 Percent of Average for August - 82.61%

Milk River Basin

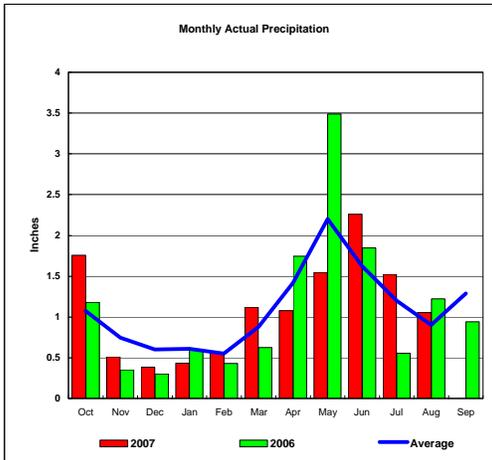


Total Actual Precipitation thru Aug (Inch.) - 11.10

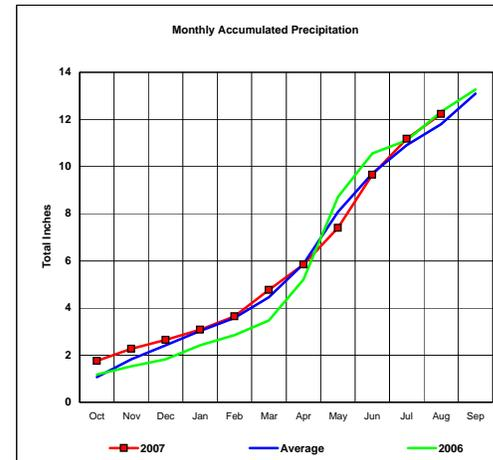


Total Average Precipitation thru Aug (Inch.) - 13.12
 Percent of Average for August - 84.57%

Bighorn River Basin



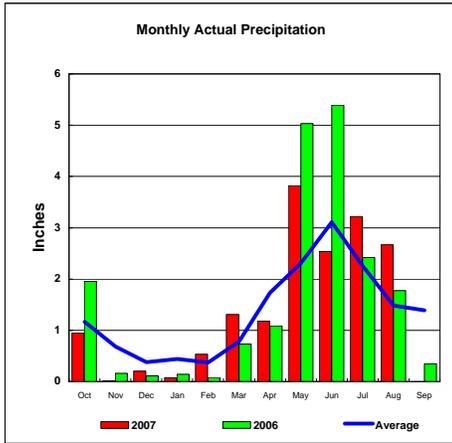
Total Actual Precipitation thru Aug (Inch.) - 12.23



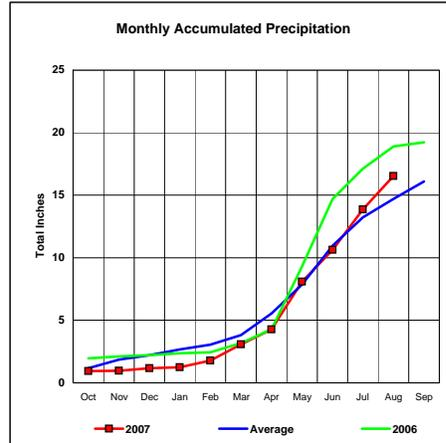
Total Average Precipitation thru Aug (Inch.) - 11.80
 Percent of Average for August - 103.63%

Table 1-B
BASIN PRECIPITATION - ACTUAL MONTHLY vs AVERAGE MONTHLY TOTALS
 Data for the month of August 2007

Heart River Basin

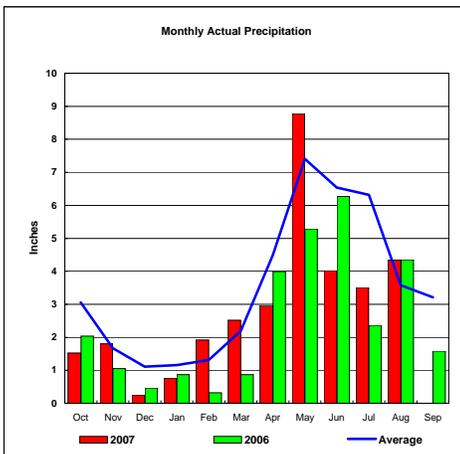


Total Actual Precipitation thru Aug (Inch.) - 16.52

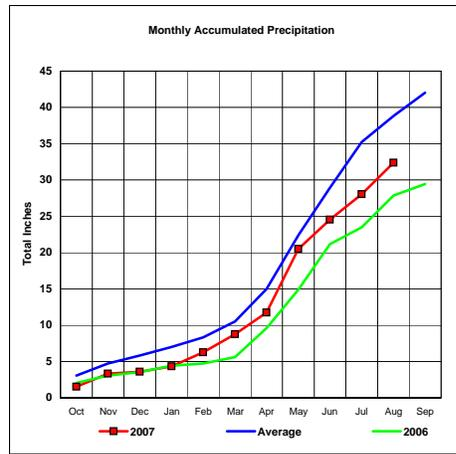


Total Average Precipitation thru Aug (Inch.) - 14.71
 Percent of Average for August - 112.30%

Cheyenne River Basin

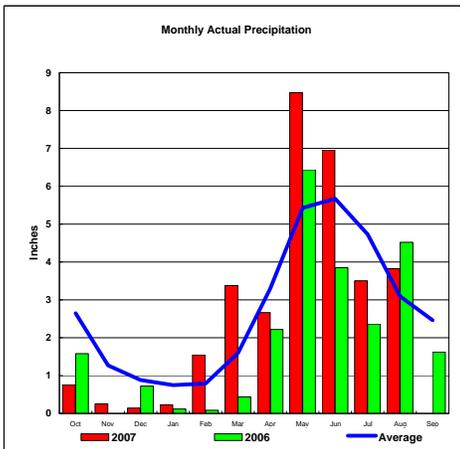


Total Actual Precipitation thru Aug (Inch.) - 32.38

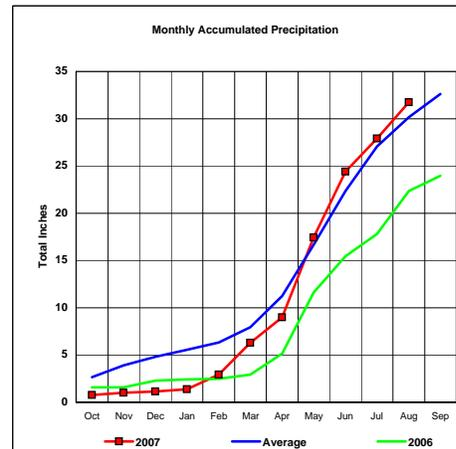


Total Average Precipitation thru Aug (Inch.) - 38.83
 Percent of Average for August - 83.40%

Grand River Basin



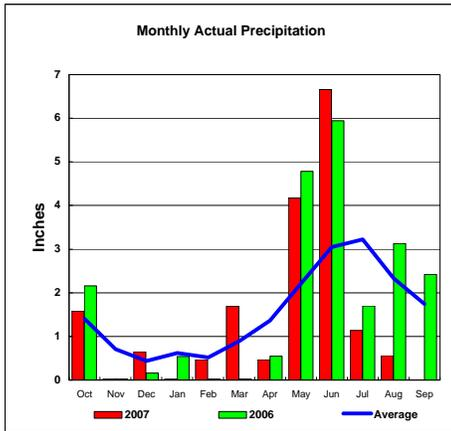
Total Actual Precipitation thru Aug (Inch.) - 31.73



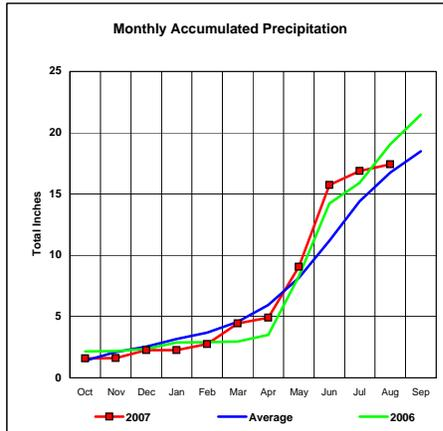
Total Average Precipitation thru Aug (Inch.) - 30.15
 Percent of Average for August - 105.23%

Table 1-C
BASIN PRECIPITATION - ACTUAL MONTHLY vs AVERAGE MONTHLY TOTALS
 Data for the month of August 2007

James River Basin

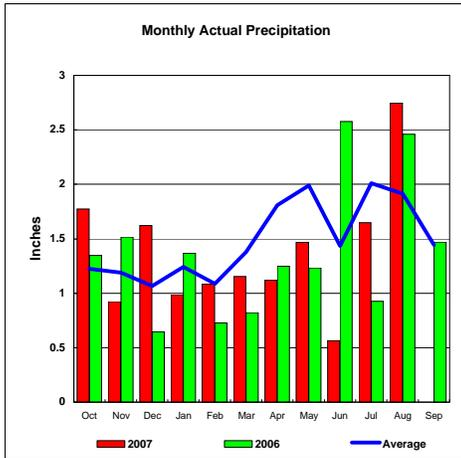


Total Actual Precipitation thru Aug (Inch.) - 17.43

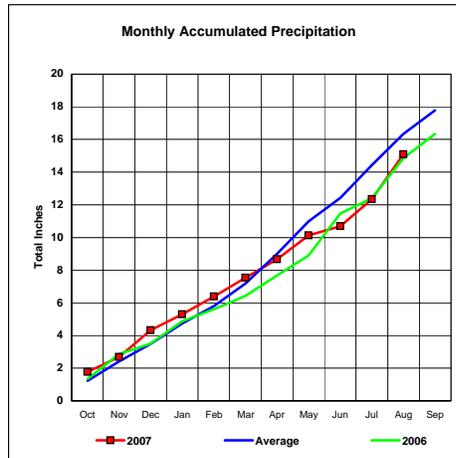


Total Average Precipitation thru Aug (Inch.) - 16.75
 Percent of Average for August - 104.06%

Colorado-Big Thompson Project

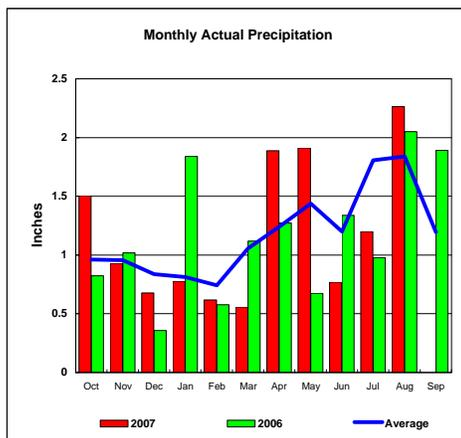


Total Actual Precipitation thru Aug (Inch.) - 15.09

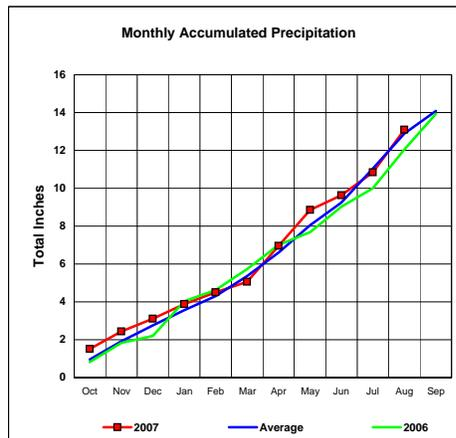


Total Average Precipitation thru Aug (Inch.) - 16.35
 Percent of Average for August - 92.29%

Fryingpan-Arkansas Project



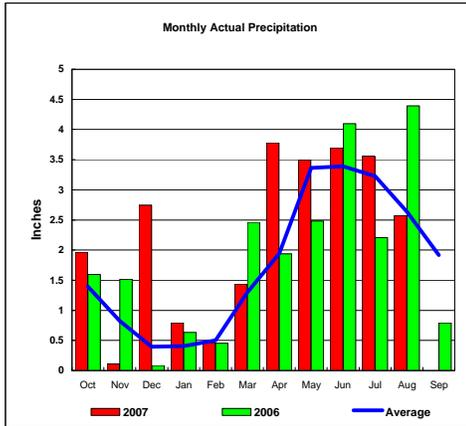
Total Actual Precipitation thru Aug (Inch.) - 13.10



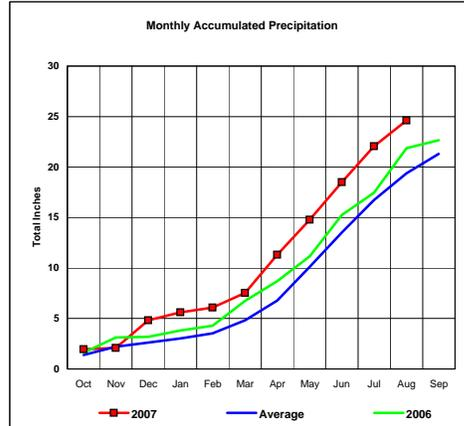
Total Average Precipitation thru Aug (Inch.) - 12.89
 Percent of Average for August - 101.63%

Table 1-D
BASIN PRECIPITATION - ACTUAL MONTHLY vs AVERAGE MONTHLY TOTALS
 Data for the month of August 2007

Republican River Basin

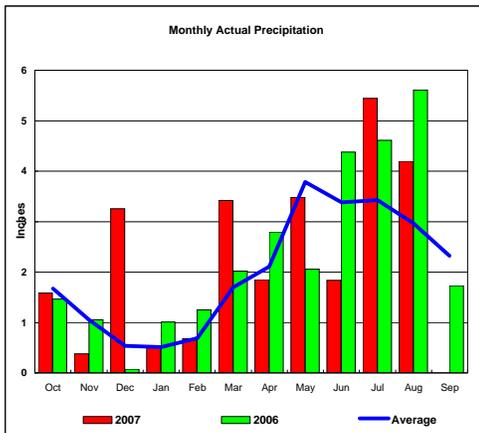


Total Actual Precipitation thru Aug (Inch.) - 24.62

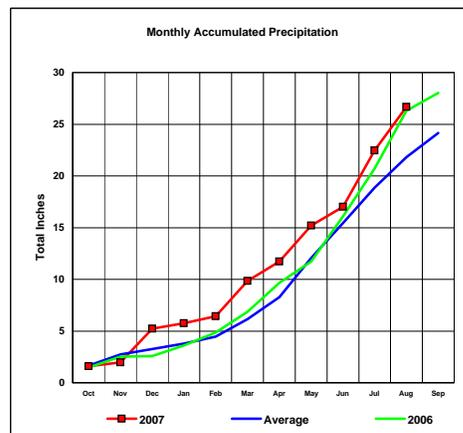


Total Average Precipitation thru Aug (Inch.) - 19.38
 Percent of Average for August - 127.06%

Solomon River Basin

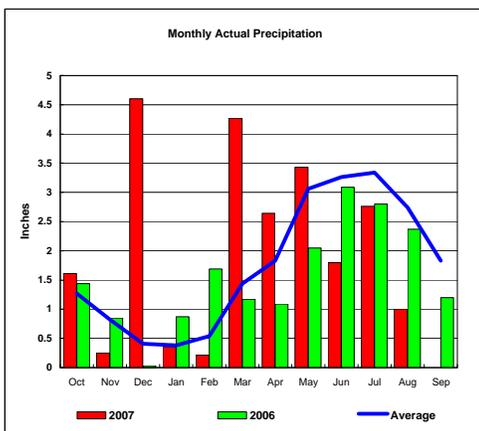


Total Actual Precipitation thru Aug (Inch.) - 26.67

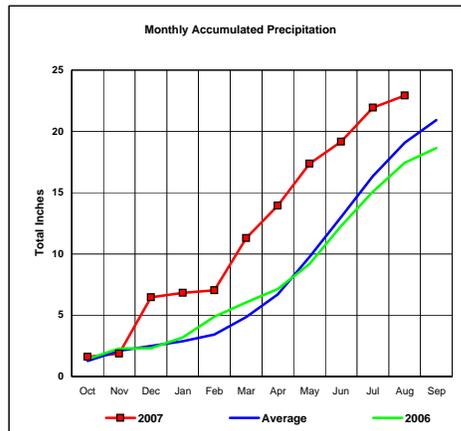


Total Average Precipitation thru Aug (Inch.) - 21.83
 Percent of Average for August - 122.17%

Smoky Hill River Basin



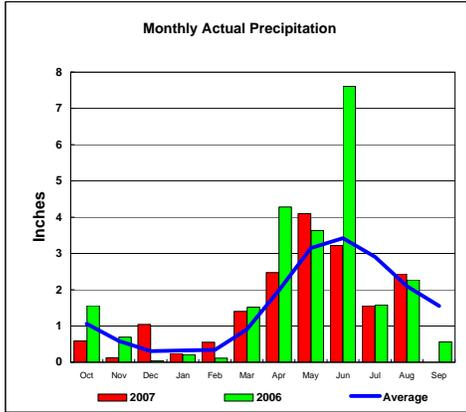
Total Actual Precipitation thru Aug (Inch.) - 22.93



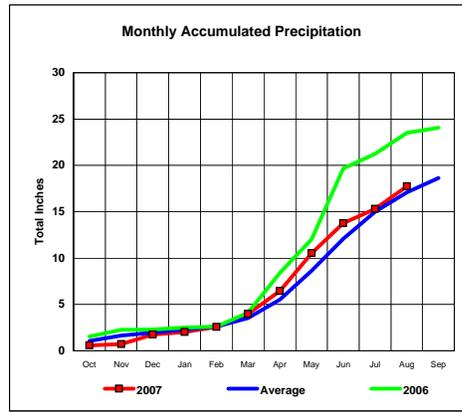
Total Average Precipitation thru Aug (Inch.) - 19.09
 Percent of Average for August - 120.12%

Table 1-E
BASIN PRECIPITATION - ACTUAL MONTHLY vs AVERAGE MONTHLY TOTALS
 Data for the month of August 2007

Niobrara River Basin

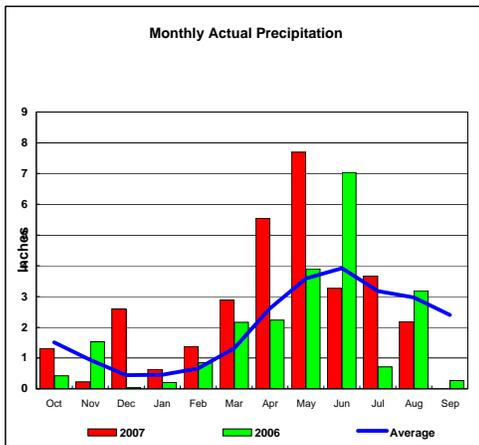


Total Actual Precipitation thru Aug (Inch.) - 17.74

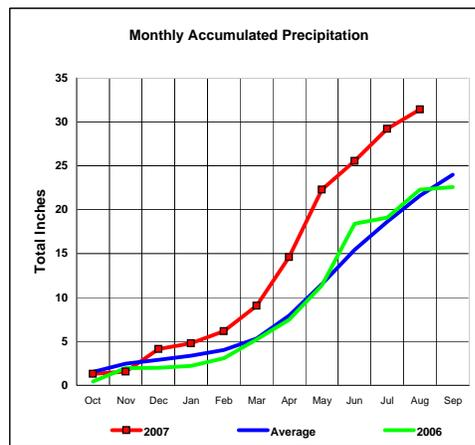


Total Average Precipitation thru Aug (Inch.) - 17.09
 Percent of Average for August - 103.80%

Lower Platte River Basin

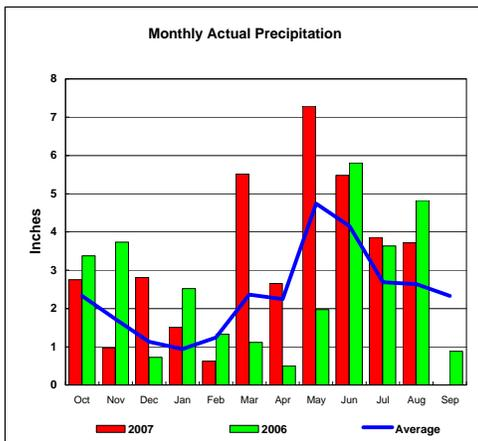


Total Actual Precipitation thru Aug (Inch.) - 31.41

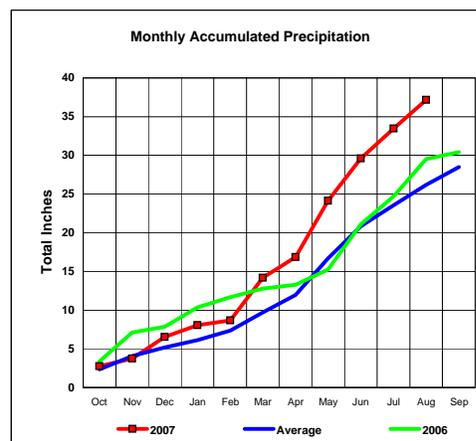


Total Average Precipitation thru Aug (Inch.) - 21.60
 Percent of Average for August - 145.43%

Arkansas River Basin



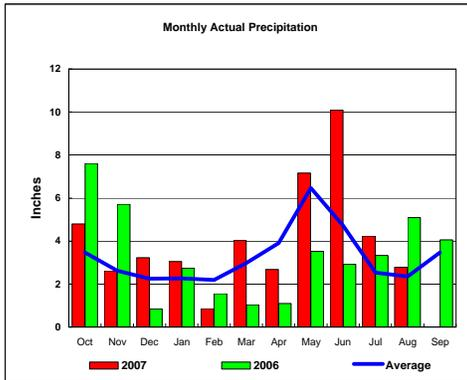
Total Actual Precipitation thru Aug (Inch.) - 37.18



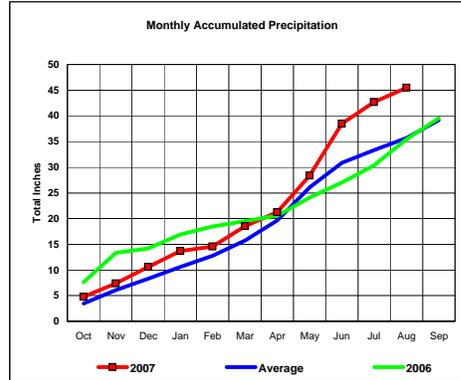
Total Average Precipitation thru Aug (Inch.) - 26.17
 Percent of Average for August - 142.06%

Table 1-F
BASIN PRECIPITATION - ACTUAL MONTHLY vs AVERAGE MONTHLY TOTALS
 Data for the month of August 2007

Red River Basin

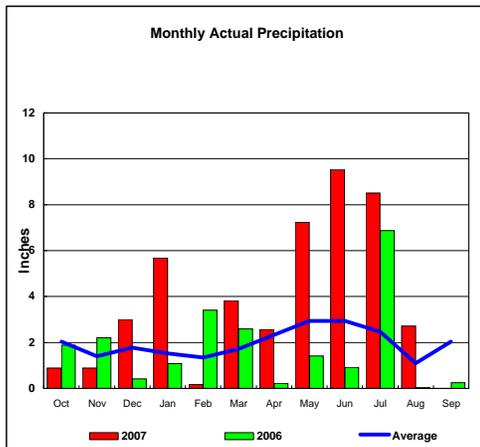


Total Actual Precipitation thru Aug (Inch.) - 45.49

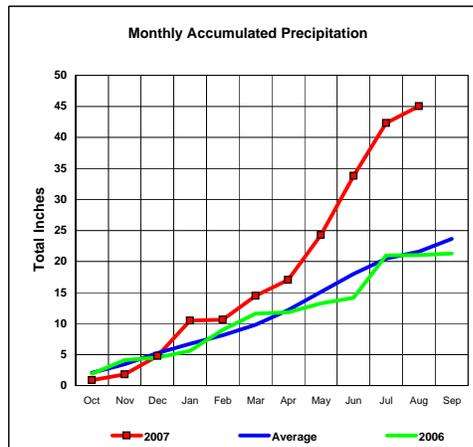


Total Average Precipitation thru Aug (Inch.) - 35.71
 Percent of Average for August - 127.40%

Nueces River Basin

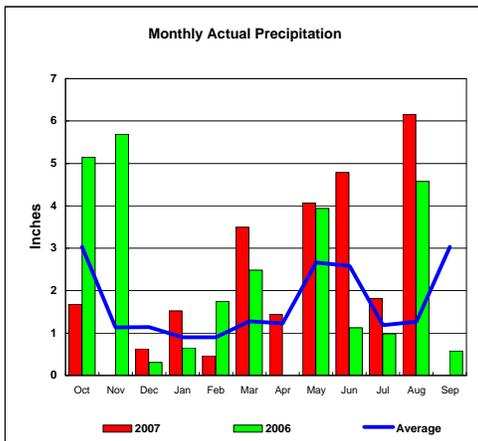


Total Actual Precipitation thru Aug (Inch.) - 45.04

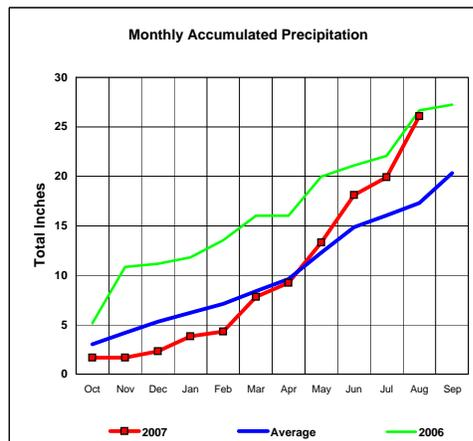


Total Average Precipitation thru Aug (Inch.) - 21.58
 Percent of Average for August - 208.71%

Colorado River Basin



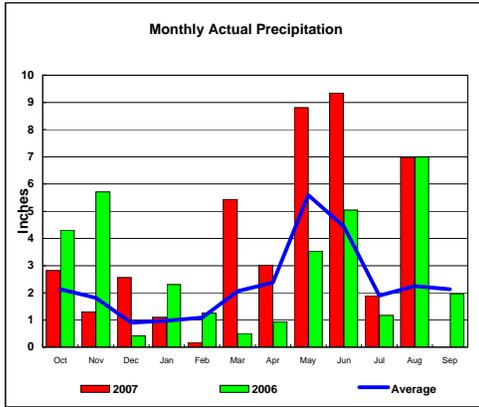
Total Actual Precipitation thru Aug (Inch.) - 26.07



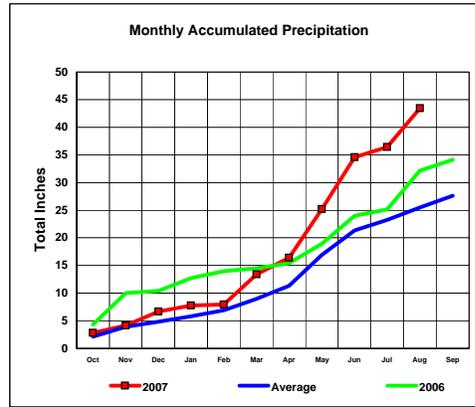
Total Average Precipitation thru Aug (Inch.) - 17.30
 Percent of Average for August - 150.69%

Table 1-G
BASIN PRECIPITATION - ACTUAL MONTHLY vs AVERAGE MONTHLY TOTALS
 Data for the month of August 2007

Washita River Basin

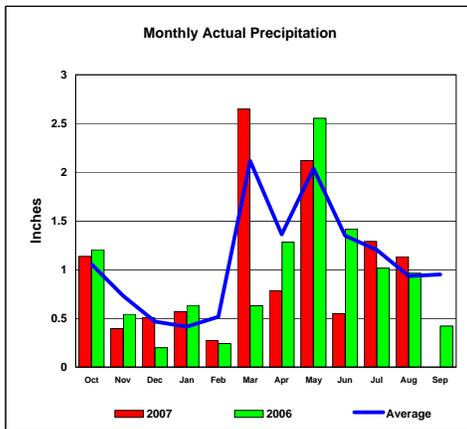


Total Actual Precipitation thru Aug (Inch.) - 43.43

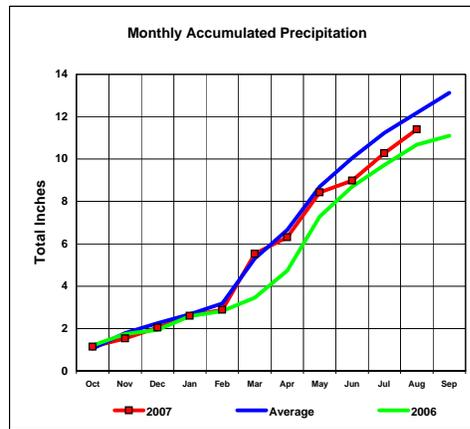


Total Average Precipitation thru Aug (Inch.) - 25.49
 Percent of Average for August - 170.39%

North Platte River Basin



Total Actual Precipitation thru Aug (Inch.) - 11.40



Total Average Precipitation thru Aug (Inch.) - 12.18
 Percent of Average for August - 93.66%