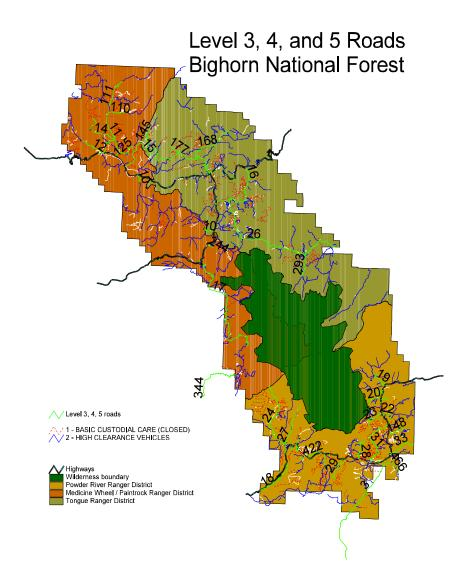
### **APPENDIX B**

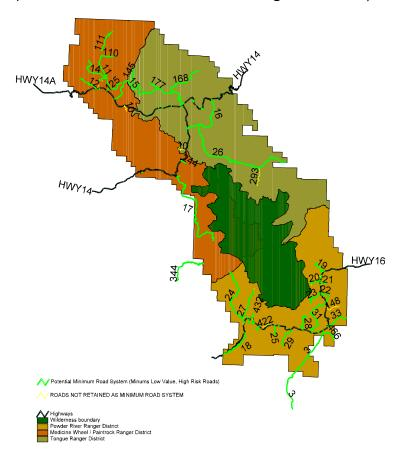
### **Bighorn National Forest**

## Forest Wide Roads Analysis

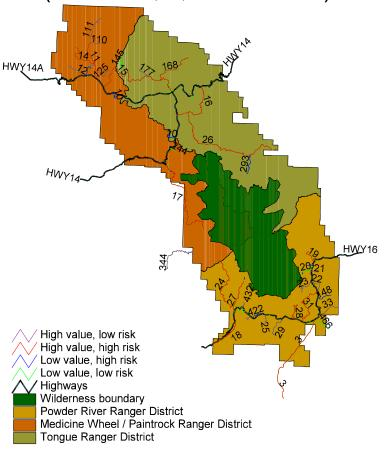
- 1. Map Showing the entire road system
- 2. Map Showing Potential Minimum Road System
- 3. Map Showing All level 3, 4, and 5 roads as ranked in the Risk / Value rating
- 4. ROS Class Map (Recreation Opportunity Spectrum) and the entire road system



# Potential Minimum Road System (All Roads minus Low Value, High Risk 3-5)



# Road Risk/Value Analysis Rating (all level 3, 4, and 5 roads)



#### Bighorn National Forest Recration Opportunity Spectrum

