# **Golden Gate**

Web Edition

National Recreation Area California

National Park Service U.S. Department of the Inter





TTT hether you are a visitor to the Bay Area or a lifelong resident, Golden Gate National Recreation Area begins where the Pacific Ocean meets To make the most of your visit to Golden Gate it is a good idea to plan your

Golden Gate National Recreation Area offers you experiences you San Francisco Bay—but it does not end there. "If we in the Congress do not time. Use the activity chart below or chart your own course. Whatever path renowned destinations—Alcatraz and Muir Woods, for example—as well as and bay and land meet in a glorious symphony of nature will be doomed." some places where you might not encounter another human being. Everywhere there are surprises, from the ridgetop where Spanish explorers first sighted San Francisco Bay to a Cold War-era missile site.

Along with other public lands and waters in the region, it enjoys recognition you to enjoy, explore, and appreciate. by the United Nations as the Golden Gate Biosphere Reserve.

can find nowhere else. This national park area has some world act," warned U.S. Rep. Philip Burton in 1972, "the majestic area where sea you choose to follow, let Golden Gate enliven your senses: sun-baked scents of sage and bay laurel, cool morning fog, waves crashing on the headlands, Established that year, Golden Gate has grown to more than 75,000 acres. a tapestry of native spring wildflowers. The National Park Service invites

## **Planning Your Visit**

- If you have an hour:
- Walk the Esplanade at Ocean Beach.
- Stroll through the Great Meadow at Fort Mason.
- Watch ships at Fort Baker's Battery Yates.
- Watch the sunset at Cliff House.
- Tour the visitor center at the Presidio Walk beside restored coastal habitat at Crissy
- Field. • Hike along the old railroad bed at Lands End.
- Watch swimmers at Aquatic Park.
- Tour the Nike Missile Site in the Marin Headlands.
- Two or three hours:
- Look for migratory birds of prey soaring above Marin Headlands on Hawk Hill (in fall)
- Visit the Bay Area Discovery Museum.
- Spot whales at Muir Beach Overlook during their winter migration (December-February).
- Hike to the Point Bonita Lighthouse (limited
- hours). • Take a wildflower walk at Fort Funston (in spring).
- Bicycle through the Presidio.
  - Take a walking tour of the Cliff House area. Listen to voices from California's past at the Marin Headlands Visitor Center
  - Walk through the Redwood forest at Muir Woods.
- Half day: • Hike through the Phleger Estate.
- Mountain bike on Mount Tamalpais.
- Hike through the hills at Marin Headlands.
- Kayak in Tomales Bay.
- Hike, bicycle, or ride a horse on the Tennessee Valley Trail.
- Fish at Fort Point, Baker Beach, or Ocean Beach
- Hike the Rift Zone Trail in Olema Valley.
- Take the ferry to Alcatraz (reserve ahead!). • Hike to the San Francisco Bay Discovery Site at
- Sweeney Ridge • Walk from Fort Mason to Fort Point, across the
- Golden Gate Bridge, to Sausalito, and return by ferry.

Getting Information With most sites less than an hour's For a Safe Visit In an emergency, dial 911 or call the Park drive from San Francisco, there's a lot you can see in a day at Golden Gate National Recreation Area. To make the most of your time, stop first at one of the information centers, located at Cliff House, Crissy Field, Marin Headlands, Muir Woods, or the Presidio. There is an information center (open weekdays) at Fort Mason for the National Park Service's Pacific West Region. The Pacifica Visitor Center (650-355-4122) has information and exhibits about the southern section of Golden Gate and the Gulf of the Farallones National Marine Sanctuary. For locations, see the map on the other side of this brochure. *Park* Adventures (www.nps.gov/goga/parknews) lists current park activities and special events. The Guide to the Parks and other publications are produced by the Golden Gate National Parks Association. This and other nonprofit organizations work in partnership with the National Park Service. Golden Gate is one of the most-visited national park areas in the nation. Consider going to the more remote areas at the far north and south of the park, shown on map at right. The areas nearer the city (see inset) are detailed on the other side.

Getting Around San Francisco's Municipal Railway (MUNI, 415-673-MUNI; www.sfmuni.com) has bus and trolley service to most park sites in San Francisco. MUNI bus and metro lines and the Hyde Street and Mason Street cable cars provide the most frequent service from downtown to shoreline destinations. Several MUNI lines connect to other Bay Area transit systems such as Golden Gate Transit (GGT, 415-455-2000) in Marin County; Bay Area Rapid Transit (BART, 650-992-2278), and Alameda/Contra Costa Transit (A/C Transit, 510-817-1717 weekdays) in the East Bay; and CalTrain and San Mateo County Transit (Sam Trans, both at 800-660-4287) in the Peninsula area. Ferries serve Alcatraz and Angel Island State Park (415-705-5444). Bus service is not available to most park destinations in Marin and San Mateo counties.

Communications Center at 415-561-5656. • Dogs on leashes are allowed in most areas of the park; check locally for regulations. Clean up waste. • Check tide tables before walking on isolated beaches. Rising water can trap you against a cliff with no escape route. • Be prepared for sudden and extreme weather changes. Wear layered clothing. • Carry plenty of water when hiking. • Coastal cliffs may crumble and slide. Do not climb on them. Keep away from the edges! • Many trails cross lands owned by other public agencies. Please respect signs and be aware of regulations. • Watch out for poison oak. • Swimming is not recommended in most park waters. Ocean currents off the coast are dangerous. • Wildlife, bird nests, tidepool creatures, and wildflowers are tempting to collect, but please enjoy these wonders in their natural habitat and leave them undisturbed.

Accessibility Individual site listings on this brochure give specific accessibility information for visitors with disabilities. Call 415-561-4700 (TDD 415-556-2766) for additional information.

More Information Golden Gate National Recreation Area is one of over 390 parks in the National Park System. The National Park Service cares for special places saved by the American people so that all may experience our heritage. To learn more about parks and National Park Service programs in America's communities, visit www.nps.gov.

Golden Gate National Recreation Area Fort Mason, Building 201 San Francisco, CA 94123 415-561-4700 www.nps.gov/goga



**Golden Gate National Recreation Area** 

All photographs are National Park Service images

Most major park destinations are described on the map on the other side. Here are a few of the more out-of-the-way places, north to south:

#### Olema Valley

Follow Highway 1 (Cal. 1) or the Rift Zone Trail along the San Andreas Fault Zone from Tomales Bay to Bolinas Lagoon. Ridgetop trails have spectacular ocean views. 415-464-5100.

#### **Bolinas** Lagoon

Look for birds and marine mammals in this rich wetland habitat. Nearby Audubon Canyon Ranch, a nonprofit wildlife sanctuary, is home to great egrets and great blue herons. 415-499-6405.

#### Milagra Ridge


Military use of this land helped to protect the natural habitat from commercial development. Habitat restoration for the endangered Mission blue butterfly is ongoing. 650-355-4122.

## Sweeney Ridge

From this ridgetop in 1769, a scouting party under Gaspar de Portolá became the first Europeans to see San Francisco Bay. A monument marks the approximate location. 650-355-4122.

#### Phleger Estate

This1,300-acresite was home to the prominent Phleger family starting in the 1930s. It became part of Golden Gate NRA in 1995. Access is from Huddart County Park near Woodside. 650-355-4122.



Every year, over 20,000 K–12 students take part in Parks As Classrooms educational programs.

## **Exploring the Parks at the Golden Gate**

MARIN MUNICIPA, WATER DISTRICT MOUNT TAMALPAIS WATERSHED DLEMA VALLEY. OMALES BAY, and Ŕ Corte Madera INT REYES N Æ ast Pe Barths R Æ Ŕ Grav -Koo-E-Koo You Can Be a VIP Rock Si Æ ŔŦ Mill Valley Consider the opportunities in the Volunteers in Old Parks program: Plant native vegetation on hillsides overlooking the ocean. Monitor endangered Mission blue butterflies. Introduce visitors Pantol to prison life at Alcatraz. Whatever your inter-Stinson Beach 18 ests, there is a place for you in the park as more TCC UP than a visitor. Golden Gate has one of the larg-MUIR WOODS est and most diverse volunteer groups of any rist Club NATIONAL MONUMENT 01 101 national park in the nation. Call the VIP Hotline, Homestead Valley 415-561-4755, or visit www.nps.gov/goga/sup-Æ STINSON portyourpark/. BEACH CANTON MOUNT TAMALPAIS STATE PAR Rocky Point-Steep Ravine Rocky Point Angel I pidg Tiburon Tamalpais Valley Gull Rock RICHARDSON Marin City BAY Muir Beach Overlook PACIFIC Muir Bea Æ Ŕ Ŕ Camp 开 Ridge O C E A NMUIR BEACH Sausalito Æ enue Exit Δ. ANGEL ISLAND k STATE PARK

. Hill 88

ORT BARRY

**MARIN HEADLANDS** 

ORT CRONKHIT

Point Bonita Lighthouse

**\*** 

Bird Island

## North of the Golden Gate



Muir Woods National Monu

## Stinson Beach

This three-mile sandy beach offers facilities and services for many kinds of water recreation. 415-868-0942

#### Mount Tamalpais

Marin County's highest mountain has dozens of trails that take you through redwood forests, grass-

### Muir Beach

This sheltered cove gives you a chance to relax and enjoy the coastal scenery. Varied hiking opportunities. Dangerous swimming conditions; no lifeguards. 415-388-2595.

## **Tennessee Valley**

Popular with hikers, cyclists, and horseback riders, this well-maintained 1.7-mile trail meanders through hills and past a quiet lagoon to a remote black-sand beach. At low tide you can see the remains of the SS Tennessee, wrecked in 1853. Primitive campsite (reservations required). 415-331-1540. Horse rentals at the Miwok Livery, 415-383-8048.

#### Marin Headlands

Stop first at the visitor center for an overview of this area's wildlife and human history. From Rodeo Beach or Hawk Hill, watch for some of the 300 species of migratory and resident birds. Explore historic military structures, including a Cold Warera Nike missile site. Hike out to the Point Bonita Lighthouse, where bay meets ocean (limited hours). Park Partners such as the Marine Mammal Center,

the Headlands Center for the Arts, and the Marin

Headlands Hostel are open to the public. Visitor

center, trails, camping. 415-331-1540.

boat launch. 415-331-1540. The Bay Area

Discovery Museum (415-339-3900) offers

hands-on activities for all ages.

lands, and wildflower meadows in spring. Visitor Center, hiking trails, picnic areas, campground. Lodging and food service are offered seasonally. For information call Mount Tamalpais State Park, 415-388-2070.

#### Muir Woods National Monument

"This is the best tree-lovers monument that could possibly be found in all the forests of the world," wrote John Muir of this old-growth stand of coastal redwoods. Visitor center, paved and level walking paths, hiking trails, food service. No picnicking. Entrance fee. Expect large crowds and very limited parking. 415-388-2595; www.nps.gov/muwo.

#### Muir Beach Overlook

This site of a former U.S. Army coastal observation post (base end station) has spectacular coastal views. Watch migrating whales in winter. Picnic area. 415-388-2595.

## South of the Golden Gate

#### Fort Mason

Dating back to the Civil War, this former U.S. Army post is now a national historic landmark housing Golden Gate National Recreation Area's headquarters, an NPS regional information center, and the Golden Gate National Parks Association. At water level is Fort Mason Center (415-441-5706), with galleries, performing arts spaces, exhibit areas, shops, restaurants, and nonprofit organizations. The Great Meadow has a statue of U.S. Rep. Philip Burton, who was instrumental in creating the park. 415-561-4700; www.nps.gov/goga/planyourvisit/.

#### **Crissy Field**

The Crissy Field shoreline once consisted of dunes, lagoons, and tidal marshes. Today this area showcases the park's habitat restoration efforts, including a 22-acre tidal marsh. At Crissy Field you can learn about aviation history, walk paths through coastal habitats, and enjoy waterfront recreation. Food is available at Crissy Field Center and at the Warming Hut. 415-561-4323.

#### Fort Point National Historic Site

The only Civil War-era casemated fort on the West Coast, Fort Point never saw combat. Because of its excellent design and superb masonry construction, it was spared demolition during the building of the Golden Gate Bridge. Exhibits, bookstore, tours. 415-556-1693; www.nps.gov/fopo.

#### The Presidio

San Francisco's famous Presidio has witnessed more than 200 years of military history, beginning with the arrival of the first Spanish garrison in 1776 and ending when the U.S. Army transferred the land to the National Park Service in 1994. A detailed map, available at the visitor center, will guide you through the Presidio's historic and natural areas. 415-561-4323; www.nps.gov/prsf.

Right: An early postcard describes Alcatraz as "one of the Government's Great Federal Prisons." Far right: Postmarked 1915, a postcard depicts Ocean Beach, already a popular resort.

Baker Beach This beach is popular for fishing and shore recreation. Battery Chamberlin, built in 1904, has an operational "disappearing" gun; check the park schedules for demonstration times. Picnic area with grills, drinking water, restrooms. Dangerous swim-

#### China Beach

In the late 19th century Chinese fishermen anchored their boats in this wind-protected cove and camped on the shore. Picnic area with grills. Dangerous swimming conditions; no lifeguards. 415-561-4323

ming conditions; no lifeguards. 415-561-4323.

#### Lands End

This area is justifiably famous for its ocean views. Look for shipwrecks at low tide. Eagles Point overlook has good views of the entrance to the Golden Gate. The USS San Francisco Memorial honors those who fought in the World War II Battle of Guadalcanal. Nearby West Fort Miley has historic gun emplacements as well as a picnic area. 415-561-4323.

#### Cliff House

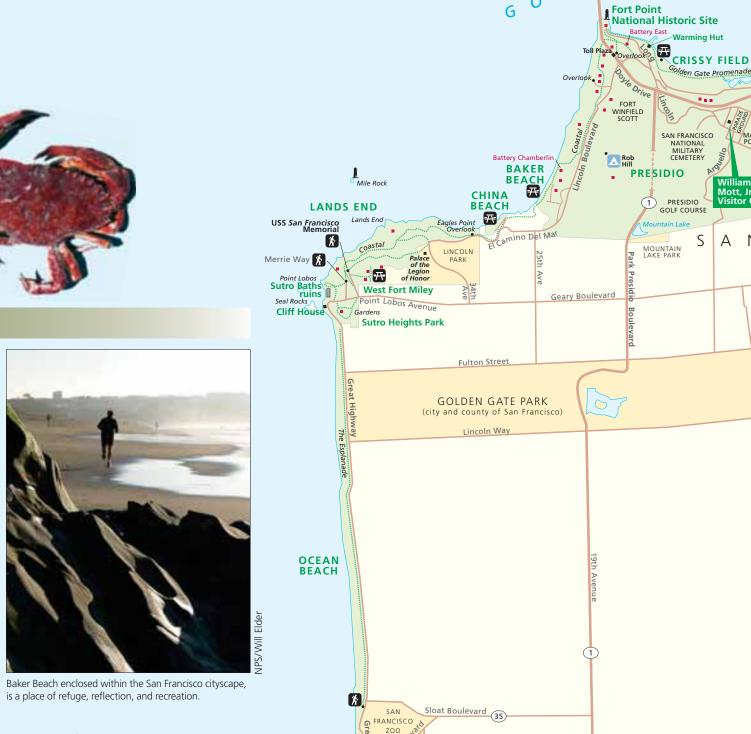
This has been a tourist destination since the first Cliff House was built in 1863. Today's Cliff House, built in 1909, is the third to occupy the site. The Victorian-era resort complex includes nearby Sutro Baths and the restored Sutro Garden. 415-561-4323.

#### Ocean Beach

This wild, windy beach stretches four miles from Cliff House to Fort Funston. Cold water and rip currents make swimming here extremely dangerous! Many people have drowned. The Esplanade provides for an enjoyable walk along the shore. Watch for the snowy plover, an endangered bird that the park is working hard to protect. 415-561-4323.

#### Fort Funston

Continuous strong winds make these coastal headands ideal for hang-gliding. Trails take you along the bluffs and down to the beach. Wildflowers abound in spring. Explore the World War II-era Battery Davis. Visit the nursery where native plants are grown for the park's coastal habitat restoration program. Hiking trails. 415-561-4323.



Ŕ

FORT

Observation Deck

Nursery

Traffic from For

To MORI POINT, MILAGA RIDGE, SWEENEY RIDGE PACIFICA VISITOR CENTER, and PHLEGER ESTATE

280

FUNSTON

In the Bay

ANCIS

Alcatraz Island

SAN FRANCISCO

BAY

#### Alcatraz

F R

Ν

Æ

Vista Point

N

E

D

L

0

FORT BAKER

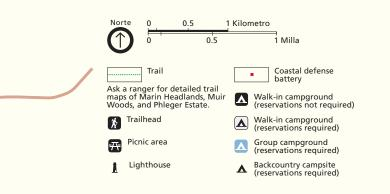
G

FORT BAKER

Fort Alcatraz, a Civil War-era artillery post, was converted to a military prison in 1907. In 1934 it became a federal maximum-security penitentiary, inspiring films and folklore that have continued long after the prison closed in 1963. Eighty-nine American Indian protesters occupied the island in 1969-71, claiming it as Indian land. Bookstore, exhibits, audio tour, guided tours. Access by tour boat only. Reservations required; book well in advance by phone, 415-981-ROCK (7625), or at www.alcatrazcruises.com.

#### Angel Island

This 740-acre gem is a California State Park. In 1775 Juan Manuel de Ayala, the earliest European explorer of San Francisco, visited it. Beginning in the mid-1800s, the U.S. Army built fortifications on Angel Island. The Angel Island Immigration Station was the point of entry for thousands of Asian and European immigrants. Ferry service from San Francisco and Tiburon. 415-435-5390.



101

0

С

1

ALCATRAZ

San Francisco Maritime National Historical Park

FORT MASON

Fort Baker The Battery Cavallo earthworks, along with fortifications at Fort Point, Alcatraz, and Fort Mason, date from the Civil War. Sheltered from wind and often fog-free, this is an excellent place to view the Golden Gate bridge, bay, and city skyline. Fishing piers, picnic area, and

Red crab

NPS/Dan Ng