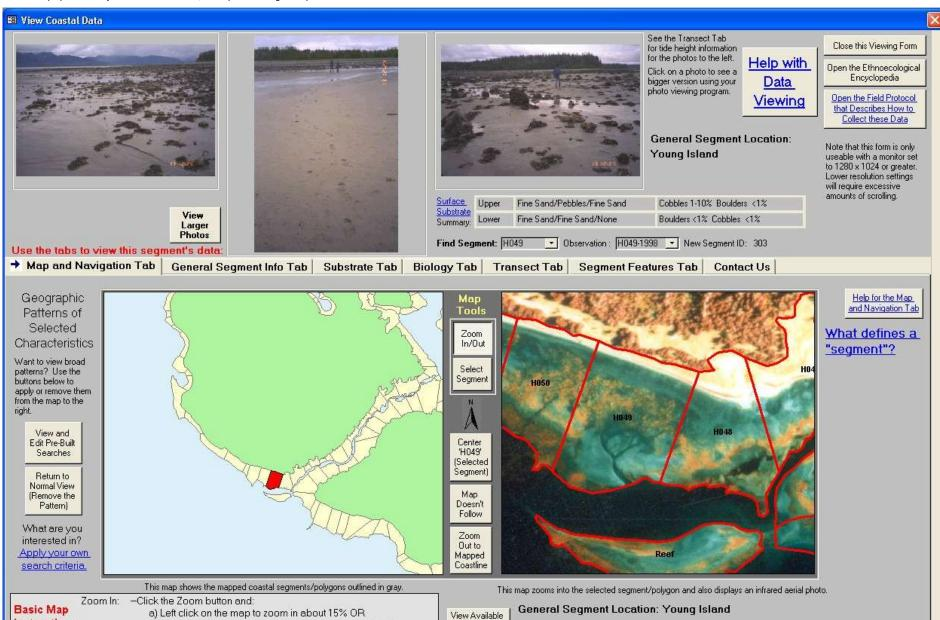
# Glacier Bay National Park & Preserve

#### inDEPTH Visit Learn Activities News Administration

## **Details of the Coastal Inventory Data Kiosk**

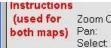
#### Locator maps.

Locator maps provide easy access to all the data, aerial photos and ground photos.



experience Your America

http://www.nps.gov/archive/glba/InDepth/learn/preserve/projects/coastal/kiosk\_details.htm (1 of 5)3/13/2008 7:38:45 AM



b) Hold down the left mouse button and draw a rectangle. (used for Zoom Out: -Click the Zoom button, hold down the Shift Key, and left click. -Hold down the right mouse button, move the mouse. -Click the Select button then left click on a yellow shoreline segment.

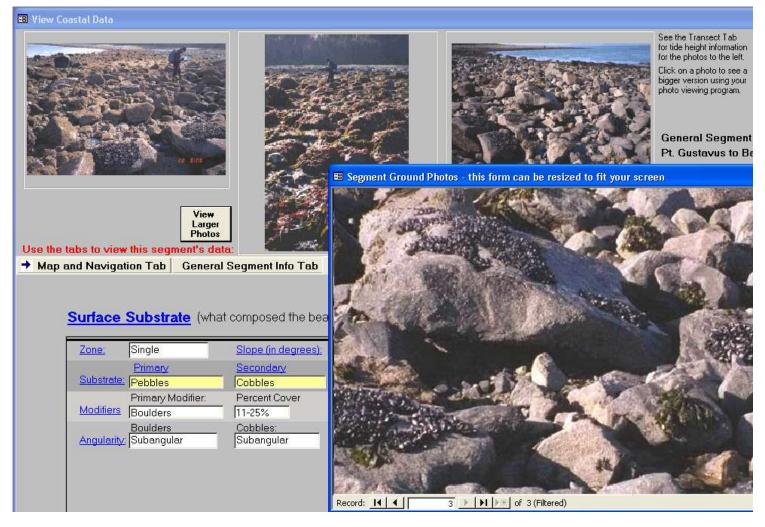
Map Layers (and Hide Map Help)

Aerial Photo Tide Height (in feet above MLLW): -2 Aerial Photo Taken On: 5/22/1997

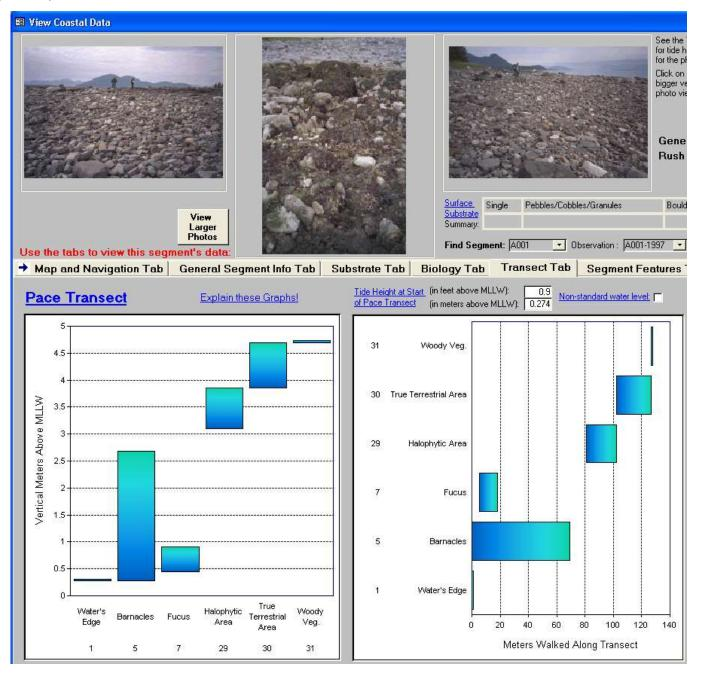
(in meters above MLLW): -0.6 Aerial Photo ID Number: 970101007

## Thumbnail images provide context.

Low resolution thumbnails across the top of the data viewer provide a continuous visual context to the tabular and graphic data. The thumbnails are linked to high resolution versions of the images.

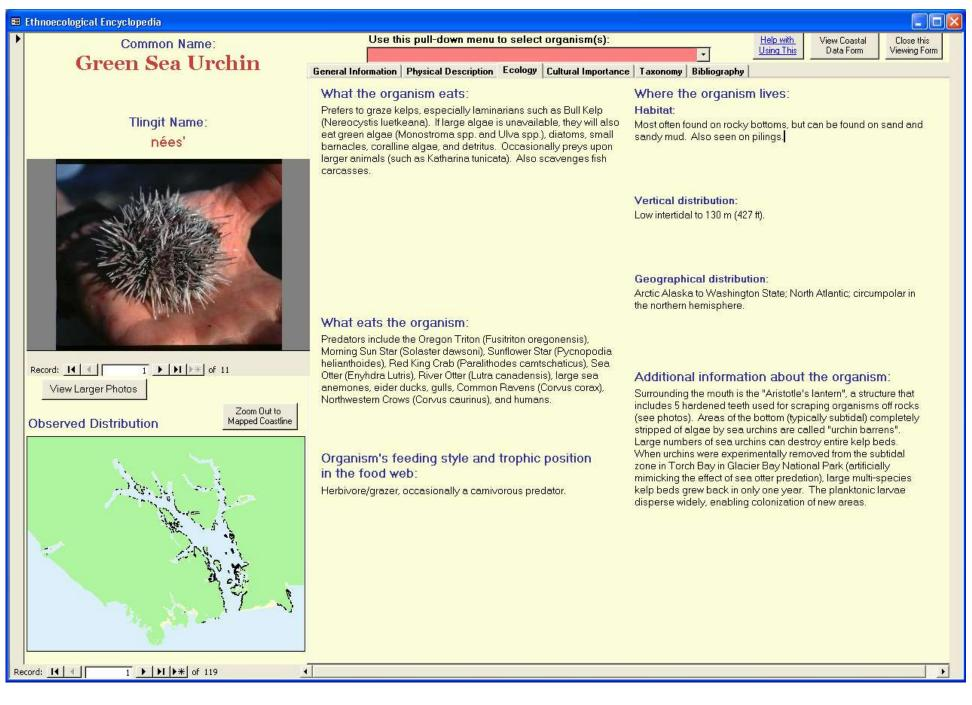


Graphs simplify complex tabular data.



### Background information supplements data.

An Ethnoecological Encyclopedia was created with photos, observed distribution maps, and ecological and ethnological information about the 70-plus marine intertidal organisms searched for during the coastal biological inventory.



For more information please contact:

Lewis Sharman Glacier Bay National Park and Preserve National Park Service P.O. Box 140 Gustavus, AK 99826 907-697-2230 Iewis\_sharman@nps.gov



Contact: glba\_resource\_management@nps.gov

Last update: August 28, 2006

Privacy Disclaimer Freedom of Information Act

park guide | search | main