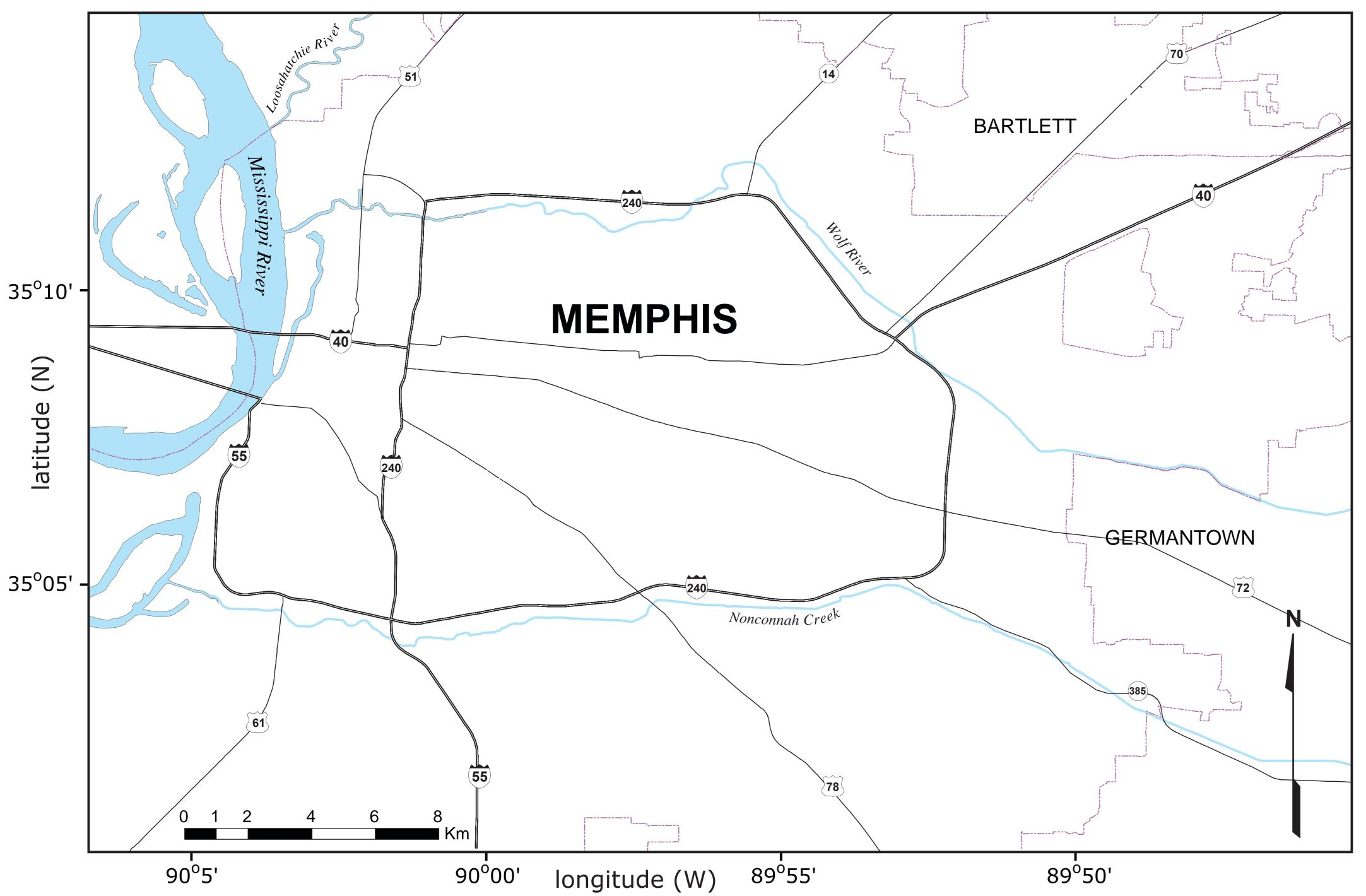
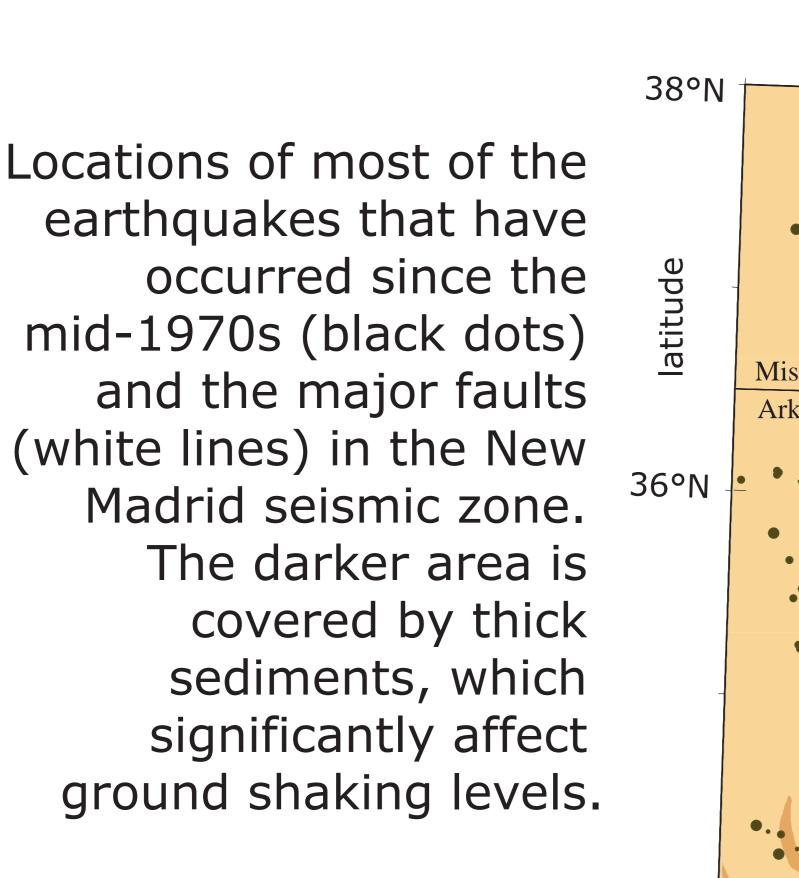
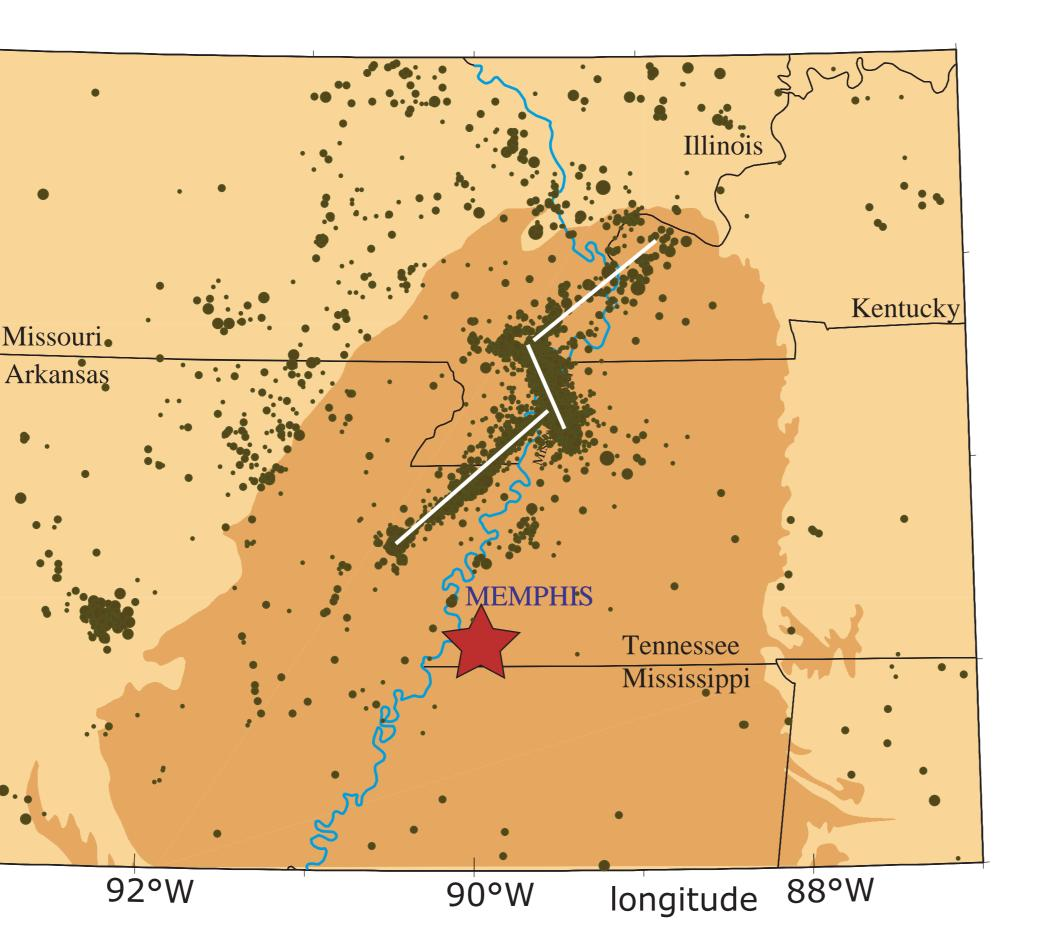


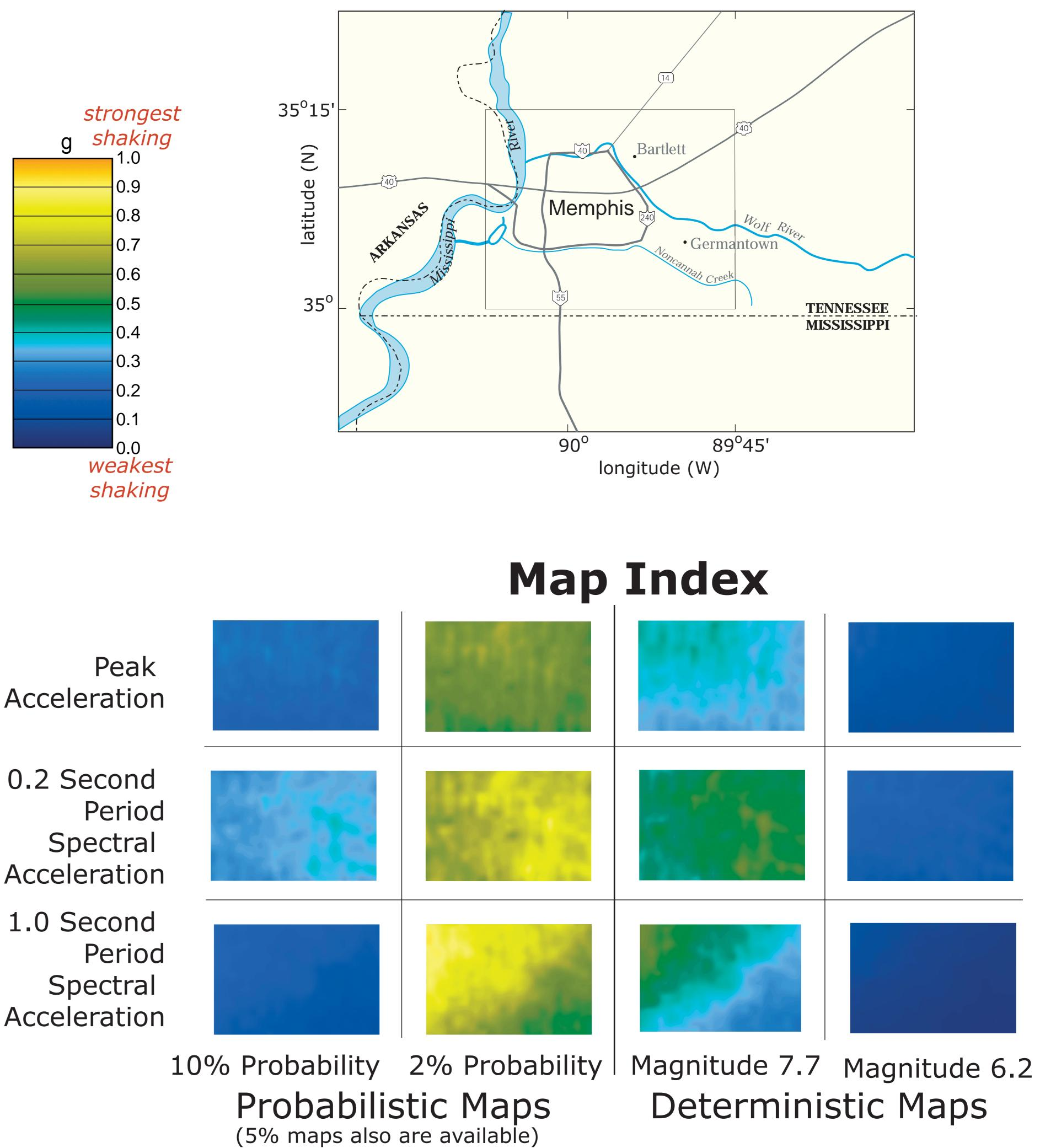
Seismic Hazard Maps of Memphis, Shelby County, Tennessee





34°N







The Memphis, Sheby County seismic hazard maps show expected earthquake ground shaking levels, or ground motions, with variations shown as different colors. Ground motions are expressed as accelerations in *gravity* or *g* units. *Probabilistic* maps show the ground motion levels with a certain change of being exceeded in 50 years, and account for all possible earthquake sources. Deterministic or scenario maps shows the shaking levels expected for a single, specific earthquake.

For more information and all maps see http://www.ceri.memphis.edu/usgs or contact U.S. Geological Survey, 3876 Central Ave., Suite 2, Memphis, TN 38152.