

## Aquatic Biodiversity Investment Areas (ABIAs) in the Great Lakes Basin

Dr. Joseph F. Koonce, Department of Biology, Case Western Reserve University;

**Dr. Charles K. Minns**, Great Lakes Laboratory for Fisheries and Aquatic Sciences, Fisheries and Oceans Canada;

Dr. Heather A. Morrison, Aqualink



## Aquatic Biodiversity Investment Areas (ABIAs)

A specific location or area within a larger ecosystem that is;

- especially productive,
- supports exceptionally high biodiversity and;
- contributes significantly to the integrity of the whole ecosystem.



#### **Objective**

Identify and provide a scientifically-defensible basis for the selection of Aquatic Biodiversity Investment Areas (ABIAs) in the Great Lakes.



#### Fish as Indicators of Biodiversity

- excellent indicator of overall ecosystem integrity and health
- preserving fish biodiversity is compatible with the conservation of individual endangered species and populations
- evidence that high biodiversity areas for one taxonomic group are similar for other groups



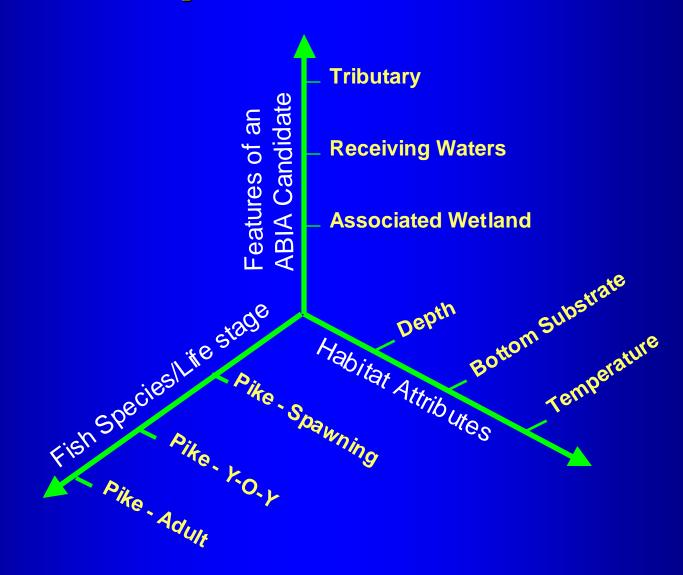
#### **ABIAs in the Great Lakes Basin**

#### 3 Phases:

- A Conceptual Framework was developed to structure the development of a methodology for identifying ABIAs;
- 2) A **Survey** approach is being used as a short-term strategy for identifying candidate ABIAs and;
- 3) A scientifically defensible method, called **Habitat Supply Analysis**, is being developed as a long-term strategy for identifying ABIAs.



#### **Conceptual Framework**





#### Conceptual Framework

Fish
Biodiversity
Supported by
the ABIA

Features of an ABIA Candidate

Description of Physical Habitat Comprising the ABIA

Fish Species/Life stage

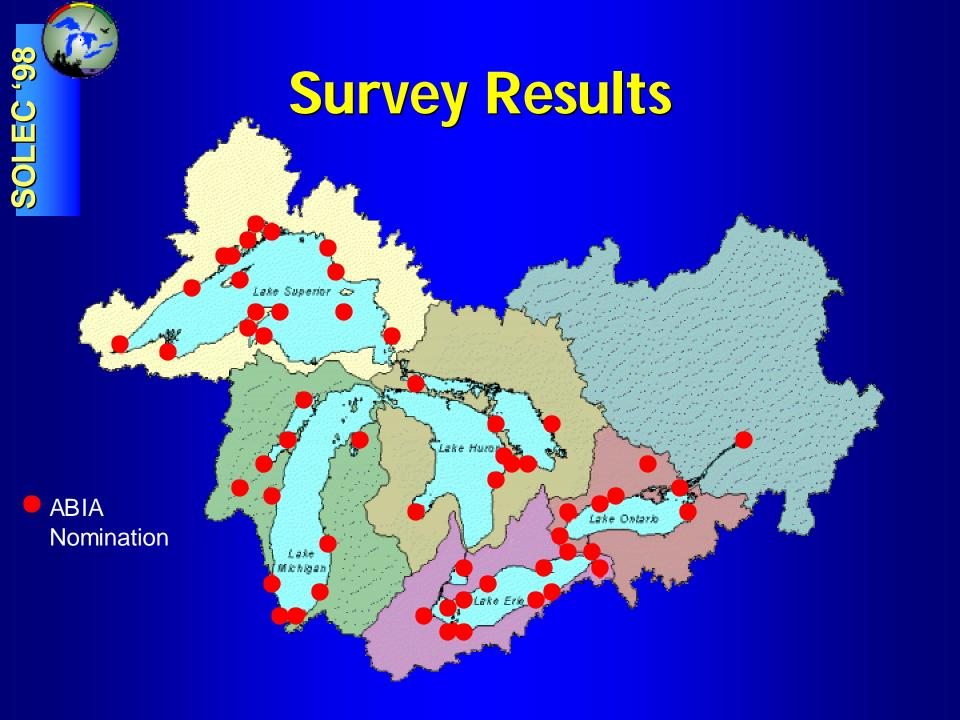
Niche



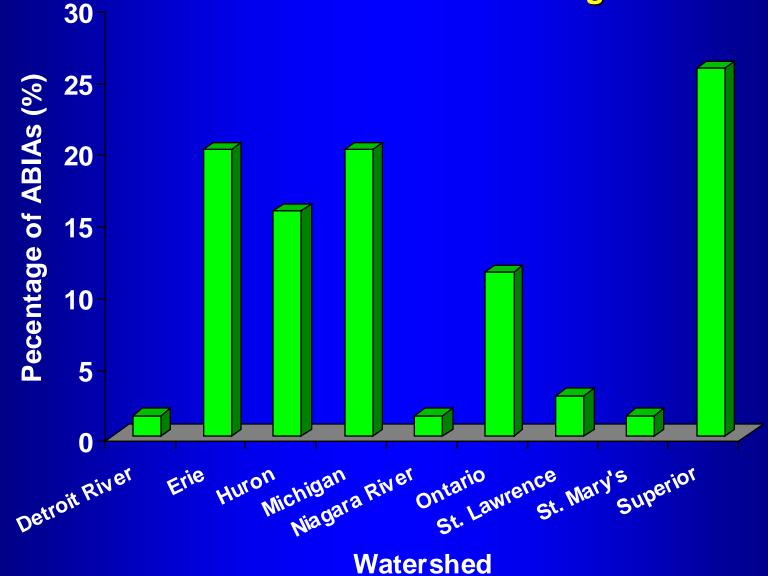
#### Survey to Identify ABIA Candidates

 700+ experts on Great Lakes ecology were asked to identify candidate ABIAs.

 Results were compiled in a GIScompatible database and mapped in ArcView<sup>®</sup>

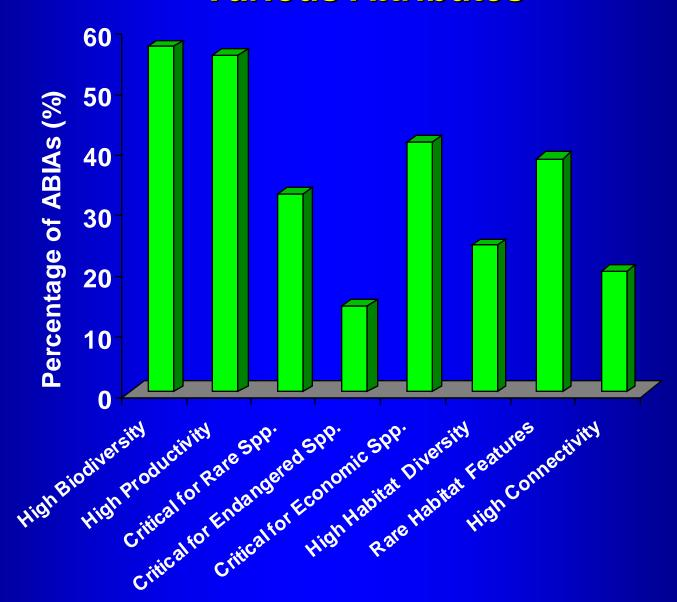


### Percentage distribution of ABIAs across the Great Lakes and their connecting channels

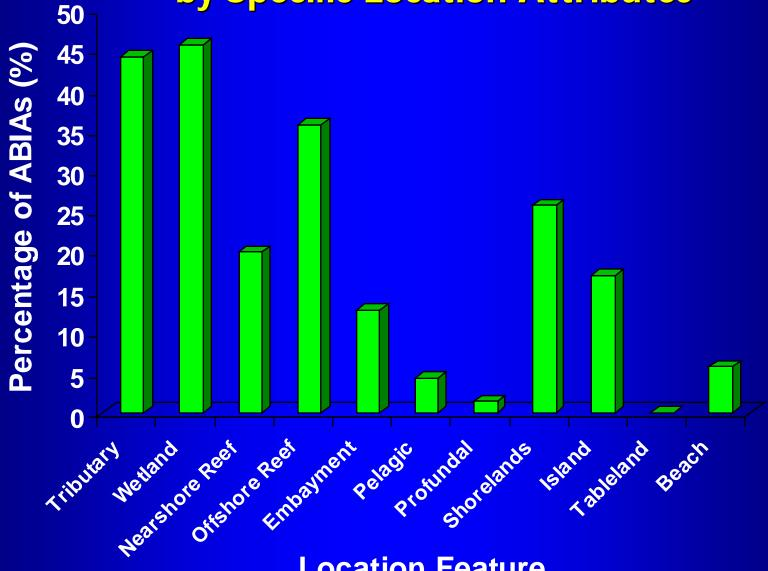




## Percentage of ABIAs Described by Various Attributes



#### Percentage of ABIA Candidates Described by Specific Location Attributes



**Location Feature** 



#### **Advantages of Survey Approach**

 Valuable information about the location, characteristics and significance of potential ABIAs

 Information can be used to validate the Habitat Supply Analysis methodology



#### Disadvantages of Survey Approach

- low response rate (<10%)</li>
- uneven distribution of experts throughout the Great Lakes
- competence of experts to identify ABIAs cannot be assessed or compared
- loss of 'institutional memory' of previously studied sites



#### Other Disadvantages

- Some areas studied more intensively than others
- Not every site is a good ABIA candidate

#### **Solutions**

- Amend the Survey to gather more data
- Develop a Scientifically Defensible approach

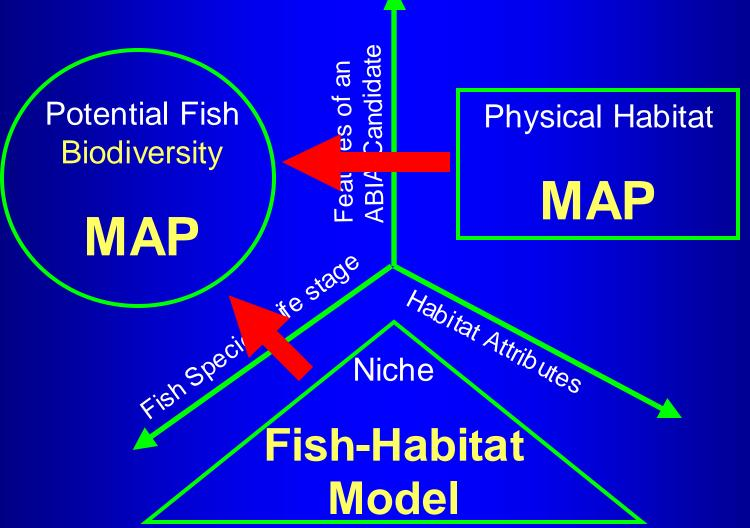


#### **Habitat Supply Analysis (HSA)**

A data synthesis and integration approach that enables an implementation and testing of the **Conceptual Framework**.



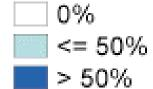
#### **Habitat Supply Analysis (HSA)**




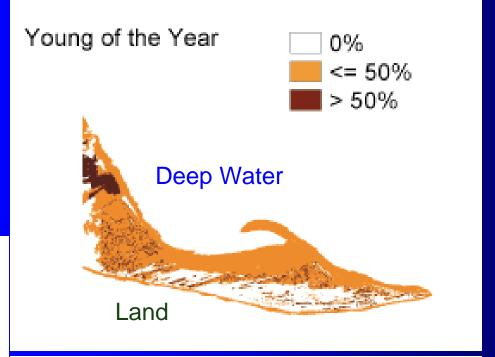
# SOLEC 198

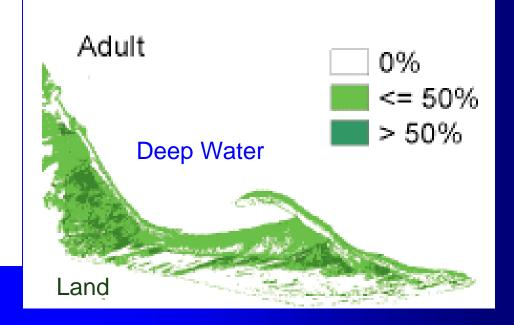
## HSA for Pike at Long Point, Lake Erie



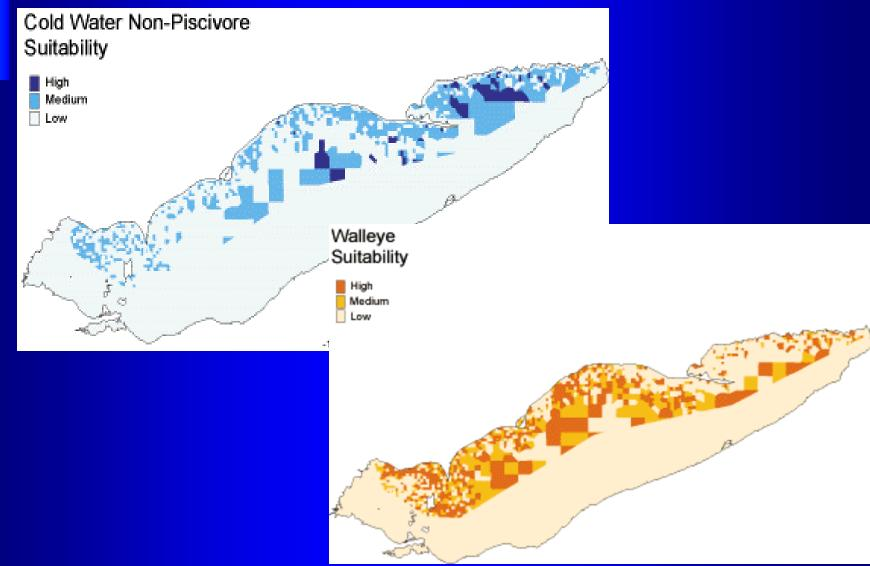








## Habitat Supply Analyses for Cold Water Non-Piscivores and Walleye in Lake Erie





#### Scheme for Classifying ABIAs

#### **Healthy**

Ecosystem locations that are relatively intact and functioning. **Conservation** efforts should be concentrated at these sites.

#### **Damaged**

Locations that are damaged or degraded but that still have the inherent capacity to support biodiversity and ecosystem functions if stressors are removed.

Restoration efforts should be concentrated at these sites.



#### **Scheme Continued**

Lost \_

Sites where past actions led to their complete loss thereby, eliminating important contributors to biodiversity maintenance. **Creation** efforts should be directed to these sites where feasible.

#### Missing

Sites that, because of their position in a sequence of locations or their contiguity to other locations, should be enhanced. **Enhancement** of habitat features would locally increase biodiversity and directly contribute to larger scale ABIA objectives.



#### **Next Steps**

- How many ABIA nominations we should collect?
- Compile GIS-compatible data on the habitat attributes of Lake Erie
- Complete prototype application for Lake Erie
- Compile data on the habitat attributes of the other Great Lakes.



**Home** 

**Overview** 

**Definition** 

Conceptual Framework

**Candidate ABIAs** 

Habitat Supply Analysis

Report for SOLEC '98

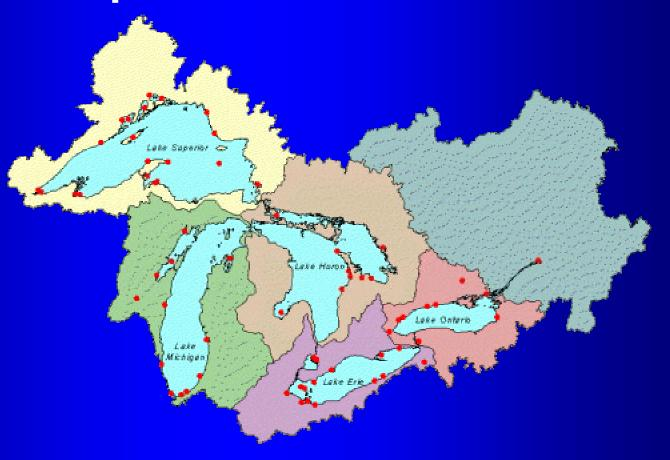
**Glossary** 

#### **ABIAs**



Aquatic Biodiversity Investment Areas in the Great Lakes Basin

http://129.22.156.152/ABIA/





#### Acknowledgements

Great Lakes Fishery Commission, Lake Erie Committee, Habitat Advisory Board U.S. Environmental Protection Agency Environment Canada Fisheries and Oceans Canada Carolyn Bakelaar, Cartographics Peter Brunette, Baytech Environmental