National Hydrography Dataset-Reach Addressing Database Design and Development Support

Logical Design Document

April 12, 2000

Table of Contents

6.0	CONCLUSION	. 8
	5.1 NHD 5.2 Event Data	. 7
5.0	NHD RAD INFORMATION CONTENT AND STRUCTURE	. 7
4.0	THE ARCSDE DATA MODEL	. 4
3.0	THE ARCINFO DYNAMIC SEGMENTATION DATA MODEL	. 3
2.0	APPLICABLE AND REFERENCED DOCUMENTS	. 2
1.0	INTRODUCTION	. 1

Appendix A - Definitions and Acronyms

Appendix B - NHD RAD Object Diagram

April 12, 2000

List of Figures

Figure 1.	The ArcInfo Dynamic Segmentation Model	4
Figure 2.	The Relationship of Tables in SDE	6

National Hydrography Dataset Reach Addressing Database Design and Development Support Logical Design

1.0 INTRODUCTION

The National Hydrography Dataset (NHD) is a database that interconnects and uniquely identifies the millions of stream segments or reaches that comprise the Nations's surface water drainage system. It is based upon the USGS 1988 1:100,000-scale Digital Line Graph (DLG) hydrography dataset. The NHD provides a national framework for assigning reach addresses to water quality related entities, such as dischargers, drinking water supplies, streams effected by fish consumption advisories, wild and scenic rivers, Clean Water Act Section 305(b) and 303(d) waterbodies, Designated Uses, etc. Reach addresses establish the locations of these entities relative to one another within the NHD surface water drainage network in a manner similar to street addresses. The assignment of reach addresses is accomplished through a process known as reach indexing.

Once linked to the NHD surface water drainage network by their reach addresses, the upstream/downstream relationships of the water quality related entities and any associated information about them can be analyzed using Geographic Information Systems (GIS) software. A GIS provides a set of computerized analytical and mapping tools that operate on geographic datasets, such as the NHD, land use, soils and population, that are organized in separate layers. A GIS can also be used to combine NHD-based network analysis with these other GIS layers to help better understand and display their respective affects upon water quality.

Furthermore, since the NHD provides a nationally consistent framework for addressing and analysis, water quality information linked to reach addresses by one organization can be shared with other organizations and easily integrated into many different types of applications to the benefit of all.

This document describes the logical design for the NHD Reach Address Database (RAD) for storing NHD geometry and feature attribute tables along with reach indexed information as event tables. Event tables are the intermediary linkage between the NHD and EPA programmatic data stored in other databases such as Total Maximum Daily Load (TMDL) Tracking System, National Assessment Database, the Water Quality Standards Database (WQSDB), and Envirofacts. The goal for the NHD RAD is to facilitate access by Web-based GIS applications. The technical architecture for development of the national NHD RAD is the Environmental Systems Research Institute's (ESRI) Spatial Database Engine (ArcSDE) and Oracle.

2.0 APPLICABLE AND REFERENCED DOCUMENTS

This section lists reference documents that apply to the RAD. Listed editions were valid at the time of publication. All documents are subject to revision, but these specific editions govern the logical design concepts described in this document. Other documents listed here may reference additional information or background.

National Hydrography Dataset-Reach Addressing Database Design and Development Support System Requirements Document, Prepared by INDUS Corporation for the U.S. Environmental Protection Agency Office of Water. April 07, 2000

National Hydrography Dataset Concepts and Content – DRAFT. U.S. Geological Survey National Mapping Division. February, 2000.

National Hydrography Dataset-Reach Addressing Database Design and Development Support Physical Design Document for Pilot, Prepared by INDUS Corporation for the U.S. Environmental Protection Agency Office of Water. January 21, 2000

National Hydrography Dataset-Reach Addressing Database Design and Development Support Logical Design Document - Pilot, Prepared by INDUS Corporation for the U.S. Environmental Protection Agency Office of Water. November 19, 1999.

Reach Indexing Tool for the National Hydrography Dataset (NHD RIT) Preliminary Design Document, Prepared by Research Triangle Institute for the U.S. Environmental Protection Agency Office of Water. November, 1999.

National Hydrography Dataset NHDinARC Data Model Version 1.04c. U.S. Geological Survey. September, 28, 1999.

ESRI White Paper - Spatial Database Engine. Environmental Systems Research Institute, Inc. April 1998.

ESRI White Paper – Mapping for the Data Warehouse. Environmental Systems Research Institute, Inc. September 1997.

ArcSDE Administration Guide, ArcSDE 8. Environmental Systems Research Institute, Inc. 1999.

ARC/INFO User's Guide, Dynamic Segmentation, Modeling Linear Features. Environmental Systems Research Institute, Inc. March 1992.

3.0 THE ARCINFO DYNAMIC SEGMENTATION DATA MODEL

The dynamic segmentation data model provides the ability to store, display, query and analyze information associated with linear features, such as NHD reaches, without modifying the underlying coordinates of those features. Dynamic segmentation uses a known feature and a position or *measure* on it to represent data associated with linear features. To accomplish this, routes, and a measurement system for those routes, are defined for the linear features. The route itself is a linear feature which can have associated attributes known as *events*. Dynamic segmentation is the ability to link events to linear features using this route-measure format, and store, display, query, and analyze event information without segmenting or breaking the linear feature. Therefore multiple sets of event information can be associated to any part of a route without modification of the base coordinate data for the linear features on which the route system was built.

Figure 1 shows the ArcInfo dynamic segmentation data model. The linear features, NHD reaches, are represented as arcs within ArcInfo. These arcs have attributes contained within the Arc Attribute Table (AAT). A route system has been built on these reaches using the NHD reach identifier, RCH CODE, as the route key. The route system is the collection of routes defined on the NHD reaches and is comprised of two feature attribute tables: the section table (SEC) and the route attribute table (RAT). A section may represent all or part of an arc and each section is assigned a *from* and *to* position defining its beginning and ending point along the arc. Each section is also assigned a starting and ending measure defining its position within the route. A *route* is an ordered collection of sections and their measures. Each route has an attribute key, RCH CODE, and it is through this key and the user-assigned measures that events are displayed along a route. It is important to note that the measurement system used, along with the route key and all event table information, are user-maintained items. The measurement system for the route must be the same as the measurement system in the event tables. The measures for the NHD linear reach data are in percent of arc where each arc starts at the downstream point at zero and ends at the upstream point at 100. The exception to this rule is in branched reaches where the main stem has the 0 - 100 measure assigned as usual, but the non-main stem arcs are collectively assigned measures from 100-200. For purposes of the RAD, events can be point single locations along the route, *linear* - denoted by a range of measures describing the linear extent of the event along the route, or *waterbody* - denoted by a whole waterbody reach.

The event tables associated with NHD routes include an *Entity_ID* field. It is this field that is used to relate to other tables/databases containing information about the particular event, for example EPA programmatic databases. The logical design of the NHD RAD will implement the dynamic segmentation model within ArcSDE for Oracle thereby accounting for the information and relationships between the ARC, SEC and RAT tables. These table relationships are maintained in the NHD RAD using Oracle constraints.

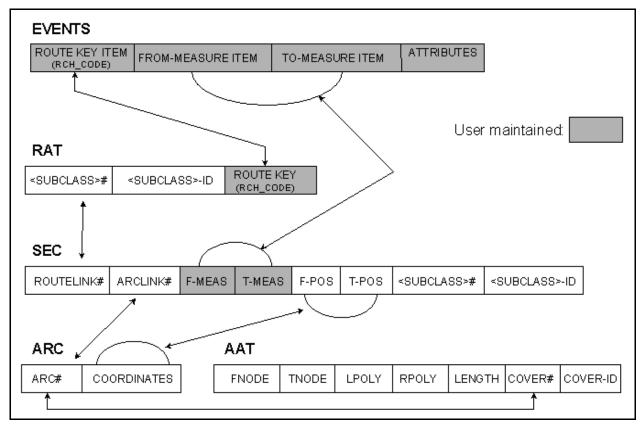


Figure 1. The ArcInfo Dynamic Segmentation Model

4.0 THE ARCSDE DATA MODEL

ESRI's ArcSDE provides a continuous, non-tiled spatial model coupled to a relational database management system (RDBMS) such as Oracle. ArcSDE facilitates high-performance access to all data in the RDBMS, spatial and nonspatial. All features in an ArcSDE layer are indexed to optimize spatial search and retrieval. Indexes are created by dividing the layer into regular grid cells sized according to the geographic area that best represents, on average, the spatial area of interest such as a hydrologic cataloging unit (CU).

The ArcSDE data model consists of tables to maintain feature classes and datasets, spatial references, states, and versions. In addition to these tables, the ArcSDE data model supports the geodatabase system tables as well. The geodatabase model is not utilized by this implementation of the NHD RAD, and these tables will not be discussed here. Also, the NHD RAD is not implemented as a versioned database, and those tables related to ArcSDE versioning are also not discussed. For information regarding these tables, please refer to the ArcSDE Administration Guide, Appendix B.

The four ArcSDE tables used to maintain feature classes and datasets within the Oracle instance are described below. Two of these related tables are metadata tables:

- 1. The LAYERS table that maintains a list of all available layers in the database and includes the business table name, column name for the *shape* column, layer description information, index grid size, data types and owner name.
- 2. The VERSION table that maintains the version of the ArcSDE server with which the Oracle database expects to operate.

ArcSDE spatially enables tables by adding a *shape* column. These tables are known as business tables. For each business table (layer) two other tables are created:

3.	F <layer_id> table</layer_id>	The feature table. It stores the shape geometry of the feature and related information such as area, length and type.
4.	S <layer_id> table</layer_id>	The spatial index table. It contains a record for each shape located within an index grid cell.

ArcSDE uses the integer values in the *shape* column as the key to relate, via a structured query language (SQL) join, to information in the F<layer_ID> table and the LAYERS metadata table. Therefore any table with a spatial column is a layer within ArcSDE. Business tables may or may not already exist within the Oracle database so any attribute information directly associated with each key may also be stored within the business table.

Figure 2 shows the relationships of these ArcSDE tables within the Oracle instance.

Each ArcSDE layer contains coordinate reference information that is maintained in the LAYERS table. The coordinate reference includes the coordinate system and the information needed to convert from real-world coordinates to the positive integer values stored by ArcSDE. ArcSDE assumes all data are in planar coordinates when calculating locations, areas or distances. Data must be scaled, and an offset calculated, to ensure all coordinates are loaded into ArcSDE as positive integers.

The source of the NHD is the USGS Feature Operational Database (FOD). The FOD is an Oracle/SDE database that maintains the NHD. These data are disseminated for use in "cans", ArcInfo coverage workspaces, which contain the data for all features that intersect with or are wholly within each hydrological cataloging unit (CU). The load process for the NHD RAD will consist of appending the NHD "cans" into the ArcSDE structure using a driver ArcInfo AML that makes calls to UNIX system scripts. The NHD ArcInfo data model is kept intact through the use of primary and foreign key constraints, and constructing unique sequence numbers at load time.

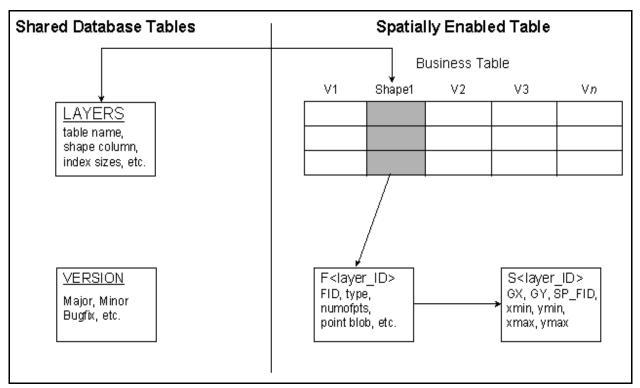


Figure 2. The Relationship of Tables in SDE

ARCSDE 8's COV2SDE command can be used to convert a route system on an ArcInfo coverage to a measured line. A measured line is a set of one or more linear features called parts. Each linear feature is represented by two or more (x,y,m) points where the "x,y" values represent a location and the "m" value, a measure, defines a discrete location along the linear feature.

The items of interest from the section table include the F-MEAS and T-MEAS, which are used to calculate the "m" or measure values for event themes, and the F-POS and T-POS of the arc which hold the x,y location of the arc's nodes. The route key field from the route attribute table is one of the attributes in the measured line feature table.

5.0 NHD RAD INFORMATION CONTENT AND STRUCTURE

The NHD RAD will hold both the NHD and event table data for the EPA program system databases. These event tables will be related to the route systems in the NHD section of the database. The data content for each section is discussed below.

5.1 NHD

The logical design for the NHD RAD is based on the NHDinARC format with the spatial elements adjusted to conform to the ArcSDE data model (see Figure 2). The implementation of the NHDinARC in the NHD RAD is called the NHDinSDE (see Appendix B). All spatial information will be unprojected (geographic projection) to facilitate application access by eliminating projection conversion issues. Currently ArcView GIS Version 3.1 can reproject information but only if the source of the spatial information to be projected is geographic. Although ArcView GIS Version 3.2 has alleviated this condition, using the geographic projection simplifies coordinate reference scale and offset calculations as the extent becomes the whole world; ± 180 degrees for longitude and ± 90 degrees for latitude.

The NHD will be represented as 13 ArcSDE business tables (plus ancillary ArcSDE tables) and 8 Oracle tables. The business or spatially enabled tables will consist of 3 measured shapes, LINEARRCH, LINEDRAIN, and LINEARLM; 6 polygon shapes, POLYS, WB, AREARCH, AREALM, DUUDOM, and DUUPOLYS; 2 line shapes, ARCS and DUUARCS; and 2 point shapes, NODES and POINTS. The 8 Oracle tables will consist of FREL, RXP, DUU2FEA, SECDRAIN, FCODE, SECLM, SECRCH, and RFLOW.

There are three NHD metadata file types: CU, quad, and theme level. The theme level metadata is one file and both the CU and quad level metadata are one file per CU and one file per quad respectively. These files are system level text files that exist outside the NHD RAD.

5.2 Event Data

Event table information will be aggregated programmatically such that there are two event tables (point and linear), and a waterbody event layer corresponding to each program (e.g., 305(b), 303(d), and designated uses) for each state. The waterbody event layer will consist of waterbody shapes for each waterbody event. All three tables will consist of a common set of fields relating to the event and the reach indexed to, with the point event table adding P_MEAS and EOFFSET fields, and the linear event table adding F_MEAS, T_MEAS, and EOFFSET fields.

Event level metadata will be included as Oracle tables in the NHD RAD. Each event table and layer will have a corresponding event metadata table. Currently the structure for these tables are under revision.

6.0 CONCLUSION

The NHD RAD Physical Database Design Document will expand on this logical design and describe the database structure, database load, and data conversion processes in detail. Although the database design addresses event maintenance, the database does not address NHD maintenance which must be considered for later versions of the production database.

EPA Contract Number 68-C-99-226, Task Order 001

April 12, 2000

Appendix A

Definitions & Acronyms

AAT	Arc Attribute Table
ARC ArcSDE	The ArcInfo table that contains the feature geometry. A gateway to a multiuser commercial RDBMS, for example Oracle, Microsoft SOL Server Informity and DB2. AreSDE is an open high
	Microsoft SQL Server, Informix, and DB2. ArcSDE is an open, high- performance spatial data server that employs client/server architecture to perform efficient spatial operations and manage large, shared geographic
	data.
CU	Hydrologic Catalog Unit
DLG	Digital Line Graph
Designated Uses	Designated uses are the uses that water should support, such as drinking water supply, primary contact recreation (swimming), and aquatic life support. Each designated use has a unique set of water quality requirements or criteria that must be met for the use to be realized. States, Tribes, and other jurisdictions may designate an individual waterbody for multiple designated uses.
Envirofacts	A national information system that provides a single point of access to data extracted from seven major EPA databases.
EOFFSET	Event offset in any event table. Used to reduce the number of events overlapping when the events are mapped by setting the offsets of events to different values.
Event	The extent of the surface waters (reaches) encompassed by a single identifier in a program, for example, 303(d) listed waters.
EPA	Environmental Protection Agency
ESRI	Environmental Systems Research Institute
F MEAS	From measure in a linear event table
FOD	Feature Operational Database
GIS	Geographic Information Systems
Geodatabase	An object oriented database that is hosted inside an RDBMS. Object
	behavior is implemented using validation rules, relationships, and
	topological associations.
NHD	National Hydrography Dataset
NHDinARC	ArcInfo Data Model for NHD
NHDinSDE	ArcSDE Data Model for NHD
NHD RAD	NHD Reach Address Database
NHD RIT	NHD Reach Indexing Tool

EPA Contract Number 68-C-99-226, Task Order 001

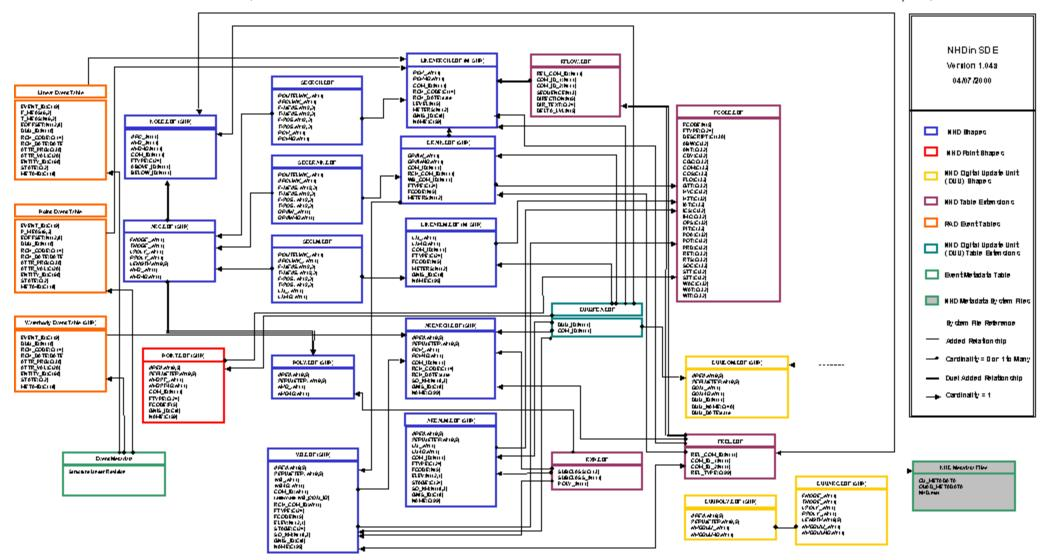
OW OWOW	Office of Water Office of Wetlands, Oceans, and Watersheds
P_MEAS	Point measure in a point event table
RAD RAT RCH_CODE RDBMS	Reach Address Database Route Attribute Table A numeric code that uniquely identifies a reach. This 14-digit code has 2 parts: the first 8 digits are the hydrologic unit code for the cataloging unit in which the reach is located; the last 6 digits are a sequentially ordered, arbitrarily assigned number. Relational Database Management System
RTP	Research Triangle Park
SDE SEC SQL	Spatial Database Engine Section Table Structured Query Language
T_MEAS TMDL	To measure in a linear event table Total Maximum Daily Load
USGS	United States Geological Survey
Versioning	A version is an alternative representation of the geodatabase that has an owner, a description, and a level of access (private, protected, and public).
WQSDB	Water Quality Standards Database
303(d)	Section 303(d) of the Clean Water Act requires states to identify waters that do not meet state water quality standards and develop Total Maximum Daily Load (TMDL) programs for these waters.
305(b)	Section 305(b) of the Clean Water Act requires that States and other jurisdictions submit a water quality report to EPA every two years. This report contains information about water quality conditions in rivers, lakes, estuaries, wetlands, coastal waters, the Great Lakes, and ground water.

Appendix B

NHD RAD Object Diagram

EPA Contract Number 68-C-99-226, Task Order 001

April 12, 2000



NHD RAD Object Diagram