GPS Tracking of Offenders

Considerations from the Local Law Enforcement Perspective



Kurt Smith
Redlands Police, East Valley COMPASS
NIJ MAPS March 30, 2007

Start with No Assumptions

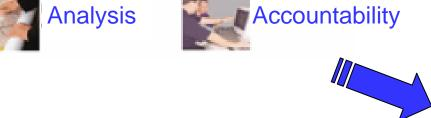
GPS never stands alone...





➤ Active vs. Passive

➤ Correlating GPS and Crime



Web-based

Map Services

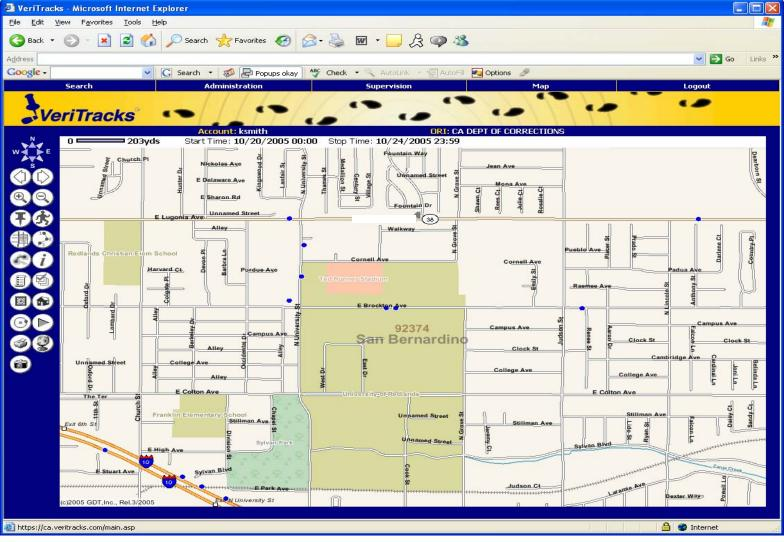
GIS is the Foundation



STOP, LLC VeriTracks

A Practical Example of Monitoring

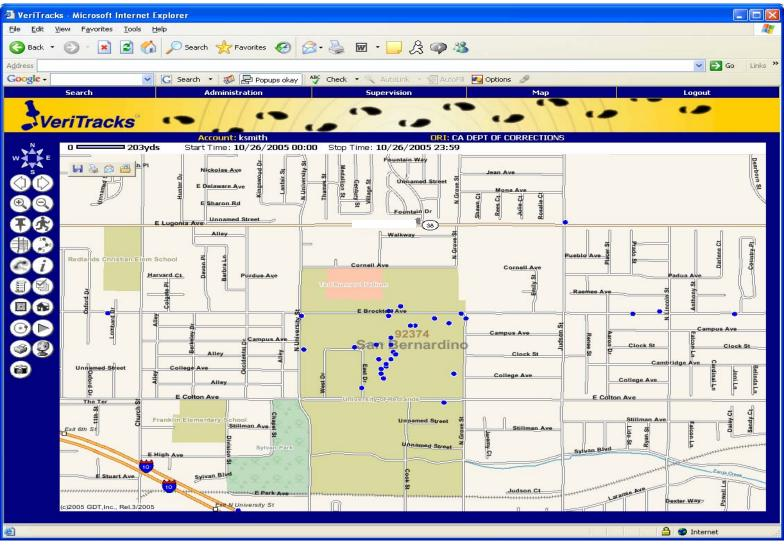
More than just dots on a map...





A Practical Example of Monitoring

Right Technology, Right Procedures, Right Time





A Practical Example of Monitoring

Technology + Teamwork = a Safer Community



Parole Agent

Priorities

Collaboration

+

GPS System

Access

Right Offender

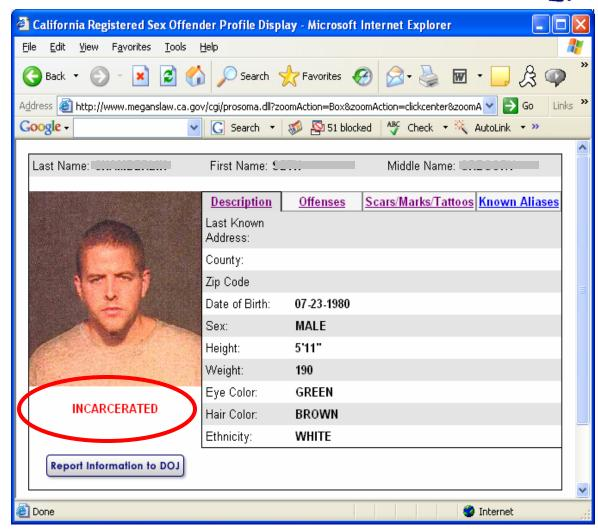
+

Crime Analysts

Diligence and Data

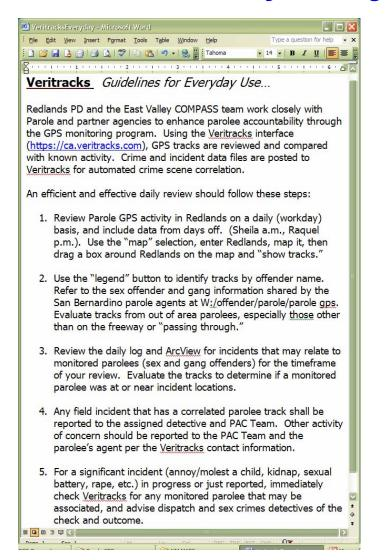
Context

ACCOUNTABILITY



GPS in Your Jurisdiction?

Lesson One: If you've got it, use it!





- ➤ Who and how? Decide now!
- >Access the system every day.
- >Consider:

Crimes in Progress "Routine" Activity Hiding in Sight

Consider the DATA!!!
Integrate, Automate, and...

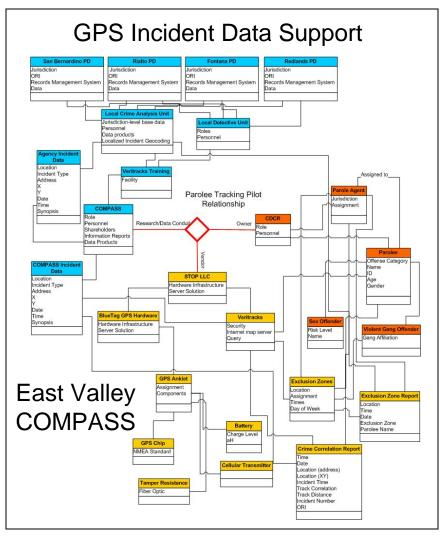
...Cooperate? <u>Collaborate!</u>

Lesson Two: There is no free lunch...



- Crime Scene Correlation:
 Crime, Incidents and...
 Common Structure
 Common Language
- Capacity to Give and Receive:
 Can you say yes?
 GIS software and skills

Can GPS monitoring and agency collaboration compel data sharing???



Data – Yours, Mine and Ours Lesson Three: Context is the Key



- ➤ Parole Agent knows the parolee and potential
- ► Local Agency personnel know their own turf
- ➤ GPS data provides parolee location/time/status
- >GIS Where would we be without it?

The First Questions are Spatial:

What does "normal" look like?

If a pattern changes, how will I know? Where is time spent in our town?

GPS Data and You. What now?

RAMap - Reentry Accountability Mapping



GIS + GPS puts Crime and Criminals in a **Community Context**

■ ■ ■ 日 ○ 日 〒 ※ 単 | 000 g 田 日 日 | Ax Az Ax 号 | Editog ▼ | ト | タ ▼ | Torget | □

■ 添 No Special Adjustment ▼ トイク ○ 田田 押 田 手 学

10 - B / U A - 3 - 4 - -

6804098 63 1849547 73 Hoko

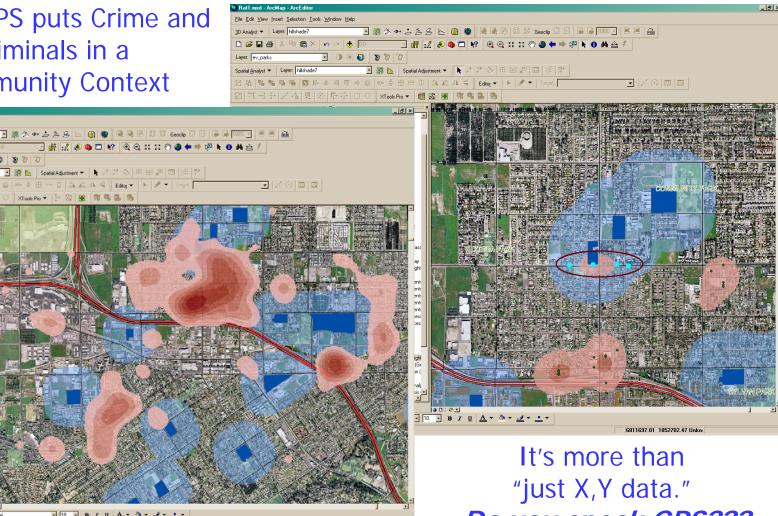
2] 미국 + | 조심 및 총 | 토루 | □ ○ | XTook Pro ▼ | 를 잃 | 등 | 등 등 등 |

0.000000000 - 0.1081 0.1082 - 0.5000 3.001 - 4.600 ☐ SF2blocks 2005Paroleejoir □ 0 - 2 3-6 7 · 18 19 · 59

□ 010906leads □ ParoleGPS □ I 62005 ⊕ ☐ fi 2006 sexegistrants_hotlink

■ Density of 010906leads

> □ 0 · 0.000001811 0.000001811 - 0.000003622 0.000003622 - 0.000005433



Do you speak GPS???

It's a Partnership, Respect the Parts Lesson Four: Respect Parole's Priorities



- ➤ Parole Agent's Priority Comes First
- ➤ Different Organizations, Different Perspectives
- ➤ Communicate Activity by Standards:
 None/Reasonable/Probable in Context

No action without notification:

Yeah, it's about data, but IT WILL ALWAYS BE A PEOPLE BUSINESS!

Guess what? It's not coming...

Lesson Five: It's HERE!!!



- ➤ Sex Offender Monitoring is not a coincidence
- ➤ Public Expectations are higher than you think: Global issue for Criminal Justice People believe what they see on TV
- ➤ It's Friday... Must be some more LEGISLATION!

 Research will save us from the gap.

 Again, can GPS compel data sharing?

What does the future hold?

"GPS" Monitoring Will Grow...
The burden will shift to Local Agencies...
Research with GPS data will explode...

GPS Tracking of Offenders

Considerations from the Local Law Enforcement Perspective



Kurt Smith
Redlands Police, East Valley COMPASS
NIJ MAPS March 30, 2007