

9th Crime Mapping Research Conference

Mapping the Economic & Social Cost of Crime:

- area based analysis of the cost of crime.

Andrew Brumwell

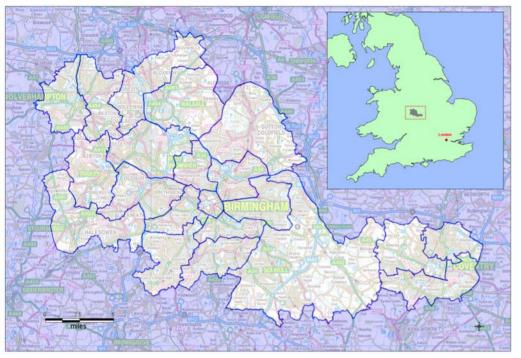
Geo-spatial Intelligence Analyst

Force Intelligence, West Midlands Police, UK



GIS &Crime Mapping





Policing:

- 21 Operational Command Units (OCUs) -responsible for policing 24/7
 - 8,200 Police officers
 - 4,000 Police staff
 - 1,000 special constables
 - 500 PCSOs
- 275,000 recorded crimes per year

West Midlands Police Second largest police force in the UK

3 major cities

- Birmingham
- Coventry
- Wolverhampton
- & 4 other urban authorities

Demographic:

- 350 square miles (30 by 20 miles)
- resident population 2.5 million
- very diverse population



Why map the economic & social cost....?

•Traditionally looked at numbers (KPI)

•May prioritize certain crime types – sometimes arbitrary

•Not weighted crimes or looked at full severity, IMPACT or HARM to society

- •Restricted our ability to analyse crime and its consequences
- •Measure overall cost to victim, business, taxpayer and society

•Increase awareness of full cost to society

•Allows assessment of the relative seriousness of different types of crimes



Previous research

"The Economic and Social Cost of Crime 2000"

Home Office Research Study 217

Sam Brand and Richard Price (2000)

"The Economic and Social Cost of Crime against Individuals and households 2003/04"

Home Office Online Report 30/05

Richard Dubourg & Joe Hamed (2005)

"The Economic Cost of Fire, Estimates for 2004"

ODPM (2006)



9th Crime Mapping Research Conference

Previous research

Most costly crimes were those with large emotional and physical impact

•Homicide	£1.5 million
•Wounding	£21,400

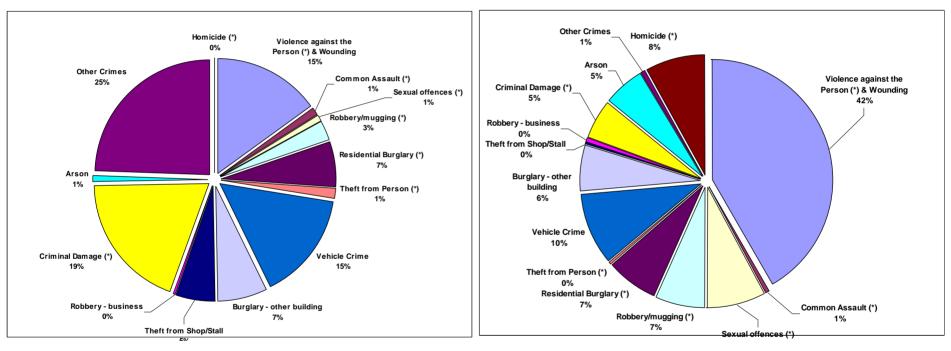
- •Robbery £ 7,300
- •Sexual offences £31,000



Comparison of volume and cost of crime by type, 2005/06

Volume

Cost



VATP & wounding:	15% of volume,	42% cost
Residential Burglary	7% of volume,	7% cost
Sexual offences:	1% of volume,	8% cost



Methodology: all you have to do is.....

3 years of crimes (2003/04 to 2005/06)

900,000 recorded crimes

•Assign cost by crime type

•Add cost of arson according to type (not easy !). e.g. vehicle arson - car parked at a school

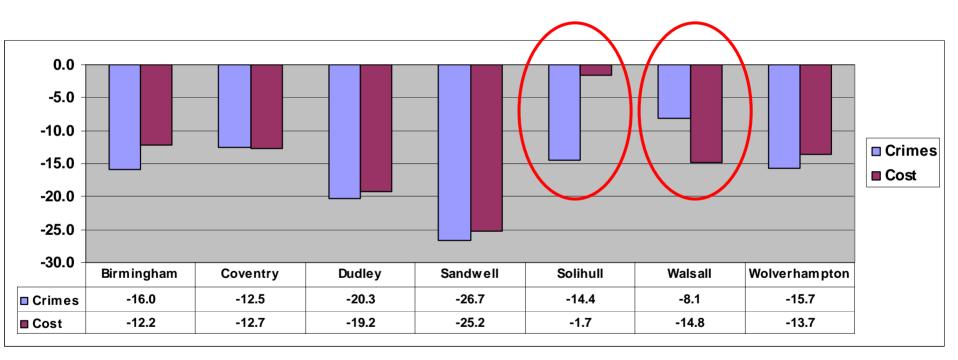


•Point in polygon search of the crime/victim location into areas of interest e.g. neighbourhoods or census areas

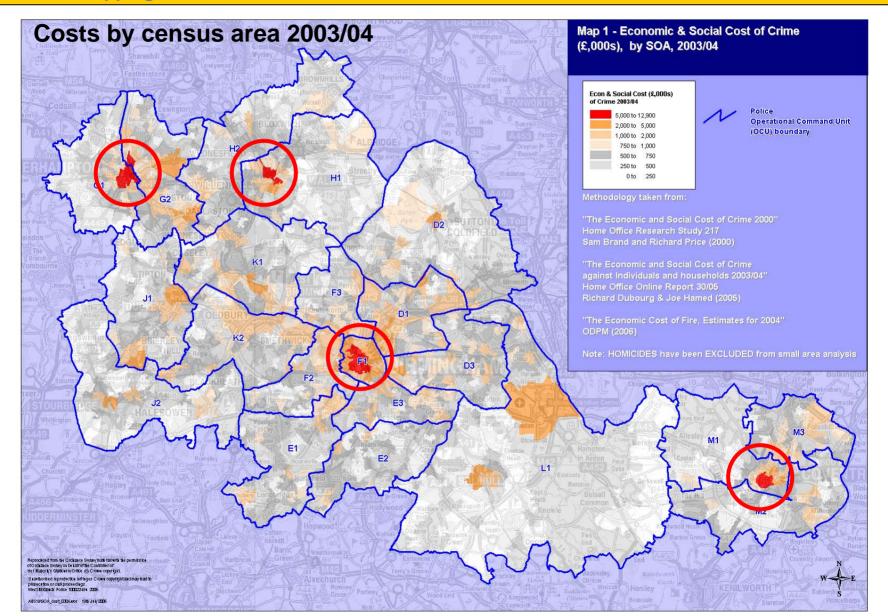
•Aggregate by area, sum up all the costs



Change in Number & Cost of Crime by CSP, 2003/04 to 2005/06

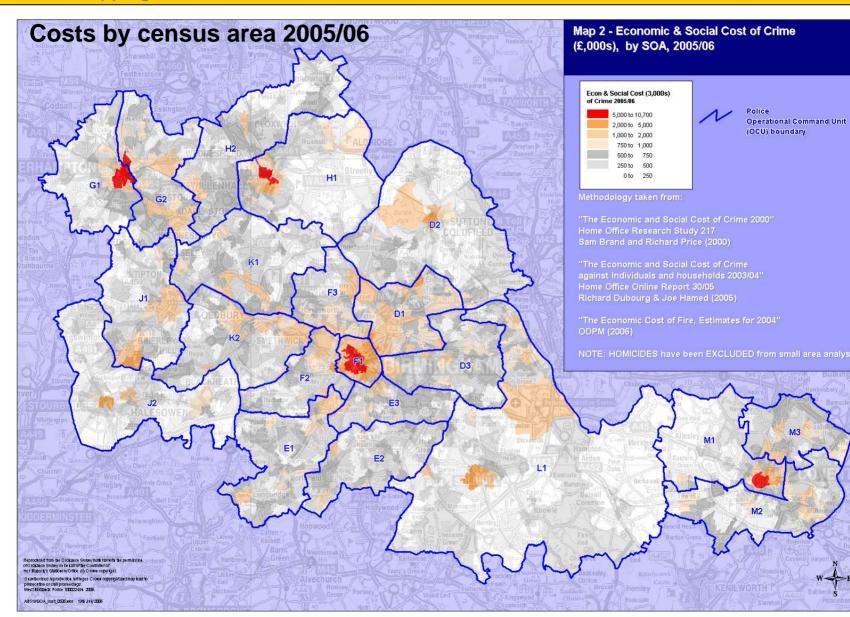




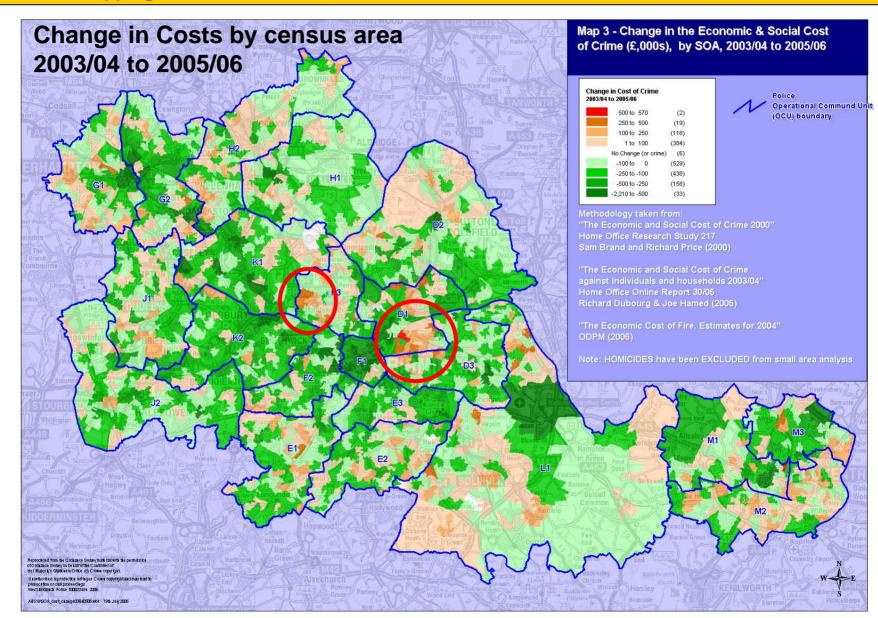




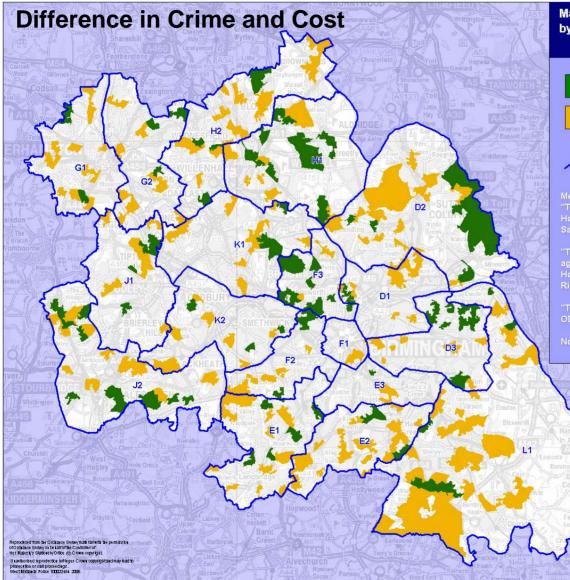
M3

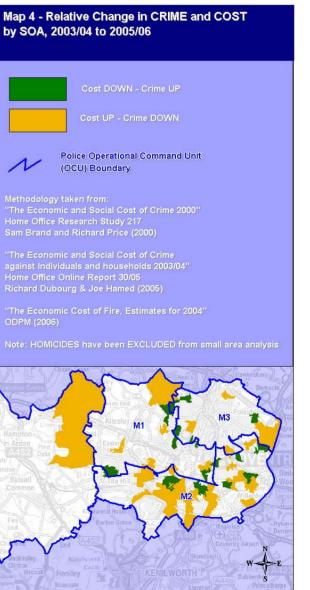








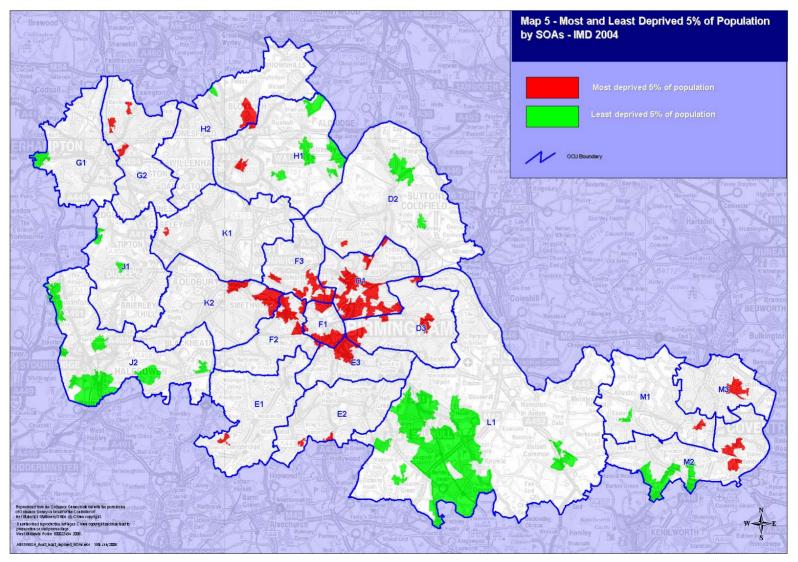




ABS19/SOA_cost_orime_up_down.wor 19th July 2005



Most & Least Deprived Areas of the Force (approx 125,000 residents each)



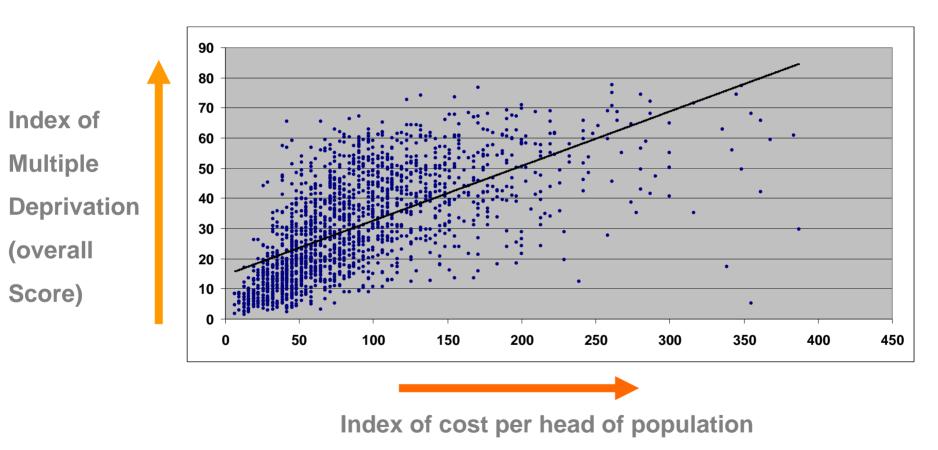


Costs (per head) by Level of Deprivation,





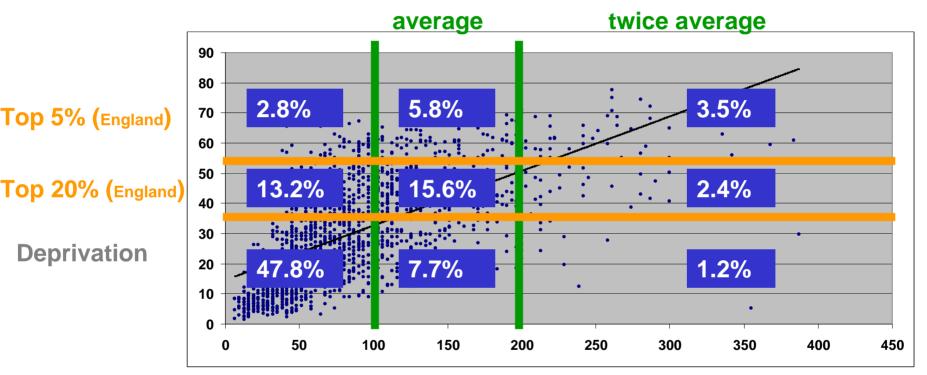
Costs (per head) & Levels of Deprivation (IMD2004)



(100 = Force average of £310)



Costs (per head) & Levels of Deprivation (IMD2004)



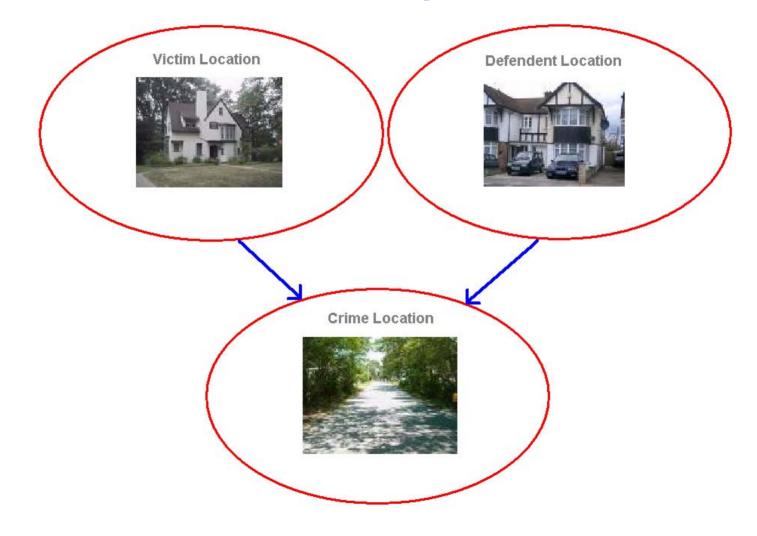
Index of cost per head of population

(100 = Force average of £310)

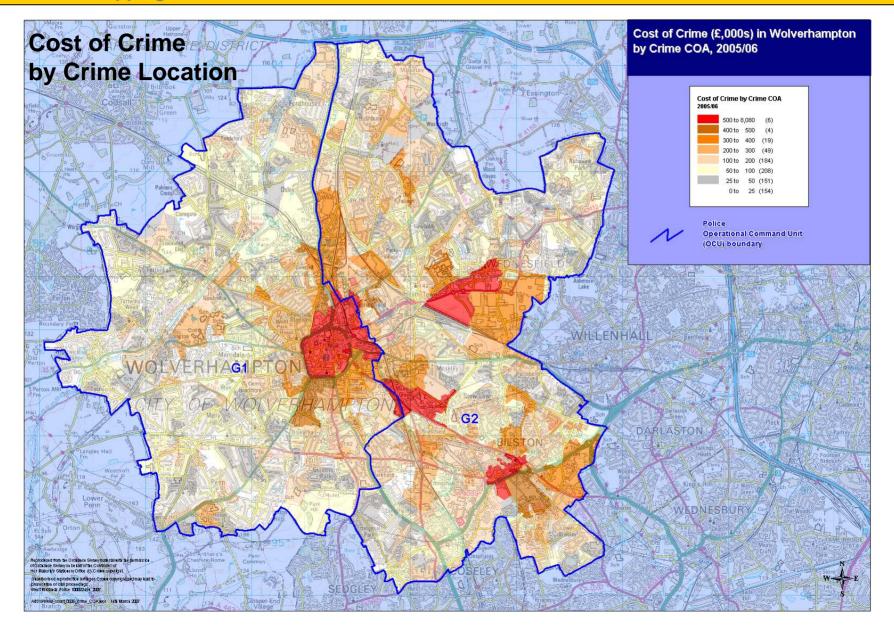


9th Crime Mapping Research Conference

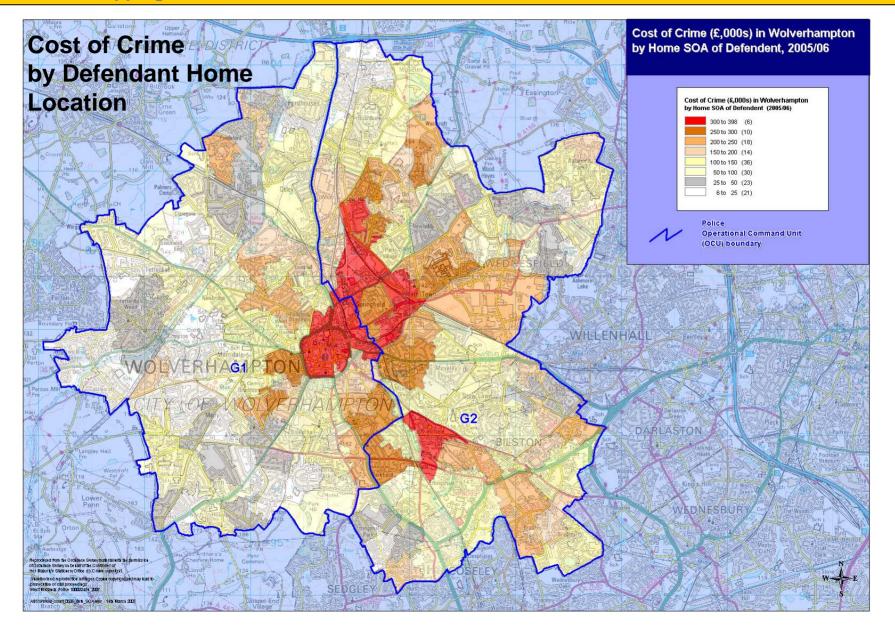
At which location is the "impact" felt?



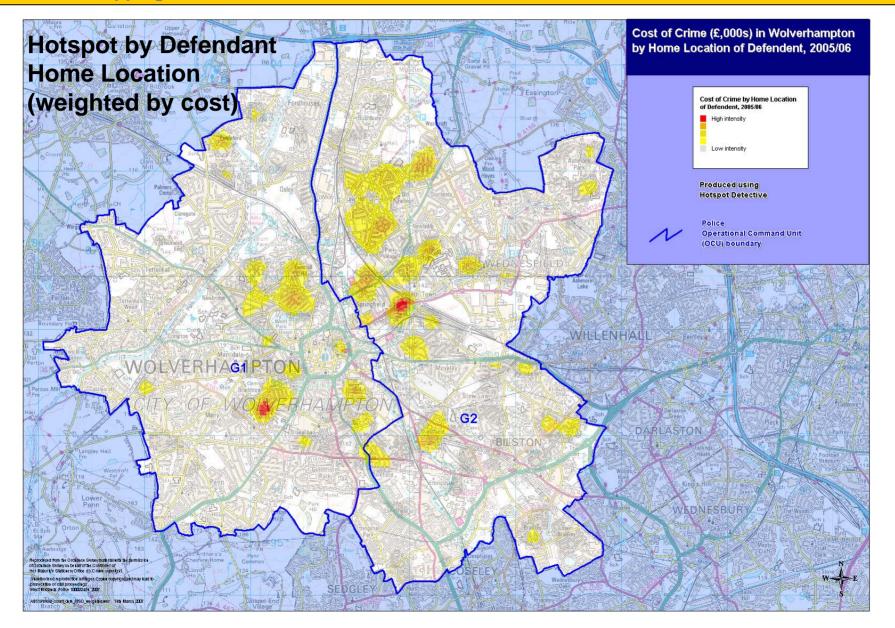




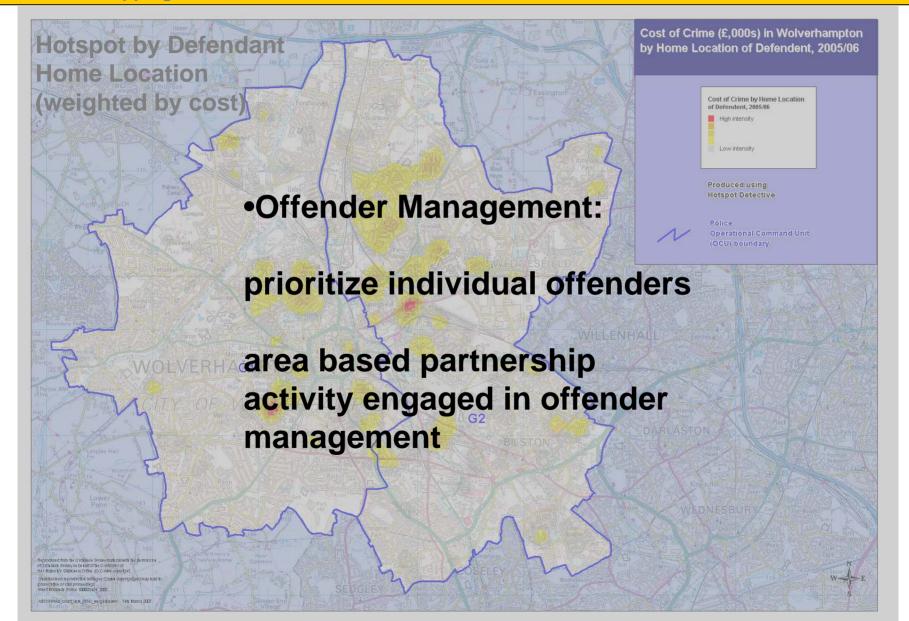














Partnership Activity – a cynic's view



"A coming together of organisations that in reality have a barely concealed contempt for each other, apparently united in pursuit a superficially considered and ill defined purpose; with the real aim of securing resources of themselves".



Engaging Partnership Activity

```
Anticipation of crime (2%)
```

•Defensive Expenditure & Insurance

Consequence of crime (78%)

•Physical and emotional impact (50%)

•Value of property stolen/damage/destroyed (10%)

•Victim services (<1%)

Lost output (12%)

•Health costs (6%)

In response to crime (20%)

•CJ system

Percentages for crimes against the individual & household (2003)

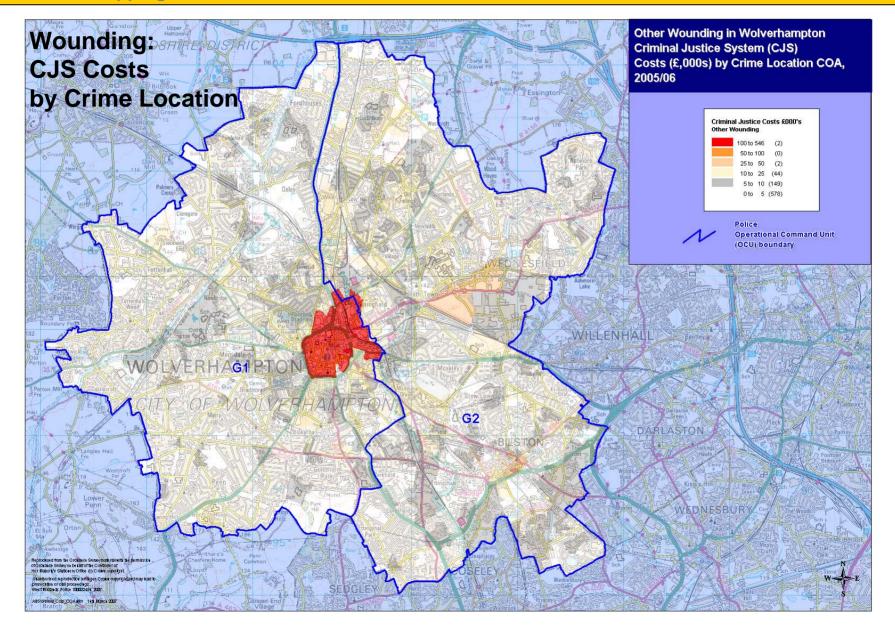


Engaging Partnership Activity

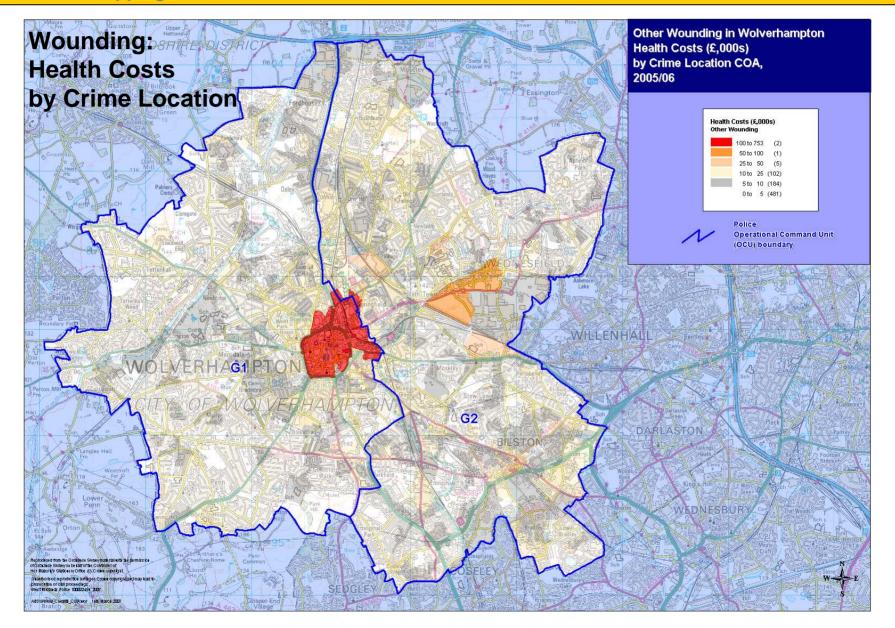
"Other	wounding	" costs :
--------	----------	-----------

Criminal Justice System (CJS)	£ 1,000
Health Services	£ 1,300
Lost Output	£ 1,200
Physical & Emotional Impact	£ 4,600
Total Cost	£ 8,100

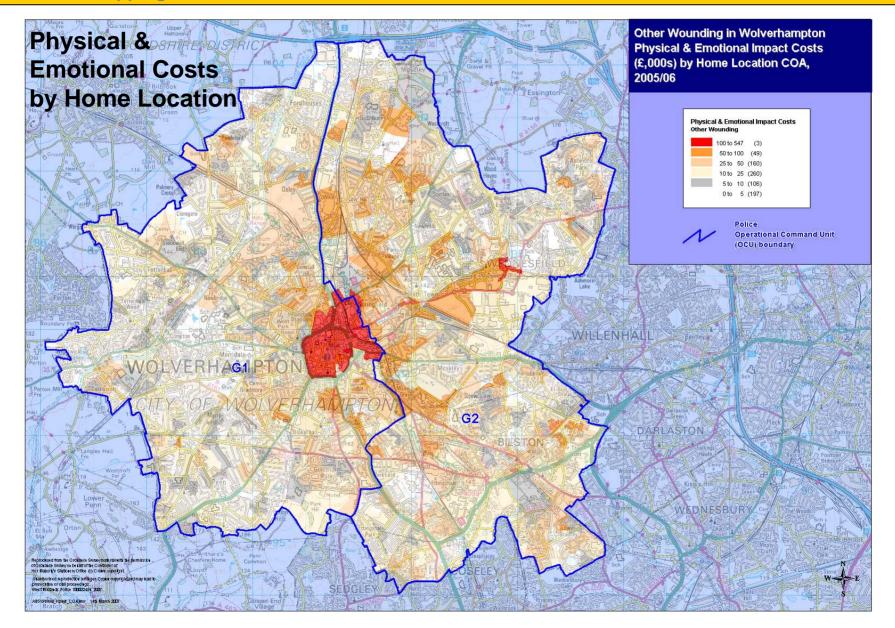




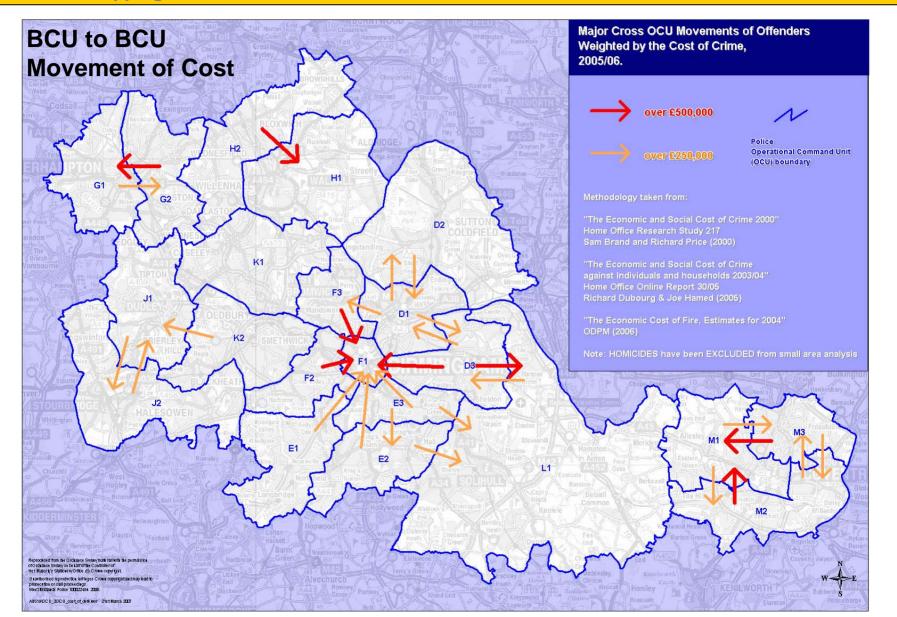


















Using ACORN[©] Geo-demographics

ACORN Lifestyle data

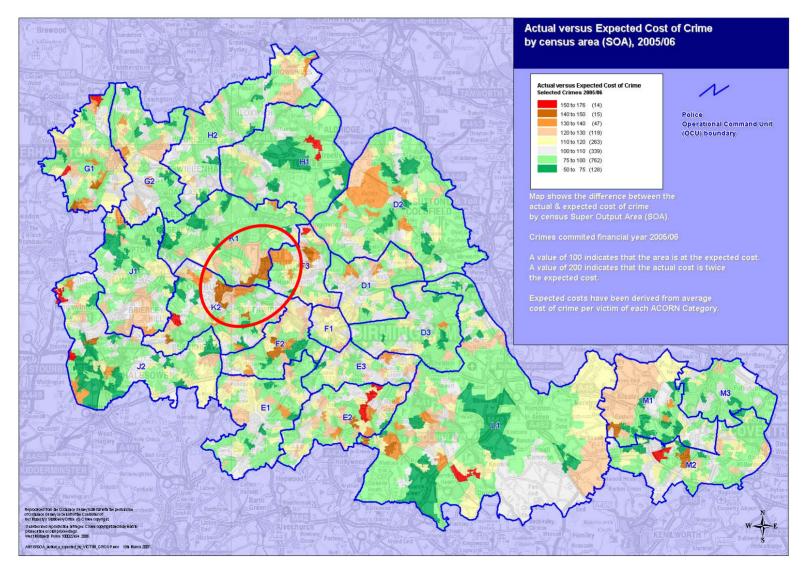
•6 categories

•57 types

- Postcode data 15-20 houses
 - Wealthy achievers to Hard Pressed
- •17 groups Wealthy executives to Inner City adversity
 - wealthy working families to single parents local authority housing
- 1) Calculate average cost per victim for each 17 ACORN Groups
- 2) Count number of victims in each census area and apply the average = expected
- 3) Calculate the actual point in polygon search based on victim home location.
- 4) Compare actual v's expected



Actual v Expected Cost of Crime by Victim Home Location





Benefits of mapping crime

•Basis for setting priorities and allocating resources

•Justification for resources spent

•Allow meaningful comparisons of costs and benefits offered by alternative crime reduction measures

•Appraisal – value likely to benefit from a policy/action weighed against likely cost

•Policy evaluation – size and benefit accrued from a policy / intervention – i.e. assess the cost effectiveness

•Engage other agencies & partners



Thank you for listening.....

Andrew Brumwell Geo-spatial Intelligence Analyst West Midlands Police +44 (0)845 113 5000 x7800 2653 a.brumwell@west-midlands.pnn.police.uk



GIS & Crime Mapping



Costs – Individuals & Households (2003)

Violence against the person	£10,400
Homicide	£1.5 million
Serious wounding	£21,400
Less Serious Wounding	£8,000
Sexual offences	£31,000
Common assault	£1,400
Robbery	£7,300
BDH	£3,300
Theft from person	£634
Theft of vehicle	£4,100
Theft from vehicle	£858
Attempted vehicle theft	£510
Criminal damage	£870



Costs – Commercial & public sector (2000)

Burglary (BOB)	£2,700
Theft from Shop & Stall	£100
Theft of Commercial Vehicle	£9,700
Theft from Commercial vehicle	£700
Robbery & till snatch	£5,000
Criminal Damage	£890



9th Crime Mapping Research Conference

Costs – ARSON (2004)

Public sector (e.g. schools)	£41,400
Commercial	£45,000
Vehicle	£5,600
Domestic Property	£26,200