Crime mapping in Belo Horzionte

Renato Assunção e Bráulio Silva CRISP - Centro de Estudos de Criminalidade e Segurança Pública

UFMG - Universidade Federal de Minas Gerais

Belo Horizonte, Brazil

Image © 2007 NASA 2007 Europa Technologies Image © 2007 TerraMetrics

Pointer 19°55'12.00" S 43°56'23.99" W

Streaming |||||||| 100%

™Google™

Eye alt 4126.09 mi

Belo Horizonte, Brazil Belo Horizonte, Brazil

São Paulo, Brazilo São Paulo, Brazil

Santiago, Chile

Buenos^AAires, Argentina

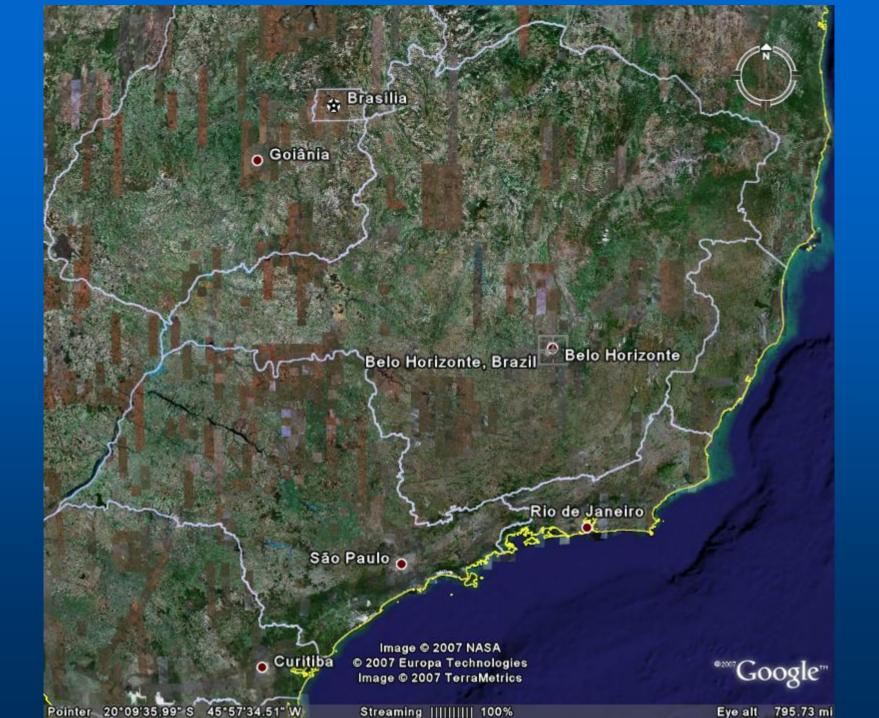
Image © 2007 NASA © 2007 Europa Technologies Image © 2007 TerraMetrics

Streaming |||||||| 100%




Eye alt 2958.38 mi

Pointer 19°27'21.22" S 51°01'53.19" W















Luxemburgo

10 88

1.14

14

125/

Cidade Jardim

H

and the second



100 1. . 11 11月1日 1.1 Aglomerado da Serra

Morro das Pedras

10

10.

10

10. OK

100.0

1000

Morro das Pedras

-

BECO SOCIAL

Ch



Pointer 19°54'09.25" S 43°56'52.90" W elev 2878 ft Streaming ||||||||| 100%

Eye alt 6124 ft

Morro do Papagaio

Image © 2007 DigitalGlobe

Pointer 19°57'12.28" S 43°56'29.38" W elev 3371 ft Streaming ||||||||| 100%



Eye alt 20082 ft



Image © 2007 DigitalGlobe

Pointer 19°57'12.28" S 43°56'29.38" W elev 3373 ft Streaming ||||||||| 100%

Eye alt 6984 ft

Worst case: Morro das Pedras

- More than 25 thousand residents
- 24% of the families have TOTAL income below minimum wage
- 41% of labor force was unemployed. Most engage in informal activities: washing cars or sellings goods in the streets, carrying out small repair services, etc.

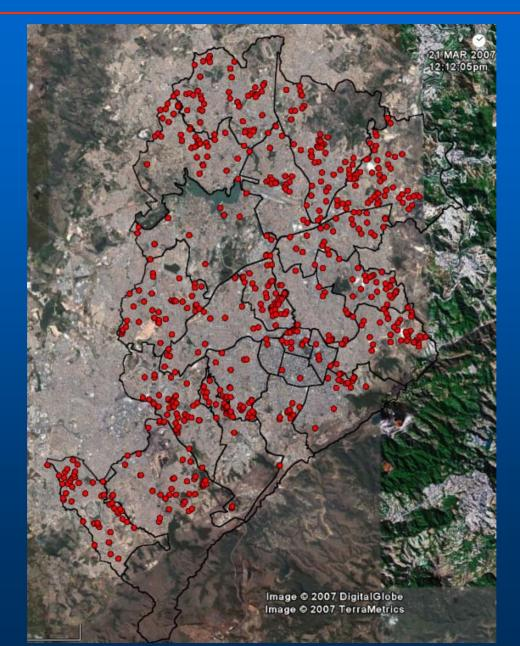
• 10% had no regular income

Police Districts



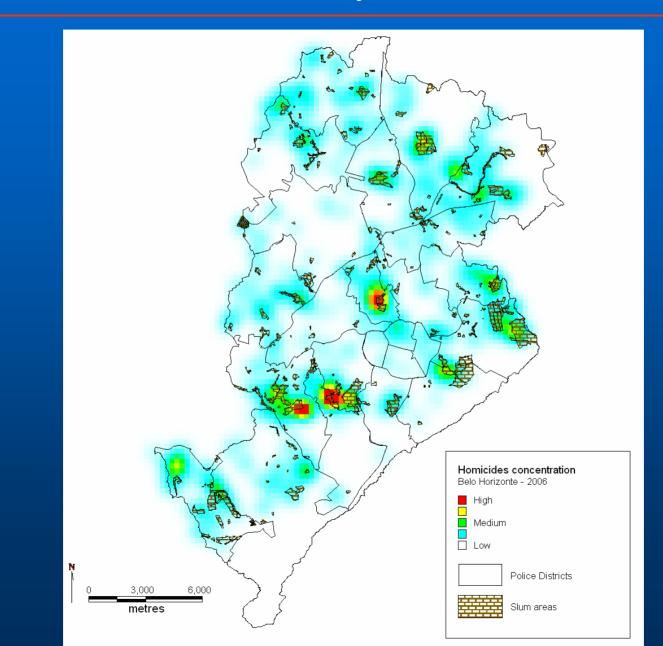
There are about 5,600 police officers divided into 24 police districts.

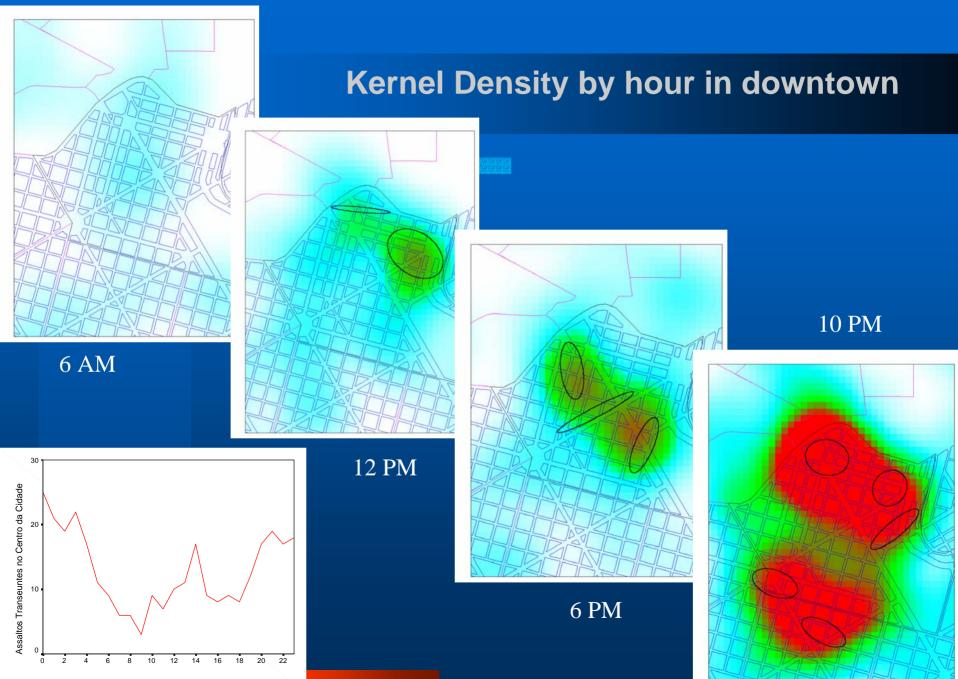
Homicides in 2006



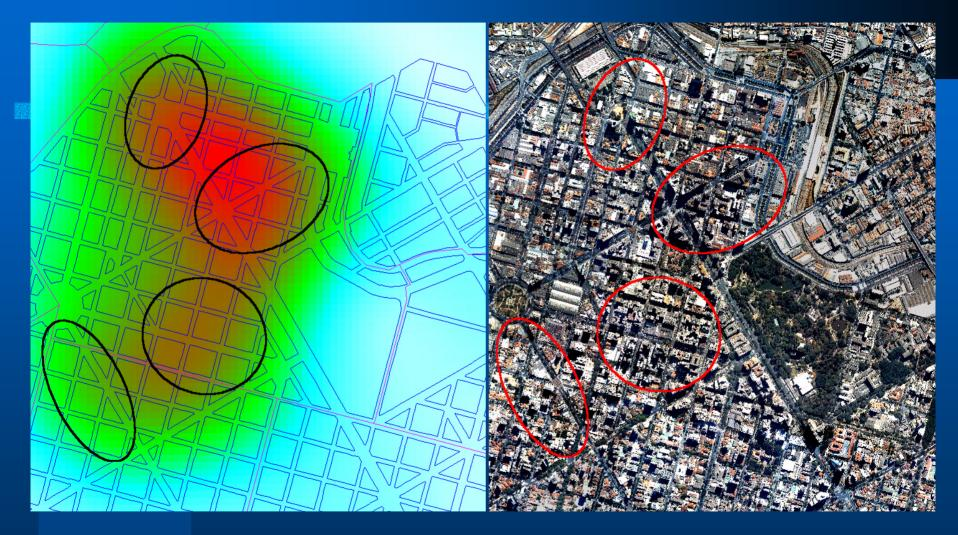
Spatial distribution of 2006 homicides (approx 1000)

Kernel Density of Homicides





HORA



Belo Horizonte in a nutshell

- Belo Horizonte has 2.4 million inhabitants and about 700 thousand households.
- It ranks among the 5 largest Brazilian cities
- Its labor force is concentrated in services and industrial jobs
- Starting in 1960, population increased quickly due to rural migration but it stabilized in 1990

Policing With Results

- Increase in violent crime pressed Police for improvement.
- Starting in 1999, a new program, Policing with Results, was introduced.
- Help from CRISP, an academic center affiliated with the Universidade Federal de Minas Gerais.
- Main objective: Results matter, and area
 ^{5/6}COmmanders are evaluated accordingly ²⁴

Peculiarities of Belo Horizonte

- Unique experience in Latin America: collaboration between university and police!
- CRISP received an initial grant from FORD Foundation which was crucial.
- We took policemen to New York to watch the COMPSTAT in NY
- We gave several training courses in crime mapping and statistics to police force

CRISP: training and policy studies

- More than 400 police officers trained on CRIMESTAT, SPSS, and GIS software
- Academic studies: victimization surveys, school violence, etc.
- Design of public safety policies for the state-level government

Two successful experiences

FICA VIVO Program: "Stay alive program"

- Reduce homicides in high risk areas
- Data-based diagnostic (maps, graphs, stats, etc)
- Prevention: identify community leaders; activities involving sports, recreation (music, dance, arts, etc) for children under 14 years old.

- GEPAR: special police force to deal with drug sellers, and other criminals from these ^{5/6/2007} areas.

Two successful experiences

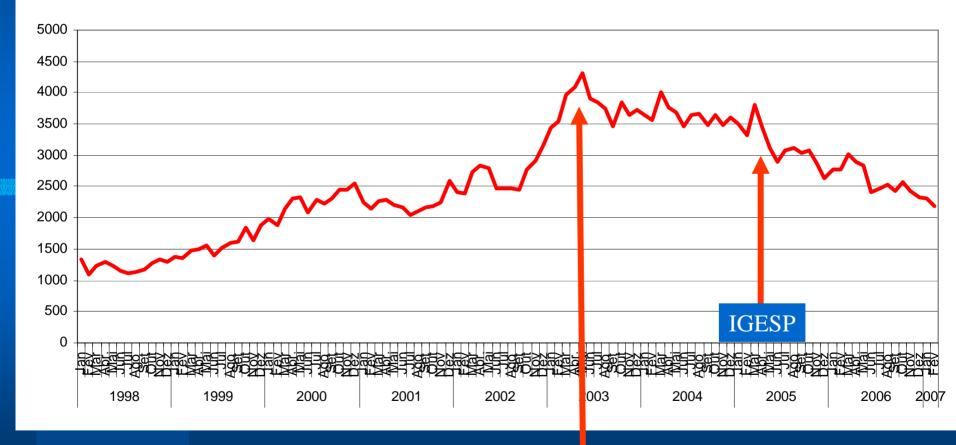
- IGESP inspired by COMPSTAT
- Divide the city into 24 geographical regions
- In each region, monthly meetings
- Integrate the several different police agencies and public agencies (municipality, health agency, justice system, etc.)
- Evidence-based
- Accountability



5/6/2007

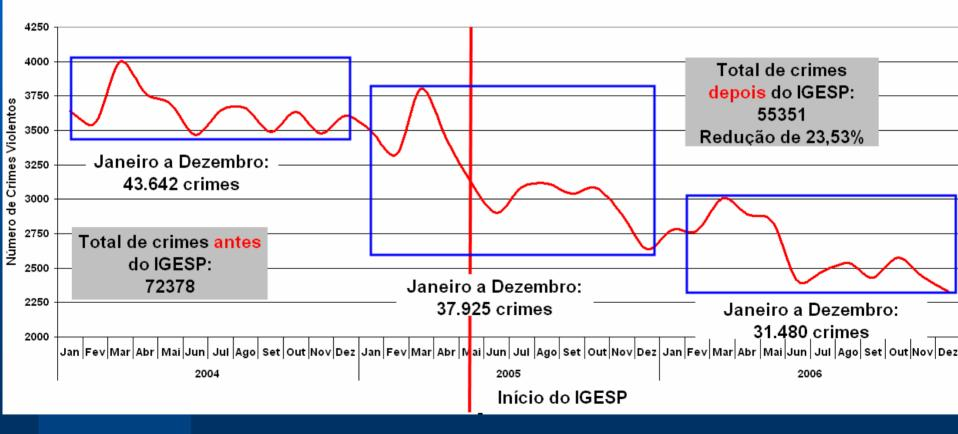


Evolução Mensal dos Crimes Violentos Belo Horizonte - Janeiro de 1998 a Fevereiro de 2007

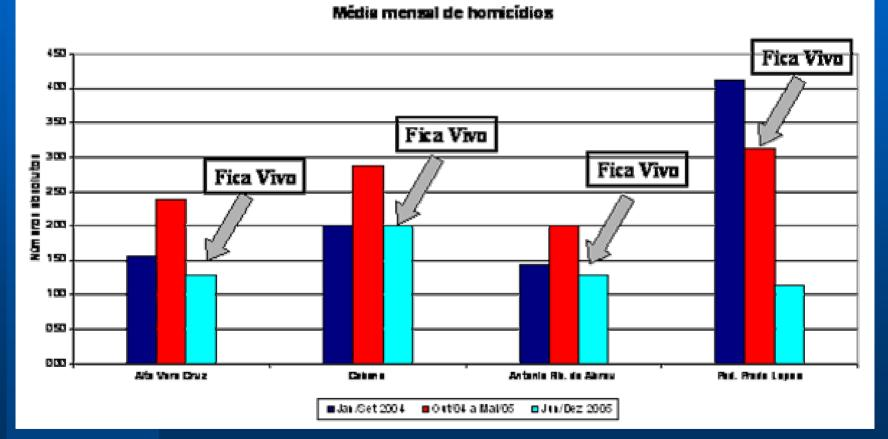


Top Police Officers Change Beginning of data use by police

Evolução Mensal dos Crimes Violentos Belo Horizonte - Janeiro de 2004 a Dezembro de 2006



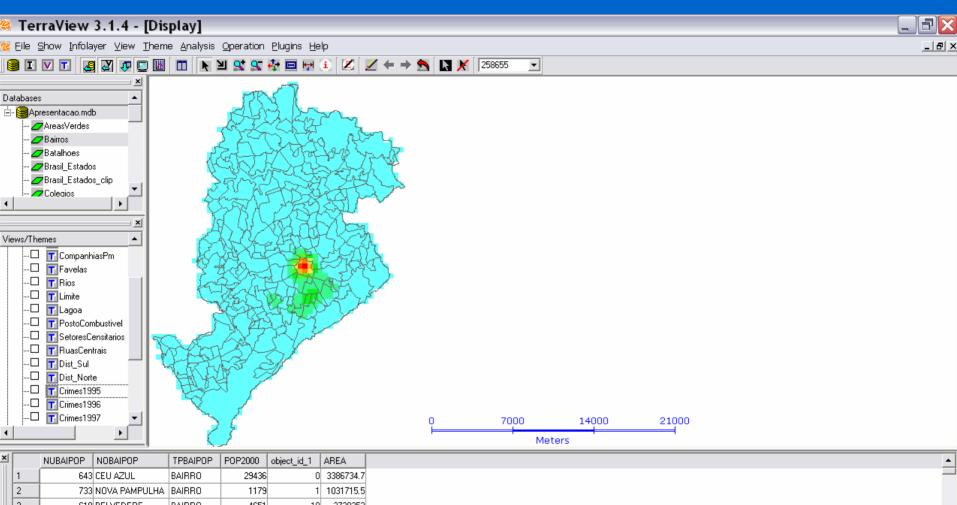
Monthly Average Number of Homicides



TERRAVIEW

A free and open source GIS
Developed in Brazil by INPE in collaboration with several universities.

 Several spatial statistics features integrated in a single environment



-

	3	618	BELVEDERE	BAIRRO	4651	10	2729252
	4	792	SAO PEDRO	BAIRRO	5690	100	475052
	5	637	CARMO	BAIRRO	4285	101	312282.8
	6	607	ANCHIETA	BAIRRO	12844	102	713792.7
	7	657	CRUZEIRO	BAIRRO	8455	103	523649.8

Long: -34:22:7.21 Lat: -82:38:51.60 x:651047.79 y:808900.22