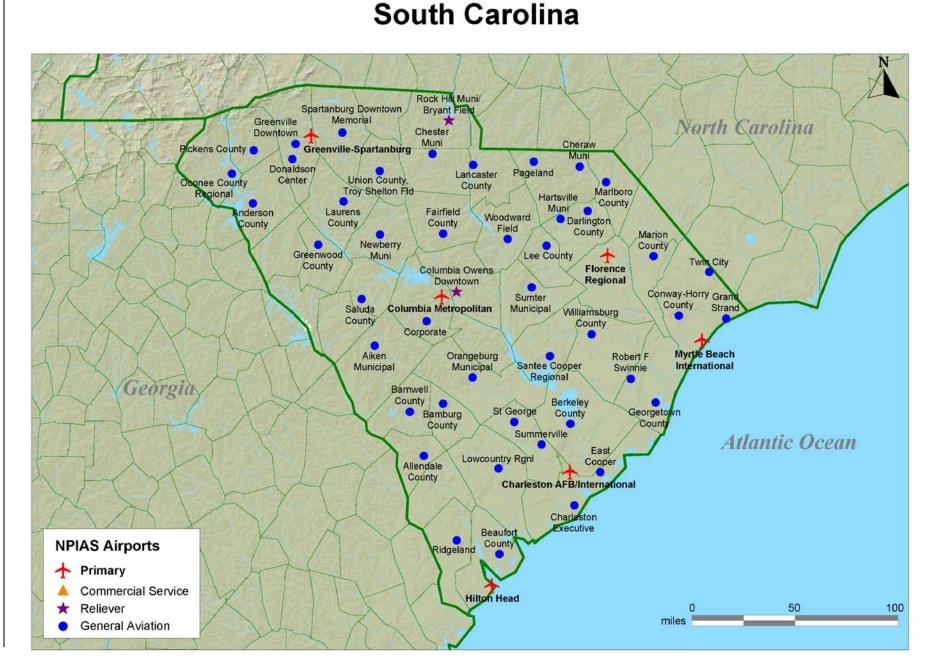
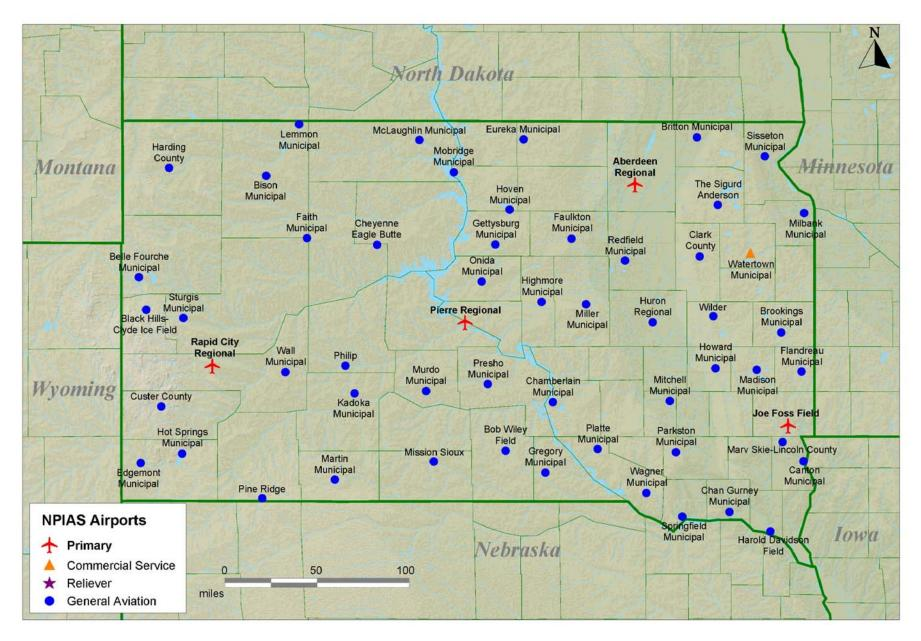
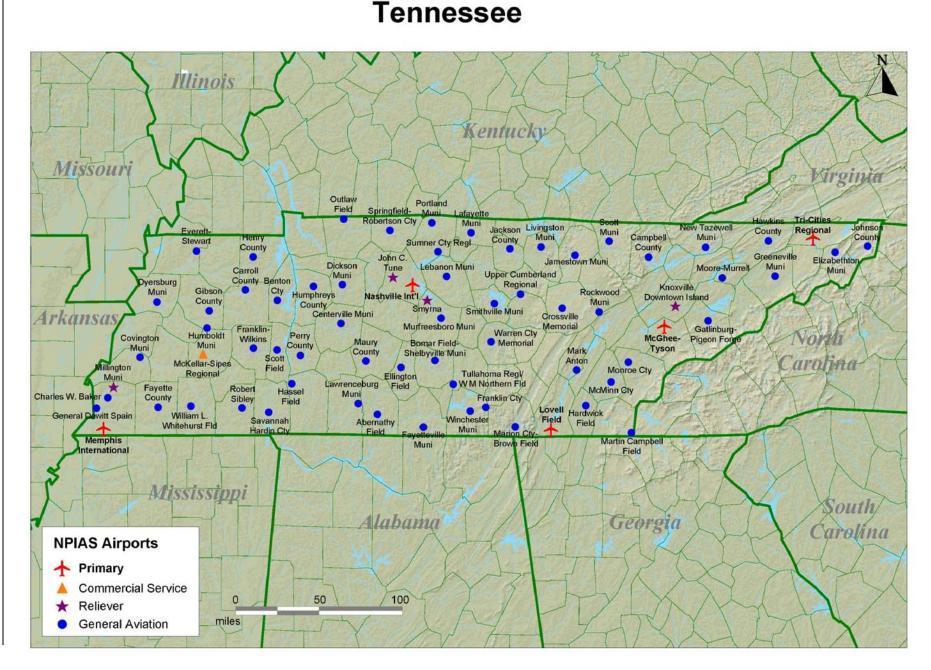
#### **Rhode Island**



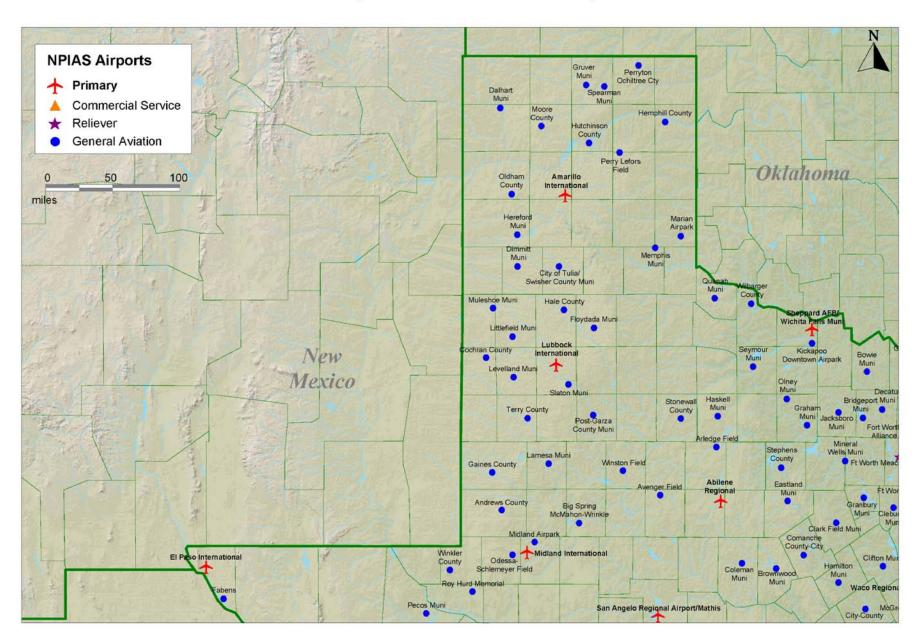


#### South Dakota

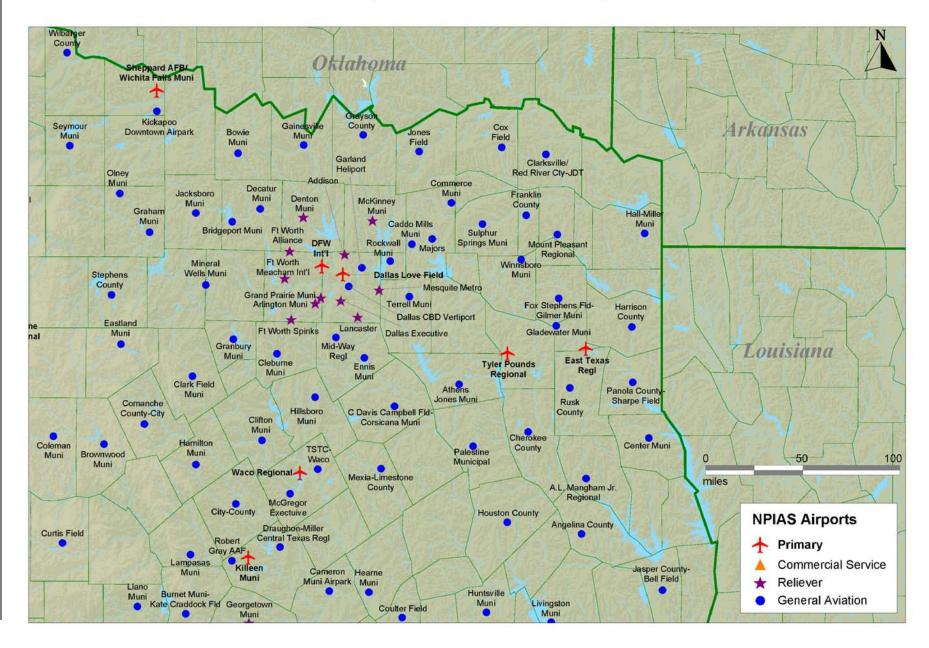




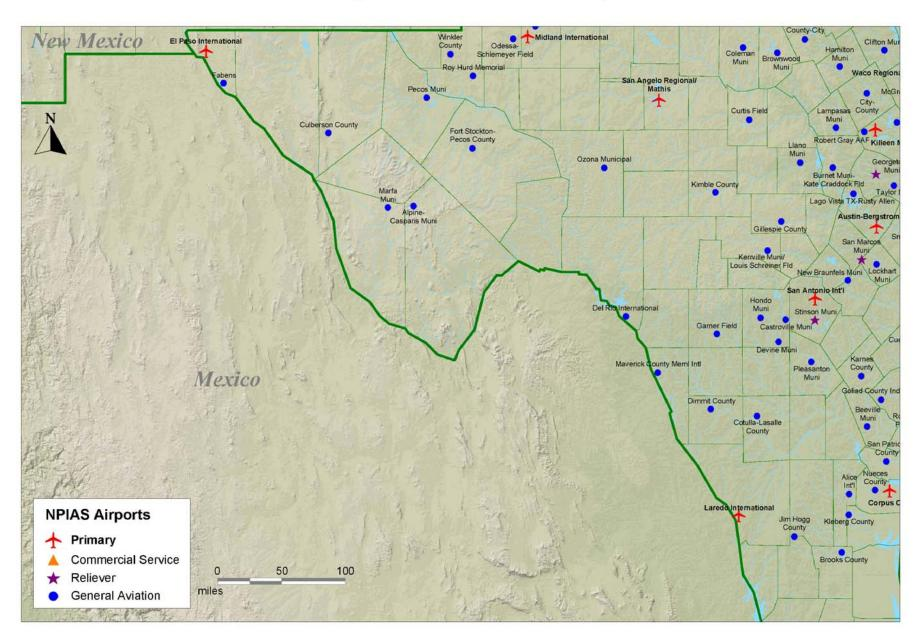
## **Texas (North/Northwest)**



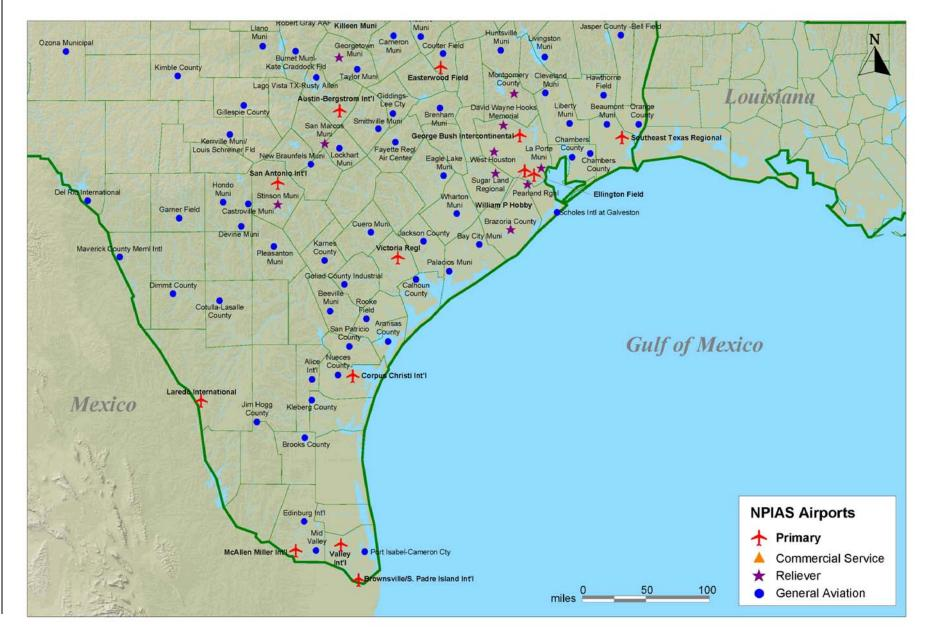
## **Texas (North/Northeast)**

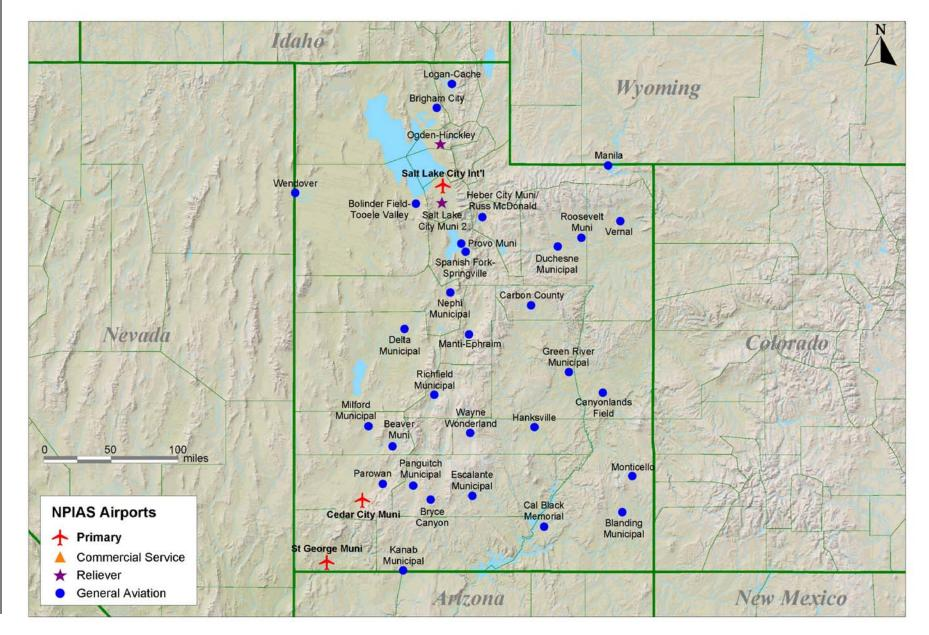


# **Texas (South/Southwest)**



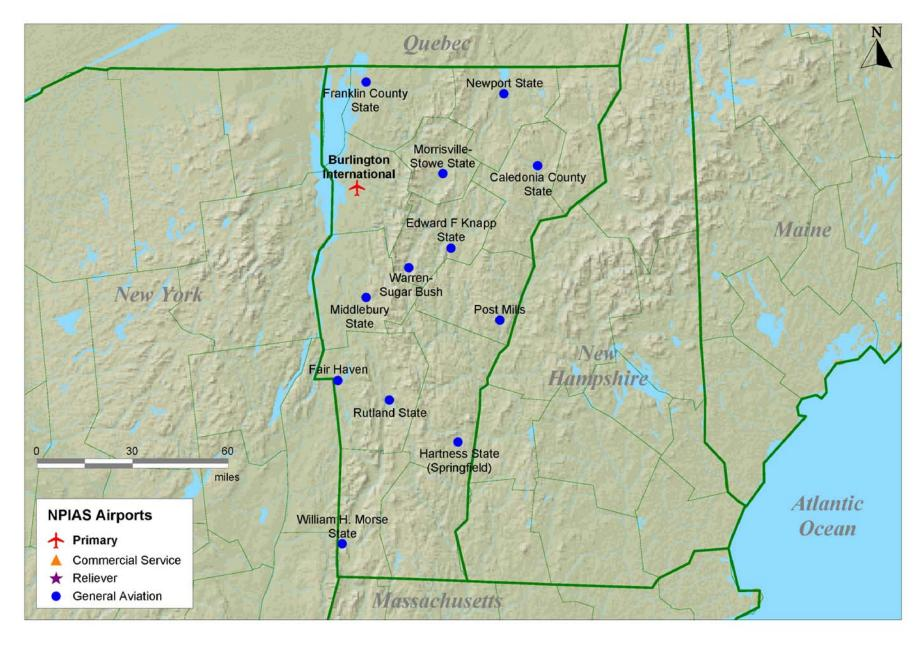
**Texas (South/Southeast)** 



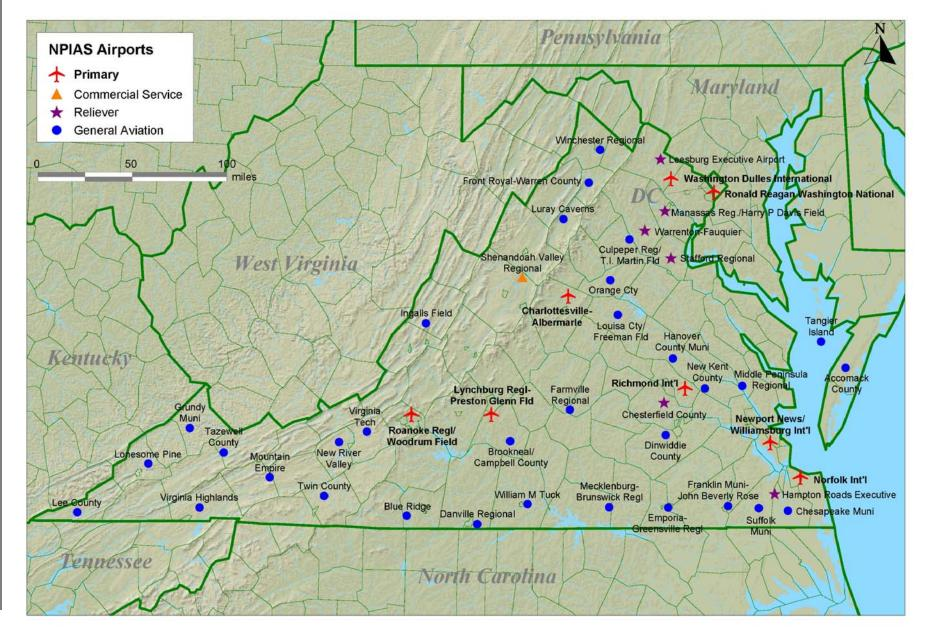


#### Utah

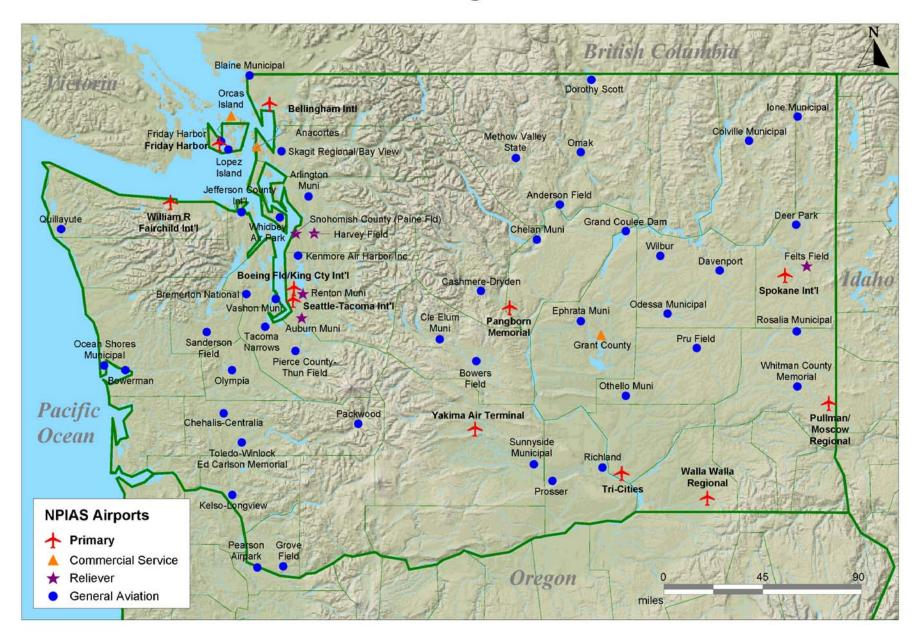
## Vermont



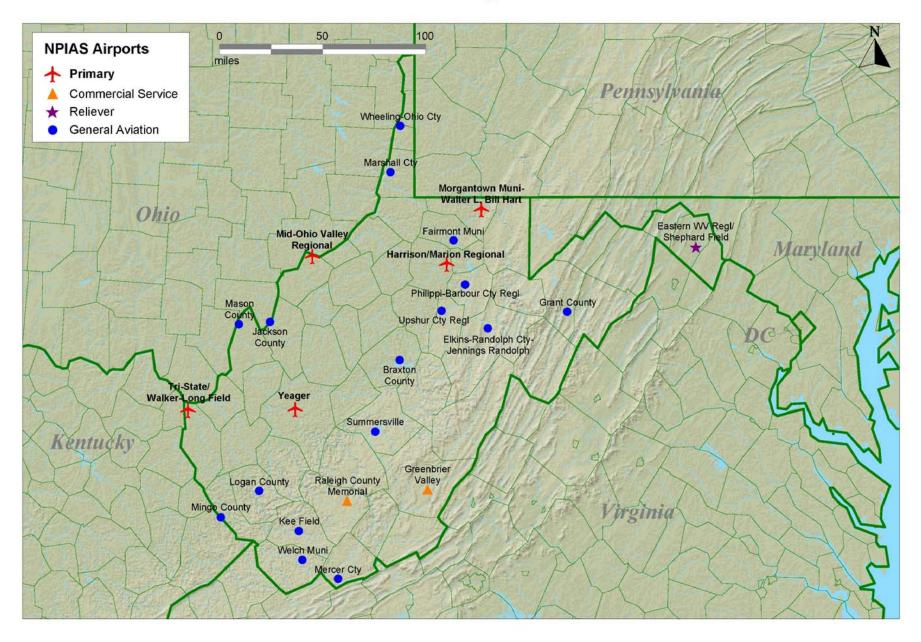
# Virginia



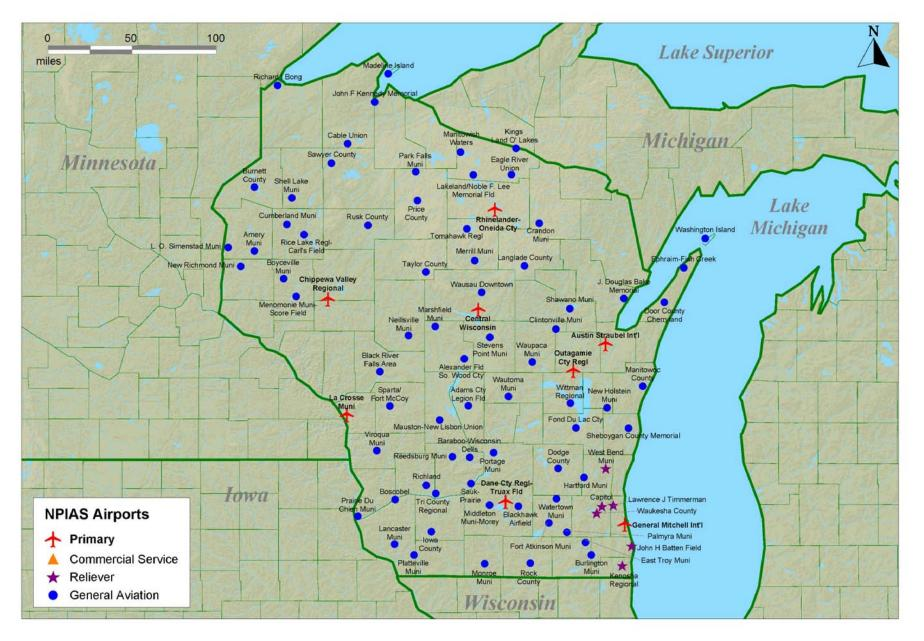
#### Washington



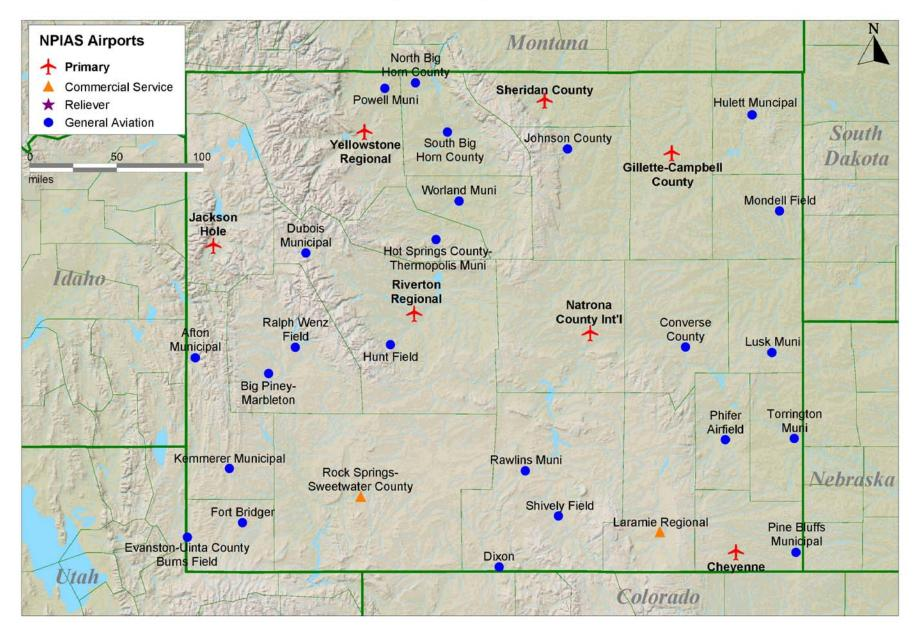
# West Virginia

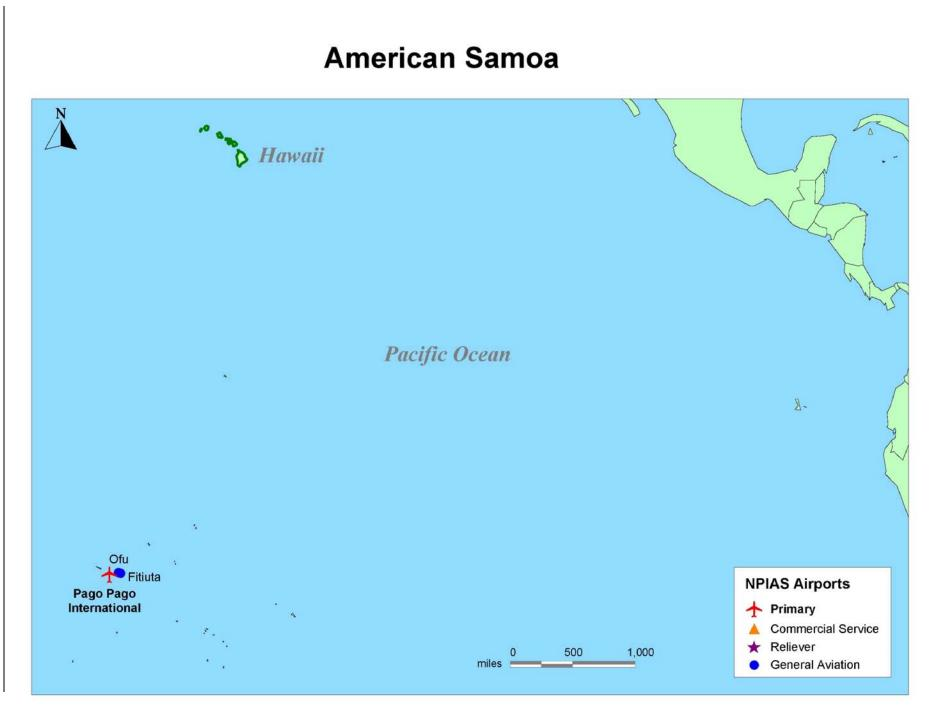






# Wyoming



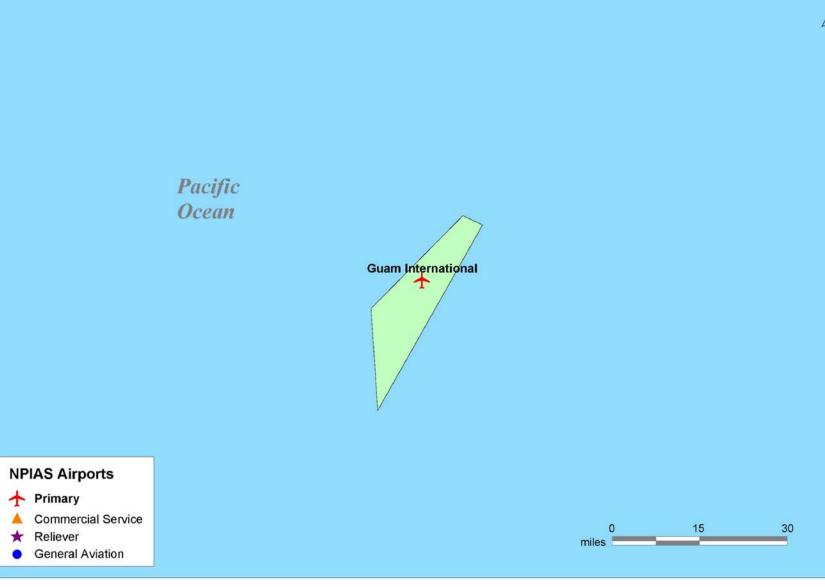


National Plan of Integrated Airport Systems (2005-2009)

# Guam

Ņ

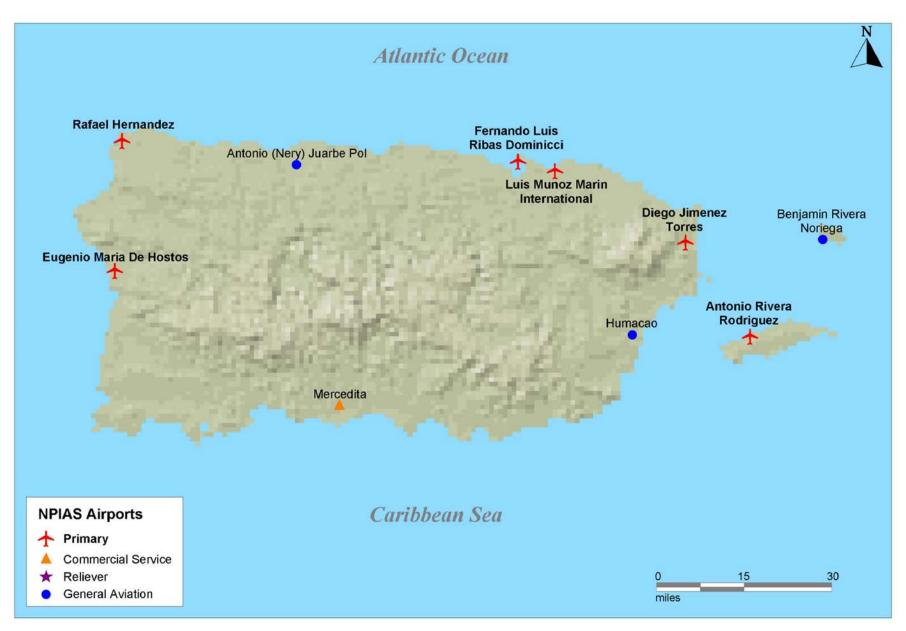




# **Northern Marianas Islands**

		Pagan Airstrip	Ň	
		ø		
Northern Marianas Islands			Pacific Ocean	
		Saipan Intl West Tinian		
NPIAS Airports		Rota International		
<ul> <li>Primary</li> <li>Commercial Service</li> <li>Reliever</li> <li>General Aviation</li> </ul>	Gua	m	miles 0 50 100	

# **Puerto Rico**



#### **Virgin Islands** N St. Thomas John SI Cyril E. King **Puerto Rico** Caribbean Sea **NPIAS Airports** St. Croix + Primary Henry E. Rohlsen Airport **Commercial Service** Reliever \* 0 miles 10 20 **General Aviation** •