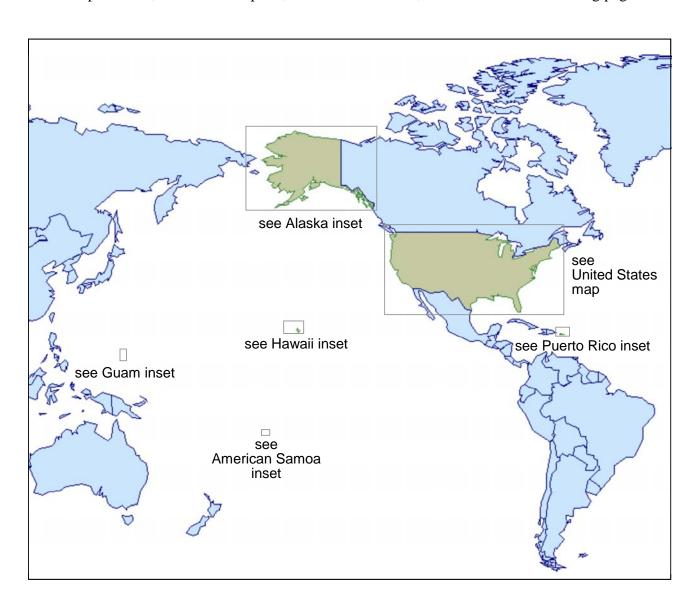
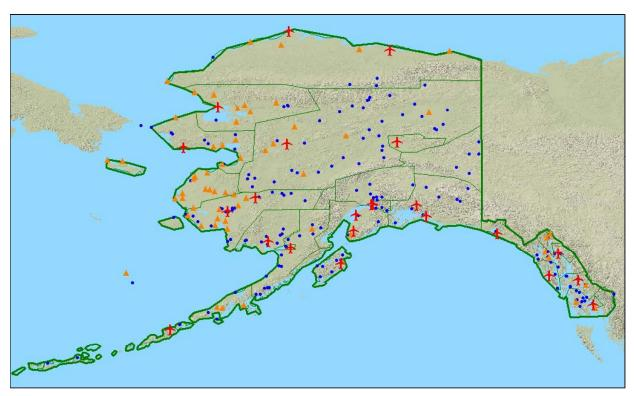
Appendix B: State Maps

EXPLANATION OF MAPS IN APPENDIX B

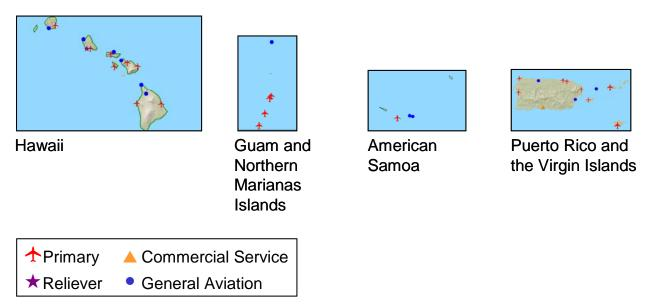
The maps contained in Appendix B show the location of existing airports contained in the National Plan of Integrated Airport Systems. Airports are identified by the airport name. Icons are used to identify the airports as commercial service primary, non-primary, reliever, or general aviation.

Insert maps of all 3,364 NPIAS airports, as delineated below, are shown on the following pages.

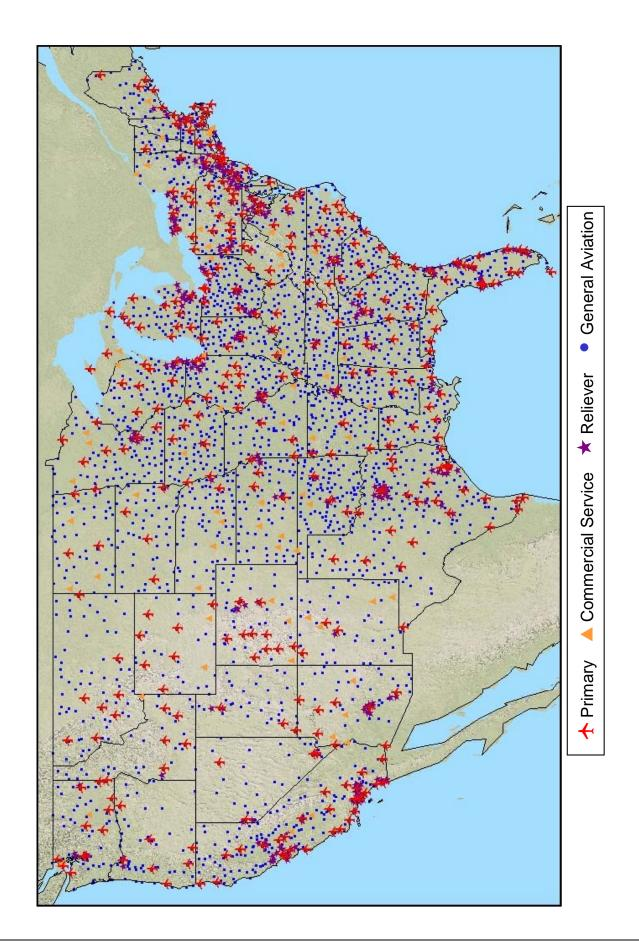


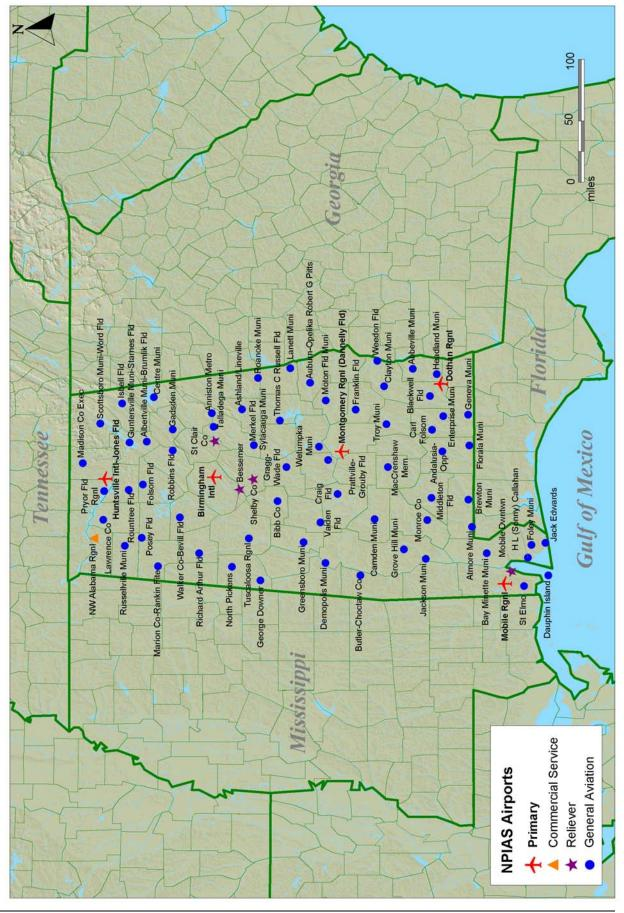


Alaska

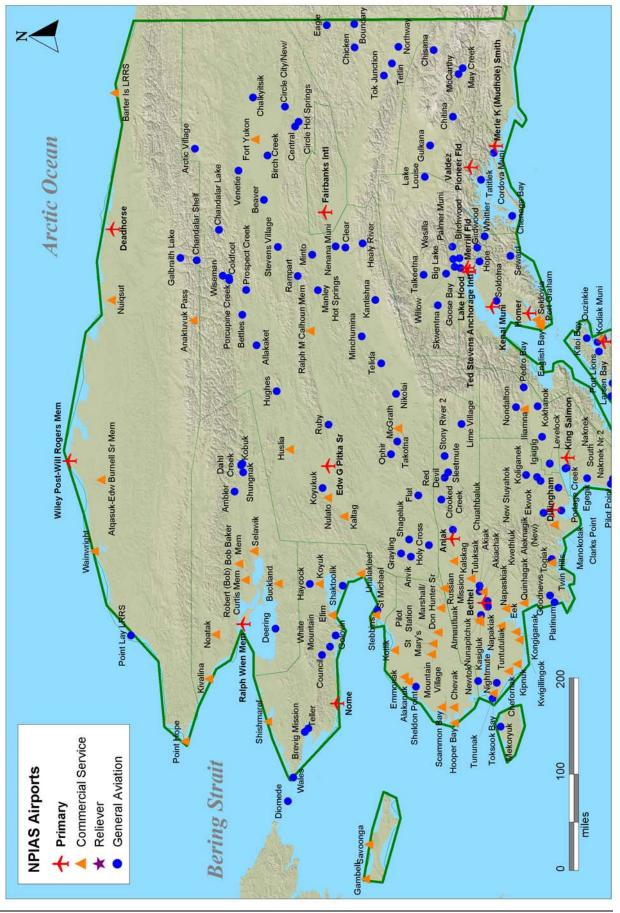


Maps are not to scale.

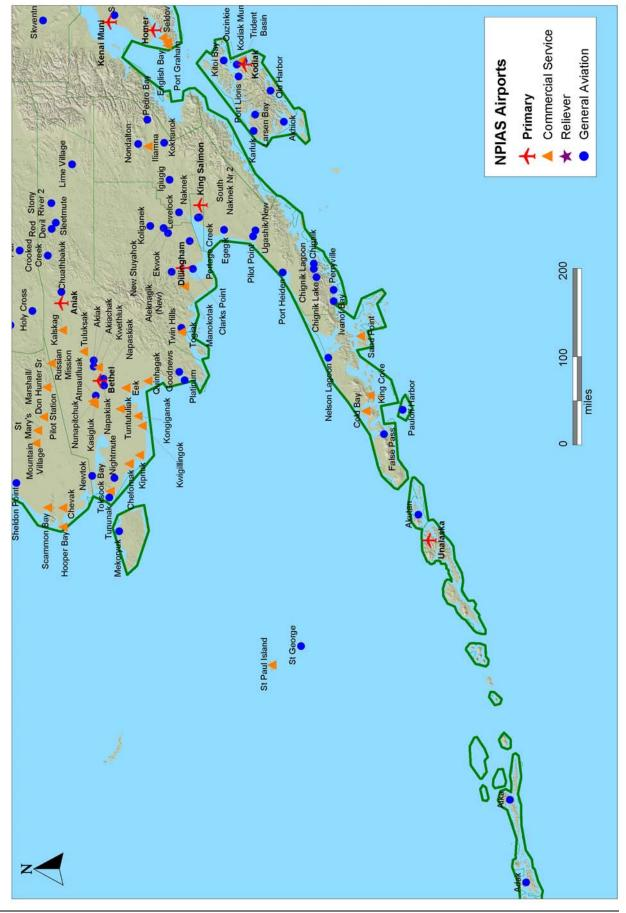




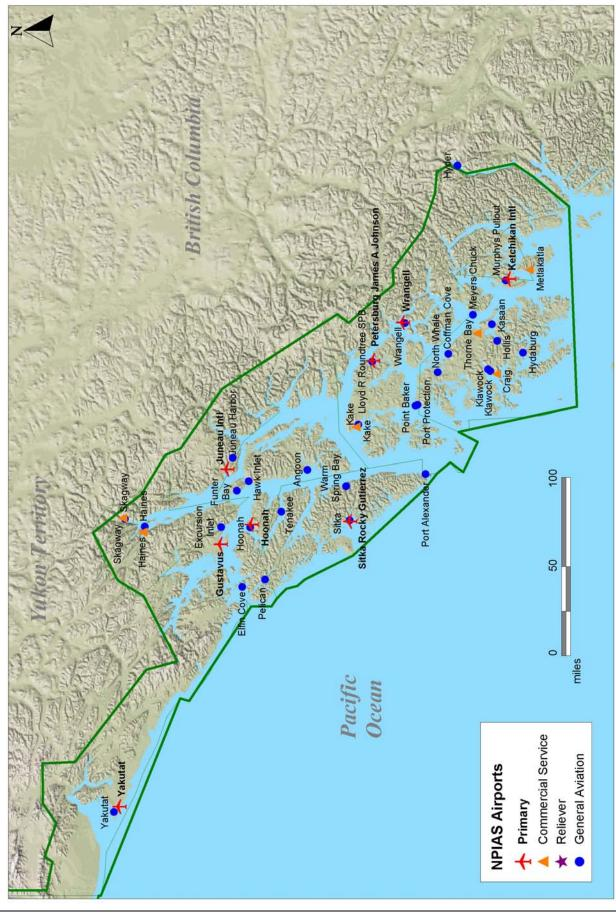
Alaska (North)

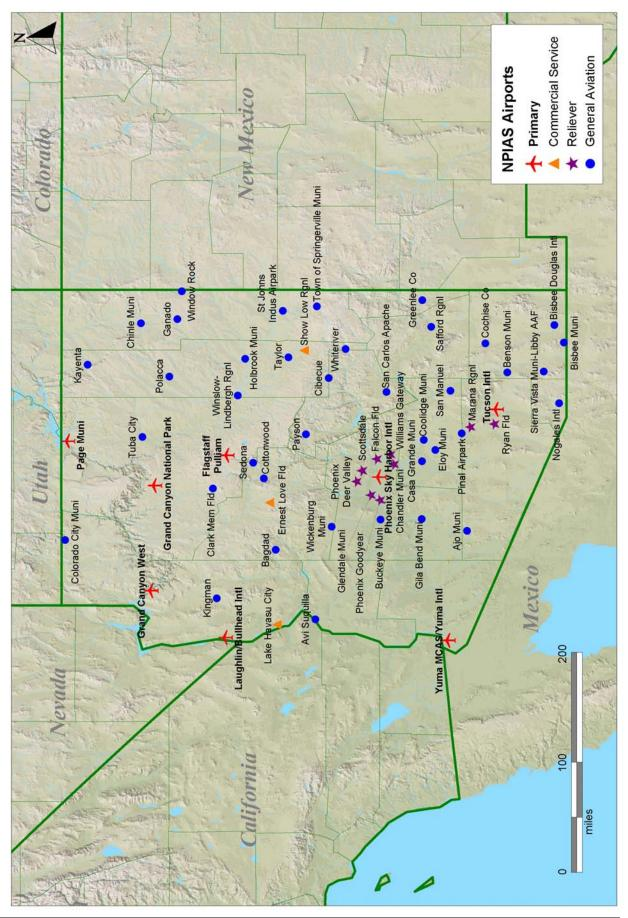


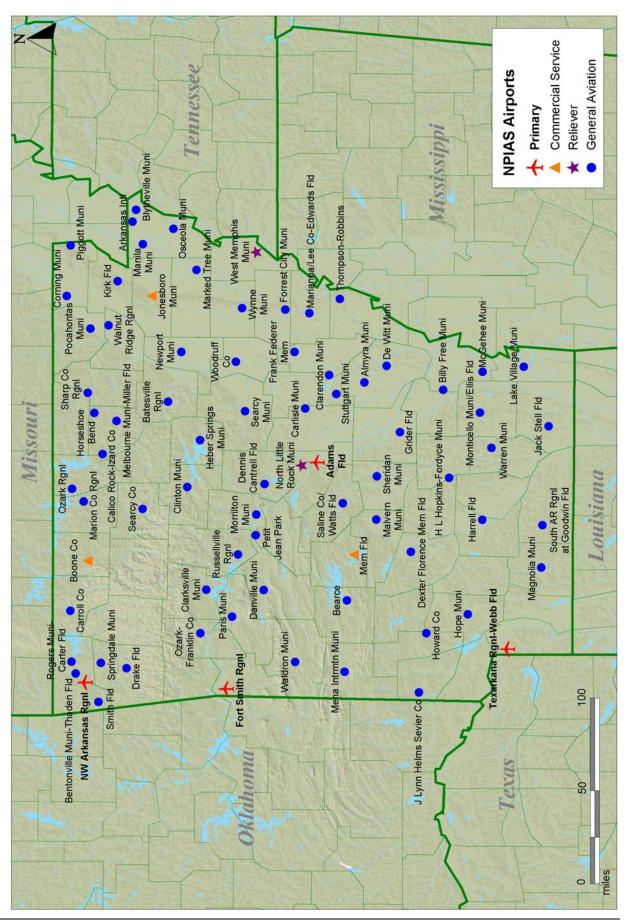
Alaska (South/Southwest Islands)



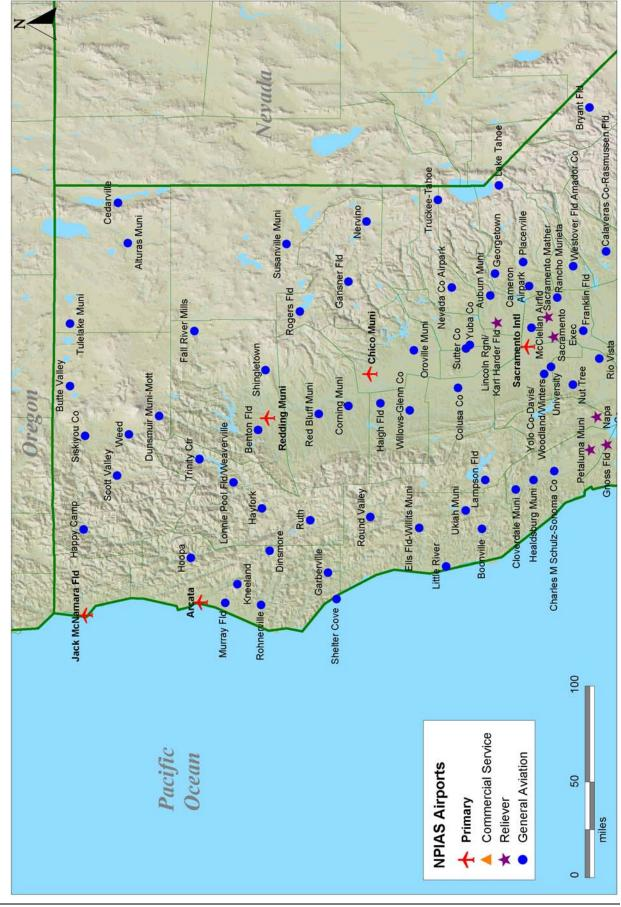
Alaska (Southeast)



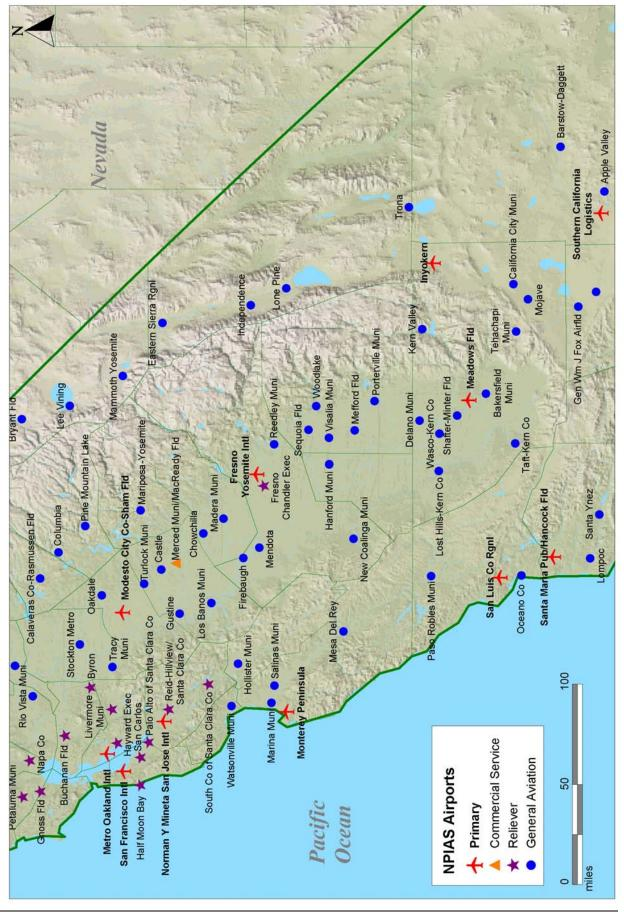




California (Northern)



California (Central)



California (Southern)

