

Center for Operational Oceanographic Products and Services NOAA National Ocean Service

#### FY2006 Proposed Funding

Tide and Current Data	<b>Presidential</b>	House Mark	Senate Mark
Tide and Current Data Base	\$23,130	\$23,000	\$21,000
NWLON			\$4,500
PORTS®	1		\$3,000
Great Lakes NWLON			
Alaska Current & Tide Data	A CARLES AND AND A CARLES		\$1,500
SUBTOTAL	\$23,130	\$23,000	\$30,000
Protecting .	Americ	2560	7070

#### TIDES CURRENTS

Home | Products | Programs | Partnerships | Education | Help

#### **Center for Operational Oceanographic Products and Services**

#### Click here to go to the old CO-OPS website.

NOAA Tides and Currents, managed by the Center for Operational Oceanographic Products and Services (CO-OPS), is the portal to the National Oceanic and Atmospheric Administration's vast collection of oceanographic and meteorological data (historical and real-time), predictions, and nowcasts and forecasts.

New Tide Gage installed in the southern Chesapeake

alerts

news

[2004-10-13]

[2004-10-01]

New Current Meter installed in Delaware DORTS

[2003-09-26] Hurricane Jeanne also hits the Florida Coast!

[2004-09-14] Hurricane Ivan hit the Florida Coast this morning.

Oatabase Status
Website Status


about us

Disclaimers

Contact Us

<u>What is CO-OPS</u> <u>Mission Statement</u> Organizational Chart Contact Information





Search

CO-OPS provides the national infrastructure, science, and technical expertise to monitor, assess, and distribute tide, current, water level, and other coastal oceanographic products and services that support NOAA's misson of environmental stewardship and environmental assessment and prediction. CO-OPS provides operationally sound observations and monitoring capabilities coupled with operational Nowcast Forecast modeling.

#### New Zoomable Data Map



Check out the Tides and Currents new zoomable data retrieval map. Data may be retrieved using this map or via station lists from the "Products" drop down menu.

About CO-OPS

Privacy Policy

# 

The nowCOAST Web mapping portal contains links to a variety of NOAA and non-NOAA Web sources of real-time coastal observations and NOAA forecasts.

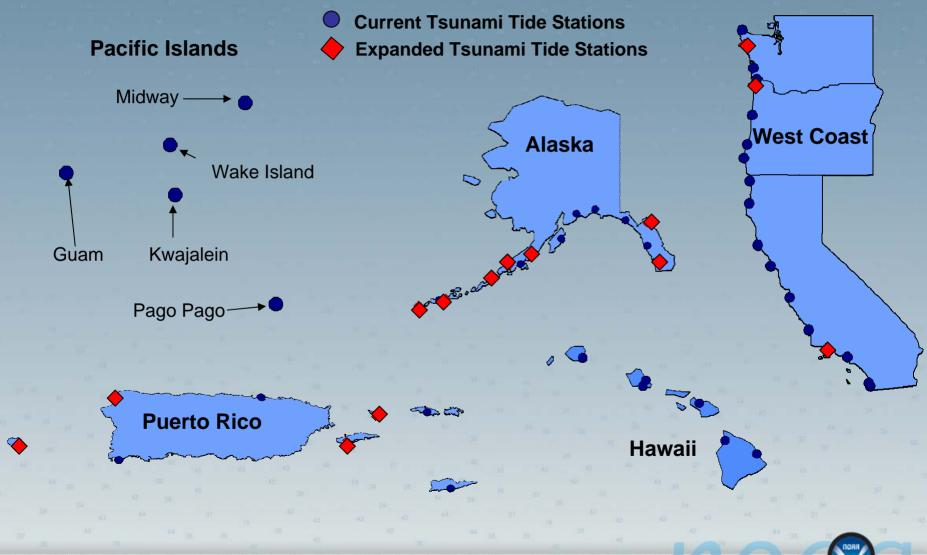
home | products | programs | partnerships | education | help Revised: 04/14/2005

NOAA / National Ocean Service

# **New Website**

- #1 NOS Website
- Release in FY05
- Improved access
- Current website still available

## **National Water Level Observation Program**



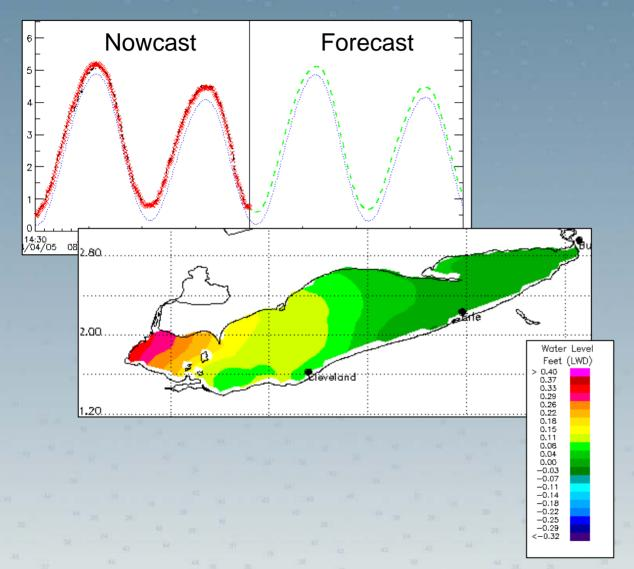
# **National Current Observation Program**

October					November			December					
Time 1 0531 1207 1828	Height 0.2 6.5 0.7	<sup>cm</sup> 6 16 0505	Heigh 1.2	C771	Time 1 0112	Height T or 5.1 15	Time 5 16 0010	Height 4.5 137	Time 1 0153	Height n cm 5.0 152 1	Time 6 0038 4	Height 6 140	
2 0017 h 0631 h 1313 D 1932	5.3 0.5 6.3 0.9												
0123 0737 1421 2037	5.2 0.7 6.2 1.0							AND LOW				15	2
0231 0845 1525 2138	5.1 0.7 6.1 0.9							t of N	lort	h ai	nd	C. C.	1
0336 0950 1623 2233	5.3 0.7 6.2 0.8			S	out	th A	Me	rica					
0435 1048 1715 2323	5.4 0.6 6.2 0.6			Ind	cludi	ng th	e Haw	aiian Is	lands	1			
0527 1141 1801	5.7 0.5 6.2		1							1		1	
0009 0614 1229 1843	0.4 5.9 0.5 6.1									<b>-</b>			
0050 0657 1314 1922	0.4 6.0 0.5 6.0					1						T	
10 0128 0736 1356 2000	0.3 6.1 0.6 5.8								2	59			
1 0205 0814 1435 2036	0.4 6.1 0.7 5.6												
12 0239 0850 1514 2112	0.5 6.1 0.9 5.4							1					
13 0313 0925 1551 2148	0.7 6.0 1.1 5.1												
4 0347 1001 1630 2225	0.9 5.9 1.3 4.9												
US 0424 1040 1711 2306	1.1 5.7 1.6 4.7									1			
me meridia eights are i	in 75°W eferred							NT OF CO					

2,821 Tidal Current Predictions Published Annually

- 34 Stations updated in FY05
- 70 Stations planned for FY06
  - SE Alaska
  - Great Lakes
  - Hudson River
  - Prince William Sound
  - Penobscot Bay
  - East Coast input welcomed

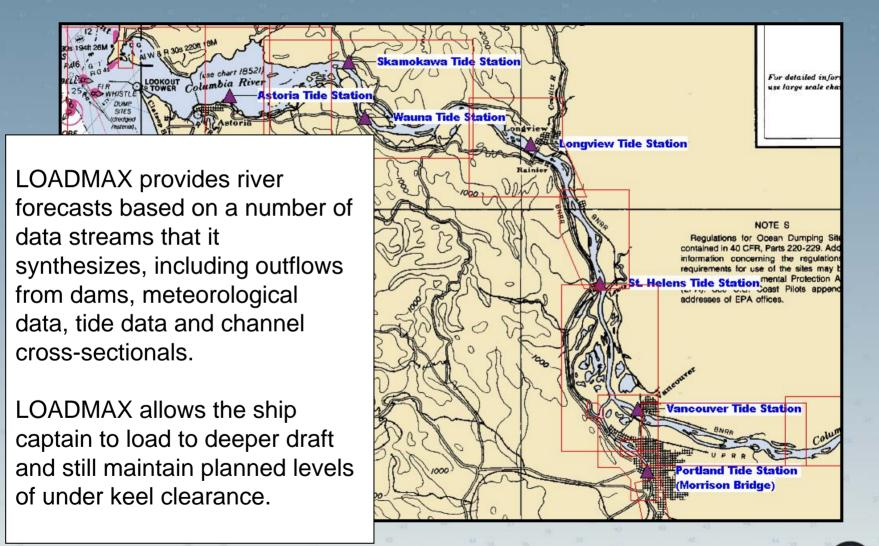
## **Operational Forecast Systems**



- 3 new models – Lake Erie
  - Lake
     Michigan
  - St. JohnsRiver

Planned: 3 new models – Lake Superior – Lake Huron – Lake Ontario





Estimating Economic Benefits from NOAA PORTS<sup>®</sup> Information: A Case Study of Tampa Bay

By Hauke Kite-Powell, Woods Hole Oceanographic Institute July 2005

Tampa Bay Harbor Safety & Security Committee

> Sal Litrico Chairperson

)

A= 8519483 BERGEN POINT WEST REACH, KILL VAN KULL (A1 - Acoustic WL B= 8519461 BAYONNE BRIDGE (Q1 - AIR GAP))

