Chapter 1 Figures

This page intentionally left blank

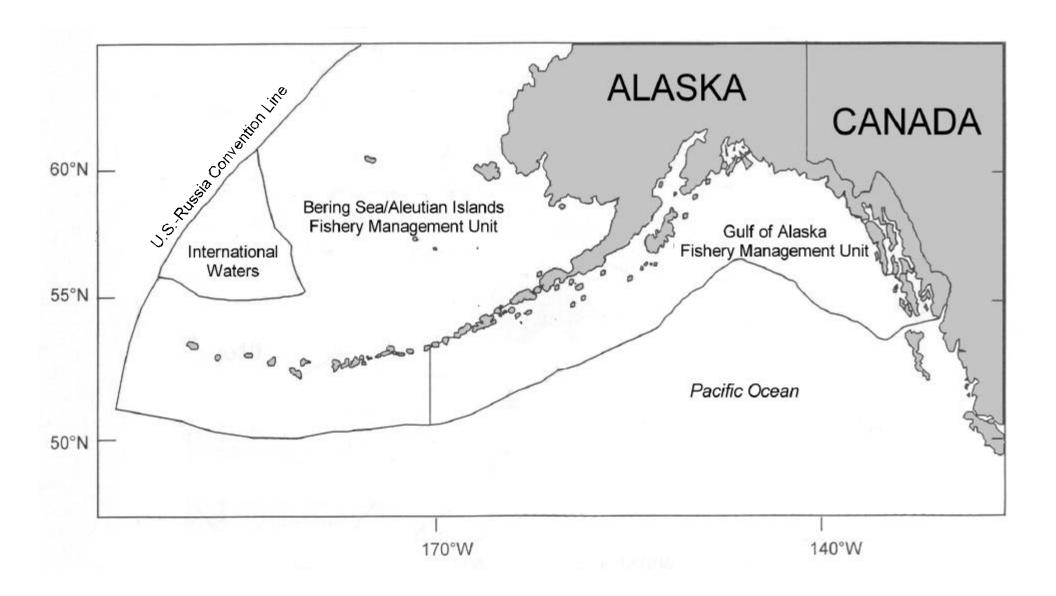


Figure 1.2-1. Subject groundfish fisheries in the Bering Sea and north Pacific.

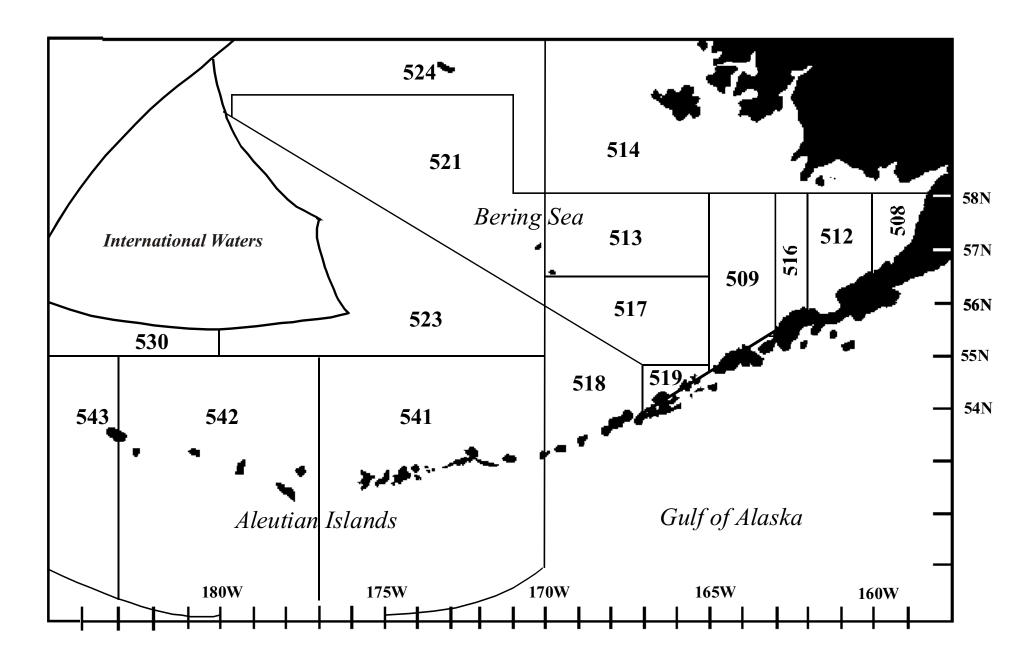


Figure 1.2-2. Bering Sea and Aleutian Islands sub-areas of management and reporting.

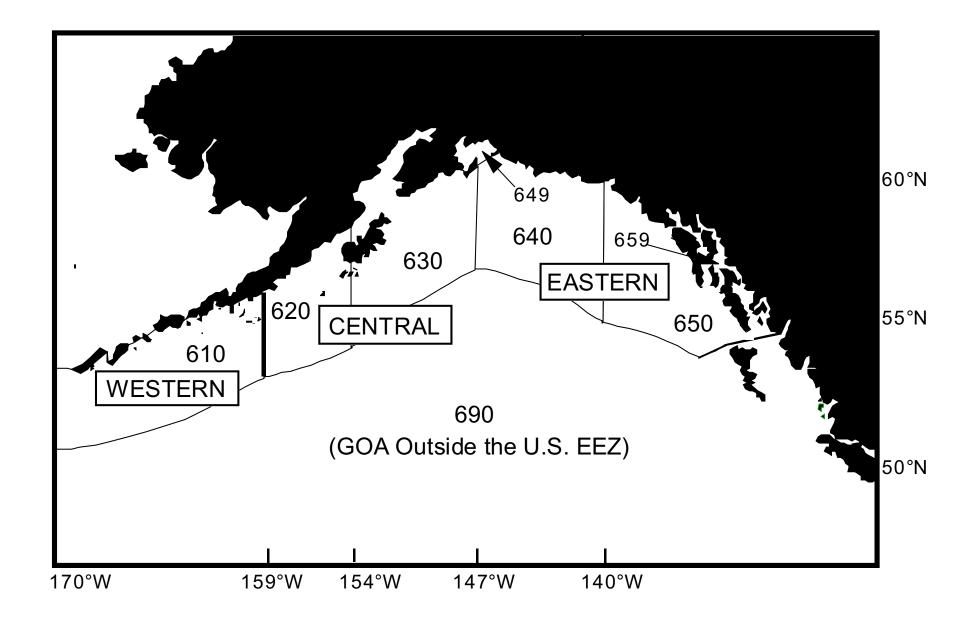


Figure 1.2-3. Gulf of Alaska sub-areas of management and reporting.

STEPS IN THE NEPA-EIS PROCESS

FederalNotice of Intent (NOI) to Prepare Programmatic SEIS October 1, 1999

Scoping

Scoping Period Officially SetOctober 1 - November 15, 1999 NMFS Extends Scoping PeriodtoDecember 15, 1999 PublicScoping Meetings Held Week of November 8, 1999 Written Comments Requested by December 15, 1999

ScopingReport Prepared

Report provides a summary of scoping comments, analysis and decisions leading to a work plan for the SEIS

Issuance of Draft SEIS

DraftSEISispublishedand made available for a 60-day public review

Comment Periodon Draft SEIS

Thisis your opportunity to review the Draft SEIS and to provide comments to NOAA/NMFS

PublicHearings on DraftSEIS

An opportunity to meet the SEIS Team, askquestions, and provide comments on the Draft SEIS

YOU ARE HERE



Issuance of Final SEIS

Final SEIS has been completed and is available for 30-day publicreview

Cooling-off Period on Final SEIS

Record of Decision

Public statements of agency decisions

Figure 1.4-1. Steps in the National Environmental Policy Act - Environmental Impact Statement process.