

Legend

—— Interstate

—— US Highway

State Highway

—— Municipal

County

Cour

Jurisdictions (populated)

Community Extent

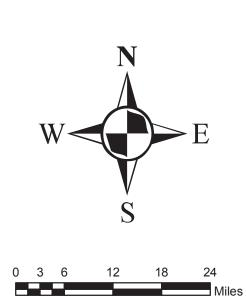
Lakes

Landscape Rating

Lo

Moderate

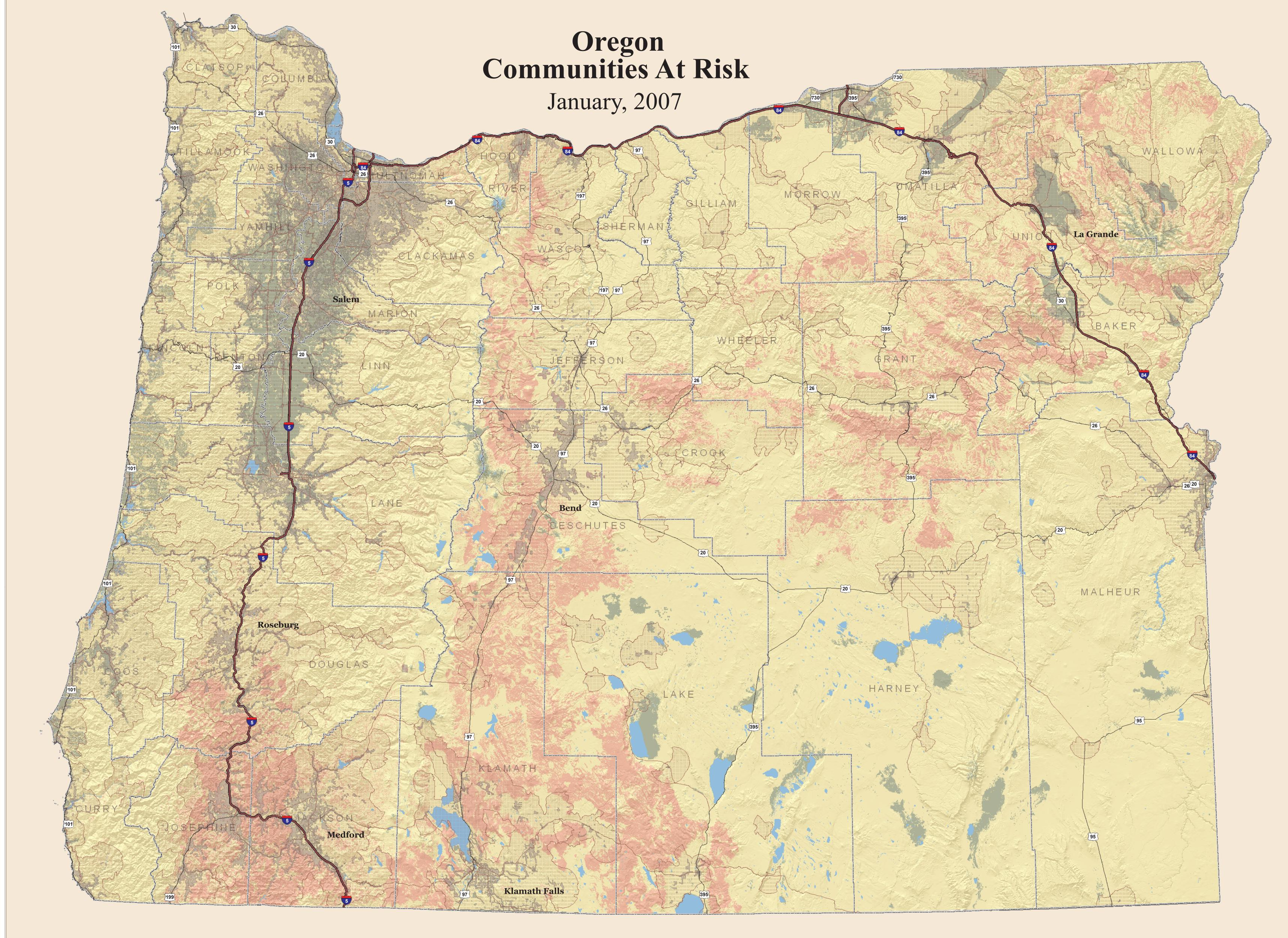
Landscape Rating
Composite Risk:
Overall risk based upon the following factors:
Risk 14%
Hazard 43%
Protection 14%
Value 29%

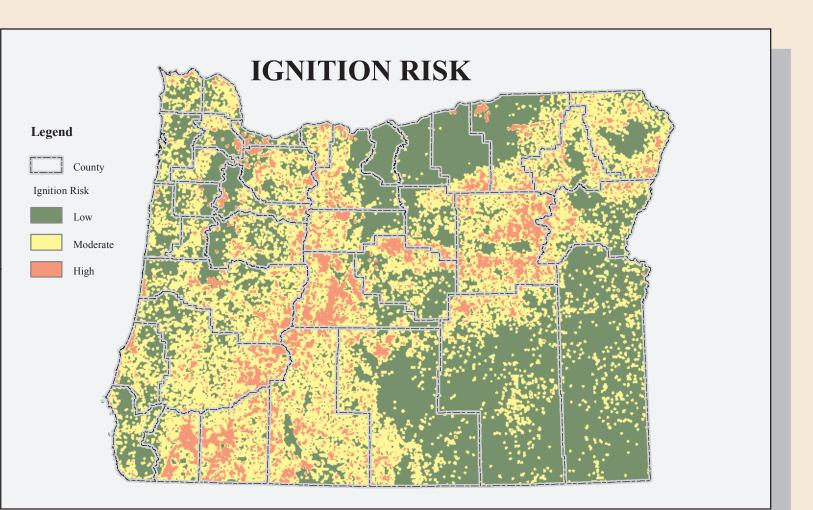




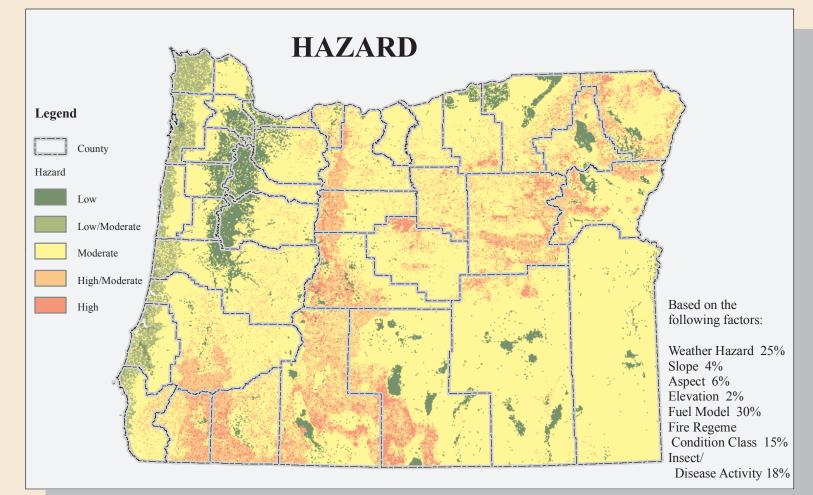
Oregon Lambert, EPSG 2992

Oregon Department of Forestry GIS Unit

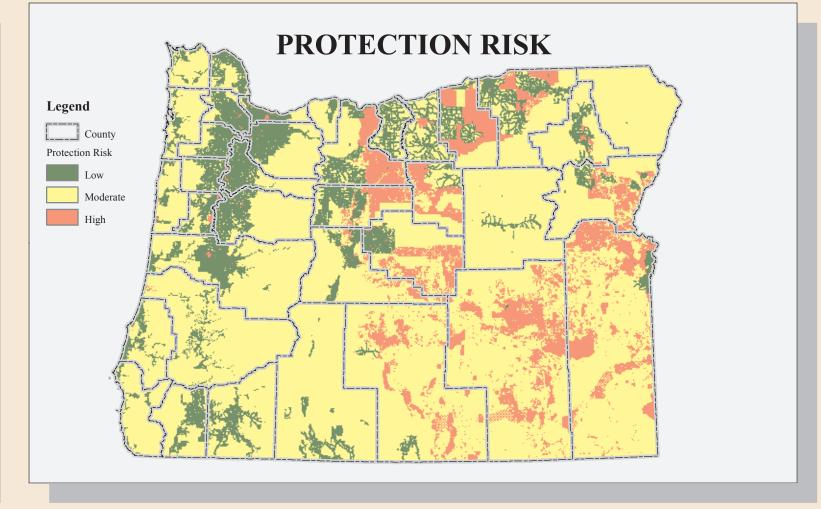




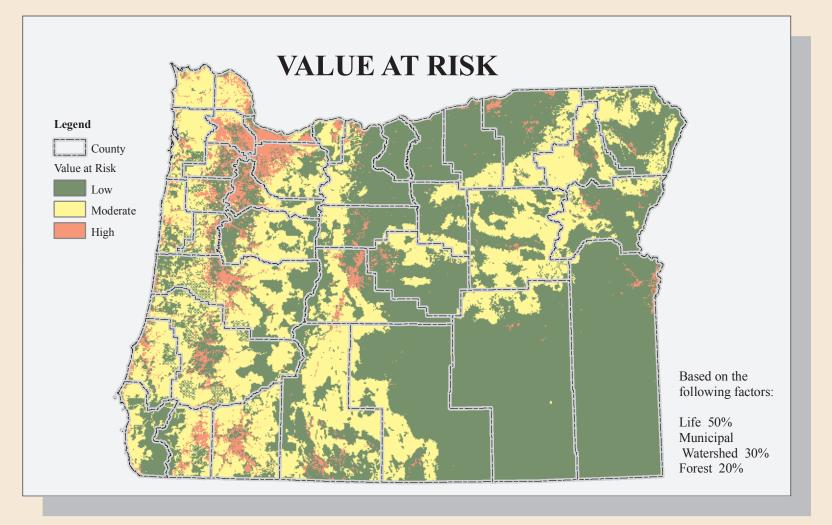
The likelihood of a fire occurring based upon historic fire occurrence using state and federal fire data.



Resistance to control once a wildfire starts, using weather, topography and fuel that adversely affects suppression efforts.



Risks associated with inadequate wildfire protection capabilities, including capacity and resources to undertake fire prevention measures. Based on existance of structural and/or wildland fire protection.



Human and economic values associated with communities or landscapes.