

Figure N-3. Transmission Corridor--Norborne to Sedalia/Mt. Hulda

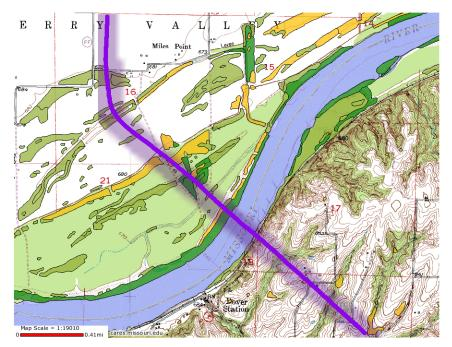


Figure N-3a Missouri River

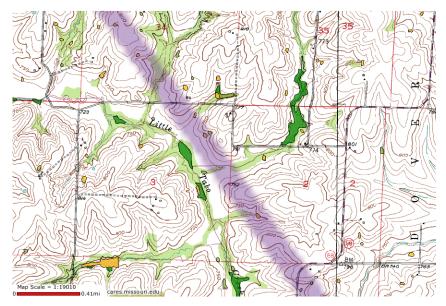


Figure N-3b Little Tebo Creek

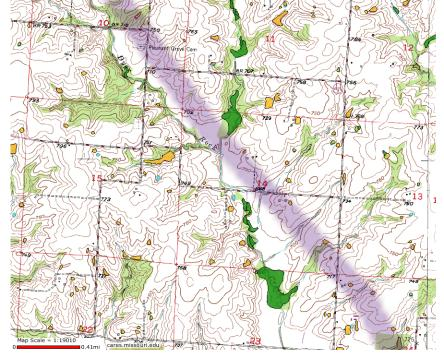


Figure N-3c Dyer Rock Creek

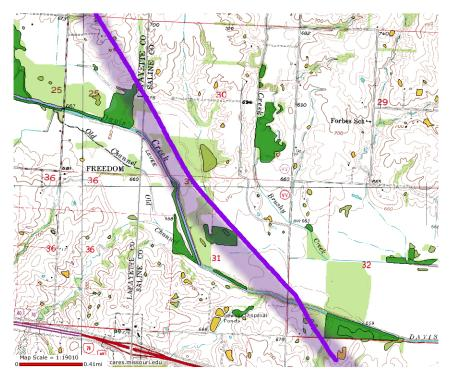


Figure N-3d Davis Creek

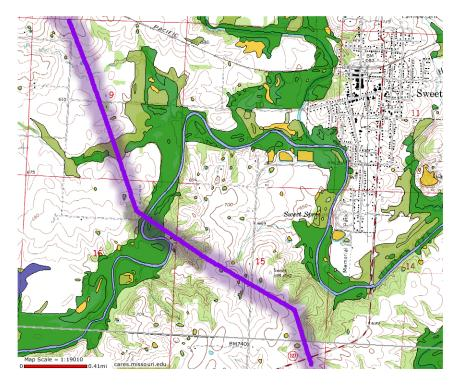


Figure N-3e Blackwater River

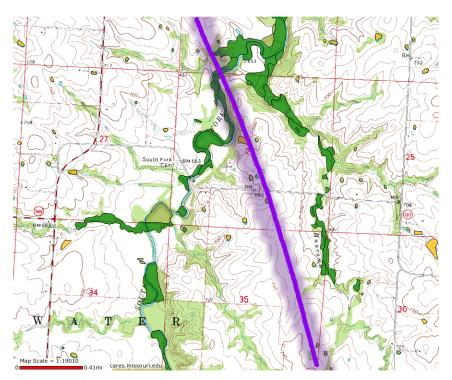


Figure N-3f South Fork

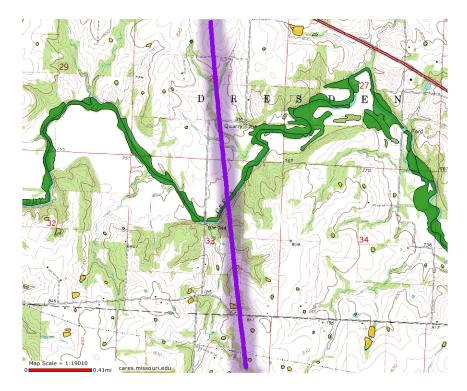


Figure N-3g Muddy Creek

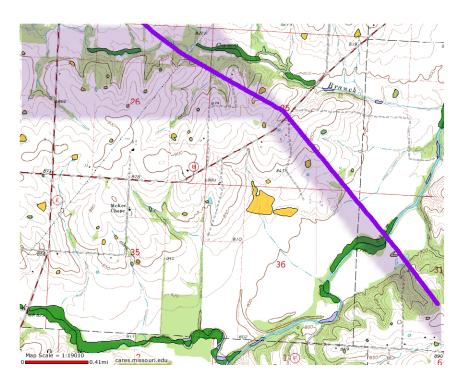


Figure N-3h Flat Creek

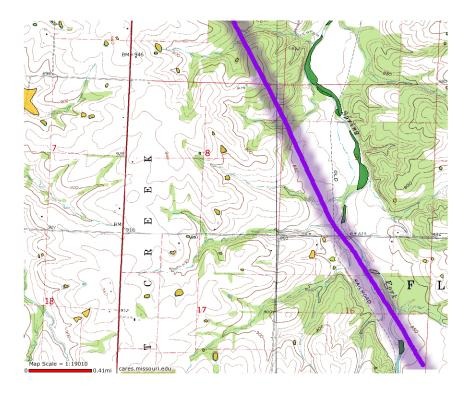


Figure N-3i Spring Fork

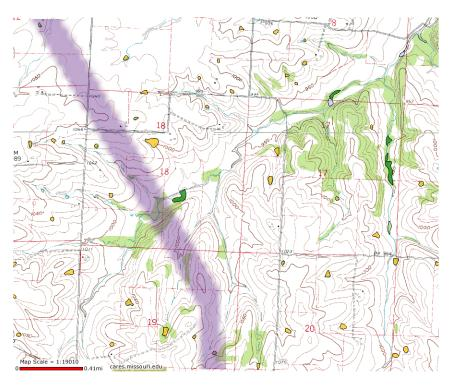


Figure N-3j Lake Creek

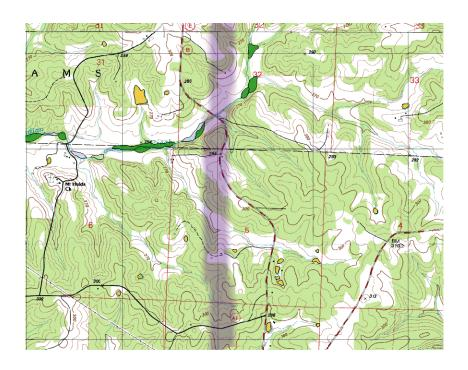


Figure N-3k Indian Creek