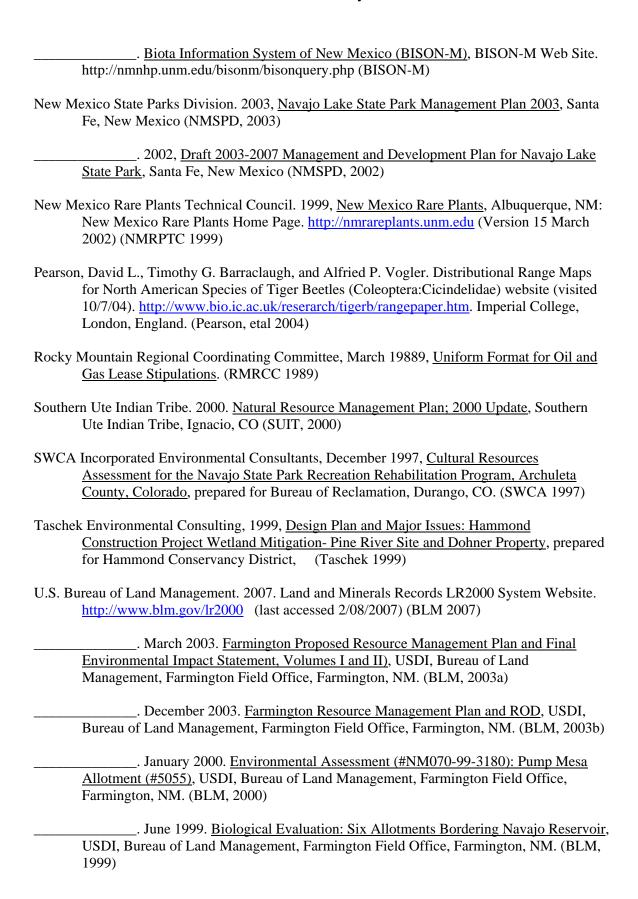
## Appendix I References/Bibliography

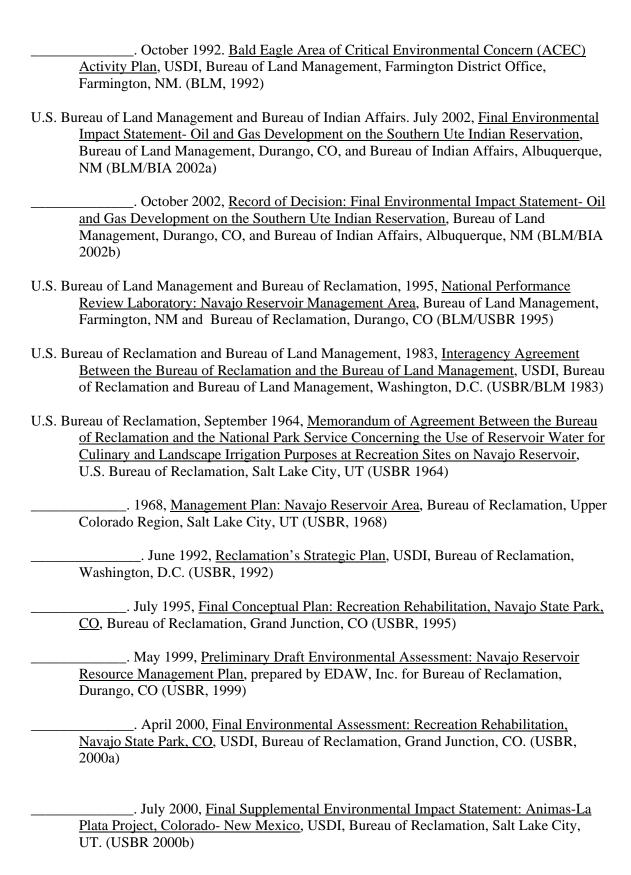
- Animas Environmental Services. July, 2001, <u>Pine River Site Wetland Mitigation Project Workplan</u>, prepared on behalf of Hammond Conservancy District, Bloomfield, NM (Animas 2001)
- Alpine Archaeological Associates. 2000, Draft Technical Report, <u>Potential Impacts to Archaeological Sites, Navajo Reservoir Reoperation Project: Colorado, New Mexico, Montrose, CO (Alpine 2000)</u>
- Brink, Gary (Energen). Personal communication with Alan Schroeder (Reclamation) regarding general aspects of oil/gas development within the vicinity of Navajo Reservoir. (Date not documented.)
- Colorado Division of Wildlife. [2004]. Natural Diversity Information Source website, http://ndis.nrel.colostate.edu/. Denver, CO. (NDIS 2004)
- Ecosphere Environmental Services. March 1999, <u>Draft Report: Southwestern Willow Flycatcher San Juan River-1997/1998 Habitat Evaluation and Conservation Management Strategies</u>, prepared for Department of Interior, Central Utah Completion Act, Provo, UT (Ecosphere, 1999a)
- \_\_\_\_\_. September 7, 1999, letter to Kirk Lashmett, USBR, Durango, detailing their southwestern willow flycatcher inventory results, including survey data sheets. (Ecosphere, 1999b)
- \_\_\_\_\_. November 2004. 2004 Southwestern Willow Flycatcher Surveys on the San Juan River Below Navajo Dam, prepared for Department of Interior, Bureau of Reclamation, Durango, CO (Ecosphere, 2004)
- Engler, Dr. Thomas W., Dr. Brian S. Brister, Dr. Her-Yuan Chen, Dr. Lawrence W. Teufel. 2001.

  Oil and Gas Resource Development for San Juan Basin, New Mexico. New Mexico
  Institute of Mining and Technology, Socorro, New Mexico. (Engler et. al. 2001)
- ENSR. September 29, 1998. Telephone Call Summary Sheet. Call between Lori Nielson and Barney Wegener. ENSR, [city/state] (ENSR 1998)
- Hoback, W. Wyatt and John J. Riggins. 2001. Tiger Beetles of the United States. Jamestown, ND: Northern Prairie Wildlife Research Center Online.

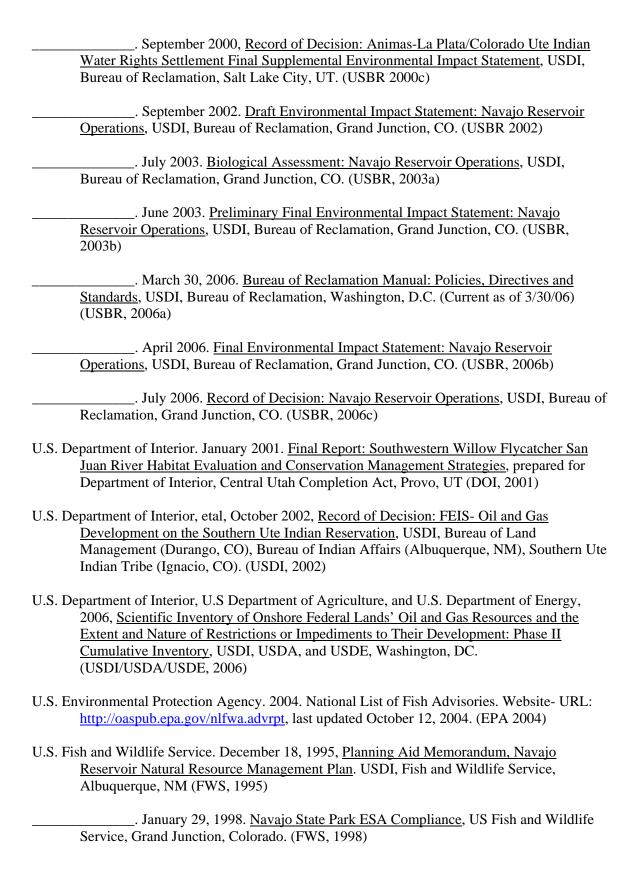
  <a href="http://www.npwrc.usgs.gov/resource/distr/insects/tigb/tigbusa.htm">http://www.npwrc.usgs.gov/resource/distr/insects/tigb/tigbusa.htm</a> (Version 12DEC2003) (Hoback/Riggins 2001)</a>
- New Mexico Department of Game and Fish. 2004, <u>Management Plan for the San Juan River Special Trout Waters: 2004-2009</u>, Albuquerque, New Mexico; prepared by C. Marc Wettington and Peter Wilkinson. (NMDGF 2004)



I-2



I-3



I-4

. August 5, 1999. Memorandum: Concurrence with BLM, FFO Biological
Evaluation for Six Allotments Bordering Navajo Reservoir, US Fish and Wildlife
Service, Albuquerque, New Mexico. (FWS, 1999a)
August 5, 1999. Memorandum: Species List for the Navajo Reservoir
Resource Management Plan, Colorado and New Mexico, US Fish and Wildlife Service,
Albuquerque, New Mexico. (FWS, 1999b)
June 19, 2000. Final Biological Opinion for the Animas-La Plata Project,
Colorado and New Mexico. USDI, Fish and Wildlife Service, Denver, CO. (FWS 2000)
March 8, 2001. Memorandum: Species List for the Modified Operations of Navajo Dam and Reservoir, Colorado and New Mexico, US Fish and Wildlife Service, Albuquerque, New Mexico. (FWS 2001)
February 13, 2002. <u>Draft Fish and Wildlife Coordination Act Report for the</u>
<u>Modified</u>
Operation of Navajo Reservoir and Dam, Colorado and New Mexico, US Fish and
Wildlife Service, Albuquerque, New Mexico (2/13/2002) (FWS, 2002a)
August 2002. Recovery Plan: Southwestern Willow Flycatcher, US Fish and
Wildlife Service, Albuquerque, New Mexico. (FWS, 2002b)
October 2, 2002. Memorandum: Section 7 Consultation for the Resource Management Plan Revision, BLM, Farmington Field Office, US Fish and Wildlife Service, Albuquerque, New Mexico. (FWS, 2002c)
Water and Power Resources Service. 1981. <u>Project Data</u> , USDI Water and Power Resources Service, Denver, Colorado. (WPRS 1981)
U.S. Geological Service. 2004. Northern Prairie Wildlife Research Center Website. Jamestown, North Dakota. <a href="http://www.npwrc.usgs.gov">http://www.npwrc.usgs.gov</a> (last updated 9/21/2004) (USGS 2004)
USGS National Gap Analysis Program. 2004. Provisional Digital Land Cover Map for the Southwestern United States. Version 1.0. RS/GIS Laboratory, College of Natural Resources, Utah State University (USGS 2004a)