Tables and Figures for Groundfish Research Plan

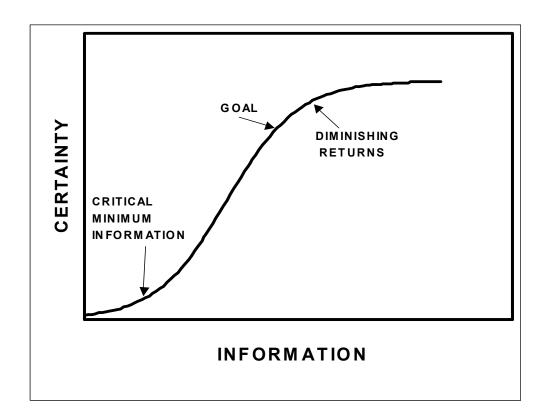


Figure 1. Initial levels of investment in nformation (like catch monitoring) establish a baseline; intermediate levels of information (I.e. annual resource surveys) produce substantial gains, final levels of investment (like ecosystem research) may have diminishing returns on short-term recommendations, but can substantially affect long-term recommendations. Our goal is to obtain at least an intermediate level of information for west coast groundfish.

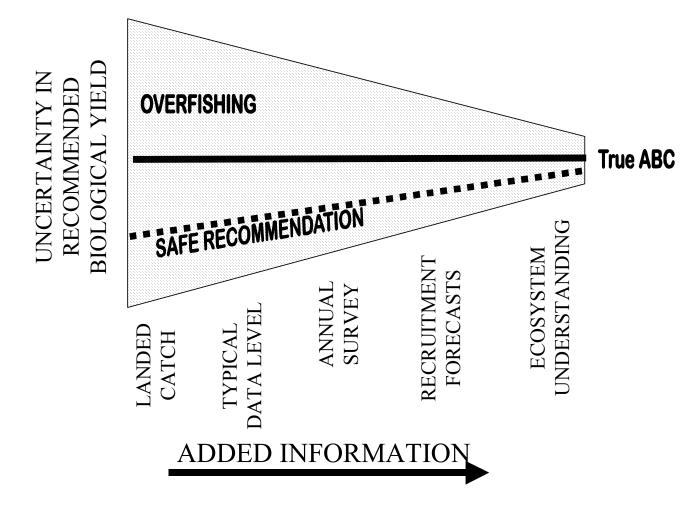


Figure 2. With a low level of information, there is a broad potential range of estimated biological yield (ABC). A precautionary approach responds to this uncertainty by setting recommendations safely below the "best estimate" to avoid accidentally exceeding the true value and overfishing. The progression towards reduced uncertainty is not as linear as indicated in this diagram. Some information, especially annual surveys, makes a great improvement in certainty as long as it is combined with adequate information of other types (Figure 1).

COMPREHENSIVE GROUNDFISH RESEARCH PLAN

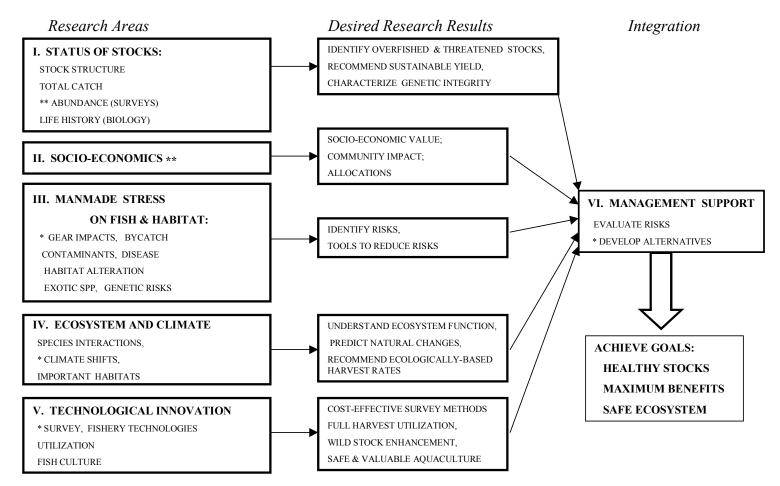


Figure 3. Relationships among major research areas. Areas I to V provide research information. Area VI integrates research results for management support. Within each area, topics with ** are high priority, and topics with * and second tier priority.

STOCK ASSESSMENT PROCESS

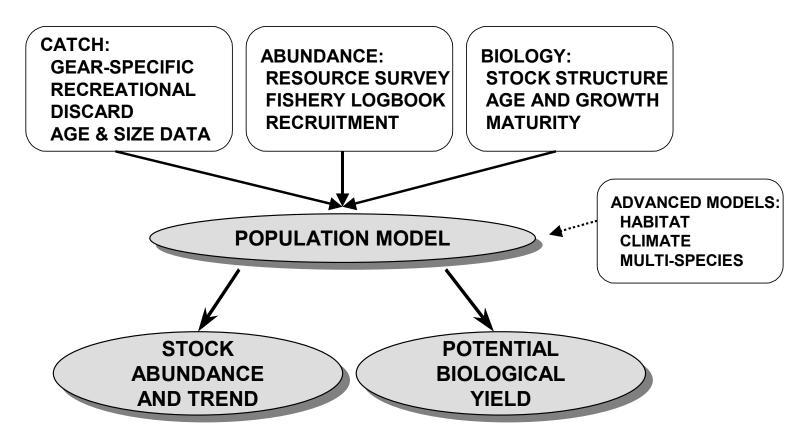


Figure 4. Stock assessments use population models to integrate catch, abundance and biological data. The results are estimates of stock abundance, and fishery potential yield. Future models may be able to directly incorporate habitat, climate, and multi-species factors.

Table 1. Species composition of groundfish assemblages, degree of assessment information, status of population abundance, and landed commercial catch in 1998. Species list is sorted by Common Name within each Assemblage.

						1998
Common Name	Genus Species	Category	Assemblage	Assessment (1)	Status (2)	CATCH (3)
Dover sole	Microstomus pacificus	Flatfish	deep slope	full	near	7982
longspine thornyhead	Sebastolobus altivelis	Rockfish	deep slope	full	above	2305
Pacific rattail	Coryphaenoides acrolepis	Misc.	deep slope	_	???	779
sablefish	Anoplopoma fimbria	Roundfish	deep slope	full	near	4362
shortspine thornyhead	Sebastolobus alascanus	Rockfish	deep slope	full	near	1225
Pacific whiting	Merluccius productus	Roundfish	midwater	full	near	227501
shortbelly rockfish	Sebastes jordani	Rockfish	midwater	partial	???	19
arrowtooth flounder	Atheresthes stomias	Flatfish	nearshore flatfish	partial	???	3169
butter sole	Isopsetta isolepis	Flatfish	nearshore flatfish	-	???	5
curlfin sole	Pleuronichthys decurrens	Flatfish	nearshore flatfish		???	3
English sole	Parophrys vetulus	Flatfish	nearshore flatfish	full	above	1138
flathead sole	Hippoglossoides elassodon	Flatfish	nearshore flatfish		???	3
Pacific sanddab	Citharichthys sordidus	Flatfish	nearshore flatfish		???	777
petrale sole	Eopsetta jordani	Flatfish	nearshore flatfish	full	near	1463
rex sole	Glyptocephalus zachirus	Flatfish	nearshore flatfish		???	636
rock sole	Lepidopsetta bilineata	Flatfish	nearshore flatfish	-	???	43
sand sole	Psettichthys melanostictus	Flatfish	nearshore flatfish	-	???	86
starry flounder	Platichthys stellatus	Flatfish	nearshore flatfish	-	???	98
other and unspecified flatfis	h					57
black and yellow rockfish	Sebastes chrysomelas	Rockfish	nearshore	_	???	11
black rockfish	Sebastes melanops	Rockfish	nearshore	full	above	290
blue rockfish	Sebastes mystinus	Rockfish	nearshore	_	???	57
brown rockfish	Sebastes auriculatus	Rockfish	nearshore	_	???	10
cabezon	Scorpaenichthys marmoratus	Roundfish	nearshore	-	???	196
calico rockfish	Sebastes dalli	Rockfish	nearshore	_	???	?
California scorpionfish	Scorpaena guttata	Rockfish	nearshore	-	???	?
China rockfish	Sebastes nebulosus	Rockfish	nearshore	-	???	12
copper rockfish	Sebastes caurinus	Rockfish	nearshore	-	???	33
grass rockfish	Sebastes rastrelliger	Rockfish	nearshore	-	???	42
kelp greenling	Hexagrammos decagrammus	Roundfish	nearshore	-	???	7
kelp rockfish	Sebastes atrovirens	Rockfish	nearshore	-	???	2
olive rockfish	Sebastes serranoides	Rockfish	nearshore	-	???	1
quillback rockfish	Sebastes maliger	Rockfish	nearshore	-	???	14
treefish	Sebastes serriceps	Rockfish	nearshore	-	???	0
aurora rockfish	Sebastes aurora	Rockfish	slope rockfish	-	???	42
bank rockfish	Sebastes rufus	Rockfish	slope rockfish	partial	???	458
blackgill rockfish	Sebastes melanostomus	Rockfish	slope rockfish	partial	???	221
darkblotched rockfish	Sebastes crameri	Rockfish	slope rockfish	partial	???	715
Pacific ocean perch	Sebastes alutus	Rockfish	slope rockfish	full	overfished	580
rougheye rockfish	Sebastes aleutianus	Rockfish	slope rockfish	-	???	176
sharpchin rockfish	Sebastes zacentrus	Rockfish	slope rockfish	partial	???	114
shortraker rockfish	Sebastes borealis	Rockfish	slope rockfish	-	???	58
splitnose rockfish	Sebastes diploproa	Rockfish	slope rockfish	partial	???	1322

hannain	Cohootoo noveioninio	Dealation	abolf	£.11	overfielded	200
bocaccio	Sebastes paucispinis	Rockfish Rockfish	shelf shelf	full 	overfished ???	399 1
bronzespotted rockfish	Sebastes gilli			 full	overfished	
canary rockfish	Sebastes pinniger	Rockfish	shelf			1139
chilipepper cowcod	Sebastes goodei Sebastes levis	Rockfish Rockfish	shelf shelf	full full	above overfished	1273 19
dusty rockfish	Sebastes ciliatus	Rockfish	shelf		???	?
flag rockfish	Sebastes rubrivinctus	Rockfish	shelf		???	1
gopher rockfish	Sebastes carnatus	Rockfish	shelf		???	22
greenblotched rockfish	Sebastes rosenblatti	Rockfish	shelf		???	3
greenspotted rockfish	Sebastes chlorostictus	Rockfish	shelf		???	23
greenstriped rockfish	Sebastes elongatus	Rockfish	shelf		???	180
harlequin rockfish	Sebastes variegatus	Rockfish	shelf		???	?
honeycomb rockfish	Sebastes umbrosus	Rockfish	shelf		???	?
lingcod	Ophiodon elongatus	Roundfish	shelf	full	overfished	348
Mexican rockfish	Sebastes macdonaldi	Rockfish	shelf		???	?
Pacific cod	Gadus macrocephalus	Roundfish	shelf		???	413
pink rockfish	Sebastes eos	Rockfish	shelf		???	2
redbanded rockfish	Sebastes babcocki	Rockfish	shelf		???	46
redstripe rockfish	Sebastes proriger	Rockfish	shelf	partial	???	102
rosethorn rockfish	Sebastes helvomaculatus	Rockfish	shelf		???	24
rosy rockfish	Sebastes rosaceus	Rockfish	shelf		???	1
silvergray rockfish	Sebastes brevispinis	Rockfish	shelf	partial	???	275
speckled rockfish	Sebastes ovalis	Rockfish	shelf		???	4
squarespot rockfish	Sebastes hopkinsi	Rockfish	shelf		???	0
starry rockfish	Sebastes constellatus	Rockfish	shelf		???	7
stripetail rockfish	Sebastes saxicola	Rockfish	shelf		???	20
tiger rockfish	Sebastes nigrocinctus	Rockfish	shelf		???	1
vermilion rockfish	Sebastes miniatus	Rockfish	shelf		???	27
widow rockfish	Sebastes entomelas	Rockfish	shelf	full	below	3893
yelloweye rockfish	Sebastes ruberrimus	Rockfish	shelf	partial	???	110
yellowmouth rockfish	Sebastes reedi	Rockfish	shelf		???	54
yellowtail rockfish	Sebastes flavidus	Rockfish	shelf	full	near	2889
Jonoman roomon		1 Coldier	Chief		noui	2000
unspecified nearshore/she			1699			
finescale codling	Antimora microlepis	Misc.	misc		???	?
ratfish	Hydrolagus colliei	Misc.	misc		???	0
ration	nyarolagao comer	14100.	11100			Ū
leopard shark	Triakis semifasciata	Shark	misc		???	?
soupfin shark	Galeorhinus zyopterus	Shark	misc		???	?
spiny dogfish	Squalus acanthias	Shark	misc		???	461
unspecified shark						1027
big skate	Raja binoculata	Skate	misc		???	?
California skate	Raja inornata	Skate	misc		???	?
longnose skate	Raja rhina	Skate	misc		???	?
unspecified skate	Naja mina	Shale	11150		:::	، 1175
unspeuneu snale						1175

miscellaneous groundfish

1397

(1) Full assessments provide information on the abundance of the stock relative to historical and target levels, and provide information on current potential yield. Partial assessments do not have enough data to provide this full assessment. Within the range of full assessments, there is a wide range of data availability and resulting assessment certainty.

(2) Status of species is identified relative to target abundance levels, typically 35-40% of unfished levels. Overfished stocks are below 25% of unfished levels.

(3) Landed commercial catch in 1998 from PacFIN. For rockfish, the catch reported here is the sum of catch broken out to species from species composition samples plus recorded catch for species with required sorting. This leaves 1699 mtons of catch of unspecified rockfish species, primarily composed of the many species for which there is no stock assessment.