
Strategy for Stewardship



U.S. Department of Commerce

National Oceanic and Atmospheric Administration

National Ocean Service

Office of Ocean and Coastal Resource Management

Marine Sanctuaries Division

Environmental
Impact Statement/
Draft Supplemental
Management Plan

EXECUTIVE SUMMARY

The Florida Keys National Marine Sanctuary (FKNMS), working in cooperation with the State of Florida, the Gulf of Mexico Fishery Management Council, and the National Marine Fisheries Service, proposes to establish a 151 square nautical mile "notake" ecological reserve to protect the critical coral reef ecosystem of the Tortugas, a remote area in the western part of the Florida Keys National Marine Sanctuary. The reserve would consist of two sections, Tortugas North and Tortugas South, and would require an expansion of Sanctuary boundaries to protect important coral reef resources in the areas of Sherwood Forest and Riley's Hump.

An ecological reserve in the Tortugas will preserve the richness of species and health of fish stocks in the Tortugas and throughout the Florida Keys, helping to ensure the stability of commercial and recreational fisheries. The reserve will protect important spawning areas for snapper and grouper, as well as valuable deepwater habitat for other commercial species. Restrictions on vessel discharge and anchoring will protect water quality and habitat complexity. The proposed reserve's geographical isolation will help scientists distinguish between natural and human-caused changes to the coral reef environment.

Protecting Ocean Wilderness

Creating an ecological reserve in the Tortugas will protect some of the most productive and unique marine resources of the Sanctuary. Because of its remote location 70 miles west of Key West and more than 140 miles from mainland Florida, the Tortugas region has the best water quality in the Sanctuary. Healthy baitfish populations support thriving seabird communities, including sooty and noddy terns, masked boobies and the only roosting population of magnificent frigate birds in the continental U.S. Due to its location at the juncture of several major ocean currents, the Tortugas has a high potential for exporting the larvae of fish, lobster, and other marine organisms downstream to the Keys and the east coast of Florida.

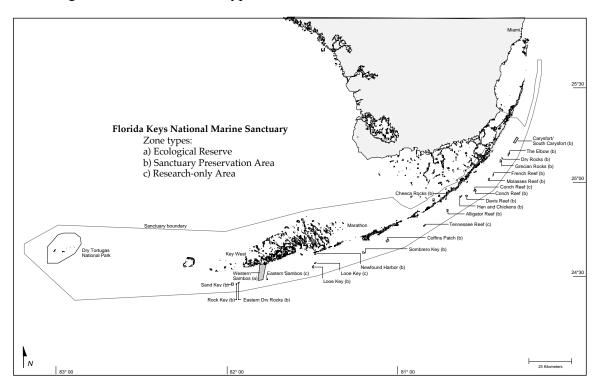
The Tortugas reefs also boast the healthiest coral in the region. In the area dubbed "Sherwood Forest," coral cover often exceeds 30%, compared to an average of 10% elsewhere in the Florida Keys. The well-developed reef forms a false bottom, interspersed with gorgonian-forests, sponges, and black corals. Scientists examining one bizarre, mushroom-shaped coral, characteristic of Sherwood Forest, found it to be approximately 400 years old. Other areas contain high relief pinnacles that protrude like

mountains upward from the seafloor, providing ideal habitat for a diverse array of fish. Organisms rarely seen elsewhere in the Keys, such as crinoids (feather stars) and black corals, occur on Tortugas reefs, as well as some species found only in the Tortugas such as the red-tailed triggerfish.

Threats to the Tortugas resources exist and are on the increase. Commercial and recreational fishing pressure has reduced the average size of black grouper in the Tortugas from 22.5 lbs. to 9 lbs. The Sanctuary has prohibited anchoring by freighters on the lush reefs of Tortugas Bank, but other parts of the region are still threatened by damage from anchors weighing several tons. Visitation to the Dry Tortugas National Park indicates a dramatic upward trend, from 18,000 visitors in 1984 to 72,000 in 1998. Continued pressures on this remote area are likely to intensify with improved navigational technology and faster boats.

No-Take Areas in the Florida Keys National Marine Sanctuary

The 2,800 square nautical mile Florida Keys National Marine Sanctuary was established in 1990 to ensure the sustainability of the marine environment by balancing resource protection with compatible resource use. Congress directed the Sanctuary to look at marine zoning as one way to achieve this goal. Like zoning on land, marine zoning designates different areas for different uses. "No-take" areas, which are closed to the taking of marine life, are one type of marine zone.



While no-take areas are a relatively new concept in the United States, resource managers worldwide have used them successfully to protect species diversity, replenish fish populations, and provide opportunities for education and research. Reserves provide protection to species not covered by traditional commercial and recreational fishing regulations. They protect habitat and food that fish and other creatures need to survive.

In 1997, the Sanctuary implemented a groundbreaking marine zoning plan featuring a network of 23 no-take areas that protect much of the critical shallow reef habit. However, the Sanctuary delayed implementation of the ecological reserve proposed for the Tortugas in response to public comments indicating that the proposed boundaries did not include the most significant coral reef resources and would cause serious economic harm to commercial fishermen. Instead, the Sanctuary's final management plan called for a collaborative initiative bringing together all stakeholders to draft boundaries for the Tortugas reserve.

A Collaborative Process to Design the Tortugas Ecological Reserve

To develop a preferred alternative for the reserve, the Sanctuary convened a 25-member Working Group composed of commercial and recreational fishers, divers, conservationists, scientists, concerned citizens, and government agencies. The Working Group used the best available information to develop a range of alternatives and recommend a preferred alternative to the State of Florida and Sanctuary Advisory Council (SAC). The Working Group used an "ecosystem approach," recommending alternatives based on natural resources rather than jurisdictional boundaries.

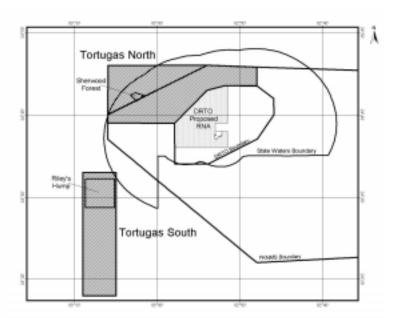
The Working Group gathered ecological and socioeconomic information through two forums, a site characterization document, and the firsthand experiences of commercial and recreational fishermen and others. The Sanctuary also held a series of public scoping meetings throughout South Florida in the fall of 1998 to gather input. In May 1999, the Working Group reached a consensus on proposed boundaries and regulations for the reserve. In June 1999, the Sanctuary Advisory Council unanimously approved their proposal.

The Tortugas Ecological Reserve Proposal

The preferred alternative for the Tortugas Ecological Reserve, contained in a Draft Supplemental Environmental Impact Statement (DSEIS), would expand the boundary of the Sanctuary by approximately 96 square nautical miles to include two significant coral reef areas known as Sherwood Forest and Riley's Hump and establish a Tortugas

Ecological Reserve of approximately 151 square nautical miles in two sections. The area of the proposed Tortugas Ecological Reserve surrounding Sherwood Forest would encompass approximately 91 square nautical miles and would be called Tortugas North; the area surrounding Riley's Hump would encompass approximately 60 square nautical miles and would be called Tortugas South. This alternative would expand the boundary of the Sanctuary in its northwesternmost corner by approximately 36 square nautical miles to include Sherwood Forest and would expand the boundary in the south by adding a noncontiguous area of approximately 60 square nautical miles to include Riley's Hump. The Tortugas North section would incorporate approximately 55 square nautical miles of the existing Sanctuary.

The preferred regulatory alternative contained in the DSEIS would apply existing Sanctuary-wide and existing ecological reserve regulations to Tortugas North and South; prohibit anchoring in, prohibit mooring by vessels more than 100 ft in length overall, and control access to Tortugas North and South via permit.



In addition, a simple, no-cost permit system would govern access to both Tortugas North and Tortugas South. By issuing permits, the Sanctuary can ensure that all vessels visiting the reserve have access to mooring buoys. The system will ease the task of enforcement in this remote region by providing officers with a list of vessels with permits to moor in the reserve. Vessels would be required to call in upon entering and leaving the reserve.

NOAA believes that this preferred alternative would adequately protect the nationally significant coral reef resources of the Tortugas region and fulfill the objectives of the Florida Keys National Marine Sanctuary and Protection Act (FKNMSPA) and the National Marine Sanctuaries Act (NMSA). The preferred alternative is of sufficient size and imposes adequate protection measures to achieve the goals and objectives of the FKNMSPA and the NMSA while not unduly impacting user groups. While the Working Group and Sanctuary Advisory Council recommended applying the existing ecological reserve regulations, NOAA believes that the more protective approach of the preferred alternative is warranted because of the threat to coral reef resources posed by the anchoring of vessels and the difficulty of enforcing regulations in this remote area, particularly Tortugas South. Coral cover is so high and water depths so deep in the Tortugas that anchoring without damaging coral is virtually impossible. Enforcement would be greatly facilitated by the notice of user presence that would be provided to the FKNMS by the permit requirement.

Socioeconomic Impacts

As required by the National Environmental Policy Act of 1969 (NEPA), the FKNMS has evaluated the environmental and socioeconomic consequences of the boundary and regulatory alternatives proposed for the Tortugas Ecological Reserve. Ecologically, the reserve would provide significant protection of coral reef resources, deepwater fish habitats, and known fish spawning areas.

Socioeconomic impacts, determined by analyzing the costs and benefits of no-take regulations on various industries, indicate moderate impacts on fishermen, mostly lobster and handline fishermen, and minimal impacts on recreational fishermen, commercial shippers, and treasure salvors. The potential for benefits to nonconsumptive users and the scientific community is high due to the educational and research value of an ecological reserve. Positive effects to surrounding areas through long-term fisheries replenishment are also likely.

Commenting on the Proposal

The Sanctuary encourages the public to comment on the alternatives contained in the Draft Supplemental Environmental Impact Statement (DSEIS). Comments will be accepted until July 31, 2000 and may be submitted in writing to Mr. Billy Causey, Sanctuary Superintendent, Florida Keys National Marine Sanctuary, P. O. Box 500368, Marathon, FL 33050 or by facsimile to (305) 743-2357. For more information or to

obtain a copy of the DSEIS call (305) 743-2437. Copies of the DSEIS may be obtained on the Internet at http://www.fknms.nos.noaa.gov/tortugas.

The Sanctuary will hold a series of public hearings throughout South Florida to accept comments on the DSEIS in conjunction with the National Park Service/Dry Tortugas National Park, Florida Fish and Wildlife Conservation Commission, and the Gulf of Mexico Fishery Management Council. Meeting dates, locations, and times are listed below. Presentations on the Tortugas Ecological Reserve proposal and the Dry Tortugas National Park General Management Plan revisions will occur at 3:30 p.m. and again at 6:00 p.m. at all Florida meetings, and at 2:30 p.m. at the Washington, DC meeting.

June 12, 2000	Homestead Senior High School	3:00 - 8:00 p.m.
	SE 12 th Avenue	
	Homestead, FL	
	Main Cafeteria	
June 13, 2000	Comfort Inn Executive Suites	3:00 – 8:00 p.m.
	3860 Toll Gate Blvd.	
	Naples, FL	
	2nd Floor Conference Room	
	(941) 353-9500	
June 14, 2000	University of South Florida	3:00 – 8:00 p.m.
	Campus Activities Center	
	2 nd Street and 6 th Avenue South	
	St. Petersburg, FL	
	CAC Central Room	
	(727) 553-1598	
June 21, 2000	The Sombrero Country Club	3:00 – 8:00 p.m.
,	4000 Sombrero Blvd.	1
	Marathon, FL	
	Nautilus Room	
	(305) 743-2551	
	(303) 7 13 2331	
June 22, 2000	Holiday Inn Beachside	3:00 – 8:00 p.m.
	3841 N. Roosevelt Blvd.	eree priin
	Key West, FL	
	Main Ballroom	
	(305) 294-2571	

July 11, 2000 U.S. Commerce Bldg. 2:00 – 5:00 p.m. First Floor HCHB Auditorium Washington, DC

After the public comment period closes, the Sanctuary will evaluate comments and respond to them in a Final Supplemental Environmental Impact Statement. The Sanctuary then will publish final regulations implementing the reserve.

The marine resources of the Tortugas are the crown jewel of the Florida Keys and represent one of America's last wild ocean places. NOAA believes that the proposed ecological reserve would ensure that the beautiful coral communities and other marine habitats of the Tortugas would be protected in perpetuity for this and future generations. NOAA encourages public participation and comments regarding this proposed action.

Acknowledgements

The FKNMS staff wish to thank everyone who has participated in the development of this plan, especially members of the public who gave of their time to offer objective and useful input during the Sanctuary Advisory Council meetings, Working Group meetings and public scoping meetings.

Special thanks go to the members of the Tortugas 2000 Working Group for their major contribution to the design of the ecological reserve. Their diligent work and sacrifice of time and expenses is greatly appreciated.

List of Preparers

Benjamin D. Haskell, Science Coordinator, FKNMS

Vernon R. Leeworthy, Chief Economist, NOAA National Ocean Service

Peter C. Wiley, Economist, NOAA National Ocean Service

Theodore M. Beuttler, Attorney-Advisor, NOAA Office of General Counsel

Mark R. Haflich, Senior Regulatory Counsel, Department of Commerce

Erik Franklin, GIS analyst, FKNMS

ABSTRACT

The Florida Keys National Marine Sanctuary, working in cooperation with the State of Florida, the Gulf of Mexico Fishery Management Council, and the National Marine Fisheries Service, proposes to establish a 151 square nautical mile no-take ecological reserve in the remote, westernmost portion of the Florida Keys National Marine Sanctuary. The proposed reserve would include an expansion of the Sanctuary's boundary to protect important coral reef resources in two areas known as Sherwood Forest and Riley's Hump. This action is necessary to comprehensively protect some of the healthiest and most diverse coral reefs in the Florida Keys. Without the protection that would be provided by the proposed no-take and no-anchoring regulations, this deepwater coral reef community will continue to be degraded by activities such as anchoring and fishing. Degradation of this special part of the ecosystem jeopardizes its integrity in addition to the ability of Americans to experience and learn from a relatively healthy coral reef ecosystem. Establishment of an ecological reserve for the Tortugas area was proposed in the draft environmental impact statement /draft management plan for the Sanctuary. The reserve was not established because public comment indicated that the proposed boundary would not protect the most significant coral reef resources and identified serious adverse economic impacts from the then proposed boundary and then proposed no-take regulations. The proposed boundary and no-take regulations have been revised and this draft supplemental environmental impact statement/draft supplemental management plan supplements the FEIS/MP accordingly. Much of the discussion of the Sanctuary, its resources, and its goals references the FEIS/MP.

- Part I of this DSEIS/DSMP establishes the need and purpose for this action.
- Part II discusses the history of zoning in the FKNMS and how ecological reserves can be used to help achieve the objectives of the Sanctuary.
- Part III describes the area and environment that are the subject of the proposed reserve.
- Part IV examines the alternatives, including the preferred alternative.
- Part V describes the environmental and socioeconomic consequences of each alternative.
- Part VI presents the selection of preferred boundary and regulatory alternative for the proposed ecological reserve.
- Part VII provides a draft supplemental management plan for the ecological reserve.

• Appendices provide supporting information.

Lead Agency: U.S. Department of Commerce

National Oceanic and Atmospheric Administration

National Ocean Service

Office of Ocean and Coastal Resource Management

Marine Sanctuaries Division

Contact: Billy D. Causey, Sanctuary Superintendent

NOAA/Florida Keys National Marine Sanctuary

P.O. Box 500368

Marathon, Florida 33050

(305) 743-2437

TABLE OF CONTENTS

PART I: NEED AND PURPOSE FOR THE ACTION	1
RELATIONSHIP TO OTHER PLANNING EFFORTS WITH THIS DSEIS/SMP	3
PART II: ECOLOGICAL RESERVES AS A MANAGEMENT TOOL	<u>,</u> 5
HISTORY AND PERFORMANCE OF NO-TAKE AREAS IN THE FKNMS	6
PART III: DESCRIPTION OF THE AFFECTED ENVIRONMENT A RESOURCE ASSESSMENT REPORT	
Introduction	11
GEOLOGY	13
PHYSICAL OCEANOGRAPHY AND RECRUITMENT PATHWAYS	17
BENTHIC HABITATS	21
FISH COMMUNITIES AND FISHERIES	
Seabirds	42
MARINE REPTILES AND MAMMALS	43
SUBMERGED CULTURAL RESOURCES	45
HUMAN ACTIVITIES	45
PART IV: ALTERNATIVES INCLUDING THE PROPOSED ACTIO	N 61
INTRODUCTION TO THE DEVELOPMENT OF BOUNDARY AND REGULATORY	
ALTERNATIVES	61
CHRONOLOGY OF THE PROCESS	61
SITE CHARACTERIZATION AND GEOGRAPHIC INFORMATIONS SYSTEMS	63
BUILDING CONSENSUS	64
SANCTUARY ADVISORY COUNCIL RECOMMENDATION	68
DEVELOPMENT OF SANCTUARY STAFF BOUNDARY ALTERNATIVES	68
PART V: ENVIRONMENTAL AND SOCIOECONOMIC CONSEQU	ENCES
OF BOUNDARY AND REGULATORY ALTERNATIVES	82
Environmental Consequences	82
SOCIOECONOMIC CONSEQUENCES OF BOUNDARY AND REGULATORY	
ALTERNATIVES	87
PART VI: SELECTION OF THE PREFERRED ALTERNATIVE	179
Introduction	179
Presented Alternative	170

GENERAL RATIONALE	179
COMPARISON OF ALTERNATIVES	180
PART VII: DRAFT SUPPLEMENTAL MANAGEMENT PLAN	184
ADMINISTRATIVE ACTION PLAN	184
EDUCATION AND OUTREACH ACTION PLAN	185
ENFORCEMENT ACTION PLAN	185
MOORING AND BOUNDARY BUOY ACTION PLAN	185
REGULATORY ACTION PLAN	185
RESEARCH AND MONITORING ACTION PLAN	186
REFERENCES	187
GLOSSARY	194
APPENDICES	201
APPENDIX A: EXECUTIVE ORDER 13089: CORAL REEF PROTECTION	201
APPENDIX B: EXECUTIVE ORDER 12898: ENVIRONMENTAL JUSTICE	202
APPENDIX C. REGULATIONS	203
APPENDIX D: WORKING GROUP MEMBERSHIP	220
APPENDIX E: LIST OF AGENCIES AND PERSONS CONSULTED	221
APPENDIX F: SUMMARY OF PUBLIC SCOPING COMMENTS ON THE ECOLOG	HCAL
RESERVE	222
APPENDIX G. NMFS RATIONALE FOR IMPLEMENTING THE TORTUGAS EC	COLOGICAL
RESERVE	224
APPENDIX H: NO-TAKE RESERVE NETWORKS: SUSTAINING FISHERY POP	ULATIONS
AND MARINE ECOSYSTEMS	226
FISHERIES	227
FISHERY MANAGEMENT	228
OTHER THREATS TO MARINE ECOSYSTEMS	229
Marine reserves	229
BENEFITS OF NO-TAKE RESERVE NETWORKS	231

LIST OF FIGURES

FIGURE 1. EXISTING ZONE NETWORK IN THE FLORIDA KEYS NATIONAL MARINE SANCTUARY	9
FIGURE 2. MAP SHOWING AN EXAGGERATED, THREE-DIMENSIONAL RENDERING OF THE OCEAN FLOOR WITH	Н
THE LOCATION OF THE DRY TORTUGAS, TORTUGAS BANK, AND RILEY'S HUMP	12
FIGURE 3. MAP SHOWING THE LOCATION OF THE DRY TORTUGAS, TORTUGAS BANK, AND RILEY'S HUMP.	
ALSO SHOWN ARE THE LOCATIONS OF THE SEISMIC PROFILES ILLUSTRATED IN FIGURES 4 AND 5.	
CONTOURS ARE IN METERS BELOW SEA LEVEL.	14
FIGURE 4. SEA-LEVEL RECORD BASED ON DIRECT INDICATORS (CORAL REEFS) AND PROXY INDICATORS	15
FIGURE 5. HIGH RESOLUTION SEISMIC PROFILE ACROSS TORTUGAS BANK	16
FIGURE 6. SEISMIC PROFILE ACROSS RILEY'S HUMP.	17
FIGURE 7. EXAMPLES OF THE TRACKS OF SEVERAL CURRENT DRIFTERS	17
FIGURE 8. SCHEMATIC OF POTENTIAL RECRUITMENT PATHWAYS FOR VARIOUS LARVAE SPAWNED LOCALL	Y
IN THE DRY TORTUGAS AND FLORIDA KEYS	19
FIGURE 9. SATELLITE DRIFTER TRACK #2311	21
FIGURE 10. TYPICAL CORAL FORMATIONS FOUND IN SHERWOOD FOREST	33
FIGURE 11. MAP SHOWING THE RECOVERY LOCATIONS OF DRIFTER BOTTLES	38
FIGURE 12. STATUS OF THE SNAPPER-GROUPER COMPLEX IN THE FLORIDA KEYS	40
FIGURE 13. FORAGING RANGE OF THE SOOTY TERN (STERNA FUSCATA)	43
FIGURE 14. GREEN (CHELONIA MYDAS) AND LOGGERHEAD (CARETTA CARETTA) TURTLE NESTING ACTIVITY	ГΥ
IN THE DRTO	44
FIGURE 15. TORTUGAS ECOLOGICAL RESERVE STUDY AREA (TERSA)	46
FIGURE 16. RECREATIONAL CHARTER FISHING ACTIVITY IN THE TORTUGAS REGION IN 1998	48
FIGURE 17. RECREATIONAL CHARTER DIVING (NON-CONSUMPTIVE) ACTIVITY IN THE TORTUGAS REGION IN	N
1998	49
FIGURE 18. RECREATIONAL CHARTER DIVING FOR LOBSTER ACTIVITY IN THE TORTUGAS REGION IN 1998	50
FIGURE 19. RECREATIONAL CHARTER SPEARFISHING ACTIVITY IN THE TORTUGAS REGION IN 1998	51
FIGURE 20. COMMERCIAL HANDLINE FISHING (REEF FISH) ACTIVITY IN THE TORTUGAS REGION IN 1998	53
FIGURE 21. COMMERCIAL HANDLINE FISHING (KING MACKEREL) ACTIVITY IN THE TORTUGAS REGION IN	
1998	54
FIGURE 22. COMMERCIAL SHRIMP TRAWLING ACTIVITY IN THE TORTUGAS REGION IN 1998	55
FIGURE 23. COMMERCIAL LOBSTER TRAPPING ACTIVITY IN THE TORTUGAS REGION IN 1998	56
FIGURE 24. UNDERWATER PHOTO OF THE ANCHOR OF THE MERCHANT VESSEL LIKA	58
FIGURE 25. GRAPHIC DEPICTING LOCATION OF AREA TO BE AVOIDED BUFFER SURROUNDING THE DRTO	
AND THE TORTUGAS BANK NO ANCHOR AREA	59
FIGURE 26. POTENTIAL BOUNDARY ALTERNATIVES DEVELOPED AT THE APRIL 99 WG MEETING	66
FIGURE 27. PREFERRED ALTERNATIVE RECOMMENDED AT THE MAY 99 WG MEETING.	67
FIGURE 28. BOUNDARY ALTERNATIVE II.	70
FIGURE 29. BOUNDARY ALTERNATIVE III (PREFERRED BOUNDARY ALTERNATIVE).	71
FIGURE 30. BOUNDARY ALTERNATIVE IV.	72
FIGURE 31. BOUNDARY ALTERNATIVE V SHOWING PROPOSED ECOLOGICAL RESERVE AND BOUNDARY	
EXPANSION	73
FIGURE 32. PROPOSED SANCTUARY BOUNDARY EXPANSION (DENOTED IN DARK GRAY ON MAP) FOR	
BOUNDARY ALTERNATIVES III AND IV	74
FIGURE 33 SIDE-RY-SIDE COMPARISON OF ALL FOUR ROLINDARY ALTERNATIVES	75

FIGURE 34. TORTUGAS ECOLOGICAL RESERVE STUDY AREA	91
FIGURE 35. PREFERRED ALTERNATIVE.	180

LIST OF TABLES

Table 1. Marine habitats, Dry Tortugas National Park	23
TABLE 2. SEAGRASSES IN THE DRY TORTUGAS NATIONAL PARK	24
TABLE 3. TAXONOMIC LIST OF FIRE AND STONY CORALS IN THE DRY TORTUGAS	26
TABLE 4. TAXONOMIC LIST OF OCTOCORALS OBSERVED FROM DRY TORTUGAS	30
TABLE 5. PERCENT COVER OF THE BENTHIC HABITATS IN THE TORTUGAS REGION	34
TABLE 6. TROPHIC CLASSIFICATIONS OF FISH IN THE TORTUGAS	36
TABLE 7. MIGRATORY PELAGIC FISH SPECIES LIKELY TO BE FOUND IN THE TORTUGAS REGION	41
TABLE 8. SEATURTLES FOUND IN THE TORTUGAS REGION	44
TABLE 9. RESOURCE MANAGEMENT AGENCIES WITH JURISDICTION IN THE TORTUGAS	45
TABLE 10. WORKING GROUP MEETINGS.	62
TABLE 11. INFORMATION PROVIDED TO WORKING GROUP.	62
TABLE 12. CRITERIA DEVELOPED AT THE FEBRUARY 1999 WG MEETING.	64
TABLE 13. CRITERIA WEIGHTING PROFILE DEVELOPED AT THE APRIL 1999 WG MEETING	65
TABLE 14. COMPARISON OF BOUNDARY ALTERNATIVES BY PHYSICAL ATTRIBUTES	69
TABLE 15. BOUNDARY ANALYSIS SUMMARY: TERSA- CONSUMPTIVE RECREATION	94
TABLE 16. BOUNDARY ANALYSIS SUMMARY: ALTERNATIVE II – CONSUMPTIVE RECREATION	94
TABLE 17. BOUNDARY ANALYSIS SUMMARY: ALTERNATIVE III - CONSUMPTIVE RECREATION	96
TABLE 18. BOUNDARY ANALYSIS SUMMARY: ALTERNATIVE IV - CONSUMPTIVE RECREATION	97
TABLE 19. BOUNDARY ANALYSIS SUMMARY: ALTERNATIVE V - CONSUMPTIVE RECREATION	98
TABLE 20. CALCULATION OF MAXIMUM POTENTIAL MARKET ECONOMIC LOSSES: CONSUMPTIVE	
RECREATION	98
TABLE 21. SUMMARY OF MAXIMUM TOTAL POTENTIAL LOSS FROM DISPLACEMENT: CONSUMPTIVE	
RECREATION	98
TABLE 22. COMPARISON TO THE ECONOMIC CONTRIBUTION OF VISITORS TO FLORIDA KEYS, MONROE	
COUNTY	99
TABLE 23. NON-CONSUMPTIVE DIVING.	104
TABLE 24. TERSA CATCH POTENTIALLY LOST FROM DISPLACEMENT, 1997.	105
TABLE 25. MAXIMUM POTENTIAL LOSSES TO THE COMMERCIAL FISHERIES FROM DISPLACEMENT	106
TABLE 26. PROFILE OF TERSA FISHERMEN COMPARED TO OTHER KEYS FISHERMEN	111
TABLE 27. COMPARISON OF NONUSE ECONOMIC VALUES WITH CONSUMER'S SURPLUS AND ECONOMIC	RENTS
FROM THE RECREATION INDUSTRY AND COMMERCIAL FISHERIES: ASSUMING MAXIMUM POTENT	IAL
LOSSES AND WITHOUT CONSIDERING MITIGATING FACTORS.	124
TABLE 28. IMPACTS ON SMALL BUSINESSES.	138

PART I: NEED AND PURPOSE FOR THE ACTION

The Florida Keys National Marine Sanctuary, working in cooperation with the State of Florida, the Gulf of Mexico Fishery Management Council, and the National Marine Fisheries Service, proposes to establish a no-take ecological reserve in the Tortugas region of the Florida Keys. The purpose of this reserve is to protect nationally significant coral reef resources and to protect an area that serves as a source of biodiversity for the rest of the Sanctuary as well as the southwest shelf of Florida. Establishment of the proposed reserve would include expansion of the Sanctuary boundary to ensure sensitive coral habitats lying outside the existing boundary of the Sanctuary are protected.

The FKNMS, which was designated by the Florida Keys National Marine Sanctuary and Protection Act (FKNMSPA, Pub. L. 101-605) on November 16, 1990, consists of approximately 2800 square nautical miles (9500 square kilometers) of coastal and oceanic waters, and the submerged lands thereunder, surrounding the Florida Keys and the Dry Tortugas. These waters contain the marine equivalent of tropical rain forests in that they support high levels of biological diversity, are fragile and easily susceptible to damage from human activities, and possess high value to human beings if properly conserved. These environments support a vibrant tourist-based economy worth over \$1.2 billion per year. The management plan (MP) for the Sanctuary was implemented by regulations that became effective on July 1, 1997. The Sanctuary's purpose is to ensure sustainable use of the Keys' marine environment by achieving a balance between comprehensive resource protection and multiple, compatible uses of those resources.

The FKNMS currently contains a network of 23 no-take zones, one of which is an ecological reserve (Western Sambo Ecological Reserve). This proposal would establish a second ecological reserve to protect the nationally significant coral reef resources of the Tortugas area. This proposal is being made to further the objectives of the National Marine Sanctuaries Act (NMSA) (16 U.S.C. §§ 1431 *et seq.*) and the FKNMSPA and to meet the objectives of Executive Order 13089, Coral Reef Protection.

Since 1991, the National Oceanic and Atmospheric Administration (NOAA) has been concerned about the need to better protect the Tortugas area. This need is documented in the Draft and Final Environmental Impact Statement (EIS)/Management Plans for the Sanctuary (DOC 1995 and 1996). In the Draft Environmental Impact Statement and Draft Management Plan (DEIS/DSMP), the NOAA proposed a boundary for a 110 square nautical mile Replenishment Reserve (Ecological Reserve) in the Tortugas to protect significant coral resources while minimizing or avoiding adverse

impacts to users. Public comment indicated that the then proposed boundary would not protect the most significant coral reef resources and identified serious adverse economic impacts from the then proposed boundary and then proposed no-take regulations. Consequently, NOAA neither chose a boundary nor established and implemented regulations for the Tortugas Ecological Reserve but committed in the MP to redesign the reserve and establish and implement it. NOAA stated in the MP its intention to undertake a process to determine the final boundary for the Tortugas Ecological Reserve in coordination with the National Park Service (NPS) which is presently revising its management plan for the Dry Tortugas National Park (DRTO). To identify the final boundary, NOAA stated that it and the NPS would use the information gathered as part of the public review of the DMP and hold workshops with users, agency representatives, environmental organizations, and the public. NOAA stated that prior to making a final decision, NOAA and the NPS would publish the final boundary for public comment (DOC 1996, Vol. I, p. 261).

The Sanctuary Advisory Council (SAC) in February 1998 established an *ad hoc* Working Group (WG), composed of stakeholders and government representatives including the NPS, to recommend a boundary for the reserve. After meeting five times over the course of a year, the WG came to full consensus on recommending a preferred boundary to the SAC that, in turn, recommended the same preferred boundary to NOAA and the State of Florida. This DSEIS/DSMP is a result of the SAC's recommendation.

The Tortugas is located in the westernmost portion of the FKNMS approximately 70 miles west of Key West. It contains the healthiest coral reefs found in the Sanctuary. Coral pinnacles as high as forty feet with the highest coral cover (>30%) found in the Keys jut up from the ocean floor. These coral formations are bathed by some of the clearest and cleanest waters found in the Florida Keys. This occurs where the tropical waters of the Caribbean mingle with the more temperate waters of the Gulf of Mexico. The Tortugas is in a very strategic position oceanographically that makes it an ideal location for an ecological reserve. It is both a source (where marine life is produced) and a sink (where marine life settles) for a range of diverse marine organisms.

Despite the Tortugas' beauty and productivity, it has been exploited for decades, greatly diminishing its potential as a source of larval recruits to the downstream portion of the Florida Keys and to itself. Fish and lobster populations have been significantly depleted thus threatening the integrity and natural dynamics of the ecosystem. Anchoring by large freighters is destroying large areas of coral reef habitat that provide the foundation for economically important fisheries.

Visitation to the Tortugas region has increased dramatically over the past 10 years. In the DRTO, visitation increased 400% over the 14-year period between 1984 and 1998. The population of South Florida is projected to increase from the current 6.3 million people to over 12 million by 2050. With continued technological innovations such as global positioning systems (GPS), electronic fish finders, better and faster vessels, this increase in population will translate to more pressure on the resources in the Tortugas.

By designating this area an ecological reserve, NOAA hopes to create a seascape of promise—a place where the ecosystem's full potential can be realized and a place that humans can experience, learn from and respect. This goal is consistent with Executive Order 13089 on coral reef protection and the U.S. Coral Reef Task Force recommendations.

This DSEIS/DSMP supplements the FEIS/MP for the Sanctuary. Further, because this proposed reserve includes a Sanctuary boundary expansion, this DSEIS/DSMP is developed pursuant to section 304(a)(2) of the NMSA, 16 U.S.C. 1434(a)(2), consistent with, and in fulfillment of, the requirements of the National Environmental Policy Act (NEPA) of 1969.

Relationship to other planning efforts with this DSEIS/SMP

There are four other planning efforts underway in conjunction with the effort described in this document to ensure comprehensive protection of the unique resources of the Tortugas region.

- The National Park Service is revising the General Management Plan for the DRTO that will include in the preferred alternative a proposal to create a Research/Natural Area (RNA) within the Park. The proposed boundary and regulations for the RNA will be compatible with NOAA's proposed ecological reserve. The boundary for the proposed RNA is depicted in the maps contained in this document for the purpose of providing the public a comprehensive view of what is proposed for the region. The Park's proposal is not considered in the analysis contained in this document.
- Under the Magnuson-Stevens Fishery Conservation and Management Act (Magnuson-Stevens Act), the Gulf of Mexico Fishery Management Council (GMFMC) has primary federal responsibility and expertise for the development of fishery management plans (FMPs) throughout the Gulf of Mexico and has developed an Essential Fish Habitat Amendment to the Gulf of Mexico Fishery Management Plan (GMFMP) which includes the area of the proposed Tortugas Ecological Reserve.

The GMFMP is implemented by regulations promulated by the National Marine Fisheries Service (NMFS) (50 CFR 622). At the GMFMC's meeting on November 9, 1999, the FKNMS and NMFS requested that the GMFMC take steps to prohibit fishing, consistent with the purpose of the proposed ecological reserve. The GMFMC accepted this request and is now working toward amending the GMFMP to prohibit fishing in the proposed area. At its meeting on March 21, 2000, the GMFMC considered an options paper on the proposed Tortugas Ecological Reserve and voted to proceed with a preferred alternative that was consistent with the no-take status of an ecological reserve. Based on the GMFMC's action, the regulations for the ecological reserve proposed by the FKNMS would also prohibit fishing. Because the GMFMC's action is not yet final and NMFS has not issued final regulations to implement the action, the proposed ecological reserve regulations would state that fishing would be prohibited in the Tortugas Ecological Reserve except to the extent authorized by 50 CFR Parts 622 and 635 (it is anticipated that the GMFMC's action and NMFS implementation would prohibit fishing in the location of the proposed Tortugas Ecological Reserve). The FKNMS regulations prohibiting fishing would be consistent with the GMFMC's preferred alternative.

- NMFS is amending the Fishery Management Plan for Atlantic Tunas, Swordfish, and Sharks to be consistent with the no-take status of an ecological reserve.
- The State of Florida is drafting fishing regulations to prohibit fishing in those portions
 of Tortugas North that lie within State waters. Sanctuary regulations implementing
 the reserve would not become effective in State waters until approved by the State of
 Florida.

Combined with the establishment of the proposed ecological reserve, these actions would result in comprehensive protection for the nationally significant coral reef habitats from shallow to deep water extending from the Park into Sanctuary and GMFMC waters.

PART II: ECOLOGICAL RESERVES AS A MANAGEMENT TOOL

An ecological reserve is a type of no-take area that has been used in the Florida Keys National Marine Sanctuary since 1997. The term "ecological reserve" is used interchangeably with "no-take zones" in this document to refer to special areas of the ocean set aside from consumptive activities. Both terms are synonomous with "marine reserves" used internationally to describe these special management areas.

No-take areas or marine reserves are increasing in popularity as tools for marine conservation and fisheries management (PDT 1990, Roberts *et al.* 1995). In the face of extreme uncertainty about the dynamics of fisheries or ecosystems even after more than 20 years of intensive management and modeling, no-take areas offer a more simplified approach for the conservation and sustainable use of marine resources (Lauck *et al.* 1998).

No-take areas are important for establishing reference or control sites from which to gauge the effect of human impacts on the ecosystem. Until 1997 there were no undisturbed sites in the Florida Keys where researchers could compare the functioning of a natural system versus a disturbed system. It is easier to effectively manage human activities when the cumulative and cascading effects of those activities can be compared to reference areas where human activities are restricted.

Appendix H of this DSEIS/DSMP is a reproduction of a peer-reviewed paper on notake reserve networks that appeared in the November 1999 issue of the American Fisheries Society's journal Fisheries. It summarizes the rationale and benefits of no-take areas and is reproduced here because of its relevancy to NOAA's proposal and the notake zones in the FKNMS. The authors make a strong case for the need for no-take areas as a precautionary strategy to complement traditional fishery management practices. "Clearly, improved management approaches are required to sustain fisheries and effectively protect U.S. marine ecosystems and the goods and services they provide." (Murray et al. 1999). In describing increasing human threats to marine ecosystems, the authors point out that whereas plants and herbivores are generally exploited on land, top predators are generally exploited in the ocean. The removal of top predators has cascading effects on the entire ecosystem. They argue for well-designed no-take networks that take advantage of the ocean currents that move organisms and materials great distances and that "sites providing sources of larvae and eggs need to be connected hydrographically to recipient sites to ensure the maintanence of local populations" (Murray et al. 1999).

Because of the large size of the proposed Tortugas Ecological Reserve, it presents an unprecedented and unique opportunity in the U.S. to study the effects of this reserve, not only on the changes to *in situ* biodiversity and ecosystem functioning, but also on the effects on surrounding fishery resources through spillover of adult biomass and replenishment through larval dispersal. Other potential research opportunities are:

- 1. Connectivity (energy transfer) and establishment of corridors between the reserve components (North and South).
- 2. Test of the S.L.O.S.S. (Single Large Or Several Small) theory using the entire zone network in the FKNMS.
- 3. Ecology of fish spawning aggregations.
- 4. Benefit Cost Analysis of traditional fishery management versus marine reserves.
- 5. Impacts of shrimp trawling on benthic communities.
- 6. Effects on deepwater (>100m) benthic and fish communities.

History and performance of no-take areas in the FKNMS

The consideration of temporal and geographic zoning to ensure protection of Sanctuary resources is mandated under Section 7(a)(2) of the FKNMSPA. No-take zoning has been used in the FKNMS since 1997 when the Nation's first network of no-take areas was implemented after a six-year planning process. Indeed, a form of marine zoning was used in the Florida Keys as early as 1935 when the Fort Jefferson National Monument was designated in the Dry Tortugas. Other forms of marine zoning in the Keys followed such as John Pennekamp Coral Reef State Park (1960), the Key Largo National Marine Sanctuary (1975) and the Looe Key National Marine Sanctuary (1981); however, all of these areas allowed some form of consumptive activities which altered their ecosystems over time.

The following are the goals and objectives for the zoning plan in the FKNMS (see zoning action plan, FEIS/MP, Vol. I, beginning on p. 255).

Sanctuary Goals

The goal of the zoning plan in the FMP is to protect areas representing diverse Sanctuary habitats and areas important for maintaining natural resources (e.g., fishes, invertebrates) and ecosystem functions while facilitating activities compatible with

resource protection. Zoning is critical to achieving the Sanctuary's primary goal of resource protection.

Sanctuary Objectives

To achieve these goals, the following objectives must be accomplished:

- 1. reduce stresses from human activities by establishing areas that restrict access to especially sensitive wildlife populations and habitats;
- 2. protect biological diversity and the quality of resources by protecting large, contiguous diverse habitats that are intended to provide natural spawning, nursery, and permanent residence areas for the replenishment and genetic protection of marine life and to protect and preserve all habitats and species;
- 3. minimize conflicting uses;
- protect Sanctuary resources and separate conflicting uses by establishing a number of non-consumptive zones in areas that are experiencing conflict between consumptive and non-consumptive uses and in areas that are experiencing significant population or habitat declines;
- 5. eliminate injury to critical/sensitive habitats;
- 6. disperse concentrated harvests of marine organisms;
- 7. prevent heavy concentrations of uses that degrade Sanctuary resources;
- 8. provide undisturbed monitoring sites for research activities by setting areas aside for scientific research, monitoring, and restoration; and
- 9. provide control sites to help determine the effects of human activities on resources.

To meet these goals and objectives the following two types of no-take areas were established: Ecological Reserves (ER) and Sanctuary Preservation Areas (SPA) (see Fig. 1 for a map of the no-take zones). SPAs are small no-take or restricted areas that protect specific, critical habitats such as patch reefs or bank reefs such as Looe Key. SPAs and

ERs have the same no-take regulations. This proposal addresses the creation of the Sanctuary's second ER.

The following is the definition of ecological reserves from the Final Management Plan:

These areas are designed to encompass large, contiguous diverse habitats. They are intended to provide natural spawning, nursery, and permanent residence areas for the replenishment and genetic protection of marine life and to protect and preserve all habitats and species particularly those not protected by fishery management regulations. These reserves are intended to protect areas that represent the full range of diversity of resources and habitats found throughout the Sanctuary. The intent is to meet these objectives by limiting consumptive activities, while continuing to allow activities that are compatible with resource protection. This will provide the opportunity for these areas to evolve in a natural state, with a minimum of human influence. These zones will protect a limited number of areas that provide important habitat for sustaining natural resources such as fish and invertebrates.

The existing Western Sambo Ecological Reserve is 9 square nautical miles (3000 hectares) and extends from the mean low water mark on land out to the 60 foot isobath (see map at http://www.fknms.nos.noaa.gov/). It is approximately 2 miles at its widest point and 6.8 miles long and encompasses a wide range of habitats including nearshore hardbottom, patch reefs, mud bottom, seagrass beds, mid-channel patch reefs, and offshore coral reefs.

The no-take zone network in the FKNMS is the only one of its kind in the U.S. (Murray *et al.* 1999). The proposed Tortugas Ecological Reserve would be the second ecological reserve and the 24th no-take zone in the network. Given the general eastward flowing direction of the currents in the Keys, the Tortugas reserve would serve a critical role in the network by supplying larvae and biomass to downstream zones and other areas.

The primary objectives of the proposed Tortugas Ecological Reserve are:

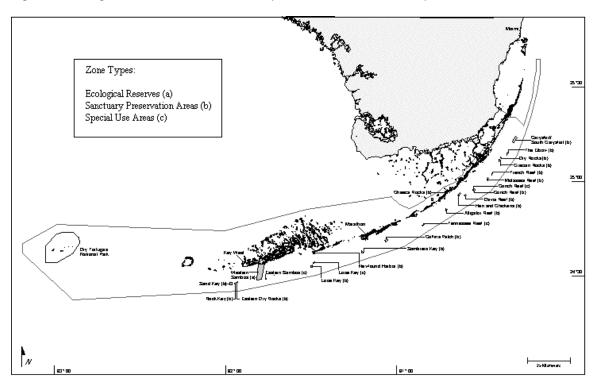
Restore and maintain ecosystem integrity of the Florida Keys.

- Restore and maintain genetic integrity of the Florida Keys.
- Protect coral reef habitat.
- Minimize human disturbance.
- Establish a reference area for research and monitoring.
- Provide for educational opportunities.

Secondary objectives of the reserve are:

- Minimize use conflicts.
- Replenish fisheries.
- Promote sustainable fisheries.
- Protect seabird and sea turtle foraging areas.
- Facilitate wilderness opportunities.

Figure 1. Existing zone network in the Florida Keys National Marine Sanctuary.



When the zoning plan became effective in July 1997, NOAA implemented a fiveyear zone monitoring program to determine the effect of the zones on biodiversity and human activities. This program uses a combination of academic and government scientists as well as volunteers to look at the changes in ecosystem structure (abundance and size) and function (processes such as fish grazing rates) that result from the cessation of consumptive activities. The goal of the program is to present federal and state resource managers a Zone Performance Report in 2002 that describes what effect these zones had on biodiversity and human activities so that they may make an informed decision on the future of zoning in the FKNMS. After monitoring the zones for one year (1997-98), scientists found that the abundance of some exploited fish species and abundance and average size of spiny lobster (Panulirus argus) increased significantly in the zones reference (http://www.fknms.nos.noaa.gov/ compared to sites research_monitoring/zpr98.html). That some animal populations responded so quickly to the cessation of fishing is suggestive of the intense exploitation pressure they were under.

The FKNMS is the final downstream component of the South Florida Ecosystem Restoration project-a Congressionally-authorized project composed of nearly 200 environmental restoration, growth management, agricultural, and urban revitalization projects, programs, and initiatives that are designed to make South Florida more sustainable in the future. As the final downstream component, the monitoring of status and trends of Sanctuary resources both in disturbed and undisturbed areas is critical to elucidating the causes of ecosystem change and to measuring the success of the multibillion dollar South Florida ecosystem restoration project. The proposed Tortugas Ecological Reserve is part of this restoration effort and would serve as a critical reference site for distinguishing between natural versus human-caused changes to the ecosystem.

PART III: DESCRIPTION OF THE AFFECTED ENVIRONMENT AND RESOURCE ASSESSMENT REPORT

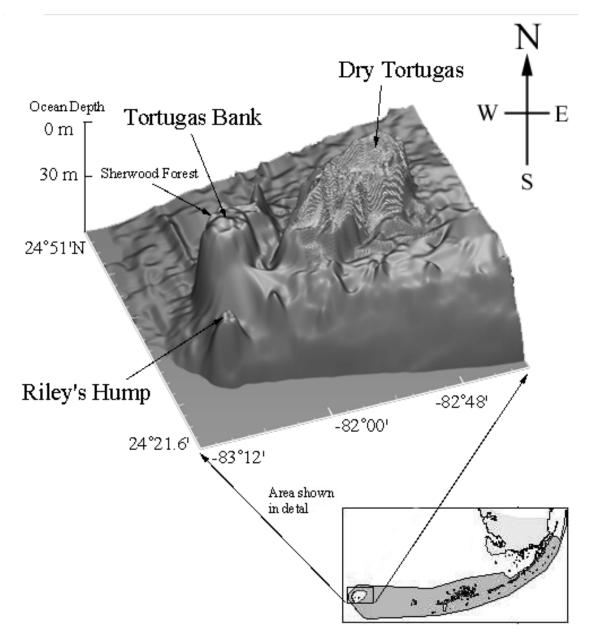
Introduction

The following section supplements the description of the affected environment of the FKNMS found in the FEIS/MP (Volume II, Section 2) with a particular focus on the Tortugas Region.

"The Tortugas, Florida, probably surpasses any other situation in the tropical Atlantic, in the richness of its marine fauna and in natural advantages for the study of tropical life" (Mayer 1903). This observation written 95 years ago by one of the nation's preeminent marine biologists of the time, Alfred Goldsborough Mayer, still holds true, and is even more relevant today with the degradation of coral reef ecosystems in the Keys and around the world. The relatively clear waters and healthy coral reef resources of the region have not changed much since the days of Mayer's Tortugas Marine Lab (1904-1939) and Louis and Alexander Agassiz's Tortugas explorations in the mid- to late 1800's.

The Tortugas region refers to an approximately 480 square nautical mile area of open ocean containing several carbonate banks, one of which is emergent with 7 small, sandy islands (Figure 2). The Tortugas is remote – located approximately 70 miles west of Key West and over 140 miles from mainland Florida. Its coral reef, hardbottom, and seagrass communities are bathed by the clearest and cleanest waters in the Florida Keys archipelago (R. Jones, pers. comm.). The area's rich biodiversity is fueled by the confluence of strong ocean currents emanating from the Gulf of Mexico and Caribbean Sea. The deeper water portions of the Tortugas are afforded some protection by the FKNMS while the shallower areas and the associated islands are afforded some protection by the DRTO, which is not part of the FKNMS. The DRTO was established in 1992.

Figure 2. Map showing an exaggerated, three-dimensional rendering of the ocean floor with the location of the Dry Tortugas, Tortugas Bank, and Riley's Hump (courtesy of J. Ault, Univ. of Miami).



This section also meets the requirements of section 303(b)(3) of the NMSA which requires that the Secretary of Commerce report on any resource uses in the area under consideration that are subject to the primary jurisdiction of the Department of the Interior and report on any past, present, or proposed future disposal or discharge of materials in the vicinity of the proposed area. The area under consideration for the proposed

ecological reserve is not within the jurisdiction of the Department of Interior. In consulting with the Departments of Defense and Energy and the Environmental Protection Agency on the proposed boundary expansion, NOAA was not informed of any past, present, or proposed future discharge or disposal of materials.

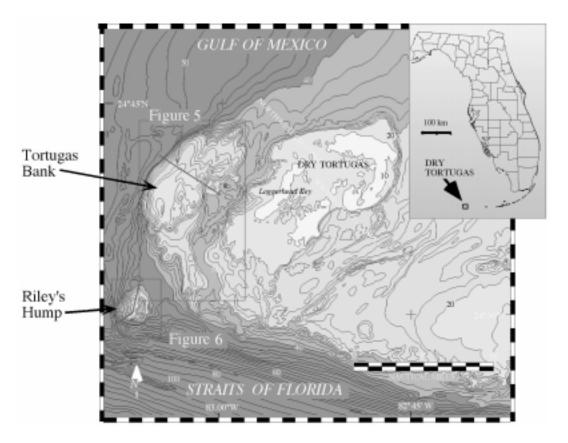
The following sections describe the physical, ecological and human use characteristics of the Tortugas region. Even though the DRTO is not part of the Sanctuary, it is included in the descriptions because it is surrounded by the FKNMS, is an inseparable part of the overall ecosystem, and is in area of the Tortugas about which the most is known. The DRTO is relevant to this proposal because it contains similar biodiversity as the proposed reserve and contains shallow water habitat that is critical to the life histories of many of the species that inhabit the proposed reserve.

A number of people contributed to the following section. Dr. David Mallinson of the University of South Florida contributed the material on geology. Dr. Tom Lee of the University of Miami contributed the material on physical oceanography. Walt Jaap (Florida Marine Research Institute), Jennifer Wheaton (Florida Marine Research Institute), G. P. Schmahl (NOAA), Dione Swanson (National Undersea Research Center), and Dr. Jim Fourquerean (Florida International University) contributed to the description of benthic communities. Drs. Jerry Ault (Univ. of Miami), Jim Bohnsack (NMFS), Tom Schmidt (NPS), and Ken Lindeman (Univ. of Miami) contributed to the description of fish and fisheries. Dr. Bob Leeworthy (NOAA), Peter Wiley (NOAA), Manoj Shivlani (Univ. of Miami) and Tom Murray (Virginia Institute of Marine Science) contributed to the description of human activities.

Geology

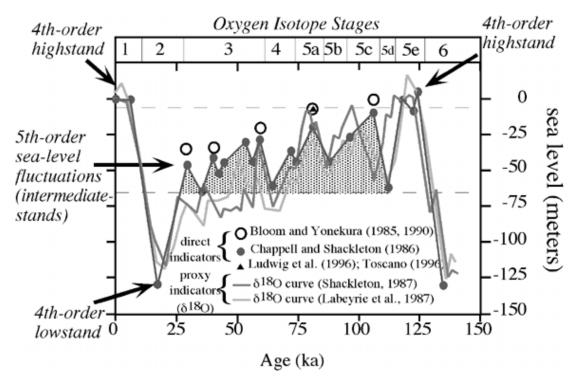
The Tortugas is comprised of a series of carbonate banks situated on the southwest Florida continental margin (Fig. 3). The banks define a roughly circular pattern and were described as an atoll by Vaughan (1914). The shallow rim of the atoll is discontinuous and consists of Holocene (<10,000 years old) corals and several sandy islands including Loggerhead Key, Bush Key and Garden Key. These banks occupy a transitional zone between the south and east facing rimmed margin (to the east) and the west facing ramp margin (to the north) of the Florida Carbonate Platform.

Figure 3. Map showing the location of the Dry Tortugas, Tortugas Bank, and Riley's Hump. Also shown are the locations of the seismic profiles illustrated in Figures 4 and 5. Contours are in meters below sea level(map courtesy of Dr. Dave Mallinson, Univ. of South Florida).



The Holocene reefs which comprise the Dry Tortugas, approximately 14 meters (46 feet) thick, are composed of massive head corals such as *Montastrea sp.*, and are situated upon a topographic high of the Key Largo Limestone (~135 thousand years old during a period of warm water) (Figure 4) (Shinn *et al.* 1977). The reefs surrounding the study area represent windward reef margins in regards to their orientation relative to the dominant wind and wave energies (Hine and Mullins 1983). Tidal energy is also important in the study area with exchange occurring between the southwest Florida Shelf (Gulf of Mexico waters) to the north, and the Florida Straits to the south (Shinn *et al.* 1990).

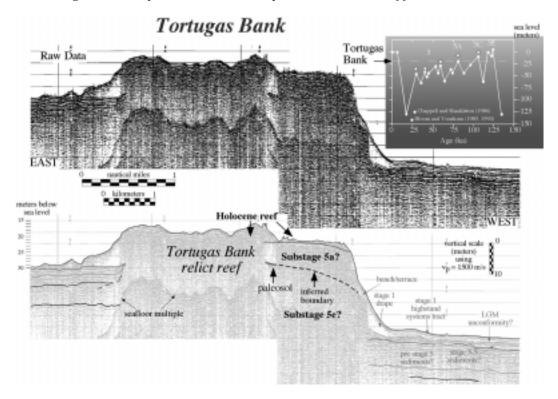
Figure 4. Sea-level record based on direct indicators (coral reefs) and proxy indicators (δ^{l8} O curves). Reefs of the Tortugas area may preserve a record of 5th order sea-level fluctuations (intermediate-stands) occurring between stage 5e and stage 1.



Two additional significant carbonate banks are situated in close proximity to the Dry Tortugas. These include Tortugas Bank and Riley's Hump.

Tortugas Bank crests at approximately 20 meters, and is located directly west of the Dry Tortugas reefs (Figs. 2 and 4).

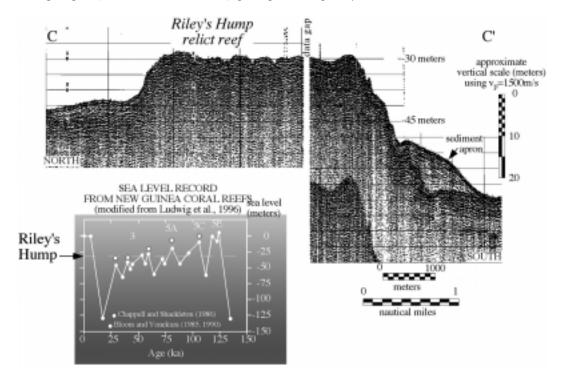
Figure 5. High resolution seismic profile across Tortugas Bank (see Figure 2 for the location). Raw data are shown at the top and an interpretation is presented below that. The acoustic signature and the morphology of this bank suggest that is is a relict coral reef. The present lack of significant coral growth on the structure, and the depth suggest that it may have formed during stage 5a (see sea-level curve inset), contemporary with the outlier reefs to the east. Several sequences are identified in the subsurface of the surrounding area and its predicted tht similar sequences occur in the reef framework.



A northeast-southwest trending channel, ~34 meters deep and 5 km wide, separates Tortugas Bank from the Dry Tortugas reefs. Tortugas Bank has a 30 meter escarpment on the west side and a 15 meter face on the east side. Sediment aprons drape the flanks of the bank and small patch reefs occur on the top of the bank. Recent geological investigations by the University of South Florida Department of Marine Science show that Tortugas Bank consists of reef framework formed during multiple sea-level fluctuations. Uranium-series and radiocarbon dates of core material are pending. Seismic data and core data initially suggest that the bank consists dominantly of Stage 5a reef framework sediments, overlying highly altered Stage 5e reef sediments. This would indicate that Tortugas Bank was formed at the same time as the outlier reefs seaward of the Keys reef tract (Lidz *et al.* 1991; Ludwig *et al.* 1996). Riley's Hump is a carbonate bank cresting at ~30 meters directly south-southwest of Tortugas Bank (Fig. 2 and 6). The southern face of the bank exhibits a 20 meter escarpment situated at the shelf/slope break. Thick sedimentary deposits fill a trough separating Riley's Hump from Tortugas

Bank to the north. Based on the position of Riley's Hump, we postulate that it may be equivalent in age to the Florida Middle Ground, possibly stage 3.

Figure 6. Seismic profile across Riley's Hump (see Fig. 2 for location). The acoustic signature and morphology suggesst that this structure is a relict coral reef. The depth suggest that it may have formed during stage 3 (see sea-level curve inset), perhaps contemporary with the FMG carbonate banks.

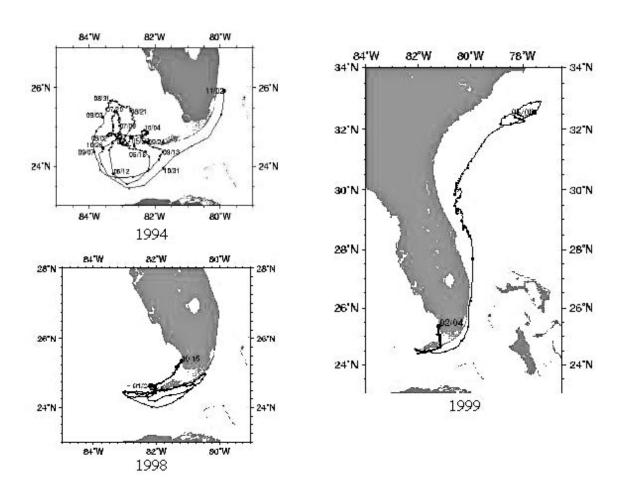


Physical oceanography and recruitment pathways

This section describes a variety of oceanographic characteristics of the Tortugas region using a synthesis of results from the literature, as well as recent and ongoing studies. Particular emphasis is placed on the influence of physical processes on larval recruitment from local and remote sources. The results presented are based primarily on the following recent and ongoing studies of the University of Miami: the South East Florida and Caribbean Recruitment study (SEFCAR); the South Florida Oil Spill Research Center study (SFOSRC); and the Florida Bay Circulation and Exchange Project of the South Florida Ecosystem Restoration Prediction and Modeling Program (SFERPM) study. Results of a completed Minerals Management Service study of the physical oceanography of the Florida Current by Science Applications International Corporation were also of considerable use for describing the offshore conditions. For a more detailed description of the physical oceanography of the Tortugas region see Lee, *et al.* 1999.

The findings show clearly that the Tortugas region is unique in its location and the extent to which oceanographic processes impact the area. But even more importantly, the Tortugas plays a dynamic role in supporting marine ecosystems throughout south Florida and the Florida Keys (Fig.7). Larvae that are spawned from adult populations in the Tortugas can be spread throughout the Keys and south and southwest Florida by a persistent system of currents and eddies that provide pathways necessary for successful recruitment (settlement) of both local and foreign spawned recruits (juveniles) with larval stages ranging from hours for some coral species up to one year for spiny lobster. In addition the upwellings and convergences of the current systems provide the necessary food supplies in concentrated frontal regions to support larval growth.

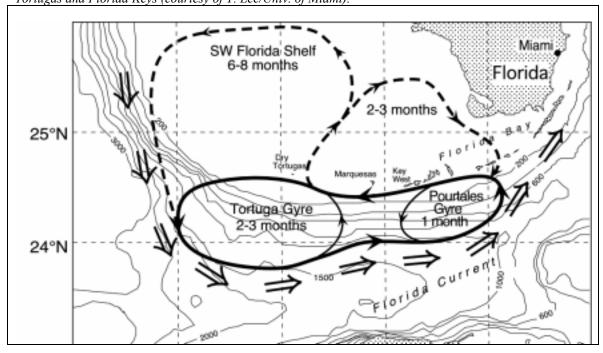
Figure 7. Examples of the tracks of several current drifters tracked by satelliteshowing the connectivity of the Tortugas region with the Southwest shelf of Florida and the South Atlantic region (courtesy of T. Lee/Univ. of Miami).



The Tortugas is located at the transition between the Gulf of Mexico and the Atlantic. As such, they are strongly impacted by two major current systems, the Loop

Current in the eastern Gulf of Mexico and the Florida Current in the Straits of Florida, as well as by the system of eddies that form and travel along the boundary of these currents. Of particular importance to the marine communities of the Tortugas and Florida Keys is the formation of a large counter-clockwise rotating gyre (large eddy) that forms just south of the Tortugas where the Loop Current turns abruptly into the Straits of Florida (Fig. 8). This gyre can persist for several months before it is forced downstream along the Keys decreasing in size and increasing in forward speed until its demise in the middle Keys. This gyre serves as a retention mechanism for local recruits, and as a pathway to inshore habitats for foreign recruits. It may also serve as a potential food provider through plankton production and concentration.

Figure 8. Schematic of potential recruitment pathways for various larvae spawned locally in the Dry Tortugas and Florida Keys (courtesy of T. Lee/Univ. of Miami).

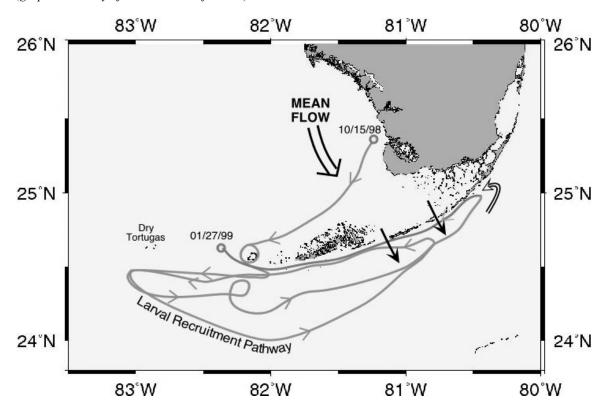


The Tortugas is also located adjacent to two coastal current systems, including the wind–driven currents of both the Florida Keys coastal zone and the west Florida shelf. Persistent westward winds over the Keys create a downwelling system that drives a westward coastal countercurrent along the lower Keys to the Tortugas. The countercurrent provides a return route to the Tortugas and its gyre–dominated circulation, and onshore surface Ekman transport (a process whereby wind-driven upwelling bottom water is transported ~45° to the left of the actual wind direction in the northern hemisphere) provides a mechanism for larval entry into coastal habitats. Circulation on the west Florida shelf is strongly influenced by wind forcing, but there also appears to be a significant southward mean flow, possibly due to the Loop Current. The effect of these

currents on the Tortugas is to provide a larval return mechanism to the Florida Bay nursery grounds during periods of southeast winds, as well as a transport mechanism for low-salinity shelf waters from the north when the mean southward flow is strong.

The combination of downstream transport in the Florida Current, onshore Ekman transport along the downwelling coast, upstream flow in the coastal countercurrent and recirculation in the Tortugas gyre forms a recirculating recruitment pathway stretching from the Dry Tortugas to the middle Keys which enhances larval retention and recruitment into the Keys coastal waters of larvae spawned locally or foreign larvae from remote upstream areas of the Gulf of Mexico and Caribbean Sea. Convergences between the Florida Current front and coastal gyres provide a mechanism to concentrate foreign and local larvae, as well as their planktonic food supply. Onshore Ekman transport and horizontal mixing from frontal instabilities enhance export from the oceanic waters into the coastal zone. A wind- and gyre-driven coastal countercurrent provides a return leg to aid larval retention in local waters. Seasonal cycles of the winds, countercurrent and Florida Current favor recruitment to the coastal waters during the fall when the countercurrent can extend the length of the Keys from the Dry Tortugas to Key Largo, onshore Ekman transport is maximum and downstream flow in the Florida Current is minimum. The mix and variability of the different processes forming the recruitment conveyor provide ample opportunity for local recruitment of species with larval stages ranging from days to several months. For species with longer larval stages, such as the spiny lobster Panulirus argus, which has a 6 to 12 month larval period, a local recruitment pathway exists that utilizes retention in the Tortugas gyre and southwest Florida shelf and return via the Loop Current and the Keys conveyor system. Return from the southwest Florida shelf could also occur through western Florida Bay and the Keys coastal countercurrent, due to a net southeastward flow recently observed connecting the Gulf of Mexico to the Atlantic through the Keys (Fig. 9).

Figure 9. Satellite drifter track #23113 demonstraing complexity of currents in the Florida Keys. After its release off Shark River Slough on 10/15/98, the drifter moved southwest past the Marquesas and into the countercurrent where it was transported west to the Tortugas. The drifter then got caught in the Tortugas gyre and was transported rapidly to the east where it was entrained back into the countercurrent around Long Key. After being transported all the way back to the Tortugas the drifter once again got caught in the Tortugas gyre and was carried to the Tavernier area and was again entrained in the countercurrent which carried it to the Marquesas where the batteries ran out on 1/27/99 after 3.5 months of operation. This recirculating pattern of nearsurface currents is a common occurrence in the lower and western Keys and provides a conveyor system with many opportunities for larval recruitment into the Keys from both local and remote sources and may help to explain the high species diversity and large abundances in the region. (graphic courtesy of T. Lee, Univ. of Miami).



Benthic Habitats

The following is a description of both the benthic (seafloor) habitats found within the DRTO and the deeper water habitats found in Sanctuary waters to the west of the Park boundary.

Dry Tortugas National Park (DRTO)

The Dry Tortugas was discovered by Ponce de Leon in 1513. The area was very much a graveyard of ships (Murphy 1993). The sailing instructions in the eighteenth

century warned mariners to be cautious in traversing the area (Gauld 1796). Natural history expeditions to the area in the nineteenth century include Louis and Alexander Agassiz and Louis Pourtales. The greatest contribution in documenting marine benthic resources during this era is a map of submerged habitats published by Alexander Agassiz (1882). In 1904, the Carnegie Institution established a marine laboratory on Loggerhead Key, Dry Tortugas (Mayer 1902). Under Alfred G. Mayer's direction, the Tortugas laboratory was a leading research facility studying the biology, geology, and the environmental conditions of the Dry Tortugas and adjacent area (Davenport 1926; Colin 1980). The Carnegie Institution, Washington, D.C., has published a complete set of the publications resulting from the research at the Tortugas Laboratory. Seminal coral reef work includes: Vaughan (1911, 1914, 1915, 1916); Mayer (1914 and 1918); and Wells (1932). Subsequent publications on Tortugas coral reefs include Shinn *et al.* (1977), Thompson and Schmidt (1977), Davis (1979 and 1982), Halley (1979), Dustan (1985), Jaap *et al.* (1989), Jaap and Sargent (1993). See Schmidt and Pikula (1997) for an annotated bibliography of scientific studies within the DRTO.

An excellent history of the Dry Tortugas island dynamics and status is found in Robertson (1964). As an example, Robertson reported that Bird Key was a major island with a large rookery of terns (documented by Audubon in 1832). Severe hurricanes in 1910 and 1919 destroyed the vegetation (eight foot high bay cedar) and were followed by chronic erosion of the island. By 1929 the Audubon warden abandoned his house on Bird Key and moved to Garden Key.

Current research at Dry Tortugas benefits from the historical data base, relative isolation, and from the fact that the Dry Tortugas has been a National Park with a history of protecting natural resources. Within DRTO, commercial fishing is prohibited and recreational fishing is limited to hook and line fishing for fin-fish (Florida Fishing Regulations apply). Lobster, conch, and other benthic resources are totally protected within the park boundaries.

The physiography-bathymetry of the Dry Tortugas is complex and dynamic. The DRTO is an elliptical area with a northeast to southwest axis. The approximate dimensions are 11 nmi NE to SW and 5.5 to 6 nmi SE to NW (Figure 1). Depth outside the ellipse is 18 m (60 ft) or greater. The park boundaries are delineated by buoys (listed on the charts as: A, C, E, H, I, J, K, L, N, O). The park includes approximately 1002 miles (25,900 hectares), less than one percent of which is terrestrial (Davis, 1982). This ellipsoid area has three major components: a crescent-shaped shoal on the east that includes East and Middle Keys; a shoal that extends from Iowa Rock in a southwestern trend for approximately 4 nmi and includes Bush, Garden, and Long Keys; and a western

shoal including Loggerhead Key and extending northeast to southwest approximately 5.4 nmi. A relatively deep basin (12 to 20 m [40 to 67 ft]) occupies the central portion of the ellipse. Three channels to the outside-deeper waters (Southeast, Southwest, and Northwest) converge in the basin (Figure 1). Smaller shoal-water banks (emergent or semi-emergent at low tides) and reefs are found throughout the basin (including Hospital Key, Middle Ground, White Shoal, and Texas Rock).

A recent collaborative effort by the Florida Marine Research Institute (FMRI) and NOAA (FMRI 1998) provides a recent estimate of benthic habitats in the Dry Tortugas, and adjacent areas outside the park boundaries (Table 1).

Table 1. (FMRI and NOAA).

Habitat	Acres	Hectares	Percent
Patch Reefs	1,760	710	2.07
Bank Reefs	21,610	8,730	25.39
Total Reef	23,410	9,460	27.52
Hard bottom	40	20	0.06
Seagrass	10,960	4,430	12.88
Unmapped	50,710	20,490	59.60
Total	85,080	34,380	100

Algal Communities

Algal communities are the most ephemeral of the benthic communities. Davis (1983) reported that the distribution of brown algae was restricted to rocks or rubble in areas of high wave energy, such as the reef flats. The conspicuous genera include: *Laurencia*, *Dictyota*, *Sargassum*, *Cladophora*, and *Padina*. In deeper areas there are often abundant algae that are attached to the hard substrate or sedimentary deposits. Common genera include: *Halimeda*, *Avrainvillea*, *Penicillus*, *Lobophora*, *Udotea*. Crustose coralline algae (*Rhodophyceae*) form thin-branched or unbranched crusts typically attached to the limestone. These algae proliferate in shallow areas with high wave energy (Humm, 1984).

The benthic algae and seagrasses function as primary producers contributing biomass and oxygen to the system. The algae are consumed by invertebrate and vertebrate herbivores ranging from microscopic crustaceans to large sea turtles. Some organisms, such as the damselfish, lay their eggs in the algae. The life cycles of the algae are very rapid compared to sponges, corals and fish. The marine algae at Dry Tortugas include at least 377 species (Taylor 1928). Taylor found 50 species of algae within a few yards off

the northwest beach of Loggerhead Key. Work to describe the marine algae at Dry Tortugas continues: Ballantine and Aponte (1995) and Ballantine (1996) described eight new species near Pulaski Shoal (northeastern DRTO). In addition to biomass and oxygen, algae such as *Halimeda* contribute significant amounts of carbonate sediments to the system.

Seagrasses

Seagrass beds are one of the most common benthic habitats in the Dry Tortugas and are found in water as deep as 30 m (100 ft) whenever there is sufficient light and unconsolidated sediment to support their root systems. Five species of seagrass have been recorded from the Dry Tortugas (Table 2).

Table 2. Seagrasses in the Dry Tortugas National Park.

Turtle grass	Thalassia testudinum (Banks ex Koënig)
Manatee grass	Syringodium filiforme (Kützing)
Shoal grass	Halodule wrightii (Ascherson)
Paddle grass	Halophila decipiens (Ostenfeld)
Star grass	Halophila engelmannii (Ascherson)

Two other species of seagrass occur in south Florida, but have not been reported for the Dry Tortugas: *Halophila johnsonii* (Eiseman) and *Ruppia maritima* (Linne).

Seagrasses are valued for their role as nursery grounds, foraging habitat, shelter, sediment stabilization, energy attenuation, and primary production (Zieman 1982). As primary producers, energy fixed by seagrasses predominantly reaches higher trophic levels through the detritus pathway - seagrass blades die and are colonized by bacteria and fungi before being consumed by other organisms. Few organisms graze directly on living seagrass blades, but of those that do, some are quite conspicuous. Green sea turtles (*Chelonia mydas*) feed almost exclusively on seagrass, and the Dry Tortugas is an important refuge for this endangered species. In 1998, 165 green turtle nesting attempts (and 78 actual nests) were recorded in DRTO (Reardon, 1998). Many other valued animals are dependent on seagrass beds during part of their life cycle, including pink shrimp (*Penaeus duorarum*), spiny lobster (*Panulirus argus*) and queen conch (*Strombus gigas*). Many predatory fishes of the reef also forage in seagrass beds and many herbivorous fishes that find shelter on coral reefs during the day feed in seagrass beds at

night. Vast schools of grunts and snappers migrate off of daytime resting areas around reefs to feed at night in the seagrass beds (Robblee and Zieman 1984).

The distribution of seagrass beds is determined by exposure to air, penetration of light in the water column, availability of nutrients, suitable sandy or muddy sediments, and levels of disturbance (Zieman 1982). The Dry Tortugas lie at the western end of a nearly continuous shallow-water seagrass bed that covers over 14,000 km² (Fourqurean *et al.*, in press). As water quality in the park is sufficient to support seagrass growth on the bottom, the primary factor limiting the distribution of seagrasses within DRTO is the presence of suitable unconsolidated substratum. The maximum depth for *T. testudinum* is 18 m (59 ft) and a mean depth of 3 m (10 ft) from 898 randomly-sampled sites in south Florida (Fourqurean *et al.* in press). These findings indicate that deeper waters in Dry Tortugas are generally clear enough to support growth of seagrass beds.

In shallow water, *Thalassia testudinum* forms dense seagrass meadows. As depth increases, other species can coexist with *T. testudinum*. For example, as one swims down the slope of the bank north of Loggerhead Key, a dense *Thalassia* bed grades into a mixed *Thalassia-Syringodium* bed, then *Thalassia* drops out, and *Halodule* becomes common with the *Syringodium*. Deeper still, *Syringodium* drops out, and *Halophila engelmannii* and *Halophila decipiens* occur interspersed with *Halodule*. At 23 m (75 ft), the dominant seagrass is Halophila decipiens. The seagrass beds of DRTO are relatively diverse compared to other beds in south Florida. It is not uncommon to find three or four seagrass species growing in close association; and 5 species have been found in the same 0.25 m² area.

Sponges (Porifera)

The sponge fauna at Dry Tortugas was studied by deLaubenfels during the Carnegie Laboratory period. He described 76 species including five dredged from 1,047 m. Schmahl (1984) reported 85 sponge species within DRTO. Sponges create ecological space (niches) and are thus an important asset to the area. The numbers of species and the broad range of habitat that sponges occupy gives testament to their importance (Figure13). Sponges are a source of shelter, habitat, and food for many marine organisms. They also play an important role in filtering a large volume of seawater. In the context of reefs and carbonate rock, sponges can be an important structural buttress holding the reef together. Carbonate producing sponges provide structure and demosponges provide an interstitial fabric which holds the materials together. The boring sponges are destructive to the reef, however, because they excavate coral limestone skeletons. Over time the weakened skeletons may break loose from the reef platform.

Coral Habitats

The term coral reef is a broad category used to define many habitats where massive corals are conspicuous. In other cases, the existing community is a mixture of smaller corals, octocorals, and sponges, but the underlying foundation was built in the recent past by massive corals.

The major reef types at Dry Tortugas include bank reefs, patch reefs, and thickets of staghorn coral. The once abundant elkhorn coral (*Acropora palmata*) assemblages (44 hectares by Agassiz's estimate in 1882) have virtually disappeared from the area (Davis 1982, Jaap and Sargent 1993). Since Davis published his map, some of the staghorn (*Acropora cervicornis, A. prolifera*) coral populations have declined due to hypothermal stress (Roberts *et al.*, 1982) and a virulent disease (Peters *et al.* 1983).

Reefs are constructed principally by the massive scleractinian coral species. Most of the corals that are found associated with reefs in the western Atlantic and Caribbean occur at Dry Tortugas (Jaap, *et al.*, 1989). The following identifies the stony corals (Milleporina, Scleractinia) reported from Dry Tortugas.

The following is a list of fire corals and stony corals reported from Dry Tortugas based on literature and field observations (Table 3).

```
Table 3. Taxonomic list of fire and stony corals in the Dry Tortugas.
     Phyllum Cnidaria
    Class Hydrozoa, (Owen, 1843)
        Order Milleporina (Hickson, 1901)
                 Family Milleporidae (Fleming, 1828)
                         Millepora alcicornis (Linn, 1758)
                         Millepora complanata (Lamarck, 1816)
    Class Anthozoa (Ehrenberg, 1834)
        Order Scleractinia (Bourne, 1900)
                 Family Astrocoeniidae (Koby, 1890)
                         Stephanocenia michelinii (Milne, Edwards and Haime, 1848)
                 Family Pocillopridae (Gray, 1842)
                         Madracis decactis (Lyman, 1859)
                         Madracis pharensis (Heller, 1868)
                         Madracis mirabilis (sensu Wells 1973)
                         Madracis formosa (Wells, 1973)
                 Family Acroporidae Verrill 1902
                         Acropora cervicornis (Lamarck, 1816)
                         Acropora palmata (Lamarck, 1816)
                         Acropora prolifera (Lamarck, 1816)
                 Family Agariciidae (Gray, 1847)
```

Draft Supplemental Environmental Impact Statement and Draft Supplemental Management Plan for the

Tortugas Ecological Reserve Agaricia agaricites (Linn, 1758) Forma agaricites (Linn, 1758) Forma purpurea (LeSeuer, 1821) Forma humilis Verrill, 1901 Forma carinata Wells, 1973 Agaricia lamarcki Milne, Edwards and Haime, 1851 Agaricia fragilis (Dana, 1846) Leptoseris cucullata (Ellis and Solander, 1786) Family Siderastreidae (Vaughan and Wells, 1943) Siderastrea radians (Pallas, 1766) Siderastrea siderea (Ellis and Solander, 1786) Family Poritidae (Gray, 1842) Porites astreoides (Lamarck, 1816) Porites branneri (Rathbun, 1887) Porites porites (Pallas, 1766) Forma porites (Pallas, 1766) Forma clavaria (Lamarck, 1816) Forma furcata (Lamarck, 1816) Forma divaricata (LeSueur, 1821) Family Faviidae (Gregory, 1900) Favia fragum (Esper, 1795) Favia gravida (Verrill, 1868) Diploria labyrithiformis (Linn, 1758) Diploria clivosa (Ellis and Solander, 1786) Diploria strigosa (Dana, 1846) Manicina areolata (Linn, 1758) Forma areolata (Linn, 1758) Forma mayori (Wells, 1936) Colpophyllia natans (Houttuyn, 1772) Cladocora arbuscula (LeSueur, 1821) Montastraea annularis (Ellis and Solander, 1786) Forma annularis (Ellis and Solander, 1786) Forma faveolata (Ellis and Solander, 1786) Forma franksi (Gregory, 1895) Montastraea cavernosa (Linn, 1767) Solenastrea hyades (Dana, 1846)

Solenastrea bournoni (Milne, Edwards and Haime, 1849)

Family Rhizangiidae (DÆOrbigny, 1851)

Astrangia soliteria (LeSueur, 1817)

Astrangia poculata (Milne, Edwards and Haime, 1848)

Phyllangia americana (Milne and Edwards, 1850)

Family Oculinidae (Gray, 1847)

Oculina diffusa (Lamarck, 1816)

Oculina robusta (Pourtales, 1871)

Family Meandrinidae

Meandrina meandrites (Linn, 1758)

Forma meandrites (Linn ,1758)

Forma danai (Milne, Edwards and Haime, 1848)

Dichocoenia stokesii (Milne, Edwards and Haime, 1848)

Dendrogyra cylindrus (Ehrenberg, 1834) (Figure 8)

Family Mussidae (Ortmann, 1890)

Mussa angulosa (Pallas, 1766)

Scolymia lacera (Pallas, 1766)

Scolymia cubensis (Milne, Edwards and Haime, 1849)

Isophyllia sinuosa (Ellis and Solander, 1786)

Isophyllastrea rigida (Dana, 1846)

Mycetophyllia lamarckiana (Milne, Edwards and Haime, 1849)

Mycetophyllia danaana (Milne, Edwards and Haime, 1849)

Mycetophyllia ferox (Wells, 1973)

Mycetophyllia aliciae (Wells, 1973)

Family Caryophylliidae

Eusmilia fastigiata (Pallas, 1766)

Bank Reefs

The bank reef habitat occurs in an arc along the northeastern to southern margins of DRTO. This habitat includes spur and groove structures and large isolated formations with up to three meters of relief. Bird Key Reef in the southern portion of the park is a good example of this reef type. The reef is estimated to be 5,883 years old (Shinn *et al.* 1977). Three species of coral (*Montastraea annularis*, *M. cavernosa*, and *Siderastrea siderea*) were the principal frame work builders on this reef. Coral diversity, cover, and habitat complexity increased with depth. Coral cover (as determined by linear measurement) was highest in depths between 9 and 13 m. Octocorals exhibited their greatest species richness in depths less than 8 m. Thirty-three species of stony corals were inventoried at Bird Key Reef in 1975-1976.

The topographic complexity of the reef structure provides excellent refuge for both sessile and mobile organisms. Sponges, octocorals, and stony corals are conspicuous on the structures. The grooves between the structures contain sediments that are important as refuges for polycheates and crustaceans that are hidden in the sediments during the daylight hours, but are found in the waters above the reef at night.

Patch Reefs

Patch reefs are isolated accumulations of massive corals that are often surrounded by seagrass and sediments. At DRTO, patch reefs lie inside the bank reef formations in the northeast to southeast, to the south and east of Loggerhead Key, and to the west of Garden Key. The highest concentration of patch reefs is a large area southwest of

Loggerhead Key (on the charts as Loggerhead Reef). These formations are isolated or in loose clusters. Well-developed patch reefs have massive colonies of *Montastraea annularis* that are several meters in diameter. A good example of this type of formation is the area due west of Loggerhead Key, commonly referred to as, "Little Africa." Isolated patch reefs off the edge of Loggerhead Key, in 15 m depths, have a circular to irregular outline and come to within 8 m of the surface. The surrounding area is seagrass, rubble and sediments. The massive corals are typically eroded around the bases with small to moderate openings that lead to the interior of the reef. These galleries provide refuge for invertebrates such as lobsters and crabs and dead areas on the massive corals are often occupied by algae (*Halimeda* and *Dictyota*), sponges, octocorals, and other stony corals (*Porites porites, Mycetophyllia spp*).

Staghorn Coral Reefs

Staghorn reefs are constructed by two species of staghorn corals (Acropora cervicornis and Acropora prolifera) that are able to rapidly monopolize a large area. Their success is partially the result of broken fragments surviving and growing into new colonies. These species have the highest growth rate of any scleractinian corals in Florida. Vaughan (1916) reported 4 cm per year, Shinn (1966) reported a rate of 10.9 cm a year and Jaap (1974) reported a growth rate of 11.5 cm per year. The large thickets of staghorn coral up to two meters high have virtually no other coral species associated with them. In the period prior to January 1977, staghorn reefs were the most commonly occurring reef in Dry Tortugas. In an area west of Loggerhead Key, huge fields of staghorn coral were typical (Davis 1977). Davis (1982) estimated staghorn reefs comprised 478 hectares of the seafloor (55.3 percent of all reef habitat). The staghorn reef community is very susceptible to perturbation from meteorological phenomena, however, and the passage of a winter cold front in January of 1977 eliminated up to 95 percent of the extant staghorn reefs (Walker 1981, Davis 1982, Porter et al. 1982, Roberts et al. 1982). The *M/V Mavro Vetranic* ship grounding near Pulaski Shoal (Tilmant *et al.* 1989) exposed a deep cross section of reef strata composed of alternating layers of staghorn corals and star and brain corals showing that, over centuries, staghorn coral reefs have been dynamic: proliferating and waning in time and space.

In 1989, Jaap *et al.* installed permanent monitoring sites east and west of Loggerhead Key. These areas had extensive staghorn coral thickets in 1975-77. As reported above, these thickets were severely impacted by hypothermic stress during the January 1977 cold front passage. These areas were sampled by a quadrat census from 1989-1991 and recorded that recovery of staghorn corals was not occurring west of Loggerhead Key. There was evidence of recruitment and growth at White Shoal (east of Loggerhead Key),

particularly on the north end. Jaap *et al.* have subsequently returned to these sites (between 1991 and 1997) and examined them qualitatively. The area west of Loggerhead Key is still characterized as staghorn coral rubble covered with *Dictyota, Lobophora*, and *Halimeda* algae (Figure 11). The White Shoal area has extensive thickets of *Acropora cervicornis* that occupy the northeastern portions of the bank. Other areas within the DRTO have moderately large staghorn coral reefs.

Elkhorn Coral Reefs

The extant elkorn (*Acropora palmata*) assemblage at Dry Tortugas is located in front of Garden Key. It is a remnant population that survived Hurricane Georges (October 1998) and occupies approximately 800 m². This formerly abundant coral now is at risk of local extinction.

Octocoral Dominated Hardbottom

This was the habitat type that Davis (1982) identified as major bottom type. He reported 3,965 hectares of octocoral covered hardbottom within DRTO (4.08 percent of the seafloor in the park). The most conspicuous characteristics of the octocoral hardbottom are the abundant sea whips, sea plumes, sea fans, and the rather flat topography. Octocoral species density at a monitoring station at Pulaski Shoal was 15.50±3.50 and 92.60±31.74 colonies per m². The area is like a jungle with the bottom virtually obscured by the octocoral canopy. The octocoral hardgrounds have a rich diversity in species. The following is a list of species that are reported from Dry Tortugas. These data are based on the literature and Jennifer Wheaton's field notes (Table 4).

```
Table 4. Taxonomic list of octocorals observed from Dry Tortugas.
```

```
Phylum Cnidaria
```

Subclass Octocorallia (Haeckel, 1866)

Order Alcyonacea (Lamouroux, 1816)

Family Briareidae (Gray, 1840)

Briareum asbestinium (Pallas, 1766)

Family Anthothelidae

Iciligorgia schrammi (Duchassaing, 1870)

Erythropodium caribaeorum (Duchassaing and Michelotti, 1860)

Family Plexauridae (Gray, 1859)

Plexaura homomalla (Esper, 1792)

Plexaura flexuosa (Lamouroux, 1821)

Eunicea succinea (Pallas, 1766)

Draft Supplemental Environmental Impact Statement and Draft Supplemental Management Plan for the Tortugas Ecological Reserve

Eunicea calyculata (Ellis and Solander, 1786)

Eunicea laxispica (Lamarck, 1815)

Eunicea mammosa (Lamouroux, 1816)

Eunicea fusca (Duchassaing and Michelotti, 1860)

Eunicea lanciniata (Duchassaing and Michelotti, 1860)

Eunicea tourneforti (Milne, Edwards and Haime, 1857)

Eunicea knighti (Bayer, 1961)

Plexaurella dichotoma (Esper, 1791)

Plexaurella grisea (Kunze, 1916)

Plexaurella fusifera (Kunze, 1916)

Muricea elongata (Lamouroux, 1821)

Muricea laxa (Verrill, 1864)

Muricea atlantica (K kenthal, 1919)

Pseudoplexaura porosa (Houttuyn, 1772)

Pseudoplexaura flagellosa (Houttuyn, 1772)

Pseudoplexaura crucis (Bayer, 1961)

Family Gorgoniidae (Lamouroux, 1812)

Pseudopterogorgia acerosa (Pallas, 1766)

Pseudopterogorgia americana (Gmelin ,1791) (Figure 9)

Pseudopterogorgia bipinnata (Verril, 1864)

Gorgonia ventalina (Linn, 1758)

Pterogorgia anceps (Pallas, 1766)

Pterogorgia citrina (Esper 1792)

Pterogorgia guadalupensis (Duchassaing and Michelin, 1846)

Sedimentary Habitats.

The largest component of the Dry Tortugas sea floor is composed of sediments (silt, sand, gravel). Davis (1982) estimated that sediments were contributing 10,892 hectares (47.80%) of the benthic habitat in DRTO. If seagrasses are included (because seagrasses grow in sediments), the sediment benthic contribution in DRTO is 78 percent. Research on Dry Tortugas sedimentary habitats is very limited. Sedimentary habitats provide niches for virtually every marine phyla and thus the biodiversity of these habitats is relatively high. Because organisms are living (for the most part) under the surface of the sediments, there is a misconception that this area is barren of life (Cahoon *et al.* 1990, Snelgrove 1999). Bacteria, diatoms, protozoa, molluscs, crustaceans, echinoderms, ploycheates, gobies, and blenneies are examples of higher order taxonomic categories that are found in the sediments. The sediments also function as a forage area for larger

predators (Cox et al. 1997) and serve as a pool of geo-chemical material (calcium carbonate).

Benthic habitats outside of DRTO in Sanctuary waters

Deep Coral Banks

To the west of the DRTO in the area proposed for the ecological reserve are several deep water coral banks. In contrast to the DRTO, these deep reefs have not been well studied or mapped. Water depths surrounding the banks are 20 to 24 m (66 to 78 ft), the shallowest portions of these banks being 11 to 15 m (36 to 48 ft) deep. Diving observations reveal a complex karst-like limestone with abundant attached reef organisms (sponges, corals, octoorals).

Tortugas Bank

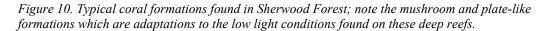
Tortugas Bank is approximately 7 nmi west of Loggerhead Key; 8 Fathom Rock is located north of Tortugas Bank and approximately 5.5 nmi WNW of Loggerhead Key; and Little Bank is north of 8 Fathom Rock and approximately 6.6 nmi NW of Loggerhead Key. The central, western, northern, and southern portions of Tortugas Bank are characterized by low-relief hard-bottom with patches of sand and rubble at 7-23 m depth. The substratum is dominated by brown algae and gorgonians.

The southern terminus of the bank is characterized by deep sandy plains with patches of hard-bottom at 25-27 m depth. Corals found on the banks appear light starved. As depth increases, corals respond by maximizing their surface area, building pancake-like structures rather than the normal mounds or hemispheres.

Sherwood Forest

Along the western flank of Tortugas Bank is an ancient coral forest exhibiting high coral cover. Coral abundance exceeds 30% bottom cover in many areas compared to an average coral cover of 10% in the rest of the Florida Keys (see Table 1). The area was dubbed "Sherwood Forest" because of the bizarre mushroom shaped coral heads that are an adaptation to the low light conditions (Fig. 10). Robert Ginsburg and Phil Kramer at the University of Miami sectioned one coral mushroom head from Sherwood Forest in 1999 and estimates it to be approximately 400 years old and determined that it was a composite of two coral species (R. Ginsburg, pers. comm.). The coral reef is so well-developed it forms a veneer over the true bottom approximately 3 feet below the coral reef. This veneer is riddled with holes and caves providing ideal habitat for a high diversity of fish. Soft corals, gorgonian-forests, sponges, and black corals are also

present. In other areas, such as Black Coral Rock, large relief structures protrude like mountains upward from the seafloor.





The black corals (*Antipathes spp.*) which are uncommon in Florida Keys reefs, are attached along wall faces. Black corals are a branching type of coral that has a yellow to red outer tissue layer with a solid black matrix skeleton. The skeleton has value in the manufacture of jewelry and in many areas collection pressure has made black corals rare. Black corals are listed in the Rare and Endangered Biota of Florida (Deyrup and Franz, 1994) as being extirpated (meaning no longer found in Florida). This is inaccurate: they are rare, but do occur in isolated places. They favor deep reef environments with moderate to strong currents. Black corals are listed as totally protected under the Convention on International Trade in Endangered Species (CITES). Moderate to strong currents are common on Tortugas Banks and may be one of the reasons that black corals are moderately abundant in the area. Reef corals are abundant on the deep banks and are

a principal faunal and major contractual component of the reef structures. The most common corals are the *Montastraea* complex with other common genera being *Siderastrea*, *Colpophyllia*, and *Agaricia*. The *Codacean* algae *Halimeda* is common and occupies the areas between the corals.

Riley's Hump

Riley's Hump is located approximately 10 nautical miles southwest of DRTO just outside State waters. This deep reef terrace (22-27 m in depth) is dominated by algae interspersed with coral. It is not known for spectacular coral formations, but for its richness of fish and other marine life. A small population of sargassum, or red-tailed triggerfish (Xanthichthys ringens) is among the unique species found in the area. Large pelagic fish (tunas, jacks, and sharks) are common in the area as well as dolphins. Evidence suggests that this low profile reef is an aggregation or spawning site for snapper-grouper species, including gray, cubera, mutton, dog, red and yellowtail snapper, black grouper and ocean triggerfish. Under the FMP for Reef Fish developed by the GMFMC, Riley's Hump is closed two months of the year to protect mutton snapper while they spawn. The deeper water habitats to the south of Riley's contain important habitat for red and goldeye snapper, tilefish, golden crab and snowy grouper. Currently large freighters, now prohibited from anchoring on Tortugas Bank, use Riley's as a secure place to anchor between port visits. The several ton anchors and chains of these freighters are devasting this fragile coral reef habitat (see section below on commercial shipping). Riley's Hump lies outside the existing boundary of the FKNMS, and thus cannot be protected by the Sanctuary without a boundary modification.

Table 5. Percent cover of various benthic habitats in the Tortugas region (data courtesy of D. Swanson, Univ. of North Carolina at Wilmington).

Region	No. sites	Alga	al cov	ver (%)	Spong	e co	ver (%)	Cora	al cov	ver (%)
		Mean	SD	Range	Mean	SD	Range	Mean	SD	Range
DRTO	10	49.1	14.4	23.0-77.5	4.5	2.9	0.3-19.5	7.6	16.0	7.3-52.8
Tortugas Bank	9	54.4	8.3	41.3-63.0	5.3	3.1	0.8-8.8	8.7	13.6	0.5-32.8
Sherwood Forest	2	67.4	5.1	63.8-71.0	5.7	0.5	5.3-6.0	19.8	8.1	14.0-25.5

Essential Fish Habitat

Essential fish habitat (EFH) is defined under the reauthorization of the Magnuson-Stevens Fishery Conservation and Management Act as those waters and substrate necessary to fish for spawning, breeding, feeding, or growth to maturity (50 CFR 600.100). The Magnuson Act required the fishery management councils to describe and identify EFH, including identification of adverse impacts from both fishing and non-fishing activities on EFH and identification of actions required to conserve and enhance EFH. Both the South Atlantic and Gulf of Mexico Fishery Management Councils have identified hermatypic coral reefs, hardbottom, seagrass, and areas within the FKNMS as EFH and Habitat Areas of Particular Concern. The proposed Tortugas Ecological Reserve is located in an area identified as EFH in the 1998 amendment to the fishery management plans prepared by the GMFMC. The proposed reserve is also located in an area identified as EFH for adult and juvenile pink shrimp; postlarval, juvenile, and adult black and red grouper; and gray, yellowtail, mutton, and lane snappers. The SAFMC has identified spawning areas as EFH-Habitat Areas of Particular Concern (SAFMC 1998).

Fish Communities and Fisheries

This section summarizes the major findings of a report entitled, "Site characterization for the Tortugas region: Fisheries and essential habitats" by Schmidt *et al.* 1999. The report synthesized the pertinent literature and data to determine the extent and current status of key resources in the Tortugas region relevant to the condition of the broader fish communities and fisheries of the Florida Keys. The report was commissioned by the National Park Service and the FKNMS as background and baseline information for designing and evaluating the ecological reserve and assessing management needs for the DRTO. For the full report see Schmidt *et al.* 1999.

Reef fish Biogeography, Trophic Structure, and Species Diversity

The geographic description of fishes varies over time. Each fish species is partly a product of regional oceanography, coastal geomorphology, habitat availability, and natural disturbance. The Tortugas is a region of convergence for a wide variety of tropical, subtropical, and temperate fish species. Tortugas reef fish constitute a highly diverse fauna of over 400 fish species packed into a relatively small spatial scale represented by the Tortugas region according to a long-term study by Longley and Hildebrand (1941). Many of these species are rare and some are endemic to the region such as the red-tailed triggerfish (*Xanthichthys ringens*). Researchers counted 53 species of fish on one dive in 1999 (Bohnsack, pers. comm.).

The demersal fishes of the Tortugas region can be classified into four basic types based on habitat descriptions and species distribution as discussed by Longhurst and Pauly (1987). The four categories are: (1) sciaenid assemblages (drums, croakers,

groupers), (2) lutjanid assemblages (snappers), (3) active, large-eyed species adapted to clear water/high illumination (grunts, mojarra), and (4) highly evolved genera specific to reefs (e.g. triggerfishes, boxfishes, pufferfishes). The sciaenid assemblages occur in the warm temperate turbid waters to tropical areas in the western Atlantic. Although the tropical Sciaenid assemblages have not been reported in Florida, the subtropical sciaenid assemblage do occur in the Florida/Tortugas area and is represented by families/species from the northern Gulf of Mexico to Cape Hatteras (Longhurst and Pauly, 1987) including Sciaenidae (drums/croakers), Serranidae (groupers), Clupeidae (herrings), Mullidae (goatfishes), and Gerreidae (mojarra). The lutjanid assemblage inhabits rock, coral, and coral sand habitats from Florida to Brazil and includes species from the families Lutjanidae (snapper), Serranidae (grouper), Balistidae (triggerfishes), and Haemulidae (grunts). These species are found primarily offshore from the Tortugas region northward to west central Florida. In addition to the species specific to reefs (e.g., triggerfishes, trunkfishes) the Florida Keys/Tortugas Region is considered a faunal transitional zone based on the presence of one or more demersal assemblages (Schomer & Drew, 1982). Starck (1968) described assemblages of fish as either insular (reefassociated species from abiotically stable environments) or continental as represented by species found over muddy bottoms or turbid waters. The merging of temperate and tropical species is also apparent in other taxa (e.g., invertebrates and benthic algae) as reported in Chiappone and Sluka (1996). This unique convergence of abiotic and biotic factors provides for diverse and variable fish communities relative to the more tropical (Caribbean) and more temperate (e.g., northern Gulf of Mexico) environments in the western Atlantic.

Table 6 below describes the various trophic classifications for reef fish indicating the general type of prey items they consume. Generally, most reef fish are herbivorous bottom feeders and feed mostly during the night to avoid predation.

Table 6. Trophic classifications of fish in the Tortugas.

Tuote 6. Trophic classifications of fish in the Tortaga.	
Trophic classification	Prey
Herbivores	Algae
Planktivores	Plankton in water column
Benthic invertivores	Invertebrates on the bottom
Benthic carnivores	Invertebrates and fish on the bottom

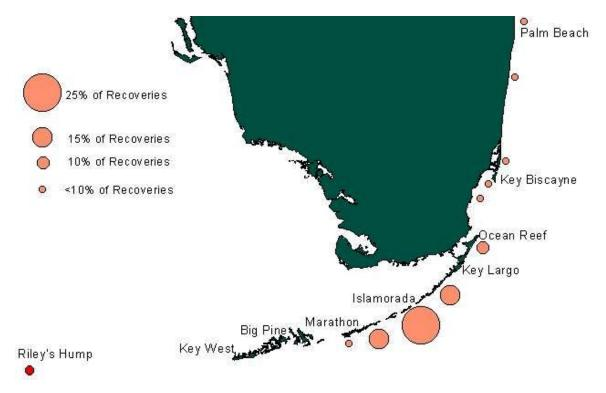
Draft Supplemental Environmental Impact Statement and Draft Supplemental Management Plan for the Tortugas Ecological Reserve

Pelagic carnivores	Invertebrates and fish in the water column
Corallivores	corals
Corumvores	Corars
Omnivores	Everything
Detritus feeders	Dead or decaying matter

Reproduction, larval transport, and recruitment

Recruitment is defined as the addition of newborn to a stock each year. In the tropics, recruitment can occur over most of the year (Ault 1988; Ault and Fox 1990). Spawning aggregations often bring together specific conditions of biological cycles, physical oceanography and habitat. A number of spawning aggregation sites have been identified in the Tortugas region. These areas concentrate fish during the spawning season and serve as the source points for larvae that then drift advectively and then behaviorally until they become competent juveniles and settle to take on a benthic existence. A suite of different species occupies the different spawning sites at different times. For example the snapper species, gray (*Lutjanus griseus*), cubera (*Lutjanus cyanopterus*), mutton (*Lutjanus analis*), yellowtail (*Ocyurus chrysurus*), dog (*Lutjanus jocu*), are all thought to use the Riley's Hump area as a spawning site (Domeier *et al.* 1996, Lindeman *et al.* in press). It is critical to protect the integrity of the spawning sites and spawners during the reproductive periods of the year, and to protect the habitats critical to the survivorship of the settling juveniles.

Figure 11. Map showing the recovery locations of drifter bottles. 1000 drifters (small vials) were released on Riley's Hump on the full moon in May 1999 to coincide with the release of mutton snapper larvae. The drifters began washing ashore in the middle Florida Keys around three weeks after their release which approximates the planktonic larval duration for mutton snapper (Lutjanus analis) (Graphic courtesy of Dr. Michael Domeier, Pfleger Institute of Environmental Research. For more information see http://www.pier.org/MuttonSnapper.html).



Most tropical marine reef fishes of the Florida Keys and the Tortugas region have pelagic larvae that are dispersed by currents driven by winds, tides and bathymetry. Recruitment of juveniles into a particular habitat or environment (e.g., the inshore coastal bays, nearshore barrier islands or the coral reef tract) of this region is dependent upon the nature of the water flow. Evidence of larval settlement of important reef fish species within DRTO clearly exists (Lindeman et al. in press). Interestingly, new evidence from physical oceanographers suggests gyre formations and diametric current reversals occur seasonally which facilitate the transport and retention of larvae to suitable settling areas (Figs. 8 and 11). Migrations across the continental shelf are often necessary to connect settlement areas to spawning sites. Indeed, several spawning sites in the Tortugas region have been identified by commercial fishermen and others (Lindeman et al. in press). Thus the probability of successful recruitment is a function of the size of the parent stock, the number of gravid (egg-bearing) fish spawning at a particular location, and the physical environment prevalent during the period of spawning and transport. In general,

the biophysical processes involved in recruitment and survivorship of the larvae and juveniles are often the most poorly understood portion of the life history of reef fishes.

Relatively few studies of reef fishes in the Florida Keys have examined the recruitment and post-settlement of fish larvae near the Tortugas Region. Recent studies by Cha *et al.* (1994) and Limouzy-Paris *et al.* (1994) have examined the distribution and biodiversity of reef fish larvae from the Upper Florida Keys to Cosgrove Reef near the eastern boundary of Tortugas Ecological Reserve Study Area (TERSA) (Marquesas Keys). Of the 68 families of reef fishes compiled by Starck (1968) at Alligator Reef in the Middle Keys, larvae of 43 families were collected in plankton tows from May 31 to June 5, 1989 (Limouzy-Paris *et al.* 1994). Of these 43 families, the nine most common ones (most frequently occurring among stations, and in the top 10% in terms of abundance) were Paralichthyidae (flounders), Scombridae (mackerel/tunas), Gobiidae (gobies), Bregmacerotidae (codlets) Myctophidae (lanternfishes), Serranidae (seabasses), Carangidae (jacks), Bothidae (lefteye flounders).

Status of fishes and fisheries

Compared to the rest of the Florida Keys, the Tortugas region appears to have more and larger fish of the key species (*i.e.*, groupers, snappers, hogfish, grunts, lobsters, etc.). However, throughout the Florida Keys including the Tortugas there appears to be a serious "serial overfishing" problem in which the largest, most desirable and vulnerable species (*e.g.* grouper) are depleted first.

Using two statistically independent data sources on reef fish: fishery-independent diver observations and fishery-dependent charter fishing catches, Ault *et al.* (1998) have shown that 13 of 16 groupers (*Epinephilinae*), 7 of 13 snappers (*Lutjanidae*), one wrasse (*Labridae*), and 2 of 5 grunts (*Haemulidae*) are below the 30% spawning potential ratio (SPR) federal standard (Fig. 34). Some stocks appear to have been chronically overfished since the late 1970's. The Florida Keys reef fishery exhibits classic "serial overfishing".

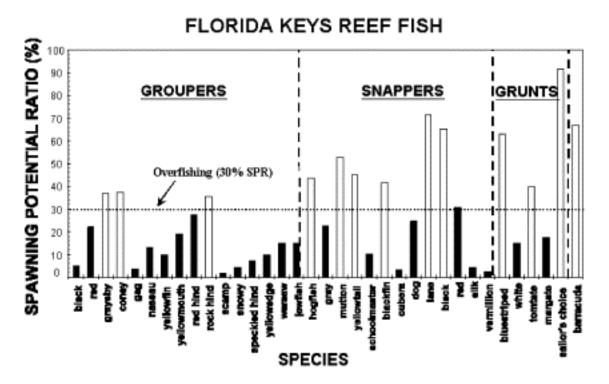


Figure 12. Status of the snapper-grouper complex in the Florida Keys (from Ault et al. 1998).

Black grouper was used as an example of the effects of overfishing on the fisheries resources of the Tortugas region and the Florida Keys. The net conclusion of these analyses relevant to fishermen is that the average size of black grouper caught in 1999 is 40% its historical level (*i.e.*, average of 22.5 lbs circa 1930 versus 9 lbs today) (Schmidt *et al.* 1999). In terms of the stability and resiliency of the black grouper population, the spawning stock biomass is estimated to now be at 5% of what it once was (Schmidt *et al.* 1999). The current rate of fishing mortality on the black grouper stock is now greater than 4 times the level that would be expected to produce maximum sustainable yield (Schmidt *et al.* 1999). This situation is similar for a broad segment of the economically and ecologically important reef fish stocks in the Florida Keys.

Highly Migratory Fish Species

Table 7 provides a list of migratory fish species which are very likely to be found in the Tortugas region (Ed Little, pers. comm.). Very little is known about distribution and abundance of highly migratory species in the Tortugas region, or about the region's importance to these species. However, one study discovered that the Tortugas region likely serves as a spawning ground for a variety of migratory species such as bluefin tuna. In an analysis of the regurgitated food of sooty terns (*Sterna fuscata*) and brown noddies

(Anous stolidus), Potthoff and Richards (1970) found 40 juvenile bluefin tuna (Thunnus thynnus) and other juvenile scombrids such as blackfin tuna (Thunnus atlanticus), bullet mackerel (Auxis spp.), little tuna (Euthynnus alletteratus), and skipjack tuna (Katsuwonus pelamis). Migratory species in the Tortugas region are managed under two FMPs: an FMP for Atlantic Tunas, Swordfish, and Sharks developed and adopted by the Secretary of Commerce through NMFS and a FMP for Coastal Migratory Pelagic Resources developed and adopted jointly by the GMFMC and South Atlantic Fishery Management Council (SAFMC). A FMP for dolphin and wahoo is under development by the GMFMC.

Table 7. Migratory pelagic fish species likely to be found in the Tortugas region

Group	Species Scientific name		
Swordfish	Swordfish	Xiphias gladius	
Atlantic Billfishes	Sailfish	Istiophorus platypterus	
	White marlin	Terapturus albidus	
	Blue marlin	Makaira nigricans	
	Longbill spearfish	Terapturus pfluegeri	
Atlantic Tunas	Atlantic bluefin	Thunnus thynnus	
	Atlantic bigeye	Thunnus obesus	
	Atlantic yellowfin	Thunnus albacares	
	Albacore	Thunnus alalunga	
	Skipjack	Katsuwonus pelamis	
	Little tunny	Euthynnus alletteratus	
Ocean Pelagics	Wahoo	Acanthocybium solandri	
	Dolphin	Coryphaena hippurus	
	Bonito	Sarda sarda	
Mackerels	King	Scomberomorus cavalla	
	Spanish	Scomberomorus maculatus	

Table 7. continued		
	Cero	Scomberomorus regalis
Cobia	Cobia	Rachycentron canadum
Atlantic Sharks		
Large Coastal Species		
Basking Sharks	Basking shark	Cetorhinus maximus
Hammerheads	Great hammerhead Sphyrna mokarran	
	Scalloped hammerhead	Sphyrna lewini
	Smooth hammerhead	Sphyrna zygaena
Mackerel Sharks	White shark	Carcharadon carcharius
Nurse Sharks	Nurse shark Ginglymostoma cirratum	
Requiem sharks	Bignose shark Carcharhinus altimus	
	Blacktip shark	Carcharhinus limbatus

	Bull shark	Carcharhinus leucas
	Caribbean Reef shark	Carcharhinus perezi
	Dusky shark	Carcharhinus obscurus
	Galapagos shark	Carcharhinus galapagensis
	Lemon shark	Negaprion brevirostris
	Narrowtooth shark	Carcharhinus brachyurus
	Night shark	Carcharhinus signatus
	Sandbar shark	Carcharhinus plumbeus
	Silky shark	Carcharhinus falciformis
	Spinner shark	Carcharhinus brevipinna
	Tiger shark	Galeocerdo cuvieri
Sand Tiger sharks	Bigeye sandtiger shark	Odontaspis noronhai
_	Sand Tiger shark	Odontaspis taurus
Whale Sharks	Whale shark	Rhinocodon typus
Small Coastal Species		
Angel sharks	Atlantic angel shark	Squatina dumerili
Hammerhead sharks	Bonnethead shark	Sphyrna tiburo
Requiem sharks	Atlantic sharpnose shark	Rhizoprionodon terraenovae
	Blacknose shark	Carcharhinus acronotus
	Caribbean sharpnose shark	Rhizoprionodon porosus
	Finetooth shark	Carcharhinus isodon
	Smalltail shark	Carcharhinus porosus
Pelagic Species		
Cow sharks	Bigeye sixgill shark	Hexanchus vitulus
	Sevengill shark	Heptranchias perlo
Mackerel sharks	Longfin mako	Isurus paucus
	Porbeagle shark	Lamna nasus
	Shortfin mako	Isurus oxyrinchus
Requiem sharks	Blue shark	Prionace glauca
	Oceanic whitetip shark	Carcharhinus longimanus
Thresher sharks	Bigeye thresher shark	Alopias superciliosus
	Thresher shark	Alopias vulpinus

Seabirds

The islands of the Tortugas are the only breeding ground in the continental U.S. for magnificent frigate birds (*Fregata magnificines*), sooty terns (*Sterna fuscata*), brown noddies (*Anous stolidus*), and masked boobies (*Sula dactylatra*). These seabirds rely on the clear waters of the area to see and prey on fast moving baitfish. The foraging range of the sooty tern is approximately 15 miles from Bush Key (Potterhoff and Richards 1970) (Fig. 13). This sooty tern colony is the most productive in the West Indies (Wayne Hoffman, pers. comm.).

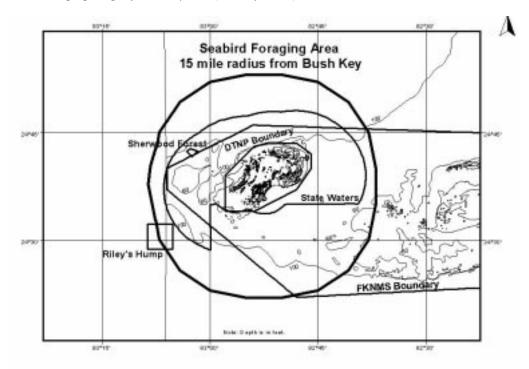


Figure 13. Foraging range of the sooty tern (Sterna fuscata).

Marine reptiles and mammals

Sea Turtles

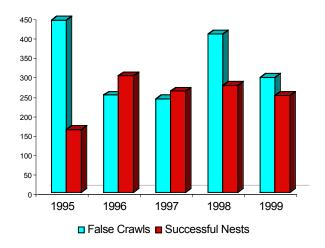
Table 8 lists the five species of marine turtles found in the Tortugas region. The Tortugas is the most productive nesting area for the green and loggerhead turtles in the entire Florida Keys. All of these species were once much more abundant but now all are listed under the Endangered Species Act as either endangered or threatened. By the late 1800s there was a full-scale turtle fishery in Key West where one cannery was canning 200 quarts of turtle meat a day (Lott *et al.* 1996). Prior to this era of exploitation, turtles served a critical ecological role in grazing on seagrass and converting it into labile nutrients. Jackson (1997) estimated that the green turtle population in the Caribbean basin before the industrial revolution was around 660 million where now the population is in the tens of thousands. One green turtle eats roughly the same amount of turtlegrass as 500 large *Diadema* sea urchins. The turtle is able to break down the grass into basic nutrients and distribute these over a wide area for reuse by the ecosystem (Jackson 1997). Whereas once the green turtle played a major role in structuring the Florida Keys ecosystem, both sea turtles and *Diadema* sea urchins are now effectively ecologically extinct.

Table 8. Sea turtles found in the Tortugas region.

Common name	Scientific name
green	Chelonia mydas
loggerhead	Caretta caretta
Kemp's ridley	Lepidochelys kempii
hawksbill	Eretmochelys imbricata
leatherback	Dermochelys coriacea

The DRTO contains the largest remaining loggerhead and green turtle rookery in the Florida Keys (Fig. 14). The Park has surveyed turtle nests and nesting activities from April through October since 1995.

Figure 14. Green (Chelonia mydas) and loggerhead (Caretta caretta) turtle nesting activity in the DRTO (Data courtesy of R. Brock, NPS).



Dolphins and whales

Because of the remoteness of this region, very little is known about the dolphin and whale species that visit the area. The most common dolphins found in the area are: Bottlenose dolphins (*Tursiops truncatus*), spotted dolphins (*Stenella frontalis*), offshore spotted dolphins (*Stenella attenuata*), and Risso's Dolphins (*Grampus griseus*) (Laura

Engleby, pers. comm.). Bottlenose dolphins are undoubtedly the most common cetacean in the area. Given the deep depths in the proposed Tortugas South reserve, it is likely that some of the deeper diving whales (sperm, right and minke) can be found there. See Lott (1997) for a list of cetaceans found in the Florida Keys and environs.

Submerged Cultural Resources

While very little is known about the submerged cultural resources (SCRs) in the deeper waters surrounding the Dry Tortugas, a great deal is known about the SCRs in the DRTO. Over the past two decades the Submerged Cultural Resources Unit of the National Park Service has extensively inventoried the SCRs of the Park. For a description of the SCRs in the DRTO please see their website at http://www.nps.gov/drto/scru. There is currently one Sanctuary survey and inventory permit (allows for finding and mapping SCRs) for SCRs outside the Park. This is on Tortugas Bank and is within Sanctuary waters.

Human Activities

Resource agency jurisdictions

The jurisdictions of seven resource management agencies converge in the Tortugas region; six of which would be affected by the proposed reserve. Referring to Figure 15 below, Table 9 lists the six resource management agencies and their responsibilities in the Tortugas region.

Table 9. Resource management agencies with jurisdiction in the Tortugas.

Agency/Responsibility

Department of Commerce/National Oceanic and Atmospheric Administration

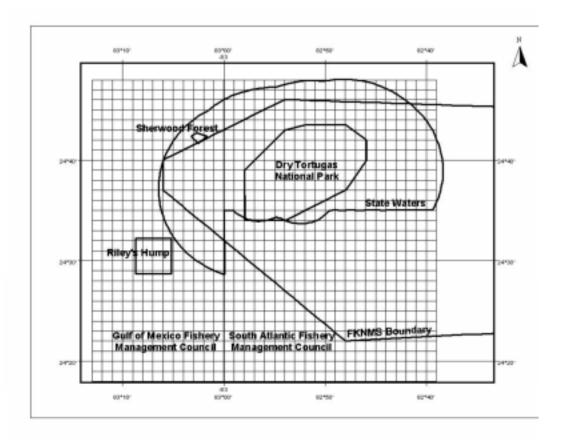
- 1. National Ocean Service/Florida Keys National Marine Sanctuary-- Responsible for managing and protecting natural and cultural resources within Sanctuary boundary.
- 2. National Marine Fisheries Service-- Responsible for managing for sustainable fisheries (*e.g.*, highly migratory fish species), and recovering protected species (*e.g.*, sea turtles). The Highly Migratory Species Division regulates highly migratory fish species through a Secretarial fishery management plan.
- 3. Gulf of Mexico Fishery Management Council--Responsible for managing fishery resources in the U.S. federal waters of the Gulf of Mexico through several fishery management plans: coastal migratory pelagic species, coral and coral reefs, red drum, reef fish resources, and the shrimp fishery.
- 4. Department of the Interior/National Park Service/Dry Tortugas National Park-- Responsible for protecting and interpreting the DRTO-a pristine subtropical marine ecosystem, including an intact coral reef ecosystem.

State of Florida

- 5. Department of Environmental Protection-- Serves as co-trustee of Sanctuary resources with NOAA.
- 6. Fish and Wildlife Conservation Commission-- Responsible for managing fish and wildlife resources within state waters.

This proposed action does not directly affect the jurisdicition of the South Atlantic Fishery Management Council (SAFMC); however, the SAFMC does have jurisdiction in a portion of the Tortugas region and therefore has an interest in the effects of the reserve and has been consulted extensively by the FKNMS throughout the process of establishing the proposed reserve.

Figure 15. Tortugas Ecological Reserve Study Area (TERSA) showing resource agency jurisdictions and two coral banks: Sherwood Forest and Riley's Hump. The square demarcating Rileys Hump is currently closed to fishing in May and June in order to protect a mutton snapper spawning aggregation. The grid area represents the study area for the proposed reserve and was used as a framework for collecting and organizing data and designing the proposed reserve (each grid cell represents one minute by one minute of latitude or approximately one square nautical mile).



Human uses

Recreational charter and commercial activities in the Tortugas region (excluding the DRTO) were characterized and mapped during 1998 so that the potential economic

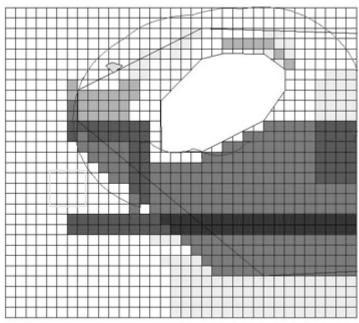
impacts of a reserve could be analyzed. Private recreational activities were not mapped. The research team asked each charter operator if they ever had seen any private household boats in the Tortugas region (excluding the DRTO) and every fishing club in the region was contacted and asked if any of their members used the area. The research team found no information to support private household use. If there is private household use it is very sporadic and light outside the DRTO and, therefore, difficult, if not impossible, to quantify.

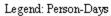
The location and intensity of recreational charter and commercial fishing activities were determined by face-to-face interviews where the interviewee was asked to draw on a gridded map, similar to the one in Fig. 15 above, where they fish and dive and at what intensity. Intensity was recorded as person-days for recreational charter activities and pounds of fish caught for commercial fishing activities. The entire population of recreational charter vessel operators (12) that operate outside of the DRTO was interviewed. A sample of the commercial fishing population that fishes the Tortugas region was interviewed (90). The population of commercial fishermen (105-110) was determined by holders of saltwater-product licenses for Florida Marine Research Institute Areas 2.0 and 2.9 that fall within the study area. Figures 16-23 are the result of this data collection effort. See Part V for a detailed analysis of the economic impacts of the proposed action.

Recreational Diving and Fishing

Figure 16. Recreational charter fishing activity in the Tortugas region in 1998.

Recreational Fishing



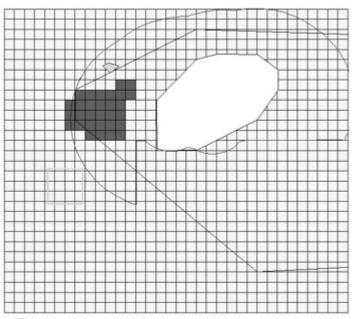


0.01 - 1.05 37.19 - 74.02 105 - 17.68 74.02 - 111.19

17.68 - 37.19

Figure 17. Recreational charter diving (non-consumptive) activity in the Tortugas region in 1998.

Diving

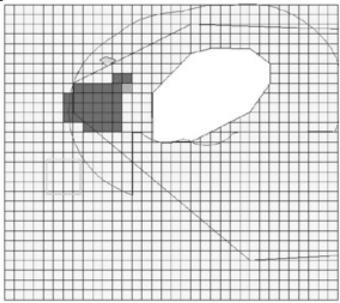


Legend: Person-Days

0.01 - 34.93

Figure 18. Recreational charter diving for lobster activity in the Tortugas region in 1998.

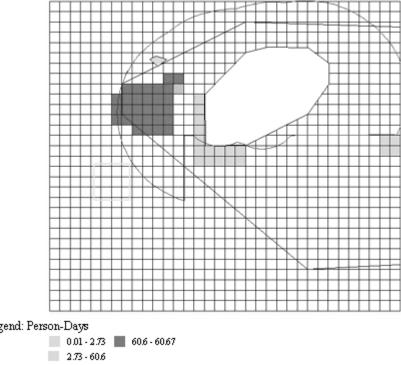
Diving for Lobsters



Legend: Person-days ■ 0.01 - 57.6 ■ 57.6 - 57.67

Figure 19. Recreational charter spearfishing activity in the Tortugas region in 1998.

Spearfishing



Legend: Person-Days

Commercial Fisheries

Commercial fisheries of southern Florida and the Tortugas region have been described previously by Bannerot (1990), Bohnsack et al. (1994), and Chiappone and Sulka (1996). Analyses of commercial and recreational sector fisheries operations within the FKNMS, including the Tortugas area, are described by Bohnsack et al. (1994). The Tortugas region supports productive and profitable fisheries. For example, of the fish caught in the Florida Keys in 1997, the Tortugas catch (FMRI areas 2.0 and 2.9) accounted for 26% of the reef fish, 17% of spiny lobster, and 60% of pink shrimp (Leeworthy, pers. comm.).

Reef Fish

Reef fish refers to the snapper-grouper complex comprised of approximately 56 species (Fig. 20). The primary means of catching reef fish are by hook-and-line, longline, and fish traps (pots). Hook-and-line fishermen are fairly effective at targeting snapper and grouper, particularly, yellowtail snapper. However, longlines and fish traps are much more indiscriminate gear types producing significant bycatch. Because of chronic problems with regulating fish trapping and lost fish traps, this gear was prohibited from State waters in 1980 and South Atlantic Fishery Management Council waters in 1990 which effectively made fish traps illegal in the Sanctuary. The GMFMC is considering phasing out fish traps from the Tortugas region in 2001. Consequently, they are still legal in the area proposed for the Tortugas South reserve.

Pink Shrimp

The Tortugas region has been the principal fishing grounds for pink shrimp, and represents one the most valuable commercial fisheries in Florida waters. Pink shrimp appear to favor sediments composed of calcareous- and sand-bottoms in waters between 9 and 44 m deep. The main commercial gear is double-winged trawls. Most shrimp are caught south and north of the DRTO (Fig. 22). The fishery was developed in the early 1950's, and the pink shrimp fishery has grown to average annual landings of around 10 million pounds. Areal closures have been the primary measures used for managing the pink shrimp population off south Florida and the Tortugas grounds. The Tortugas Shrimp Sanctuary (not to be confused with the Florida Keys National Marine Sanctuary) north of the Marquesas Keys was established in the 1960's to protect juveniles. Pink shrimp spawn year round, and juveniles settle inshore in the low salinity environments of coastal bays, tending to get larger (and mature) as they move further from shore (Ault *et al.* 1999).

Spiny Lobster

The spiny lobster fishery is extremely productive in the Tortugas region. The main fishing method is by trapping although some diving does occur. Commercial fishing for lobster in the DRTO ended in 1935 and recreational fishing ended in 1971. Most of the lobster is landed on the south side of the DRTO (Fig. 23). However, in the winter when the winds pick up, fishermen tend to move their traps to the east or west (Tortugas Bank).


In a study of lobster spawning potential throughout the Keys, Bertelsen and Hunt (1999) found some stark differences between fished and unfished populations. Lobster sizes ranged from 17 mm carapace length (CL) from a back reef area in the Upper Keys to 184 mm CL from a back reef area in the DRTO. Egg mass sizes ranged from 1.95 million eggs found in the DRTO to 0.03 million eggs found west of Key West. The average egg mass size in the DRTO was 800,000 eggs whereas it was 300,000 for the rest of the Keys (Bertelsen and Hunt 1999).

King Mackerel

King mackerel is a seasonal species caught primarily in the Lower and Middle Keys. It is a multiple gear species, in that net fishermen and hook-and-line fishermen target the fish. Also, both commercial and charter fishermen target the species. In the Tortugas the catch is limited to certain hot spots which may be an artifact of the dumping of shrimp trawl bycatch such as in the area northeast of the DRTO (Fig. 21).

Figure 20. Commercial handline fishing (reef fish) activity in the Tortugas region in 1998.

Reef Fish Catch



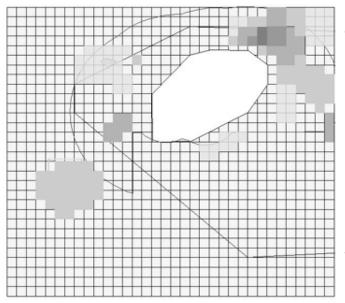
Legend: Pounds

0.01 - 210 22 851.73 1691.21 210 22 - 509 36 1691.21 - 4452.9

509 36 - 851.73

Figure 21. Commercial handline fishing (king mackerel) activity in the Tortugas region in 1998

King Mackerel Catch



Legend: Pounds

0.01 - 117.56 2463.21 - 5562.02 117.56 - 621.4 5562.02 - 10195.86

621.4 - 2463.41

Figure 22. Commercial shrimp trawling activity in the Tortugas region in 1998

Shrimp Catch

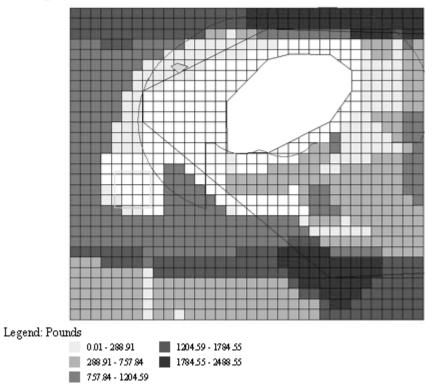



Figure 23. Commercial lobster trapping activity in the Tortugas region in 1998

Lobster Catch



Legend : Pounds

Tourism

Tourism is generally confined to the DRTO. Recently, visitor utilization has increased dramatically at the Park as a result of scheduled tour boats from Key West and Ft. Myers and seaplane tours from Key West. In 1998, an estimated 72,000 people visited the park. This number is a four-fold increase since 1984 (NPS 1998). The resources and infrastructure at DRTO are not able to sustain a growth rate of this magnitude while at the same time maintaining the resources and providing visitors with a memorable experience. The number of live-aboard sailboats and yachts visiting Dry Tortugas has also increased in the last decade. It serves as a popular layover site for vessels going to and from Cuba and Mexico. The Tortugas is a refuge for migratory birds and is an internationally renowned birdwatching destination that annually draws over 500 people for three-day trips, with several thousand people coming on single day trips.

Commerical Shipping

The Straits of Florida have historically been the access route for all vessels entering the Gulf of Mexico from the north and east and, consequently, the area is one of the most heavily trafficked in the world. It is estimated that 40 percent of the world's commerce passes within 1.5 days' sailing time of Key West (U.S. Dept. of the Navy, 1990).

According to the Navy, over the past several years approximately 1,000-1,200 commercial ships from over sixty different countries have annually transited the area of the Florida Keys National Marine Sanctuary. Most of this traffic is composed of cargo ships (300+), tankers (300+) and bulk carriers (300+). However, there are also some 30-40 passenger ships, 8-16 tugboats, 7-12 research vessels, and several service, fishing, training, and miscellaneous vessels annually transiting this area.

Area to be Avoided

In 1990, the FKNMSPA declared an "Area to be Avoided" (ATBA) off-limits to tankers and other vessels 50 meters or greater in length in response to the region's many historical groundings. Large vessels are prohibited from operating in the ATBA located along the Florida Reef Tract, four separate portions of which account for 96 nm² of waters within and adjacent to the Sanctuary. One of the ATBAs provides a two milewide buffer around the DRTO (Fig. 25).

Anchoring

Many commercial ships going west to ports in Mexico and along the Gulf of Mexico anchor outside the ATBA in the region from Rebecca Shoal to Riley's Hump until a port has been selected for the ship's next cargo pick-up. The length of stay for ships awaiting their next cargo ranges from 1 day to several months. According to NOAA records, 17 ships were reported to have anchored on Tortugas Banks, Rebecca Shoal, and Riley's Hump from August 1997 to November 1999. Nearly all of these ships were foreign flagged vessels from Greece, Liberia, Panama, Russia, Monrovia, Malta, and Saudi Arabia. The 6-10 ton anchors of these ships cause extreme damage to corals and other habitats (Fig. 24). In addition, the chain warp composed of 100 pound chain links causes extreme damage to natural resources as it drags across the bottom. In response to the damage to coral caused by this anchoring, NOAA issued a final rule on August 17, 1998 prohibiting anchoring by vessels 50 meters or greater in registered length on Tortugas Bank (15 C.F.R. 922.164(g); 63 FR 43870-43873) (Fig. 25). It appears that the vessels that in the past anchored on Tortugas Bank now anchor in the Riley's Hump and Rebecca Shoals areas. These areas also contain coral reef habitat. Riley's Hump is not within the existing boundary of the Sanctuary.

Figure 24. Underwater photo of the anchor of the merchant vessel Lika taken by Sanctuary biologists while the vessel was anchored on Tortugas Bank on 9/30/97. Large fragments of coral are visible below and ahead of the pictured diver.


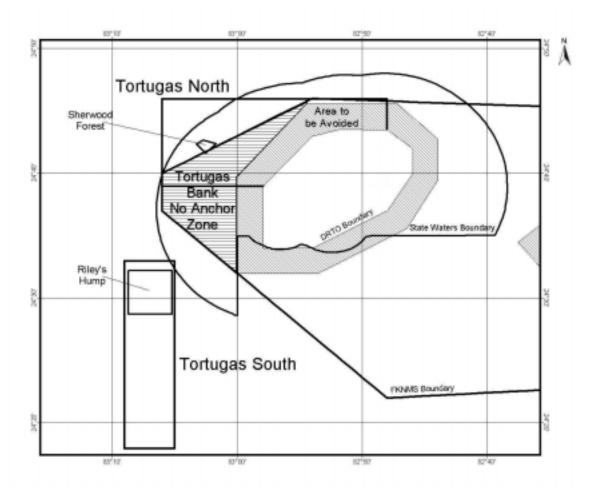


Figure 25. Graphic depicting location of Area To Be Avoided buffer surrounding the DRTO and the Tortugas Bank No Anchor Area implemented on Aug. 7, 1998 (15 C.F.R. 922.164(g)). The proposed boundary of the Tortugas Ecological Reserve (North and South), a proposed no-anchor area, is also shown.



Preferred Routes

Offshore of the Florida Keys lies the eastward flowing Gulf Stream. The mean center line of the Gulf Stream lies 65 nm south of the Dry Tortugas, and 45 nm south of Key West. Further along the Keys, the centerline moves closer to land until it is within 20 nm of Fowey Rocks (near Miami). The northern edge of the Gulf Stream is considerably closer to land however, and is generally within 15 to 20 nm of Key West.

Ships traveling west along the Keys must stay outside of the ATBA, which is approximately 4.5 nm offshore of the coral reef tract or along the approximate 600 foot depth contour. Once past Key West, ships with destinations west of the Mississippi River to Mexico will go around the Dry Tortugas before turning north for their destinations. Ships with destinations east of the Mississippi River will travel through Rebecca Channel

which separates the Dry Tortugas from the rest of the Keys (not in the ATBA) and head north. Ships traveling east usually stay in the Gulf Stream to make use of its 2.5 knot current in the vicinity of Key West.

Inside the reef, a counter current runs to the west until approximately Rebecca Channel. The current through Rebecca Channel is generally to the south as water is flowing out of the Gulf of Mexico to the Atlantic Ocean. Therefore, yachts traveling to Mexico will usually travel along the Intercoastal Waterway in this counter current between the reef and land.

Pollutant Discharges

According to a report by the Department of Commerce (1985), petroleum hydrocarbon discharges from ships within 50 nm² of the TERSA were greater than 50,000 gallons per year. Petroleum hydrocarbons discharged from ships under normal operationg conditions in the Gulf of Mexico represented an estimated 2.5 million gallons for the year 1979. In comparison, the average amount of oil spilled 12 or more miles from shore in American waters for the years 1976-1980 was 80,000 gallons/year (U.S. DOT 1983). Operational discharges are an important source of chronic discharges into the Gulf of Mexico, contributing up to 30 times more oil than accidental spills (DOC 1985).

PART IV: ALTERNATIVES INCLUDING THE PROPOSED ACTION

Introduction to the development of boundary and regulatory alternatives

Since 1991, NOAA has been concerned about the need to better protect the Tortugas area. This need is documented in the Draft and Final Environmental Impact Statement (EIS)/Management Plans for the Sanctuary (DOC 1995 and 1996). In the Draft Environmental Impact Statement and Draft Management Plan (DEIS/MP), NOAA proposed a boundary for a 110 square nautical mile (nm²) Replenishment Reserve (Ecological Reserve) in the Tortugas area to protect significant coral resources while minimizing or avoiding adverse impacts to users. Public comment indicated that the then-proposed boundary would not protect the most significant coral reef resources and identified serious adverse economic impacts on commercial fishers from the then-proposed boundary and then-proposed no-take regulations. Accepting these comments, NOAA postponed establishing a reserve and went back to the drawing board by convening an *ad hoc* 25 member Working Group (WG) of the Sanctuary Advisory Council (SAC), composed of key stakeholder representatives, eight SAC members, and government agency representatives with resource management authority in the Tortugas area to recommend a "preferred boundary alternative" for the reserve.

One of the key stakeholders in the WG process was the NPS because of its stewardship of the DRTO which is surrounded by but jurisdictionally separate from the FKNMS. The NPS's involvement in the design of the reserve was critical because of the important shallow water coral reef resources found within the Park and the connectivity of those resources with surrounding Sanctuary waters. Coordination with the NPS was further motivated by the fact that the Park is revising its general management plan concurrent with the design of the ecological reserve and is considering making part of the Park a no-take area.

The following is a description of the Working Group process.

Chronology of the Process

The process to develop the proposed ecological reserve can be described in three phases. The design phase (Phase I) took place from April 1998 to June 1999 and culminated with the SAC's recommendation and NOAA's acceptance of a preferred boundary. Phase II is the development of this DSEIS/DSMP and solicitation of public comments on them. Phase III will involve developing the Final Supplemental

Environmental Impact Statement/Final Supplemental Management Plan (FSEIS/FSMP), responding to public comment.

At the core of this planning process was the 25-member WG composed of stakeholder representatives, eight SAC members, and government agency representatives with resource management authority in the Tortugas area (see Appendix D for membership list). The WG's charge was as follows:

Using the best available information, the Tortugas 2000 Working Group will collaborate in seeking to reach agreement on a recommendation to the State of Florida and the Sanctuary Advisory Council regarding a preferred alternative for an ecological reserve in the Tortugas area. The Working Group will develop criteria for evaluating a range of alternatives regarding location, size, and regulations that are consistent with the objectives for "Ecological Reserves" that were defined in the Florida Keys National Marine Sanctuary's Final Management Plan.

Over a 13 month period, the Working Group met five times in Key West (Table 10) and built up a knowledge base on the Tortugas region using scientific information provided by Sanctuary staff, personal knowledge, knowledge passed on by their constituents, and anecdotal information (Table 11). To inform the WG of the resources and human uses of the area, two forums were held-one on ecological aspects of the region and one on socioeconomic uses. Scientists and knowledgeable locals were invited to present their information to the WG (see website www.fknms.nos.noaa.gov/tortugas for agenda and summaries of forums). All of the WG meetings were facilitated because of the controversial nature of the issue.

Table 10. Working Group Meetings.

Tuble 16. Working Group Intectings.				
Date	Purpose			
April 1998 (2 days)	Ecological Forum and setting ground rules for group process			
June 1998 (1 day)	Socioeconomic Forum			
February 1999 (2 days)	Criteria development			
April 1999 (2 days)	Boundary alternative development			
May 1999 (1 day)	Selection of preferred alternative			

Table 11. Information provided to Working Group.

Date	Information provided
May 1998	Summary of April meeting
June 1998	Tortugas website available online

July 1998	Summary of June meeting
September 1998	Summaries of Ecological and socioeconomic fora
January 1999	Resource binder containing ecological site characterization, newspaper articles, and other relevant information
March 1999	Summary of the February meeting
April 1999	Site characterization maps of ecology and uses with overlays for drafting alternative
May 1999	12 draft alternatives developed at April meeting

The Tortugas 2000 website (www.fknms.nos.noaa.gov/tortugas) was a critical tool for disseminating information and was constantly updated as the process evolved and products were produced.

Site Characterization and Geographic Informations Systems

The Sanctuary and National Park Service commissioned an ecological site characterization document composed of three chapters. Chapter One covered physical oceanography and recruitment and was completed by Dr. Tom Lee of the University of Miami. Chapter Two dealt with fish and fisheries and was completed by Dr. Jerry Ault of the University of Miami and colleagues Dr. Jim Bohnsack of the National Marine Fisheries Service and Dr. Tom Schmidt of Everglades National Park. Chapter Three was on benthic communities and was completed by Walt Jaap and Jennifer Wheaton of the Florida Marine Research Institute. The information contained in these analyses was used to inform the WG of the resources and uniqueness of the Tortugas region and the data were used to create geographic information system (GIS) maps of the resources.

In addition to the ecological information, socioeconomic data were gathered from the commercial and recreational users of the area. This was an unprecendented data collection effort spearheaded by Dr. Vernon R. (Bob) Leeworthy of NOAA. His contractors first determined that approximately 105-110 commercial fishermen used the area. They then collected information on catch, costs, and trips from 90 of the fishermen. These 90 fishermen caught over 90% of the total harvest from the Tortugas. The entire population of recreational charter users was interviewed and data on trips and costs were obtained. Through the help of the Florida Marine Research Institute, the commercial and recreational data were input into a GIS format and maps were produced showing use intensity.

A critical aspect of this GIS data was the creation of maps at a consistent scale using the same grid cell framework so comparisons could be made between maps. The study area was partitioned into one minute by one minute (approximately one square nautical mile) grid cells which facilitated the collection and analysis of data and the creation of boundary alternatives.

Building Consensus

In February the WG developed criteria for the ecological reserve that addressed ecological and socioeconomic concerns. The criteria were:

Table 12. Criteria developed at the February 1999 WG meeting.

Criteria	Objective				
Biodiversity and habitat	Try to choose an area that would contain the greatest level of biological				
	diversity and widest range of contiguous habitats.				
Fisheries sustainability	Try to choose an area that would provide the greatest benefit in protecting and enhancing commercially and recreationally important fish species, especially those that are rare, threatened, or depleted.				
• Spawing areas	Try to choose an area that would include significant fish spawning				
	aggregation sites.				
• Evil life evelor	Try to choose an area that would encompass all the habitats required to				
• Full life cycles	support the full lifecycle of commercially and recreationally important fish.				
Sufficient size	Try to choose a boundary that would encompass an area that is large enough				
	to meet the criteria listed above and to achieve the potential benefits and goals				
	of an ecological reserve.				
Allowable activities	Try to allow only those activities in the Ecological Reserve that would be compatible with achieving its goals.				
Socioeconomic impacts	Try to choose an area and craft recommendations that would serve to minimize adverse socioeconomic impacts on established users of resources in the area.				
Reference area/monitoring	Try to choose an area that would serve as a reference or control area to facilitate the monitoring of anthropogenic impacts and to evaluate the consequences of establishing the Ecological Reserve.				
Enforcement/compliance	Try to choose a boundary and craft regulations that would facilitate				
	enforcement and encourage compliance.				

On April 7, 1999, a packet of GIS maps was sent to the WG. They were instructed to overlay the grid cell transparency on each map and develop their own map of critical concerns. From this map they could formulate a draft alternative and bring it to the April meeting.

At the April 22-23 meeting, the criteria were ranked and 12 potential alternatives were drafted. Sanctuary staff presented some "strawman" alternatives that addressed single criteria for the purpose of jump starting the discussions of alternatives. In order to develop a range of alternatives, the criteria were first prioritized by the entire WG. Then, the facilitator broke up the WG into two groups: those that were conservation-oriented

and those that were use-oriented. The groups reprioritized the criteria according to their interests resulting in a less protective profile and a more protective profile. This exercise produced a matrix of three criteria weighting profiles (Table 13) that were used to develop the draft alternatives. In order to draw alternatives, the WG was broken up into 4 groups of varied perspectives (this was done to facilitate the development of consensus early on).

Table 13. Criteria weighting profile developed at the April 1999 WG meeting.

Criteria Weighting Profile "A"	Criteria Weighting Profile "B"	Criteria Weighting Profile "C"	
Mid-range Consensus	Less Protective	More Protective	
Biodiversity and Habitat 27%	Fisheries Sustainability 25%	Sufficient Size 50%	
Fisheries Sustainability 26%	Socioeconomic Impacts 25%	Fisheries Sustainability 20%	
Enforcement & Compliance 17%	Enforcement & Compliance 20%	Biodiversity and Habitat 15%	
Sufficient Size 16%	Biodiversity and Habitat 15%	Reference Area and Monitoring 5%	
Socioeconomic Impacts 9%	Reference Area and Monitoring 10%	Enforcement & Compliance 5%	
Reference Area and Monitoring 5%	Sufficient Size 5%	Socioeconomic Impacts 5%	
Total 100%	Total 100%	Total 100%	

These groups convened around roundtables and were presented with large, blank grid maps with corresponding transparent overlays. They also had workbooks showing maps of resources and uses. Each group was instructed to develop one alternative for each criteria profile. Observers who were not WG members were allowed to provide input into the drawing of the maps. Twelve draft alternatives were produced representing a range of protection (Fig. 26).

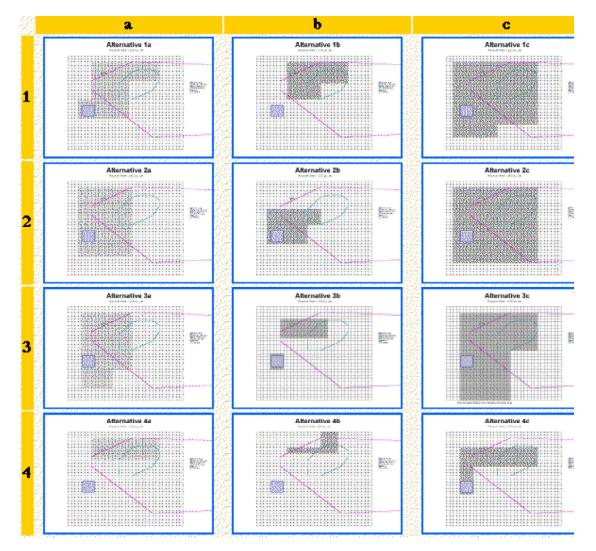


Figure 26. Potential boundary alternatives developed at the April 99 WG meeting.

At the May 22 meeting, the WG chose two (1a and 4a) (Fig. 26) of the 12 alternatives to focus on and from those two alternatives a compromise arose that was presented by members of the WG (Fig. 27). After considerable deliberation this compromise was ultimately endorsed by the WG through consensus as the recommended preferred alternative.

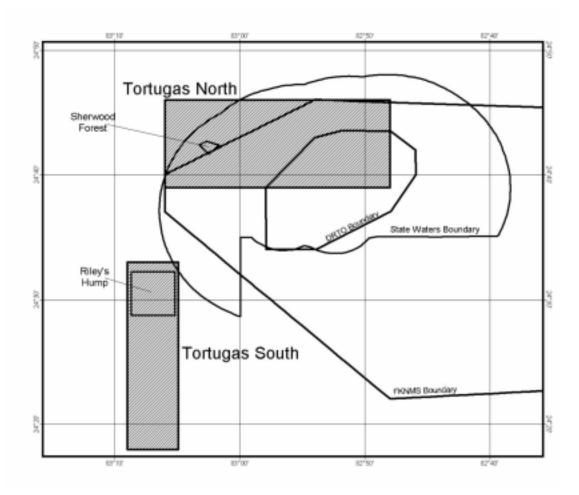


Figure 27. Preferred alternative recommended at the May 99 WG meeting.

The rationale presented by the WG for this compromise alternative was as follows:

- Protects a range of contiguous habitats including shallow areas in the DRTO.
- Sufficient size to protect biological diversity and achieve fisheries sustainability criterion
- Protects several known spawing sites and provides connectivity with other habitats.
- Includes Riley's Hump and a buffer area.
- Includes Sherwood Forest and its unique coral formations.
- Protects important habitat to the west and north of Tortugas Bank.
- Protects deepwater habitat and species, such as snowy grouper, tilefish, golden crab, and red snapper.
- Facilitates enforcement with simple boundaries.
- Leaves open significant fishing grounds for lobster and reef fish such as the southern half of Tortugas Bank which is an important fishing area in the winter.
- Leaves open fishing areas for king mackerel.
- Includes long-term monitoring sites in DRTO.
- Leaves open southern half of Tortugas Bank to be used as a reference site for gauging impacts of fishing on the ecosystem.

Sanctuary Advisory Council Recommendation

On June 15, 1999, a presentation on the WG's process and recommended preferred alternative was given to the SAC. Following a lengthy and thorough deliberation the SAC voted unanimously to adopt the recommendation of the WG and forward it to NOAA and the State of Florida. The SAC passed the following motion with unanimous consent:

The Sanctuary Advisory Council recognizes the hard work and extensive deliberations of the Working Group, a diverse group of stakeholders, in arriving at an unprecedented consensus recommendation for an ecological reserve that both protects biodiversity and minimizes impacts to users. The FKNMS SAC adopts the attached recommendation of the Tortugas 2000 Working Group Alternative as the preferred alternative for the T2000 Ecological Reserve.

Development of Sanctuary Staff Boundary Alternatives

In developing the boundary alternatives presented in this document, Sanctuary staff took into consideration the deliberations of the WG, the recommendation of the SAC, the requirements of the FKNMSPA, National Marine Sanctuaries Act and NEPA, and the NPS's proposed Research/Natural Area alternative. Sanctuary staff have developed five

boundary alternatives for analysis which represent a broad range of areas for protection (Fig. 28-31). The basis for these alternatives is the SAC's recommended preferred boundary alternative (III) as well as the two alternatives (1a and 4a) that the WG chose to focus on at their final meeting. Alternatives 1a and 4a were modified in order to create a broad range of options for consideration and are presented here as Boundary Alternatives II and IV.

To aid the reader in the analysis of this proposal, NOAA notes here that boundary alternative III is its preferred alternative. The basis for that selection appears in Part V, below. Table 14 below compares the boundary alternatives by physical attributes.

Table 14. Comparison of boundary alternatives by physical attributes.

Attribute	Boundary Alternatives Boundary Alternatives				
Titirode	I	II	III	IV	v
	(no action)			1,	·
Size ¹ (nm ²) - Total	0	55	151	175	189
- Tortugas North		<u>55</u>	91	115	144.5
- Tortugas South		0	60	60	44.5
State waters (nm ²)	0	55	77.2	101.2	102.1
State waters outside of FKNMS	0	0	22.2	46.2	47.1
jurisdiction (nm ²)					
Federal waters in Gulf Council					
jurisdiction (nm ²)					
- <u>Tortugas North</u>	<u>0</u>	<u>0</u>	<u>13.8</u>	<u>13.8</u>	<u>42.4</u>
- Tortugas South	0	0	60	60	44.5
FKNMS Boundary Expansion (new	N	N	Y (96)	Y (120)	Y (134)
area in nm²)					
% of total FKNMS area as no-take	0.5	2.5	5.9	6.8	7.4
Sherwood Forest included	N	N	Y	Y	Y
Riley's Hump included	N	N	Y	Y	Y
Percent of known spawning areas	13%	13%	63%	88%	88%
included (n=8)					
Percent of known habitats protected ²					
- Hardbottom	NA	60	76	100	100
- High relief reef	NA	85	85	100	100
- Low relief reef	NA	54	76	100	100
- Pinnacle reef	NA	100	100	100	100
- Sand bottom	NA	68	88	100	100
Volume to edge ratio	NA	1.4	2.7	2.9	3.0
Enforcement burden rank ³	NA	1	2	3	4

¹⁻ does not include area within the DRTO

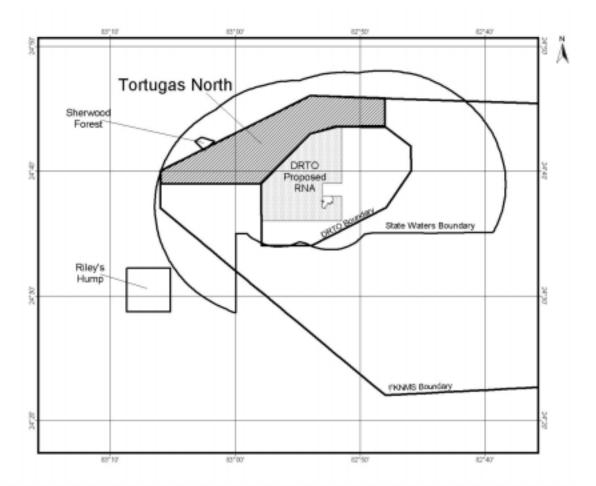
²⁻ based on habitats mapped by side scan sonar which comprise an estimated 50% of the critical habitat area

3- based on volume/edge ratio, 1=easier, 4=harder

<u>Boundary Alternative I</u>. This alternative would be taking no-action, that is, not expanding the Sanctuary boundary and not establishing a Tortugas Ecological Reserve.

Boundary Alternative II. This alternative limits the reserve to the existing Sanctuary boundary for a total area of approximately 55 nm² (Fig. 28). Areas within the SAC's recommended reserve boundary that are not protected by this alternative would have to be protected by the relevant management agency. This alternative includes a portion of Sherwood Forest and the coral pinnacles north of Tortugas Bank; it does not include Riley's Hump. It includes some coral and hardbottom habitat north of the DRTO.

Figure 28. Boundary Alternative II.



Boundary Alternative III (Preferred Boundary Alternative). This alternative would expand the boundary of the Sanctuary and its westernmost corner by approximately 36 nm² to include Sherwood Forest. In addition, this alternative would expand the boundary by adding a non-contiguous area of approximately 60 nm² to include Riley's Hump. The proposed ER would also incorporate approximately 55 nm² of the existing Sanctuary in its northern section, for a total area of approximately 151 nm². The area of the proposed ER surrounding Sherwood Forest would be called Tortugas North and encompass approximately 91 nm²; the area surrounding Riley's Hump would be called Tortugas South and encompass approximately 60 nm². This alternative would involve four different management jurisdictions: FKNMS, State of Florida, GMFMC, and NMFS, all of which are in the process of taking steps to protect the areas within their respective jurisdictions. This alternative represents the WG's recommendation adopted by the SAC and recommended to NOAA and the State of Florida (Fig. 29).

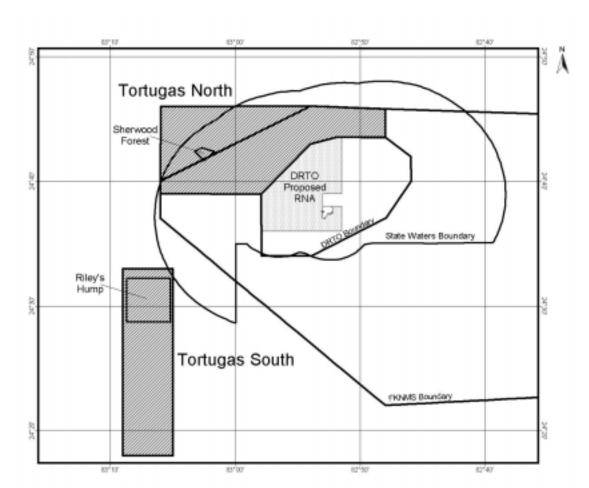
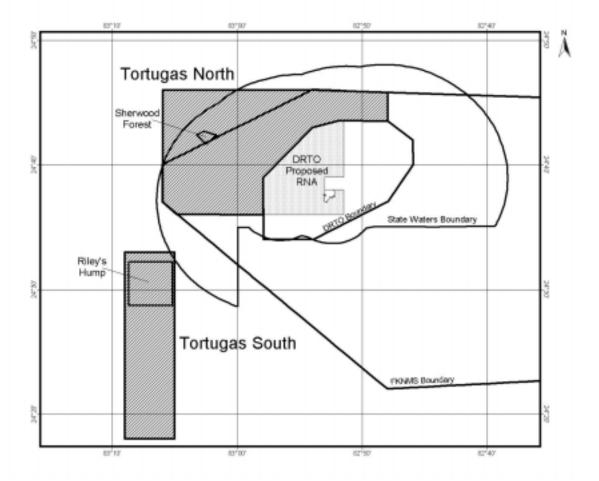


Figure 29. Boundary Alternative III (Preferred Boundary Alternative).

<u>Boundary Alternative IV</u>. This alternative would increase the area of Tortugas North over that in Alternative III by an additional 23 nm² to make it conterminous with the DRTO's proposed Research/Natural Area for a total area of approximately 175 nm² (Fig. 30). It would involve the same boundary expansion as in Alternative III. The Tortugas South area would be the same as in Alternative III.

Figure 30. Boundary Alternative IV.



Boundary Alternative V. This alternative involves a Sanctuary boundary expansion to the west by 3 nm² over alternatives III and IV to make the boundary extend as far west as as the western boundary of Torugas South. Tortugas North would be expanded to over alternatives III and IV to include this boundary expansion. The area of Tortugas North would be approximately 145 nm² (Fig. 31). The area of Tortugas South would be approximately 45 nm², by reducing its southern extent over alternatives III and IV. Under Alternative IV the overall area of the ER would be approximately 190 nm².

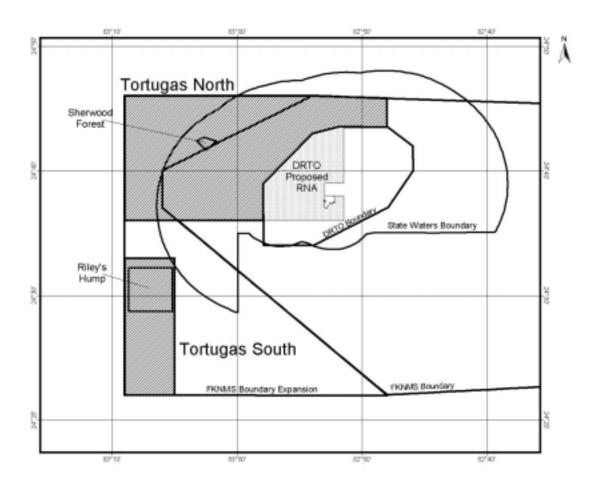


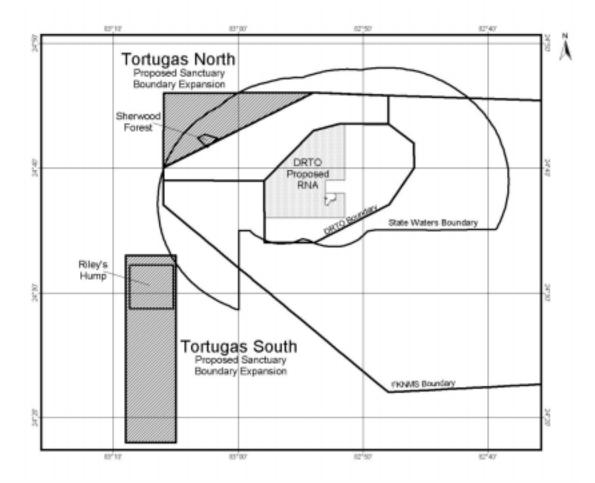
Figure 31. Boundary Alternative V showing proposed ecological reserve and boundary expansion..

Figure 33 provides a side-by-side comparison of all four boundary alternatives.

Boundary Expansion

Boundary Alternatives III, IV, and V would require expansions of the existing Sanctuary boundary (Fig. 32 for Alts. III and IV and Fig. 31 for Alt. V). The original boundary in the western portion of the Sanctuary was drawn based on bathymetry as there was little information available at the time on significant ecological features. Consistent with Executive Order 13089 on coral reef protection and consistent with establishing an ecological reserve that comprehensively protects the resources, NOAA is now proposing to expand the boundary of the Sanctuary through the adoption of Boundary Alternative III to protect nationally significant coral reef resources that were unknown to the agency and to Congress at the time the Sanctuary was designated.

Figure 32. Proposed Sanctuary boundary expansion (denoted in dark gray on map) for Boundary Alternatives III and IV.



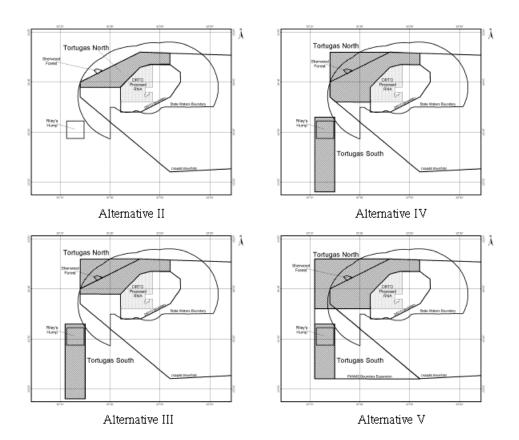


Figure 33. Side-by-side comparison of all four boundary alternatives.

Development and Description of Regulatory Alternatives

Four alternatives for regulating human activities within the reserve were developed. The regulatory alternatives are independent of the boundary alternatives (*i.e.* regulatory alternatives can be paired with various boundary alternatives).

The foundation for these alternatives is the current FKNMS Sanctuary-wide regulations (15 C.F.R. 922 Subpart P, in particular, 922.163) and the additional regulations applicable to ecological reserves (15 C.F.R. 922.164(d)). In summary, the Sanctuary-wide regulations prohibit mineral and hydrocarbon exploration; removal of, injury to, or possession of coral or live rock; alteration of, or construction on, the seabed; discharge or deposit of materials or other matter; operation of vessels in a manner that endangers life, marine resources, or property; diving and snorkeling without flying a

divers down flag; releasing exotic species; damaging or removing markers; moving, removing, injuring, or possessing Sanctuary historical resources; taking or possessing protected wildlife; possessing or using explosives or electrical charges; harvesting or possessing marine life species not in accordance with the Florida Administrative Code; and interfering with law enforcement authorities.

In summary, the ecological reserve regulations prohibit the take or disturbance of any dead or living material, fishing, discharge or deposit of any material except cooling water or engine exhaust, anchoring when a mooring buoy is available or on living or dead coral, and touching living or dead coral. Transit by vessels is allowed as long as all fishing gear is stowed away. All of the alternatives begin with this foundation. Currently, there is one ecological reserve in the Sanctuary (Western Sambo Ecological Reserve).

Other regulatory alternatives considered but rejected were taking no action, or making the entire proposed ecological reserve a no access, research/education-only area. The no action alternative was rejected because it would not provide sufficent protection to coral reef resources from anchoring and other consumptive activities. Making the entire reserve a no access, research/education-only area appears to unneccessarily restrict non-consumptive activities.

Regulatory Alternative A

• Apply existing Sanctuary-wide and, with minor modifications described below, existing ecological reserve regulations, to Tortugas North and South.

Proposed regulations:

- Tortugas North: Apply existing Sanctuary-wide and, with minor modifications described below, existing ecological reserve regulations.
- Tortugas South: Apply existing Sanctuary-wide and, with minor modifications described below, existing ecological reserve regulations.
- The existing ecological reserve regulations would be revised at 15 CFR 922.164(d)(1) to reflect that fishing would be prohibited in the Tortugas Ecological Reserve except to the extent authorized by 50 CFR Parts 622 and 635 (it is anticipated that no fishing would be authorized in the Tortugas Ecological Reserve by these Parts).

Objective: To minimize human disturbance in order to restore and maintain ecological integrity including a full assemblage of fishes, coral, and other benthic invertebrates.

Regulatory Alternative B

- Apply existing Sanctuary-wide and, with minor modifications, existing ecological reserve regulations to Tortugas North and South (as described in Alternative A).
- Prohibit anchoring in, prohibit mooring by vessels more than 100 ft in length overall (LOA), and control access to Tortugas South via permit and require a call-in prior to entering or when leaving.

Proposed regulations:

- Tortugas North. Same as in Alternative A above.
- Tortugas South. Same as in Alternative A above. In addition, prohibit anchoring, prohibit mooring by vessels more than 100 ft LOA, require a permit to enter the reserve for other than continuous transit, and require permitted vessels to call-in prior to entering or when leaving.

Description of access permit: Permit would be free, no paperwork would be required, and Sanctuary staff would be available year-round to handle requests.

Application: Applicant must call the Key West or Marathon Sanctuary office to request a permit and would have to radio into the Sanctuary staff person at Fort Jefferson (DRTO) prior to entering and upon leaving the reserve.

Required Information:

- 1. Names, addresses, and telephone numbers of owner, captain, and applicant.
- 2. Vessel name and home port
- 3. USCG documentation number, state license, or boat registration number.
- 4. Length of vessel and primary propulsion type (<u>i.e.</u>, motor or sail).
- 5. Number of divers.
- 6. Requested effective date and duration of permit.

Permit duration: For the time the vessel is in the area, not to exceed two weeks.

Restrictions: Vessels longer than 100 ft LOA cannot use the mooring buoys. Advance reservations no more than one month in advance.

Special Conditions: Doubling-up on mooring buoys would be permissible, leave and return privileges (dive during day, stay at the park overnight) would be allowed within the time period covered by the permit.

Call-in requirement: Permit holders must notify FKNMS staff at DRTO by radio no less than 30 minutes and no more than six hours before entering the reserve and upon leaving.

Objective: To minimize human disturbance in order to restore and maintain ecological integrity including a full assemblage of fishes, coral, and other benthic invertebrates and to create a reference area for studying human impacts on the ecosystem. This alternative would better protect Tortugas South by prohibiting anchoring and by controlling access (except for continuous transit) by a new type of permit. Prohibiting anchoring would better protect the coral reef resources in Tortugas South because the high cover of coral and the deep water depths make it difficult to anchor without damaging coral. The prohibition on mooring by vessels more than 100 ft LOA would protect the buoys from being ripped off their moorings by vessels exceeding the buoy's mooring capacity. Making Tortugas South a controlled access area would enhance its utility as a reference site for research and would facilitate enforcement of the regulations by giving advance notice to enforcement officers of the presence of a user vessel in this remote area.

Regulatory Alternative C (Preferred Regulatory Alternative).

- Apply existing Sanctuary-wide and, with minor modifications, existing ecological reserve regulations to Tortugas North and South (as described in Alternative A).
- Prohibit anchoring in, prohibit mooring by vessels more than 100 ft LOA, and control access to Tortugas North and South via permit and require call-in prior to entering and upon leaving (as described in Alternative B).

Proposed regulations:

- Tortugas North. Same as for Tortugas South in Alternative B above.
- Tortugas South. Same as for Tortugas South in Alternative B above.

Objective: To minimize human disturbance in order to restore and maintain ecological integrity including a full assemblage of fishes, coral, and other benthic invertebrates and to create a reference area for studying human impacts on the ecosystem. Over Regulatory Alternative B, this alternative provides increased protection to Tortugas

North by prohibiting anchoring and by controlling access (except for continuous transit) by access permit. Prohibiting anchoring would better protect the coral reef resources in Tortugas North because of the difficulty of anchoring without damaging coral due to the high cover of coral and the deep water depths. Anchoring by vessels 50 m or greater in length is already prohibited in approximately 19% of Tortugas North. The prohibition on mooring by vessels more than 100 ft LOA would protect the buoys from being ripped off their moorings by vessels exceeding the buoy's mooring capacity. Making Tortugas North a controlled access area would enhance its utility as a reference site for researching and would facilitate enforcement of the regulations by giving advance notice to enforcement officers of the presence of a user vessel in this remote area. The existing ATBA already prohibits vessels 50m or greater from accessing approximately 23% of Tortugas North.

Regulatory Alternative D

- Apply existing Sanctuary-wide and, with minor modifications, existing ecological reserve regulations to Tortugas North and South (as described in Alternative A).
- Prohibit anchoring in, prohibit mooring by vessels more than 100 ft LOA, and control access to Tortugas North via permit and require call-in prior to entering and upon leaving (as described in Alternative B).
- Prohibit anchoring in, prohibit mooring by vessels more than 100 ft LOA, and restrict access to Tortugas South to research or educational activities only.

Proposed regulations:

- Tortugas North. Same as in Alternative C above.
- Tortugas South. Except for passage without interruption through the area with fishing gear stowed away or for law enforcement purposes, no person could enter Tortugas South except to conduct or cause to be conducted scientific research or for educational use specifically authorized by and conducted in accordance with the scope, purpose, terms and conditions of a valid National Marine Sanctuary General permit (see 15 CFR 922.166(a)).

Objective: To minimize human disturbance in order to restore and maintain ecological integrity including a full assemblage of fishes, coral, and other benthic invertebrates and to create a reference area for studying human impacts on the ecosystem. Tortugas North would have the same protections as outlined in Regulatory Alternative C above. This alternative provides increased protection to Tortugas South over Alternative

C by making it a research/education-only area. Making Tortugas South a research/education-only area would greatly enhance its utility as a reference site for researching and monitoring the effects of human activities on the functioning of a coral reef ecosystem. The prohibition on mooring by vessels more than 100 ft LOA would protect the buoys from being ripped off their moorings by vessels exceeding the buoy's mooring capacity

The regulations proposed by this action would implement Regulatory Alternative C and would amend 15 CFR 922.161 to expand the boundary of the FKNMS to be consistent with Boundary Alternative III. The revised Sanctuary boundary coordinates would be set forth in Appendix I to Part 922 which would also be revised to make minor revisions in the existing boundary to correct errors, provide clarification, and reflect more accurate data and, in the area of Biscayne National Park, to provide a fixed enforceable boundary. Appendix IV to Part 922 would be revised to make the area within the coordinates for Boundary Alternative III an ecological reserve, to provide clarification, and to remove no longer needed introductory text. Appendices II, V, VI, and VII would be revised to correct errors, provide clarification, and reflect more accurate data.

The proposed regulations would revise the ecological reserve regulations at 15 CFR 922.164(d)(1) to reflect that fishing would be prohibited in the Tortugas Ecological Reserve except to the extent authorized by 50 CFR Parts 622 and 635 (it is anticipated that no fishing would be authorized in the Tortugas Ecological Reserve by these Parts); to prohibit anchoring in the Tortugas Ecological Reserve; entering the Tortugas Ecological Reserve without a valid access permit (except for continuous transit, law enforcement purposes, or monitoring); or tying a vessel greater than 100 ft (30.48 meters) LOA to a mooring buoy in the Tortugas Ecological Reserve or tying more than one vessel (other than vessels carried on board a vessel), if the combined lengths would exceed 100 ft (30.48 meters) LOA, to a mooring buoy or to a vessel tied to a mooring buoy in the ecological reserve. The reason for the length restriction is to prevent a buoy from being ripped off its mooring.

Because all anchoring would be prohibited in the northern portion of the Tortugas Bank no-anchoring zone established by 15 CFR 922.164(g), the proposed regulations would revise the zone to be consistent. The existing zone is an area within the Sanctuary boundary where vessels 50 m or greater in LOA are prohibited from anchoring. The northern portion of the zone overlaps the proposed ecological reserve.

The proposed regulations would add a new section to provide for permits for access to the ecological reserve. A person with a valid access permit would be allowed to enter the Tortugas Ecological Reserve. Access permits would not require written applications or the payment of any fee. Access permits would have to be requested at least 72 hours but no longer than one month before the date the permit would be effective. Permits could be requested via telephone or radio by contacting FKNMS at the Sanctuary offices at Key West or Marathon. A permit applicant would be required to provide, as applicable, the following information: vessel name; the names, addresses, and telephone number of the owner, operator and applicant; USCG documentation, state license, or registration number; home port; length of vessel and propulsion type (i.e., motor or sail); number of divers; and the requested effective date and duration of permit (two weeks, maximum). The Sanctuary Superintendent would issue a permit to the owner or to the owner's representative for the vessel when all applicable information has been provided. FKNMS would provide a permit number to the applicant and confirm the effective date and duration period of the permit. Written confirmation of permit issuance would be provided upon request. Permit holders would be required to notify FKNMS staff at the Dry Tortugas National Park office by telephone or radio no less than 30 minutes and no more than six hours, before entering and upon leaving the Tortugas Ecological Reserve. Permit holders could leave and return to the ecological reserve during the time their permit is effective.

Finally, the proposed regulations would add a new definition to 15 CFR 922.162, to define "length overall (LOA) or length of a vessel."

See Appendix C for the proposed draft regulations.

PART V: ENVIRONMENTAL AND SOCIOECONOMIC CONSEQUENCES OF BOUNDARY AND REGULATORY ALTERNATIVES

Environmental Consequences

This section compares the differences in environmental impacts among the boundary and regulatory alternatives being considered for the proposed reserve.

Boundary Alternative I is the no-action or status quo alternative. Some protection to coral and bottom formations is already provided in part of the area by the existing anchoring prohibition that applies to vessels 50m or greater in registered length. The existing ATBA also provides some protection to part of the area by prohibiting access by tank vessels and by vessels 50m or greater in registered length. This alternative assumes that no action would be taken and that the current trajectory of uses and concomitant threats to the area would continue. Anchoring by large vessels on Riley's Hump would continue destroying coral reefs and essential fish habitat. Cumulative impacts from fishing would continue to alter the ecosystem through the removal of top predators which has cascading effects on the trophic structure of the ecosystem and the removal of spawning aggregations. Fishing also would continue to degrade the genetic integrity of species making them less resilient to stress. Fishing would continue to skew the size structure of the population toward smaller individuals that produce significantly fewer eggs than large adults which compromises the ability of the population to sustain itself. Cumulative impacts from fishing gear such as the use of shrimp trawls, bycatch, lobster traps, fish traps, and grapples for retrieving trap lines would continue to erode the integrity of the ecosystem by destroying habitat and juvenile organisms. NOAA deems this an unacceptable alternative because it allows for the continued degradation of a nationally significant coral reef community and associated resources such as fish and invertebrates. The degradation of this critical region impairs the long-term ecological integrity of the Sanctuary.

Boundary Alternative II limits the reserve area to within the existing Sanctuary boundary. Under Regulatory Alternative A (see Part IV, above) this alternative would protect the northern half of Tortugas Bank including the high profile coral reef areas found around Little Bank and Eight Fathom Rock and along the northern edge of the DRTO by making it subject to the existing regulations applicable to ecological reserves (this area is already subject to the existing Sanctuary-wide regulations). However, the majority of the critical habitat found in Sherwood Forest would not be protected nor would the highly productive Riley's Hump area. Protecting the northern half of Tortugas

Bank would facilitate the study of fishing effects where the half lying within the reserve and thus subject to the no-take restriction represents the effects area and the half lying outside the reserve and thus not subject to the no-take restriction represents the reference area. One of the eight known fish spawning areas would be protected by this alternative. Of the known coral reef habitat in the area being considered for the reserve, Boundary Alternative II would protect approximately 80% of it and 60% of the hardbottom area. This alternative would be the easiest to enforce because of its small size and relative proximity to the base of operations in the DRTO. Regulatory alternatives B and D are not applicable to this boundary alternative. Under Regulatory Alternative C above (see Part IV, above), in addition to the Sanctuary-wide regulations and the existing ecological reserve regulations, anchoring would be prohibited and non-continuous transit access would be limited by permit. This would provide increased protection to the significant coral reef resources of the area by preventing anchor damage from all vessels and would faciliate enforcement by giving advance notice to enforcement officers of the presence of a user vessel.

There may be some potential negative impacts on surrounding resources from the displacement of fishing activity from the reserve. This impact is the same under all of the regulatory alternatives since they all displace consumptive users. The impacts would be most prevalent on the southern half of Tortugas Bank that is currently a heavily fished area. Impacts on lobster would be minimal given the State of Florida's trap reduction program. Habitat destruction from gear impacts may increase due to increased fishing effort in adjacent areas. Impacts on fish resources may be greater given their overfished status outside of the reserve. It remains to be seen whether the impact will be mitigated or exacerbated by spillover of adult biomass into adjacent areas such as the southern half of Tortugas Bank.

Boundary Alternative III (Preferred Boundary Alternative) consists of two components: Tortugas North covering the northern half of Tortugas Bank including Sherwood Forest and Tortugas South covering Riley's Hump and deep water areas to the south. Under all of the regulatory alternatives, deepwater habitats and species such as red snapper, snowy grouper, tilefish, and golden crab would be protected. This boundary alternative includes a contiguous expansion of the Sanctuary to encompass the northwest corner of the Tortugas North and a non-contiguous Sanctuary boundary expansion to encompass Tortugas South, neither of which is subject to the existing Sanctuary-wide regulations. Protecting the northern half of Tortugas Bank would facilitate the study of fishing effects where the half lying with the reserve and thus subject to the no-take restriction represents the effects area and the half lying outside the reserve and thus not

subject to the no-take restriction represents the reference area. This alternative would protect 5 of the 8 known fish spawning areas as well as approximately 87% of the known coral reef habitat and 76% of the known hardbottom habitat.

Under Regulatory Alternative B above, in addition to the Sanctuary-wide regulations and the existing ecological reserve regulations, anchoring would be prohibited and access would be limited by permit. This would provide increased protection to the significant coral reef resources of Tortugas South by preventing anchor damage and would faciliate enforcement in Tortugas South, a remote area, by giving advance notice to enforcement officers of the presence of a user vessel. Under Regulatory Alternative C above (see Part IV), in addition to the Sanctuary-wide regulations and the existing ecological reserve regulations, anchoring would be prohibited and access would be limited by permit in both Tortugas North and South. This would provide increased protection to the significant coral reef resources of Tortugas North and South by preventing anchor damage and would faciliate enforcement in Tortugas North and South, remote areas, by giving advance notice to enforcement officers of the presence of a user vessel. Under Regulatory Alternative D above (see Part IV), one additional protection in Tortugas South would be provided by allowing access only for research and educational purposes. This would greatly enhance the utility of Tortugas South as a reference site for researching and monitoring the effects of human activities on the functioning of a coral reef ecosystem.

Boundary Alternative IV is similar in configuration to Alternative III but is larger in area. Tortugas North would be expanded to the south by an additional 23 square nautical miles to coincide with the DRTO's proposed Research/Natural Area. This would protect the habitats found along the southwest slope of the bank that forms the Dry Tortugas thereby protecting contiguous habitats from shallow to deep water. It would also encompass all of the productive habitat on Tortugas Bank including a known fish spawning area. As for Alternative III, this alternative would require a contiguous expansion of the Sanctuary boundary to encompass the northwest corner of the Tortugas North and a non-contiguous Sanctuary boundary expansion to encompass Tortugas South. Because this alternative covers all of Tortugas Bank there would be no comparable reference area to assess the impacts of fishing. This alternative would encompass 6 out of 8 known fish spawning sites. It is estimated that 100% of the known coral and hardbottom habitat would be protected by this alternative.

Under Regulatory Alternative B above (see Part IV), in addition to the Sanctuary-wide regulations and the existing ecological reserve regulations, anchoring would be prohibited and access would be limited by permit in Tortugas South. This would provide increased protection to the significant coral reef resources of Tortugas South by

preventing anchor damage and would faciliate enforcement in Tortugas South, a remote area, by giving advance notice to enforcement officers of the presence of a user vessel. Under Regulatory Alternative C above (see Part IV), in addition to the Sanctuary-wide regulations and the existing ecological reserve regulations, anchoring would be prohibited and access would be limited by permit in both Tortugas North and South. This would provide increased protection to the significant coral reef resources of Tortugas North and South by preventing anchor damage and would faciliate enforcement in Tortugas North and South, remote areas, by giving advance notice to enforcement officers of the presence of a user vessel. Under Regulatory Alternative D above (see Part IV), one additional protection in Tortugas South would be provided by allowing access only for research and educational purposes. This would greatly enhance the utility of Tortugas South as a reference site for researching and monitoring the effects of human activities on the functioning of a coral reef ecosystem.

Boundary Alternative V, as in Alternatives III and IV, includes two components: Tortugas North and Tortugas South. However, Tortugas North would be expanded to the west by 28.6 nm² from that in Alternative IV to encompass more deep water habitats and Tortugas South would be reduced in size by 15.5 nm² from that in alternatives III and IV. While this alternative would require a boundary expansion as would Alternatives III and IV, this alternative would require a much larger boundary expansion and one that was contiguous with the existing boundary, and would make waters outside of the reserve but within the additional Sanctuary area subject to the Sanctuary-wide regulations (15 C.F.R. § 922.163). Because this alternative covers all of Tortugas Bank, there would be no comparable reference area to assess the impacts of fishing. This alternative would encompass 7 out of 8 known fish spawning sites and would protect all of the known coral and hardbottom habitat. The expansion of Tortugas North to the west means increased protection for deepwater habitats and associated species. The reduction in size of Tortugas South means less protection for deep water habitat and associated species.

Under Regulatory Alternative B above (see Part IV), in addition to the Sanctuary-wide regulations and the existing ecological reserve regulations, anchoring would be prohibited and access would be limited by permit in Tortugas South. This would provide increased protection to the significant coral reef resources of Tortugas South by preventing anchor damage and would faciliate enforcement in Tortugas South, a remote area, by giving advance notice to enforcement officers of the presence of a user vessel. Under Regulatory Alternative C above (see Part IV), in addition to the Sanctuary-wide regulations and the existing ecological reserve regulations, anchoring would be prohibited and access would be limited by permit in both Tortugas North and South. This

would provide increased protection to the significant coral reef resources of Tortugas North and South by preventing anchor damage and would faciliate enforcement in Tortugas North and South, remote areas, by giving advance notice to enforcement officers of the presence of a user vessel. Under Regulatory Alternative D above (see Part IV), one additional protection in Tortugas South would be provided by allowing access only for research and educational purposes. This would greatly enhance the utility of Tortugas South as a reference site for researching and monitoring the effects of human activities on the functioning of a coral reef ecosystem.

Socioeconomic Consequences of Boundary and Regulatory Alternatives

Background

This section meets the requirements of Executive Order 12866, which requires for this action which has been determined to be significant for purposes of review by the Office of Management and Budget (OMB), a draft text of the regulations to be proposed, a reasonably detailed description of the need for the action, an explanation of how the action will meet that need, and an assessment of the potential costs and benefits, including an explanation of the manner in which the action is consistent with statutory mandates and, to the extent permitted by law, promotes the President's priorities and avoids undue interference with State, local, and tribal governments in the exercise of their governmental functions (referred to as Regulatory Impact Review (RIR)). This section, together with Parts I and IV of this DSEIS, meets the requirements of the Regulatory Flexibility Act which requires the preparation of an Initial Regulatory Flexibility Analysis (IRFA) setting forth a description of the reasons why regulatory action is being considered, a succint statement of the objectives of, and the legal basis for the regulatory action, a description of, and where feasible, an estimate of the number of small entities that the regulations would apply to, a description of the projected reporting, recordkeeping and other compliance requirements of the regulations, including an estimate of the classes of small entities that would be subject to these requirements and the type of professional skills necessary to prepare any required report or record, an identification, to the extent practicable, of all relevant Federal rules which may duplicate, overlap or conflict with the regulations, and a description of any significant alternatives to the regulations that would accomplish the stated objectives of applicable statutes and which would minimize any significant economic impact of the rule on small entities. This section provides a comprehensive review of the level and incidence of impact associated with the proposed regulatory actions. The section also provides a review of the problems and policy objectives prompting the regulatory proposals and an evaluation of the significant alternatives that meet the objectives of the FKNMSPA and minimize socioeconomic impacts.

The RIR and IRFA presented here are based on a complete socioeconomic impact analysis that can be found in Leeworthy and Wiley (1999). Leeworthy and Wiley (1999) contains complete descriptions of the data and methods used and contains technical appendices that provide more detailed results than provided in the summary tables included here. The technical appendices also provide how consumer's surpluses were calculated for the commercial fisheries and the geographic information system (GIS)

maps that show the distributions of commercial catch and recreation activity in the Tortugas Ecological Reserve Study Area (TERSA).

Statement of Need

See Part I of this document for a statement of need and why regulatory action is being considered.

Goals, Objectives and Legal Basis

See Part I of this document for the goals and objectives of, and legal basis for this action.

Discussion of all relevant State and Federal rules which may duplicate, overlap or conflict with the regulations

The Gulf of Mexico Fishery Management Council may amend several of its Fishery Management Plans to prohibit fishing in the areas of the Tortugas North and South beyond State waters that are in the Exclusive Economic Zone. The National Marine Fisheries Service would implement these amendments by issuance of a no-fishing rule for these areas. This action in conjunction with the Sanctuary rule on no-take would ensure comprehensive protection for the coral reef resources and would facilitate user awareness and compliance with the rules.

The State of Florida may implement a no-fishing rule for the areas of Tortugas North within State waters. This action in conjunction with the Sanctuary rule on no-take would ensure comprehensive protection for the coral reef resources and would facilitate user awareness and compliance with the rules.

Approach to the Analysis

In a standard benefit-cost analysis (BCA), the benefits and costs are identified, and to the extent practical, the benefits and costs are quantified. Benefits and costs in the BCA framework are usually limited to consumer's surpluses and producer's surpluses or economic rents. The approach used here is broader than the BCA approach. Here we do identify and quantify, where possible, consumer's surpluses and economic rents. Generally, we concluded that economic rents did not exist in either the recreation industry or in the commercial fisheries (See Leeworthy and Wiley, 1999). Consumer's surplus and economic rents are generally referred to as non-market economic values and are the appropriate inputs in a BCA. However, BCA is usually focused on economic

efficiency arguments where it is assumed that the economy is at full employment and labor and capital are completely mobile. In addition, equity issues are also usually ignored in the calculus of BCA. Our socioeconomic impact analysis recognizes the limitations of BCA. A great deal of focus is placed on the market economic impacts as measured by direct revenue, costs and profits of the business firms directly affected by the "no-take" regulations. These impacts are then translated into the secondary or multiplier impacts on the local economy. For the recreational industry, the impact area is defined as Monroe County, Florida and, for the commercial fisheries the impact areas are Monroe County and Lee/Collier counties. For the commercial fisheries, the results presented here are an aggregation of the impacts on both Monroe and Lee/Collier counties. The market economic impacts include estimates of output/sales, income and employment. The details by impacted area can be found in Leeworthy and Wiley (1999).

The approach begins by first analyzing the affects of the "no-take" regulation for each boundary alternative. Analyses are presented for the recreation industry (broken down into consumptive and nonconsumptive), the commercial fisheries, commercial shipping, treasure salvors and then other benefits (non-users, scientific and education values). The next step is to analyze other regulations. Other regulations include the no anchoring/required mooring buoy use regulation, access restrictions, and sanctuary-wide regulations (for boundary alternatives that include areas outside current Sanctuary boundary). For most of the sanctuary-wide regulations, there is no additional or incremental impact over the "no-take" regulation.

The approach used here proceeds in two basic steps for the recreation industry and the commercial fisheries. First, the impacts are estimated under the assumption that all the activities displaced result in complete loss. This is done by simply adding up all the activities within the geographic area defined by an ecological reserve boundary (*i.e.*, the no-take area) and applying the appropriate economic parameters. In the second step, a qualitative approach is used to assess whether the results from step 1 are likely to occur. Here mitigating factors and offsetting factors are taken into account and an assessment is made as to whether net benefits or costs exist in the short and longer terms. Over the long term, the ecological reserve is expected to generate replenishment effects to the fisheries. In the commercial reef fisheries, there may be some short term losses, however over the longer term, the expectation is that there would be long-term benefits even to commercial reef fishermen and related dependent businesses.

Results are presented in four sections. The first section addresses the recreation industry. Consumptive recreation is separated from non-consumptive recreation since consumptive recreation activities are displaced from the "no-take" areas and may

potentially be negatively impacted, while non-consumptive activities would be beneficiaries of the "no-take" areas. The second section addresses the commercial fisheries which would all be displaced from the "no-take" areas and thus potentially negatively impacted. Section three addresses other potential benefits of the "no-take" areas including non-use economic values, scientific values, and education values. Section four addresses the costs of the management action to create the reserve. This analysis assumes that all entities impacted are small entities within the meaning of the Regulatory Flexibility Act.

Definition of the Study Areas. For purposes of the analyses presented in this report, there are five basic study areas. The first is a 1,020 square mile area called the TERSA (Fig. 34). This was the area selected by the FKNMS for analyzing different alternatives for the proposed Tortugas Ecological Reserve. All socioeconomic information was collected and organized in the TERSA at geographical resolution of one square mile. Detailed descriptions of the data are included for the recreation industry and for the commercial fisheries.

Sherwood Forest

Dry Tortugas
National Park

State Waters

Gulf of Mexico Fishery South Atlantic Fishery
Management Council

Management Council

34730

03740

03740

03740

03740

03740

03740

03740

03740

03740

03740

03740

03740

03740

03740

03740

03740

03740

03740

03740

03740

03740

03740

03740

03740

03740

03740

03740

03740

03740

03740

03740

03740

03740

Figure 34. Tortugas Ecological Reserve Study Area.

Boundary Alternatives

For a description of the boundary alternatives see Development of Sanctuary Staff Boundary Alternatives above.

No-take Regulations

Recreation Industry

Boundary Analysis. The interpretation of the estimates provided in this analysis is critical to understanding the "true" impact of the various alternatives proposed for the Tortugas Ecological Reserve. The estimates from our geographic information system (GIS) analysis for the different boundary alternatives are simply the sum of each measurement within the boundaries for a given alternative. The estimates therefore represent the maximum total potential loss from displacement of the consumptive

recreational activities. This analysis ignores possible mitigating factors and the possibility of net benefits that might be derived if the proposed ecological reserve has replenishment effects. Although the extent of the mitigating factors or the potential benefits from replenishment is unknown, this analysis will discuss these as well as other potential benefits of the proposed ecological reserve after the maximum potential losses from displacement of the current consumptive recreational uses are presented and discussed.

There are two types of potential losses identified and quantified in the analysis--non-market economic values and market economic values.

Non-Market Economic Values. There are two types of non-market economic values. The first is consumer's surplus, which is the amount an individual is willing to pay for a good or service over and above what he or she is required to pay for the good or service. It is a net benefit to the consumer and in the context of recreation use of natural resources, where the natural resources go unpriced in markets, this value is often referred to as the net user value of the natural resource. The second type of non-market economic value is one received by producers or owners of the businesses providing goods or services to the users of the natural resources. This is commonly referred to as producer's surplus. The concept is similar to consumer's surplus in that the businesses do not pay a price for the use of natural resources when providing goods or services to users of the resources. However, this concept is a little more complicated because, in "welfare economics", not all producer's surplus is considered a proper indicator in the improvement of welfare. Only that portion of producer's surplus called "economic rent" is appropriate for inclusion. Economic rent is the amount of profit a business receives over and above a normal return on investment (i.e., the amount of return on investment that could be earned by switching to some alternative activity). Again, because businesses that depend on natural resources in the Tortugas do not have to pay for the use of them, there exists the possibility of earning above normal rates of return on investment or "economic rent". This like consumer's surplus, would be additional economic value attributable to the natural resources (i.e., another user value).

Economic rents are different from consumer's surplus in that supply and demand conditions are often likely to lead to dissipation of the economic rents. This is generally true for most open access situations. As new firms enter the industry because of the lure of higher than normal returns on investment, the net effect is to eliminate most if not all of the economic rent. However, given the remoteness of the TERSA, it is likely that all economic rents would not be eliminated. Accounting profits are used as a proxy for economic rents in the analysis. The absolute levels of accounting profits are not a good

proxy for economic rents, however, they are used here as an index for assessing the relative impacts across the different boundary alternatives.

The estimates for consumer's surplus were derived by combining estimates of person-days from all the operators in the TERSA with estimates of consumer's surplus per person-day from Leeworthy and Bowker 1997. The estimates were derived separately by season (see Leeworthy and Wiley 1999).

Market Economic Values. Revenues from the charter boat operations that provided service to the consumptive recreational users provide the basis for this portion of the analysis. Total output/sales, income and employment impacts on the Monroe County economy are then derived from these estimates. These impacts include the ripple or multiplier impacts. Total output/sales is equal to business revenue times the total output multiplier of 1.12 from English et al 1996. Income is then derived by taking the total output/sales impact and dividing by the total output-to-income ratio (2.63) from English et al. And, total employment was derived by dividing the total income impact by the total income-to-employment ratio (\$23,160) from English et al.

Boundary Alternative I: No Action

The no-action alternative simply means that the proposed Tortugas Ecological Reserve and corresponding no-take regulations would not take place. The no-action alternative has a simple interpretation in that any costs of imposing the no-take regulations, for any given alternative with no-take regulations, would be the benefits of the no-action alternative. That is, by not adopting the no-take regulations, the costs are avoided. Similarly, any benefits from imposing the no-take regulations, for any given alternative with no-take regulations, would be the costs of the no action alternative. That is, by not adopting the no-take regulations, the costs are the benefits lost by not adopting the no-take regulations. Said another way, the opportunities lost. The impacts of the no-action alternative can only be understood by comparing it to one of the proposed alternatives. Thus the impacts of the no-action alternative can be obtained by reading the impacts from any of the proposed alternatives in reverse (Tables 15-22). Table 15 shows the 1997 baseline conditions.

Table 15. Boundary analysis summary: TERSA- Consumptive recreation.

	Divin	g for Lobsters	Fishing	Sp	earfishing	Total
Within FKNMS Boundary						
Person-Days		1,442	12,215		1,569	15,226
Revenue	\$	99,282	\$ 579,143	\$	291,898	\$ 970,323
Cost	\$	68,372	\$ 471,657	\$	149,503	\$ 689,532
Profit	\$	30,909	\$ 107,497	\$	142,395	\$ 280,801
Number of Firms		2	10		3	12 1
Consumer Surplus	\$	131,222	\$ 996,744	\$	144,034	\$ 1,272,000
Outside FKNMS Boundary						
Person-Days		288	4,163		303	4,754
Revenue	\$	19,868	\$ 267,597	\$	41,795	\$ 329,260
Cost	\$	13,680	\$ 217,794	\$	22,926	\$ 254,400
Profit	\$	6,188	\$ 49,804	\$	18,869	\$ 74,861
Number of Firms		2	4		2	5 1
Consumer Surplus	\$	26,208	\$ 339,619	\$	27,815	\$ 393,642
Total						
Person-Days		1,730	16,378		1,872	19,980
Revenue	\$	119,150	\$ 846,740	\$	333,693	\$ 1,299,583
Cost	\$	82,052	\$ 689,451	\$	172,429	\$ 943,932
Profit	\$	37,097	\$ 157,301	\$	161,264	\$ 355,662
Number of Firms		2	10		3	12 1
Consumer Surplus	\$	157,430	\$ 1,336,363	\$	171,850	\$ 1,665,643

^{1.} Number of firms does not add up to the total because individual firms may engage in more than one activity.

Table 16. Boundary Analysis Summary: Alternative II/Regulatory alternative C - Consumptive Recreation

	 Diving to	r Lobsters ⁻	Fisl	ning"	Spear	hshing*	Te	otal~	
Within FKNMS Boundary									
Person-Days	461	(31.97%)	200	(1.64%)	485	(30.91%)	1,146	(7.53%)	
Revenue	\$ 31,732	(31.96%)	\$ 24,691	(4.26%)	\$ 66,816	(22.89%)	\$ 123,239	(12.70%)	
Cost	\$ 21,862	(31.98%)	\$ 14,496	(3.07%)	\$ 36,656	(24.52%)	\$ 73,014	(10.59%)	
Profit	\$ 9,870	(31.93%)	\$ 10,195	(9.48%)	\$ 30,160	(21.18%)	\$ 50,225	(17.89%)	
Number of Firms	2	(100.00%)	8	(80.00%)	3	(100.00%)	9	(75.00%)	1
Consumer Surplus	\$ 41,977	(31.99%)	\$ 15,859	(1.59%)	\$ 44,548	(30.93%)	\$ 102,384	(8.05%)	
outside FKNMS Boundary									
Person-Days	-	(0.00%)	-	(0.00%)	-	(0.00%)	-	(0.00%)	
Revenue	\$ -	(0.00%)	\$ -	(0.00%)	\$ -	(0.00%)	\$ -	(0.00%)	
Cost	\$ -	(0.00%)	\$ -	(0.00%)	\$ -	(0.00%)	\$ -	(0.00%)	
Profit	\$ -	(0.00%)	\$ -	(0.00%)	\$ -	(0.00%)	\$ -	(0.00%)	
Number of Firms	-	(0.00%)	-	(0.00%)	-	(0.00%)	-	(0.00%)	1
Consumer Surplus	\$ -	(0.00%)	\$ -	(0.00%)	\$ -	(0.00%)	\$ -	(0.00%)	
otal									
Person-Days	461	(26.65%)	200	(1.22%)	485	(25.91%)	1,146	(5.74%)	
Revenue	\$ 31,732	(26.63%)	\$ 24,691	(2.92%)	\$ 66,816	(20.02%)	\$ 123,239	(9.48%)	
Cost	\$ 21,862	(26.64%)	\$ 14,496	(2.10%)	\$ 36,656	(21.26%)	\$ 73,014	(7.74%)	
Profit	\$ 9,870	(26.61%)	\$ 10,195	(6.48%)	\$ 30,160	(18.70%)	\$ 50,225	(14.12%)	
Number of Firms	2	(100.00%)	8	(80.00%)	3	(100.00%)	9	(75.00%)	1
Consumer Surplus	\$ 41,977	(26.66%)	\$ 15,859	(1.19%)	\$ 44,548	(25.92%)	\$ 102,384	(6.15%)	

^{1.} Number of firms does not add up to the total because individual firms may engage in more than one activity.

2. Percent of TERSA (See Table 15) by activity and total in parentheses.

Boundary Alternative II

Non-Market Economic Values. This alternative would displace over 26% of the total person-days of diving for lobsters, about 26% of the spearfishing, and just over 2% of the fishing. Across all three consumptive recreational activities just under 6% of the person-days would be displaced (Table 16). This alternative is entirely within the FKNMS boundary. Because of the way in which consumer's surpluses are calculated, they generally mirror the patterns in displaced use. Minor differences would be due to the distributions across activities by season. Only in the case of diving for lobsters are the impacts on person-days and profits equal. For spearfishing, the impacts on profits are lower than the affect on person-days (18.7% versus 25.9%), while for fishing the affect is

greater on profits than on person-days (6.5% versus 1.2%). The GIS generated maps show why diving for lobsters and spearfishing are relatively more affected than fishing. The reason is that diving for lobsters and spearfishing are concentrated on Tortugas Bank, while relatively little fishing currently takes place on the Tortugas Bank.

Market Economic Values. Presently, there are 12 charter boats operating within the TERSA, nine of which would be potentially affected by this alternative. Direct business revenue would include potential losses of 26.6% for diving for lobsters, 20% for spearfishing, and 3% for fishing. Across all three consumptive recreational activities, 9.5% of revenue would be potentially affected (Table 16).

Through the ripple or multiplier effects, 11-13% of output/sales, income and employment associated with all the consumptive recreational activities in the TERSA could potentially be lost (Table 21). Although these costs could have an affect on the nine firms operating in the TERSA, the affect would not likely be noticed in the Monroe County economy because the affect would amount to only a fraction of a percent of the total economy supported by recreating visitors to the Florida Keys (Table 22).

Boundary Alternative III (Preferred Boundary Alternative)

Non-Market Economic Values. Because the portion of this alternative that is within the FKNMS boundary is exactly the same as Alternative II, the analysis for these two activities will be exactly the same for the two alternatives. The alternative would displace over 26% of the total person-days of diving for lobsters, about 26% of the spearfishing, and just over 3% of the fishing. Across all three consumptive recreational activities over 7% of the person-days would be displaced (Table 17). For fishing, 40% of the displaced activity would be from within the FKNMS boundary. Consumer's surpluses generally mirror patterns of displaced use. Again, minor differences would be due to the distributions across activities by season. Only in the case of diving for lobsters are the effects on person-days and profits equal. For spearfishing, the effects on profits is lower than the affect on person-days (18.7% versus 25.9%), while for fishing the effect is greater on profits than on person-days (10.2% versus 3.0%).

Table 17. Boundary Analysis Sun	ımary: 1	Alternative	III/Reg. Alterna	tive C - C	Consumptive	Recreation					
		Diving fo	r Lobsters ²		Fish	ning ²	Spear	fishing ²	To	tal ²	
Within FKNMS Boundary											
Person-Days		461	(31.97%)		200	(1.64%)	485	(30.91%)	1,146	(7.53%)	
Revenue	\$	31,732	(31.96%)	\$	24,691	(4.26%)	\$ 66,816	(22.89%)	\$ 123,239	(12.70%)	
Cost	\$	21,862	(31.98%)	\$	14,496	(3.07%)	\$ 36,656	(24.52%)	\$ 73,014	(10.59%)	
Profit	\$	9,870	(31.93%)	\$	10,195	(9.48%)	\$ 30,160	(21.18%)	\$ 50,225	(17.89%)	
Number of Firms		2	(100.00%)		8	(80.00%)	3	(100.00%)	9	(75.00%)	1
Consumer Surplus	\$	41,976	(31.99%)	\$	15,859	(1.59%)	\$ 44,550	(30.93%)	\$ 102,385	(8.05%)	
Outside FKNMS Boundary											
Person-Days		-	(0.00%)		297	(7.13%)	-	(0.00%)	297	(6.25%)	
Revenue	\$	-	(0.00%)	\$	28,815	(10.77%)	\$ -	(0.00%)	\$ 28,815	(8.75%)	
Cost	\$	-	(0.00%)	\$	23,254	(10.68%)	\$ -	(0.00%)	\$ 23,254	(9.14%)	
Profit	\$	-	(0.00%)	\$	5,561	(11.17%)	\$ -	(0.00%)	\$ 5,561	(7.43%)	
Number of Firms		-	(0.00%)		2	(50.00%)	-	(0.00%)	2	(40.00%)	1
Consumer Surplus	\$	-	(0.00%)	\$	23,570	(6.94%)	\$ -	(0.00%)	\$ 23,570	(5.99%)	
Total											
Person-Days		461	(26.65%)		497	(3.03%)	485	(25.91%)	1,443	(7.22%)	
Revenue	\$	31,732	(26.63%)	\$	53,506	(6.32%)	\$ 66,816	(20.02%)	\$ 152,054	(11.70%)	
Cost	\$	21,862	(26.64%)	\$	37,750	(5.48%)	\$ 36,656	(21.26%)	\$ 96,268	(10.20%)	
Profit	\$	9,870	(26.61%)	\$	15,756	(10.02%)	\$ 30,160	(18.70%)	\$ 55,786	(15.69%)	
Number of Firms		2	(100.00%)		8	(80.00%)	3	(100.00%)	9	(75.00%)	1
Consumer Surplus	\$	41,976	(26.66%)	\$	39,429	(2.95%)	\$ 44,550	(25.92%)	\$ 125,955	(7.56%)	

1. Number of firms does not add up to the total because individual firms may engage in more than one activity 2. Percent of TERSA (See Table 15) by activity and total in parentheses.

Market Economic Values. Nine of the twelve charter boats operating within the TERSA would be potentially affected by this alternative. Direct business revenue would include potential losses of 26.6% for diving for lobsters, 20.0% for spearfishing, and 6.3% for fishing. Across all three consumptive recreational activities, 11.7% of revenue would be potentially affected (Table 17).

Through the ripple or multiplier effects, 16-17% of output/sales, income and employment associated with all the consumptive recreational activities in the TERSA could potentially be lost (Table 21). Although these costs could have an affect on the nine firms operating in the TERSA, the affect would not likely be noticed in the Monroe County economy because the it would amount to only a fraction of a percent of the total economy supported by recreating visitors to the Florida Keys (Table 22).

Boundary Alternative IV

Non-Market Economic Values. This alternative would displace over 73% of the total person-days of diving for lobsters, just under 72% of the spearfishing, and over 6% of the fishing. Across all three consumptive recreational activities over 18% of the person-days would be displaced (Table 18). All the diving for lobsters and spearfishing activity displaced would be from within the FKNMS boundary. For fishing, 71% of the displaced activity would be from within the FKNMS boundary. Similarly to the other alternatives, consumer's surpluses mirror the patterns in displaced use because of the way in which they are calculated. Minor differences would be due to the distributions across activities by season. Again, profits are only equal to the affect on person-days for diving for lobsters. For spearfishing, the effects on profits is lower than the affect on persondays (56.2% versus 71.7%), while for fishing the affect is greater on profits than on person-days (17.6% versus 6.3%).

Table 18. Boundary Analysis Sum	mary:	Alternative	IV/Reg. Alterno	ative C - C	Consumptiv	e Recreation					
		Diving fo	r Lobsters ²		Fish	hing ²	Spear	fishing ²	To	tal ²	
Within FKNMS Boundary											
Person-Days		1,269	(88.00%)		736	(6.03%)	1,343	(85.60%)	3,348	(21.99%)	
Revenue	\$	87,361	(87.99%)	\$	60,261	(10.41%)	\$ 196,944	(67.47%)	\$ 344,566	(35.51%)	
Cost	\$	60,165	(88.00%)	\$	38,093	(8.08%)	\$ 106,360	(71.14%)	\$ 204,618	(29.67%)	
Profit	\$	27,196	(87.99%)	\$	22,168	(20.62%)	\$ 90,584	(63.61%)	\$ 139,948	(49.84%)	
Number of Firms		2	(100.00%)		8	(80.00%)	3	(100.00%)	10	(83.33%)	1
Consumer Surplus	\$	115,449	(87.98%)	\$	58,501	(5.87%)	\$ 123,271	(85.58%)	\$ 297,221	(23.37%)	
Outside FKNMS Boundary											
Person-Days		-	(0.00%)		297	(7.13%)	-	(0.00%)	297	(6.25%)	
Revenue	\$	-	(0.00%)	\$	28,815	(10.77%)	\$ -	(0.00%)	\$ 28,815	(8.75%)	
Cost	\$	-	(0.00%)	\$	23,254	(10.68%)	\$ -	(0.00%)	\$ 23,254	(9.14%)	
Profit	\$	-	(0.00%)	\$	5,561	(11.17%)	\$ -	(0.00%)	\$ 5,561	(7.43%)	
Number of Firms		-	(0.00%)		2	(50.00%)	-	(0.00%)	2	(40.00%)	1
Consumer Surplus	\$	-	(0.00%)	\$	23,570	(6.94%)	\$ -	(0.00%)	\$ 23,570	(5.99%)	
Total											
Person-Days		1,269	(73.35%)		1,033	(6.31%)	1,343	(71.74%)	3,645	(18.24%)	
Revenue	\$	87,361	(73.32%)	\$	89,076	(10.52%)	\$ 196,944	(59.02%)	\$ 373,381	(28.73%)	
Cost	\$	60,165	(73.33%)	\$	61,347	(8.90%)	\$ 106,360	(61.68%)	\$ 227,872	(24.14%)	
Profit	\$	27,196	(73.31%)	\$	27,729	(17.63%)	\$ 90,584	(56.17%)	\$ 145,509	(40.91%)	
Number of Firms		2	(100.00%)		8	(80.00%)	3	(100.00%)	10	(83.33%)	1
Consumer Surplus	\$	115,449	(73.33%)	\$	82,071	(6.14%)	\$ 123,271	(71.73%)	\$ 320,791	(19.26%)	

^{1.} Number of firms does not add up to the total because individual firms may engage in more than one activity.

2. Percent of TERSA (See Table 15) by activity and total in parentheses.

Market Economic Values. Ten of the twelve charter boats operating within the TERSA would be potentially affected by this alternative. Direct business revenue would include potential losses of 73.4% for diving for lobsters, 59.0% for spearfishing, and 10.5% for fishing. Across all three consumptive recreational activities, 28.7% of revenue would be potentially affected (Table 18).

Through the ripple or multiplier effects, 38-39% of output/sales, income and employment associated with all the consumptive recreational activities in the TERSA could potentially be lost (Table 21). Although these impacts could have significant affect on the ten firms operating in the TERSA, the affect would not likely be noticed in the Monroe County economy because the affect would amount to only a fraction of a percent of the total economy supported by recreating visitors to the Florida Keys (Table 22).

Boundary Alternative V

Non-Market Economic Values. This alternative would displace over 86% of the total person-days of diving for lobsters, over 84% of the spearfishing, and over 7% of the fishing. Across all three consumptive recreational activities over 21% of the person-days would be displaced (Table 19). For diving for lobsters 85% of the displaced activity would be from within the FKNMS boundary, 59% of the fishing, and 85% of the spearfishing. Because of the way in which consumer's surpluses are calculated, they generally mirror the patterns in displaced use. Minor differences would be due to the distributions across activities by season. Profits are only equal to the affect on persondays for diving for lobsters. For spearfishing, the effects on profits are lower than the affect on person-days (65.5% versus 84.7%), while for fishing the affect is greater on profits than on person-days (21.9% versus 7.6%).

	Diving fo	r Lobsters ²	Fisl	ning ²	Spear	fishing ²		To	otal ²	
Within FKNMS Boundary										
Person-Days	\$ 1,269	(88.00%)	736	(6.03%)	1,343	(85.60%)		3,348	(21.99%)	
Revenue	\$ 87,361	(87.99%)	\$ 60,261	(10.41%)	\$ 196,944	(67.47%)	\$	344,566	(35.51%)	
Cost	\$ 60,165	(88.00%)	\$ 38,093	(8.08%)	\$ 106,360	(71.14%)	\$	204,618	(29.67%)	
Profit	\$ 27,196	(87.99%)	\$ 22,168	(20.62%)	\$ 90,584	(63.61%)	\$	139,948	(49.84%)	
Number of Firms	2	(100.00%)	10	(100.00%)	3	(100.00%)		10	(83.33%)	1
Consumer Surplus	\$ 115,449	(87.98%)	\$ 58,501	(5.87%)	\$ 123,271	(85.58%)	\$	297,221	(23.37%)	
Outside FKNMS Boundary										
Person-Days	231	(80.21%)	511	(12.27%)	243	(80.20%)		985	(20.72%)	
Revenue	\$ 15,894	(80.00%)	\$ 48,832	(18.25%)	\$ 33,436	(80.00%)	\$	98,162	(29.81%)	
Cost	\$ 10,944	(80.00%)	\$ 36,495	(16.76%)	\$ 18,341	(80.00%)	\$	65,780	(25.86%)	
Profit	\$ 4,950	(79.99%)	\$ 12,337	(24.77%)	\$ 15,095	(80.00%)	\$	32,382	(43.26%)	
Number of Firms	2	(100.00%)	3	(75.00%)	2	(100.00%)		3	(60.00%)	1
Consumer Surplus	\$ 20,992	(80.10%)	\$ 40,617	(11.96%)	\$ 22,277	(80.09%)	\$	83,886	(21.31%)	
Total										
Person-Days	1,500	(86.71%)	1,247	(7.61%)	1,586	(84.72%)		4,333	(21.69%)	
Revenue	\$ 103,255	(86.66%)	\$ 109,093	(12.88%)	\$ 230,380	(69.04%)	\$	442,728	(34.07%)	
Cost	\$ 71,109	(86.66%)	\$ 74,588	(10.82%)	\$ 124,701	(72.32%)	\$	270,398	(28.65%)	
Profit	\$ 32,146	(86.65%)	\$ 34,505	(21.94%)	\$ 105,679	(65.53%)	\$	172,330	(48.45%)	
Number of Firms	2	(100.00%)	10	(100.00%)	3	(100.00%)		11	(91.67%)	1
Consumer Surplus	\$ 136,441	(86,67%)	\$ 99.118	(7.42%)	\$ 145,548	(84.69%)	S	381,108	(22.88%)	

^{1.} Number of firms does not add up to the total because individual firms may engage in more than one activity.

Market Economic Values. Eleven of the twelve charter boats operating within the TERSA would be potentially affected by this alternative. Direct business revenue would include potential losses of 86.7% for diving for lobsters, 69.0% for spearfishing, and 12.9% for fishing. Across all three consumptive recreational activities, 34.1% of revenue would be potentially affected (Table 19).

Through the ripple or multiplier effects, 45% of output/sales, income and employment associated with all the consumptive recreational activities in the TERSA could potentially be lost (Table 21). Although these effects could have significant affect on the ten firms operating in the TERSA, the affect would not likely be noticed in the Monroe County economy because the affect would amount to only a fraction of a percent of the total economy supported by recreating visitors to the Florida Keys (Table 22).

				1	II				
		Alter	native	Pref	erred	Alten	native	Alter	native
	TERSA	1	I	Alter	native	Γ	V	,	V
Within FKNMS Boundary									
Revenue ¹	\$ 970,323	\$ 123,239	(12.70%)	\$ 123,239	(12.70%)	\$ 344,566	(35.51%)	\$ 344,566	(35.51%)
Output/Sales ^{2,5}	\$ 1,086,762	\$ 138,028	(12.70%)	\$ 138,028	(12.70%)	\$ 385,914	(35.51%)	\$ 385,914	(35.51%)
Income ^{3,5}	\$ 413,217	\$ 52,482	(12.70%)	\$ 52,482	(12.70%)	\$ 146,735	(35.51%)	\$ 146,735	(35.51%)
Employment ^{4,5}	18	2	(12.70%)	2	(12.70%)	6	(35.51%)	6	(35.51%)
Outside FKNMS Boundary									
Revenue ¹	\$ 329,260	\$ -	(0.00%)	\$ 28,815	(8.75%)	\$ 28,815	(8.75%)	\$ 98,162	(29.81%)
Output/Sales ^{2,5}	\$ 368,771	\$ -	(0.00%)	\$ 32,273	(8.75%)	\$ 32,273	(8.75%)	\$ 109,941	(29.81%)
Income ^{3,5}	\$ 140,217	\$ -	(0.00%)	\$ 12,271	(8.75%)	\$ 12,271	(8.75%)	\$ 41,803	(29.81%)
Employment ^{4,5}	6	0	(0.00%)	1	(8.75%)	1	(8.75%)	2	(29.81%)
Total									
Revenue ¹	\$ 1,299,583	\$ 123,239	(9.48%)	\$ 152,054	(11.70%)	\$ 373,381	(28.73%)	\$ 442,728	(34.07%)
Output/Sales ^{2,5}	\$ 1,455,533	\$ 138,028	(9.48%)	\$ 170,300	(11.70%)	\$ 418,187	(28.73%)	\$ 495,855	(34.07%)
Income ^{3,5}	\$ 553,435	\$ 52,482	(9.48%)	\$ 64,753	(11.70%)	\$ 159,006	(28.73%)	\$ 188,538	(34.07%)
Employment ^{4,5}	24	2	(9.48%)	. 3	(11.70%)	7	(28.73%)	. 8	(34.07%)

Table 21. Summary of Maximum Total Potential Loss from Displacement: Consumptive Recreation

					Ш				
		Alte	native		erred	Alte	rnative	Alter	native
	TERSA		II	Alter	native1		IV		V
Market Impacts									
Output/Sales	\$ 1,086,762	\$ 138,028	(12.70%)	\$ 170,300	(15.67%)	\$ 418,187	(38.48%)	\$ 495,855	(45.63%)
Income	\$ 413,217	\$ 52,482	(12.70%)	\$ 64,753	(15.67%)	\$ 159,006	(38.48%)	\$ 188,538	(45.63%)
Employment	18	2	(11.21%)	3	(16.81%)	7	(39.23%)	8	(44.84%)
Non-market Impacts									
Consumer's Surplus	\$ 1,665,643	\$ 102,965	(6.18%)	\$ 127,029	(7.63%)	\$ 320,791	(19.26%)	\$ 381,108	(22.88%)
Producer's Surplus (profit)	\$ 355,662	\$ 50,225	(14.12%)	\$ 55,786	(15.69%)	\$ 145,509	(40.91%)	\$ 172,330	(48.45%)

^{1.} Percent of TERSA in parentheses

^{2.} Percent of TERSA (See Table 15) by activity and total in parentheses.

total revenue from Janes 16-19.
 Colipati is derivel by multiplying Revenue by a multiplier of 1.12.
 Income is calculated by dividing total output by the total output to total income ratio for Monroe County (2.63).
 Employment is calculated by dividing total income by the total income to jobs ratio for Monroe County (2.3,160).
 The multiplier, total output to total income ratio, and total income to jobs ratio are taken from English, et. al. 1996

Table 22. Comparison to the Economic Contribution of Visitors to Florida Keys to Monroe County

			Ш		
	Monroe County	Alternative	Preferred Alternative ¹	Alternative IV	Alternative V
Output/Sales	\$ 1,548,762,097	0.009%	0.011%	0.027%	0.032%
Income	\$ 573,566,049	0.009%	0.011%	0.028%	0.032%
Employment	18,892	0.011%	0.016%	0.037%	0.042%

For year June 1997 - May 1998. Represents total impact of spending by recreating visitors (non-residents of Monroe County) on economy of Monroe County. See Leeworthy and Vanasse, 1999.

<u>Mitigating Factors – Are the Potential Losses Likely?</u>

In the above GIS-based analysis, effects are referred to as "potential losses." The reason is that there are several factors that could mitigate these potential losses and further there is a possibility that there might not be any losses at all. It is quite possible that there might be actual benefits to even the current displaced users. These factors are referred to only in qualitative terms because it is not possible to quantify them. Below two possible mitigating factors, how likely they might mitigate the potential losses from displacement, and further how this might differ for each of the three alternatives are discussed.

Substitution. If displaced users are simply able to relocate their activities, they may be able to fully or partially mitigate their losses. This of course depends on the availability of substitute sites and further depends on the substitute site qualities. Several scenarios are possible. Even when total activity remains constant (i.e., person-days remain the same as they simply go to other sites), if the quality of the site is lower there could be some loss in consumer's surplus. If it costs more to get to the substitute sites, there could still be increases in costs and thus lower profits. If there is not a completely adequate supply of substitute sites, then there could be losses in total activity and in all the non-market and market economic measures referenced in our above analysis of displaced use. The possibilities for substitution vary by alternative.

Long-term benefits from Replenishment Effects. Ecological reserves or marine reserves may have beneficial effects beyond the direct ecological protection for the sites themselves. That is, both the size and number of fish, lobster and other invertebrates both inside and outside the reserves may increase. The following quote from Davis (1998) summarizes what is currently known about the replenishment effect of reserves:

we found 31 studies that tested whether protected areas had an effect on the size, reproductive output, diversity, and recruitment of fish in adjacent areas. Fisheries targeted species were two to 25 times more abundant in no-take areas than in surrounding areas for fish, crustaceans, and mollusks on coral and temperate reefs in Australia, New Zealand, the Philippines, Japan, Kenya, South Africa, the Mediterranean Sea, Venezuela, Chile, and the United States (California, Florida and Rhode Island). Mean sizes of fished species protected in no-take zones were 12 to 200 percent larger than those in surrounding areas for all fishes studied and in 75 to 78 percent of the invertebrates. Eighty-six percent of the studies that tested fishery yields found that catches within three kilometers of the marine protected areas were 46 to 50 percent higher than before no-take zones were created. It is clear that fishers all over the world believe no-take zones increase yields because they fish as close to the boundaries as possible.

The long-term benefits from the reserve could offset any losses from displacement and may also result in long-term benefits and no costs to recreational users that are displaced by the proposed Tortugas Ecological Reserve. Again, this conclusion may still vary by alternative.

Boundary Alternative II

Substitution. Complete mitigation by substituting to alternative sites has a high probability for this alternative because over half of the Tortugas Bank would still be available for all consumptive recreation activities. Given the equal distribution of use for diving for lobsters and spearfishing on the Tortugas Bank, it is not likely that increased costs of relocation would occur or that there would be losses from users forced to go to sites of lower quality. Crowding effects, by pushing all the use currently spread over the whole Tortugas Bank onto half the bank, would also be unlikely given the small absolute amounts of activity. For fishing, only 1% of the activity would be displaced, so for this activity we would also expect there would be no crowding effects and recreational fishermen would not likely suffer any losses.

Long-term Benefits from Replenishment Effects. From Schmidt et al, 1999, there are five spawning areas identified in the western portion of the TERSA. On of these spawning areas is in the Alternative II boundary area. As mentioned previously, Alternative II is the portion of the preferred alternative that lies within the FKNMS sanctuary. Therefore the long-term benefits to stocks derived from the portion of the preferred alternative that lies outside of the FKNMS boundary would not be realized. This alternative is the smallest of the three analyzed here and so the potential long-term benefits to stocks outside the protected area would be smaller than the other alternatives.

But by the same token, the displaced activity to be mitigated is also much smaller and thus on net there is a high likelihood that there would be long-term benefits to all the consumptive recreational users in the TERSA.

Boundary Alternative III (Preferred Boundary Alternative)

Substitution. As with Alternative II, complete mitigation by substituting to alternative sites has a high probability for this alternative because of the small proportion of the Tortugas Bank included in the alternative. Given the equal distribution of use for diving for lobsters and spearfishing on the Tortugas Bank, it is not likely that increased costs of relocation would occur or that there would be losses from users forced to go to sites of lower quality. Crowding effects, again, would be unlikely given the small absolute amounts of activity. For fishing, only 3% of the activity would be displaced, so recreational fishermen would not likely suffer any losses.

Long-term Benefits from Replenishment Effects. Again, from Schmidt et al., 1999, three of the five spawning sites identified in the western portion of the TERSA are located within the boundary of this alternative. Because this alternative includes areas outside the FKNMS sanctuary, the potential long-term benefits to stocks outside the protected area would be comparatively larger than it would be for Alternative II. The mitigating effort required on the part of operators in the boundary alternative would be also be comparatively larger, but as mentioned above, because of the small percentage of the active recreational area included in the alternative, the effect is likely to be very small. Therefore, there is a high likelihood that there would be long-term benefits to all the consumptive recreational users in the TERSA.

Boundary Alternative IV

Substitution. Under this alternative, about 73% of the diving for lobsters and 72% of the spearfishing would be displaced. The potential for substituting to other sites is greatly reduced as compared with alternatives II and III. The reason is that under this alternative all of the Tortugas Bank falls within this boundary alternative. Some substitution is possible, but the probability of crowding effects rises considerably for diving for lobsters and spearfishing.

For fishing, substitution mitigating all the losses is still highly probable since only about 6% of the fishing activity would be displaced. This represents a relatively low amount of activity and given the wide distribution of this activity in the study area, crowding effects are still a low probability under this alternative.

Long-term Benefits from Replenishment Effects. Again, from Schmidt et al, 1999, four of the five spawning sites identified in the western portion of the TERSA are located within the boundary of this alternative. For diving for lobsters and spearfishing, it is not clear whether there would be significant benefits offsite given that most of this activity currently takes place on the Tortugas Bank and none of the bank is available for the activity. Not much is currently known about other areas which might benefit from the stock effect and where they could relocate to reap these benefits. Whether those doing the activities displaced could find alternative sites where both the quantity and quality of activity could be maintained or enhanced seems less likely given the extent of displacement.

For fishing, however, the small amount of displacement relative to the entire area plus the wider distribution of fishing activity still makes it highly likely that the long-term benefits of replenishment would more than offset the potential losses from displacement resulting in net benefits to this group.

Boundary Alternative V

Substitution. This alternative displaces about 87% of the diving for lobsters and 85% of the spearfishing. Substitution possibilities for these activities are reduced even more, meaning that losses given in Table 21 are more likely to actually occur.

For fishing, mitigating all the losses through substitution is still highly probable since only about 8% of the fishing activity would be displaced. This again, represents a relatively low amount of activity and given the wide distribution of this activity in the study area, crowding effects are still a low probability under this alternative.

Long-term Benefits from Stock Effects. Again, from Schmidt et al., 1999, four of the five spawning sites identified in the western portion of the TERSA are located within the boundary of this alternative. However, because the entire Tortugas Bank would be closed to diving for lobsters and spearfishing and the additionally large area encompassed by the proposed reserve, it is highly unlikely that these two user groups would benefit from the enhanced stocks of lobster and fish. Therefore, under this alternative, the maximum potential losses listed in Table 21 are highly likely to occur.

For fishing, however, the stock effects for the reserve could be substantial. Whether the benefits would be large enough to offset the displacement cannot immediately be determined. But given the past experience with reserves, it is still somewhat likely that the long-term benefits would offset the displacement costs yielding net benefits.

Benefits of the Proposed Tortugas Ecological Reserve to Recreational Users

Recreational Users on Entire Florida Keys Reef Tract. Above we discussed the possibility that consumptive recreational users could possibly benefit if there were long-term offsite impacts. But given the work by Ault et al. (1998), Bohnsack and Ault (1996), Bohnsack and McClellan (1998), and Lee et al. (1994 and 1999), there is also the possibility that a protected area in the Tortugas could yield beneficial stock effects to a wide variety of species all along the entire Florida Keys reef tract and to species such as sailfish that are primarily offshore species. Even small increases in recreational tourist activities along the entire Florida Keys reef tract could more than offset the total displacements from the most extreme alternative analyzed here. Table 22 shows the total effects for each alternative relative to the total Florida Keys recreational visitor economic contribution. They are only fractions of a percent of the total recreational visitor economic contribution along the entire Florida Keys reef tract would more than offset the maximum potential losses from alternative V (Table 21).

Non-consumptive Users (Divers) in Tortugas. Currently there is one operator that brings divers to the TERSA for non-consumptive diving. There were 1,048 person-days of non-consumptive diving which account for 4.98% of the total recreational activity in the TERSA (excluding the National Park). Of the total non-consumptive diving, 83.3% is currently done within the FKNMS boundary. Table 23 summarizes the information for non-consumptive divers. We expect that this group would be benefited by the ecological reserve. As the site improves in quality, we would expect that the demand for this site would increase and person-days, consumer's surplus, business revenues and profits would all increase. This would be expected to vary by alternative with the more protective alternatives having greater benefits.

Table 23. Non-consumptiv	e Diving				-					
				native	Pre	III ferred		rnative		rnative
		TERSA		II	Alte	rnative		IV		V
Within FKNMS Bound	dary									
Person-Days		873	279	(31.96%)	279	(31.96%)	768	(87.97%)	768	(87.97%)
Revenue	\$	95,123	\$ 30,439	(32.00%)	\$ 30,439	(32.00%)	\$ 83,708	(88.00%)	\$ 83,708	(88.00%)
Cost	\$	58,157	\$ 18,610	(32.00%)	\$ 18,610	(32.00%)	\$ 51,178	(88.00%)	\$ 51,178	(88.00%)
Profit	\$	36,966	\$ 11,829	(32.00%)	\$ 11,829	(32.00%)	\$ 32,530	(88.00%)	\$ 32,530	(88.00%)
Number of Firms		1	1	(100.00%)	1	(100.00%)	1	(100.00%)	1	(100.00%)
Consumer Surplus	\$	77,198	\$ 24,710	(32.01%)	\$ 24,710	(32.01%)	\$ 67,954	(88.03%)	\$ 67,954	(88.03%)
Outside FKNMS Bour	dary									
Person-Days		175	-	(0.00%)	-	(0.00%)	-	(0.00%)	140	(80.00%)
Revenue	\$	19,025	\$ -	(0.00%)	\$ -	(0.00%)	\$ -	(0.00%)	\$ 15,220	(80.00%)
Cost	\$	11,631	\$ -	(0.00%)	\$ -	(0.00%)	\$ -	(0.00%)	\$ 9,305	(80.00%)
Profit	\$	7,393	\$ -	(0.00%)	\$ -	(0.00%)	\$ -	(0.00%)	\$ 5,915	(80.01%)
Number of Firms		1	-	(0.00%)	-	(0.00%)	-	(0.00%)	1	(100.00%
Consumer Surplus	\$	15,475	\$ -	(0.00%)	\$ -	(0.00%)	\$ -	(0.00%)	\$ 12,355	(79.84%)
Total										
Person-Days		1,048	279	(26.62%)	279	(26.62%)	768	(73.28%)	908	(86.64%)
Revenue	\$	114,148	\$ 30,439	(26.67%)	\$ 30,439	(26.67%)	\$ 83,708	(73.33%)	\$ 98,928	(86.67%)
Cost	\$	69,788	\$ 18,610	(26.67%)	\$ 18,610	(26.67%)	\$ 51,178	(73.33%)	\$ 60,483	(86.67%)
Profit	\$	44,359	\$ 11,829	(26.67%)	\$ 11,829	(26.67%)	\$ 32,530	(73.33%)	\$ 38,445	(86.67%)
Number of Firms		1	1	(100.00%)	1	(100.00%)	1	(100.00%)	1	(100.00%
Consumer Surplus	\$	92,673	\$ 24,710	(26.66%)	\$ 24,710	(26.66%)	\$ 67,954	(73.33%)	\$ 80.309	(86.66%)

COMMERCIAL FISHERY

Boundary Analysis

Boundary Analysis Methodology. In performing the boundary analysis, for the each alternative, the impact estimates are broken out by "within the FKNMS boundary" and "outside the FKNMS boundary."

Commercial fishing is prohibited in the DRTO so these grid cells are "true" zeroes in the analysis. Before breaking out the impact, the status of each grid cell (*i.e.*, inside or outside of the boundary) had to be determined. Two methods were considered to carry out this task: the "centroid method" and the "intersection method." The centroid method characterizes a grid cell as within a boundary if the centroid (*e.g.*, center point) of the cell is within the boundary. The intersection method characterizes a grid cell as within a boundary if any part of the cell is intersected by the boundary. The centroid method was selected because it was more consistent with how the data were collected (*i.e.*, 1 nm² grid cells was the finest resolution).

The interpretation of the estimates provided in this analysis is critical to understanding the "true" impact of the various alternatives proposed for the Tortugas Ecological Reserve. The estimates from our geographic information system (GIS) analysis for the different boundary alternatives are simply the sum of each measurement within the boundary for a given alternative. The estimates therefore represent the maximum total potential loss from displacement of the commercial fishing activities. This analysis ignores possible mitigating factors and the possibility of net benefits that might be derived if the proposed ecological reserve has replenishment effect. Although the extent of the mitigating factors or the potential benefits from replenishment cannot be

quantified, these as well as other potential benefits of the proposed ecological reserve are discussed after presenting and discussing the maximum potential losses from displacement of the current commercial fisheries.

The boundary analysis is driven by the catch summed across grid cells within each boundary alternative. The set of relationships, measures and methods described in Leeworthy and Wiley (1999) are then used to translate catch into estimates of market and non-market economic values potentially affected. These estimates are broken-down by area both inside and outside FKNMS boundary and are done by species. Table 24 shows the results for catch for each alternative. Catch for the total TERSA is also presented to allow assessment of the proportion of the TERSA fishery potentially affected by each alternative.

Table 24. TERSA Catch Potentially Lost from Displacement, 1997

	-	•	Spec	ies/Species Grou	p (Pounds)/Perc	ent ¹		
Alternative/Area	King N	1ackerel	Lo	bster	Ree	f Fish	Sh	rimp
TERSA	96,346		937,952		574,642		715,500	
Inside FKNMS	77,285	(80.22%)	568,399	(60.60%)	293,374	(51.05%)	183,262	(25.61%)
Outside FKNMS	19,061	(19.78%)	369,553	(39.40%)	281,268	(48.95%)	532,238	(74.39%)
Alternative II	4,057		56,625		74,494		7,940	
Inside FKNMS	4,057	(100.00%)	56,625	(100.00%)	74,494	(100.00%)	7,940	(100.00%)
Outside FKNMS	-	(0.00%)	-	(0.00%)	-	(0.00%)	-	(0.00%)
Preferred Alternative	13,489		108,639		116,642		58,374	
Inside FKNMS	4,057	(30.08%)	56,802	(52.29%)	74,494	(63.87%)	7,940	(13.60%)
Outside FKNMS	9,432	(69.92%)	51,837	(47.71%)	42,148	(36.13%)	50,434	(86.40%)
Alternative IV	14,999		153,778		161,997		58,374	
Inside FKNMS	5,568	(37.12%)	101,940	(66.29%)	119,849	(73.98%)	7,940	(13.60%)
Outside FKNMS	9,431	(62.88%)	51,838	(33.71%)	42,148	(26.02%)	50,434	(86.40%)
Alternative V	14,999		164,908		169,907		73,427	
Inside FKNMS	5,568	(37.12%)	101,940	(61.82%)	119,849	(70.54%)	7,940	(10.81%)
Outside FKNMS	9,431	(62.88%)	62,968	(38.18%)	50,058	(29.46%)	65,487	(89.19%)

Percents of catch inside and outside FKNMS in parentheses.

The boundary alternatives are ordered according to size and potential impact. Alternative I is the "No Action" alternative and is the least protective alternative. Alternative III is the "Preferred Alternative". Alternatives IV and V are the largest and "most protective" alternatives. For catch, generally the higher the alternative number the greater the potential affect on catch, except for king mackerel and shrimp. Potential affect on king mackerel catch is the same for both alternatives IV and V and, the potential affect on shrimp catch is the same for the preferred alternative (III) and alternative IV.

Both the market and non-market economic values potentially lost from displacement for each alternative, except the "No-action" Alternative (Boundary Alternative I), are summarized in Leeworthy and Wiley (1999), includes greater detail by species/species groups, and for the market economic values, separate estimates for Monroe and Collier/Lee counties.

Table 25. Maximum Potential Losses to the Commercial Fisheries from Displacement

					Alten	natives	3		
	Total	A	lternative		Preferred	1	Alternative	I	Alternative
Area/Measure	TERSA		П	A	Alternative		IV		V
Total TERSA									
Market ¹									
Harvest Revenue	\$ 6,884,992	\$	411,632	\$	843,583	\$	1,126,237	\$	1,224,849
Total Output	\$ 14,957,717	\$	865,819	\$	1,817,843	\$	2,400,730	\$	2,621,627
Total Income	\$ 9,273,785	\$	536,808	\$	1,127,063	\$	1,488,453	\$	1,625,409
Total Employment	404		23		49		65		71
Non-market									
Consumer's Surplus ²	\$ 7,537,781	\$	473,097	\$	879,973	\$	1,103,808	\$	1,239,587
Producer's Surplus ³	\$ -	\$	-	\$	-	\$	-	\$	-
Return to Labor & Capital ⁴	\$ 1,926,162	\$	106,789	\$	221,968	\$	300,599	\$	326,880
Inside FKNMS									
Market									
Harvest Revenue	\$ 3,476,456	\$	411,632	\$	411,632	\$	694,284	\$	694,284
Total Output	\$ 7,292,387	\$	865,819	\$	865,819	\$	1,448,700	\$	1,448,700
Total Income	\$ 4,521,280	\$	536,808	\$	536,808	\$	898,194	\$	898,194
Total Employment	197		23		23		39		39
Non-market									
Consumer's Surplus	\$ 3,890,933	\$	473,097	\$	473,097	\$	696,932	\$	696,932
Producer's Surplus	\$ -	\$	-	\$	-	\$	-	\$	-
Return to Labor & Capital	\$ 1,029,118	\$	106,789	\$	106,789	\$	185,420	\$	185,420
Outside FKNMS									
Market									
Harvest Revenue	\$ 3,408,536	\$	-	\$	431,951	\$	431,953	\$	530,565
Total Output	\$ 7,665,330	\$	-	\$	952,024	\$	952,030	\$	1,172,927
Total Income	\$ 4,752,505	\$	-	\$	590,255	\$	590,259	\$	727,215
Total Employment	207		-		26		26		32
Non-market									
Consumer's Surplus	\$ 3,646,848	\$	-	\$	406,876	\$	406,876	\$	542,655
Producer's Surplus	\$ · · · · · -	\$	-	\$	-	\$	-	\$	-
Return to Labor & Capital	\$ 897.044	\$	_	\$	115,179	\$	115,179	\$	141.460

- Market economic measures include impacts on Monroe County and Collier/Lee counties.
 See Appendix A, Tables A.6 A.11 in Leeworthy and Wiley (1999) for details by species and counties.
- Maximum values from each species were used when range of estimates was generated from
 multiple demand equations. See Appendix B in Leeworthy and Wiley (1999) for detailed calculations by species and
 alternatives.
- 3. Producer's surplus or economic rents were assumed to be zero for two reasons. First, all fisheries, except spiny lobsters, are open access fisheries and therefore economic rents would be zero i.e., firms are earning only normal rates of return on investment. Second, even using total return to labor & capital, which overstates return on investment, does not yield rates of return on investment above normal rates of return.
- 4. Return to Labor & Capital is not a non-market value but would include rent if it existed.

Boundary Alternative I: No Action

The no action alternative simply means that the proposed Tortugas Ecological Reserve would not be established and the corresponding no-take regulations would not be implemented. The no action alternative has a simple interpretation in that any costs of imposing the no-take regulations, for any given alternative with no-take regulations, would be the benefits of the no action alternative. That is, by not adopting the no-take regulations, the costs are avoided. Similarly, any benefits from imposing the no-take regulations, for any given alternative with no-take regulations, would be the costs of the no action alternative. That is, by not adopting the no-take regulations, the costs are the benefits lost by not adopting the no-take regulations. Said another way, the opportunities lost. The effects of the no action alternative can only be understood by comparing it to one of the proposed alternatives. Thus the effects of the no action alternative can be obtained by reading the effects from any of the proposed alternatives in reverse.

Boundary Alternative II

Market Economic Values. This alternative could potentially affect 4.2% of the catch of King Mackerel, 6% of the lobster catch, 12.96% of the Reef Fish catch, and 1% of the shrimp catch in the TERSA. This would lead to a reduction in about \$411 thousand in harvest revenue or 6% of the TERSA harvest revenue. This reduction in revenue would result in a reduction of 5.8% of total output, income and employment generated by the TERSA fishery. Since this alternative was restricted to reside within FKNMS current boundary, the effects are all inside FKNMS boundary. Although these effects might seem significant to those firms that might potentially be affected, the overall affect on the local economies would be so small they would not be noticed. Harvest revenue potentially impacted was only 0.67% of all harvest revenue of catch landed in Monroe County. In addition, this lost revenue would translate (accounting for the multiplier effects) into only fractions of a percent of the total Monroe County economy; 0.035% of total output, 0.046% of total income and 0.045% of total employment.

Non-market Economic Values. For all species/species groups, this alternative could result in a potential loss of over \$473 thousand in consumer's surplus. This was 6.28% of the consumer's surplus generated by the entire TERSA. Although producer's surplus or economic rents are estimated to be zero, about 5.54% of the return to labor and capital of the TERSA fishery is potentially affected by this alternative.

Boundary Alternative III (Preferred Bounary Alternative)

Market Economic Values. This alternative could potentially affect 14% of the catch of King Mackerel, 11.58% of the lobster catch, 20.30% of the Reef Fish catch, and 8.16% of the shrimp catch in the TERSA. This would lead to a reduction in about \$844 thousand in harvest revenue or 12.26% of the TERSA harvest revenue. This reduction in revenue would result in a reduction of 12.16% of total output, income and employment generated by the TERSA fishery. The impacts are split almost evenly between the areas inside and outside the FKNMS boundary. Although these costs might seem significant to those firms that might potentially be affected, the overall affect on the local economies would be so small they would not be noticed. Harvest revenue potentially affected was only 1.16% of all harvest revenue of catch landed in Monroe County. In addition, this lost revenue would translate (accounting for the multiplier effects) into only fractions of a percent of the total Monroe County economy; 0.0596% of total output, 0.0779% of total income and 0.0785% of total employment.

Non-market Economic Values. For all species/species groups, this alternative could result in a potential loss of about \$880 thousand in consumer's surplus. This was 11.7% of the consumer's surplus generated by the entire TERSA. Whereas the market economic values were almost evenly split inside and outside the FKNMS, 53.76% of the consumer's surplus potentially affected is from inside the FKNMS boundary. This is due to the distributions of lobster and reef fish catch where a higher proportion of the potentially affected catch come from inside the FKNMS boundary, whereas the distributions of shrimp and king mackerel come largely from outside the FKNMS boundary.

Although producer's surplus or economic rents are estimated to be zero, about 11.5% of the return to labor and capital of the TERSA fishery is potentially affected by this alternative. The distribution inside versus outside the FKNMS boundary follows that of the market economic values with 48% from catch inside the FKNMS boundary.

Boundary Alternative IV

Market Economic Values. This alternative could potentially affect 15.57% of the catch of King Mackerel, 16.4% of the lobster catch, 28.19% of the Reef Fish catch, and 8.16% of the shrimp catch in the TERSA. This would lead to a reduction in about \$1.126 million in harvest revenue or 16.45% of the TERSA harvest revenue. This reduction in revenue would result in a reduction of 16.05% of total output, income and employment generated by the TERSA fishery. About 61.65% of the harvest revenue and 60.34% of the output, income and employment impacts would come from catch displaced from within FKNMS boundary. Although the costs might seem significant to those firms that might potentially be affected, the overall impact on the local economies would be so small they would not be noticed. Harvest revenue potentially affected was only 1.82% of all harvest revenue of catch landed in Monroe County. In addition, this lost revenue would translate (accounting for the multiplier effects) into only fractions of a percent of the total Monroe County economy; 0.0968% of total output, 0.127% of total income and 0.1281% of total employment.

Non-market Economic Values. For all species/species groups, this alternative could result in a potential loss of about \$1.1 million in consumer's surplus. This was 14.64% of the consumer's surplus generated by the entire TERSA. Approximately 63.14% of the consumer's surplus potentially affected is from catch from inside the FKNMS boundary. This is due to the distributions of lobster and reef fish catch where a higher proportion of the potentially affected catch come from inside the FKNMS boundary, whereas the

distributions of shrimp and king mackerel come largely from outside the FKNMS boundary.

Although producer's surplus or economic rents are estimated to be zero, about 15.6% of the return to labor and capital of the TERSA fishery is potentially affected by this alternative. The distribution inside versus outside the FKNMS boundary follows that of the market economic values with 61.68% from catch inside the FKNMS.

Boundary Alternative V

Market Economic Values. This alternative could potentially affect 15.57% of the catch of King Mackerel, 17.58% of the lobster catch, 29.57% of the Reef Fish catch, and 10.26% of the shrimp catch in the TERSA. This would lead to a reduction in about \$1.224 million in harvest revenue or 17.89% of the TERSA harvest revenue. This reduction in revenue would result in a reduction of 17.5% of total output, income and employment generated by the TERSA fishery. About 56.68% of the harvest revenue and 55.26% of the output, income and employment impacts would come from catch displaced from within the FKNMS boundary. Although the costs might seem significant to those firms that might potentially be affected, the overall impact on the local economies would be so small they would not be noticed. Harvest revenue potentially affected was only 1.98% of all harvest revenue of catch landed in Monroe County. In addition, this lost revenue would translate (accounting for the multiplier effects) into only fractions of a percent of the total Monroe County economy; 0.106% of total output, 0.138% of total income and 0.1399% of total employment.

Non-market Economic Values. For all species/species groups, this alternative could result in a potential loss of about \$1.24 million in consumer's surplus. This was 16.4% of the consumer's surplus generated by the entire TERSA. 56.2% of the consumer's surplus potentially affected is from catch from inside the FKNMS boundary. This is due to the distributions of lobster and reef fish catch where a higher proportion of the potentially affected catch come from inside the FKNMS boundary, whereas the distributions of shrimp and king mackerel come largely from outside the FKNMS boundary.

Although producer's surplus or economic rents are estimated to be zero, about 16.97% of the return to labor and capital of the TERSA fishery is potentially affected by this alternative. The distribution inside versus outside the FKNMS boundary follows that of the market economic values with 56.7% from eatch inside the FKNMS boundary.

Profiles of Fishermen Potentially Affected

A profile of the approximately 110 fishermen using TERSA based on a sample of 90 was completed with a comparison with other commercial fishermen in Monroe County. The profiles of those potentially affected by each alternative were compared. The profiles are summarized in Table 26. Statistical tests were performed comparing the sample distributions for the groups that fished within each boundary alternative as compared with TERSA fishermen as a whole. Except for the number of fishing operations potentially affected, the only significant differences for all alternatives were in membership in organizations and in fish house usage.

In terms of memberships in organizations, the fishermen potentially affected by all alternatives had significantly lower participation rates in the Conch Coalition, the Organized Fishermen of Florida (OFF) and in the Monroe County Commercial Fishermen, Inc. (MCCF), but had a significantly higher participation rates in environmental organizations and the Chambers of Commerce. Fish house usage was significantly lower for those fishermen potentially affected by all alternatives.

Fishermen potentially affected by Boundary Alternative II were the only group that was significantly different for any other characteristics listed in Table 26. These fishermen had less experience fishing in Monroe County than the general TERSA fishermen, however they were not significantly different with respect to years fishing in the TERSA. Fishermen potentially affected by Boundary Alternative II also earned a significantly lower proportion of their income from fishing than the general TERSA fishermen; however, they earned a significantly higher proportion of their income from fishing within the TERSA than the general TERSA fishermen.

Fishermen potentially affected by Boundary Alternative II were also significantly different from the general TERSA fishermen in the distribution of their primary hauling port. A significantly higher proportion of those potentially affected by this alternative used Key West/Stock Island and Tavenier than the general TERSA fishermen, and they used Big Pine Key, Marathon and Naples/Ft. Myers significantly less than the general TERSA fishermen.

Fifty-one (51) or 57% of the sampled fishing operations could be potentially affected by Boundary Alternative II followed by 64 operations or 71% for Alternative III, and 65 operations or 72% for both Alternatives IV and V. Twenty-four (24) of the 28 or 86% of all the lobster operations could be potentially affected by Boundary Alternative II, while 27 of the 28 lobster operations or 96% are potentially affected by Boundary Alternatives III, IV, and V. Six (6) of the 18 or 33.3% of the shrimp operations are potentially affected by Alternative II, while Alternative III could potentially affect 15 of 18 or 83% of the

shrimp operations. Boundary Alternatives IV and V could potentially affect 14 of the 18 or 78% of the shrimp operations. Fifteen (15) of the 16 king mackerel operations could be potentially affected by Boundary Alternative II, while Boundary Alternatives III, IV and V could potentially affect all 16 of the king mackerel operations. Thirty-seven (37) of the 42 or 88% of the reef fish operations could be potentially affected by Alternative II, while 40 or 95% of the reef fish fishing operations could be potentially affected by Alternative III. Boundary Alternatives IV and V could potentially affect all 42 reef fish operations.

Table 26. Profile of TERSA Fishermen Compared to Other Keys Fishermen

Table 26. Profile of TERSA Fisherm	ien comparea to other Rej	Alternative	Preferred	Alternative	Alternative
	TERSA (%)	${f II}$	Alternative	IV	V
			Age		
18-30	13.3	19.6	15.6	15.4	15.4
31-40	18.9	19.6	18.8	20.0	20.0
41-50	36.7	29.4	34.4	33.8	33.8
51-60	20.0	21.6	21.9	21.5	21.5
Over 60	11.1	9.8	9.4	9.2	9.2
		Years of	Fishing in	Monroe	
Less than one year	1.1	2.0	1.6	1.5	1.5
1-5 years	6.7	9.8	7.8	7.7	7.7
6-10 years	12.4	13.7	12.5	12.3	12.3
11-20 years	16.9	19.6	17.2	18.5	18.5
21 or more years	62.9	54.9	60.9	60.0	60.0
		Years of	f Fishing in	TERSA	
1-5 years	10.1	9.8	10.9	10.8	10.8
6-10 years	25.8	25.5	20.3	21.5	21.5
11-20 years	16.9	17.6	17.2	18.5	18.5
21 or more years	47.2	47.1	51.6	49.2	49.2
		R	ace/Ethnici	ty	
Anglo-American	76.7	74.5	78.1	78.5	78.5
Hispanic	21.1	25.5	20.3	20.0	20.0
African-American	2.2	0.0	1.6	1.5	1.5
		Members	hip in Orga	anizations	
Conch Coalition	7.0	3.9	3.1	3.1	3.1
OFF	12.0	9.8	7.8	7.7	7.7
MCCF	38.0	23.5	21.9	21.5	21.5
Environmental	2.0	3.9	4.7	4.6	4.6
Chambers of Commerce	303.0	2.0	4.7	4.6	4.6

Table 26. (Continued)

Table 26. (Continued)					
	TED C 1 (0/)	Alternative	Preferred	Alternative	Alternative
	TERSA (%)	П	Alternative	IV	V
Elle, C. TET.	07.0	04.2	Occupation		0.6.2
Full-time Commercial Fishing	87.8	84.3	85.9	86.2	86.2
Part-time Commercial Fishing	1.1	2.0	1.6	1.5	1.5
Charter Boat (sell some catch)	11.1	13.7	12.5	12.3	12.3
			Income		
Percent Income from Fishing	89.1	84.3	87.3	87.5	87.5
Percent Income from Fishing in TERSA	44.7	51.2	46.8	45.9	45.9
rescent income from Fishing in TERSA	44.7	31.2	40.8	43.9	43.9
		Family	Members S	upported	
1 (Myself)	19.3	17.0	15.5	16.9	16.9
2	28.9	27.7	29.3	27.1	27.1
3	22.9	29.8	27.6	28.8	28.8
4 or more	28.9	25.5	27.6	27.2	27.2
		Prim	ary Hauling	Port	
Key West/Stock Island	74.4	82.4	75.0	72.3	72.3
Big Pine Key	4.4	3.9	4.7	4.6	4.6
Marathon	3.3	0.0	0.0	1.5	1.5
Tavernier	2.2	3.9	3.1	3.1	3.1
Naples/Ft. Myers	15.6	9.8	17.2	18.5	18.5
Tuples/1 ti 1/1/e1s	10.0	,,,	17.12	10.0	10.0
Fish House Usage (% Yes)	41.1	35.3	35.9	36.9	36.9
Number in Sample	90	51	64	65	65
Lobster Operations	28	24	27	27	27
Shrimp Operations	18	6	15	14	14
King Mackerel Operations	16	15	16	16	16
Reef Fish Operations	42	37	40	42	42

^{1.} Numbers in bold identify statistically significant differences compared to total TERSA.

Kolgromov-Smirnoff two-sample test at 5 percent level of significance.

Other Potential Costs and Mitigating Factors – Are the Potential Losses Likely?

In the above GIS-based analysis, the effects are referred to as "potential losses" or "maximum potential losses". There is the possibility that there could be an additional cost not discussed but which cannot be quantified, that is, crowding and the resulting conflicts among users forced to compete in a smaller area. There are also several factors that could mitigate all the potential losses and further there is a possibility that there might not be any losses at all. It is quite possible that there might be actual net benefits to even the current displaced users. Below the issue of crowding costs and the mitigating factors and potential for beneficial outcomes are discussed in qualitative terms because it is not possible for us to quantify them. Two mitigating factors, how likely they might mitigate the potential losses from displacement, and how this might differ for each of the alternatives are discussed.

Crowding. As shown above, each of the alternatives would result in a certain amount of displacement. Displacement of commercial fishing activity is a certainty under all boundary alternatives, except Alternative I, the No-action Alternative. If this

displacement results in the activity being transferred to other sites, there is a potential for crowding effects. Crowding effects could raise the costs of fishing, both private costs to each fishing operation and social costs in resolving conflicts.

Crowding conflicts were one of the issues mentioned when the State of Florida created the lobster trap certificate program which was designed to reduce the number of lobster traps. If fishing stocks outside the protected area are already fished to their limits (*i.e.*, limits of sustainable harvests), then displacement could also lead to adverse stock effects and a lower level of catch from all commercial fisheries. Crowding effects would represent a potential costs not accounted for in our above GIS-based analysis and the potential for the existence of crowding effects would vary by alternative. Whether crowding effects are experienced would depend on the status of the fisheries outside the proposed protected area, the extent of displacement, the current knowledge and fishing patterns of the displaced fishermen, and other potential regulations. The trap reduction program is an example where crowding effects could be mitigated by making room for the displaced traps.

Relocation. If displaced commercial fishermen are simply able to relocate their fishing effort and they are able to partially or completely replace their lost catch by fishing elsewhere, then there might be less or no affect. However, the possibility exists that displacement, even if it does not result in lower overall catch, may result in higher costs. This would result in lower profits to fishing operations. Whether fishermen are able to relocate to other fishing sites and replace lost catch or avoid cost increases would depend, like with the issue of crowding, on the status of the fisheries outside the proposed protected area, the extent of the displacement, the current knowledge and fishing patterns of the displaced fishermen, and other potential regulations.

Long-term benefits from Replenishment Effects. Ecological reserves or marine reserves may have beneficial effects beyond the direct ecological protection from the sites themselves. That is, both the size and number of fish, lobster, and other invertebrates both inside and outside the reserves may increase *i.e.*, the replenishment effect. The following quote from Davis 1998 summarizes what is currently known about the replenishment effect of reserves:

[W]e found 31 studies that tested whether protected areas had an effect on the size, reproductive output, diversity, and recruitment of fish in adjacent areas. Fisheries targeted species were two to 25 times more abundant in no-take areas than in surrounding areas for fish, crustaceans, and mollusks on coral and temperate reefs in Australia, New Zealand, the Philippines, Japan, Kenya, South Africa, the Mediterranean Sea, Venezuela, Chile, and the United States (California, Florida and Rhode Island). Mean sizes of fished species protected in no-take zones were 12 to 200 percent larger than those in surrounding areas for all fishes studied and in 75 to 78 percent of the invertebrates. Eighty-six percent of the studies that tested fishery yields found that catches within three kilometers of the marine protected areas were 46 to 50% higher than before no-take zones were created. It is clear that fishers all over the world believe no-take zones increase yields because they fish as close to the boundary as possible.

The long-term benefits from the reserve could offset any losses from displacement and may also result in long-term benefits and no costs (net benefits) to commercial fishermen that would be displaced by a proposed reserve. Again, this conclusion may vary by alternative.

Boundary Alternative II

Crowding and Relocation. For the lobster fishery, it appears that the lobster trap reduction program could fully mitigate the potential for crowding costs. This boundary alternative would displace 2,228 traps. A ten percent reduction in traps in the TERSA would provide space for 3,690 traps. Further, lobster fishermen in the TERSA only catch 68% of their lobsters from the TERSA. Thus, lobster fishermen are knowledgeable about fishing in other areas of the Keys where they might move their displaced traps. Thus, under this boundary alternative their would be no crowding costs for lobsters and they would be able to replace catch from other areas. Thus, for lobsters, the potential economic losses identified in Table 25 are not likely to occur under alternative II.

Crowding is not an issue for King Mackerel because they are a pelagic species and thus move around and catching them elsewhere is highly likely without interfering with other fishermen. Shrimp fishermen currently only catch ten percent of their total shrimp catch from the TERSA. Displacement of shrimp catch under Boundary Alternative II would only be about one percent of their TERSA catch and less than one percent of their total shrimp catch. It would seem highly likely that there would be no crowding costs from displacement and given the small amounts of catch affected, it is highly likely that shrimp fishermen would be able to replace lost catch from other sites. Thus, for king mackerel and shrimp, the potential economic losses identified in Table 25 are not likely to occur under Boundary Alternative II.

Reef Fish fishermen comprise the largest group of TERSA fishermen. Under Boundary Alternative II, 37 of the sampled 42 fishermen would be affected. Reef fishermen are knowledgeable of other fishing locations outside the TERSA. In 1997, they caught 52% of their reef fish from areas in the Keys outside the TERSA. However, stocks of reef fish in the TERSA and throughout the Keys appear to be overfished. Alternative II displaces about 13% of the reef fish catch in the TERSA. Given the status of reef fish stocks, the losses identified in Table 25 are likely to occur in the short-term until the benefits of replenishment could off-set these losses in the longer-term.

Replenishment. No replenishment benefits to king mackerel or shrimp are expected. For lobsters and reef fish, replenishment benefits are expected. Davis (1998) provided an estimate that invertebrates and reef fish at other marine reserves had shown increases in yields of 46-50% within three kilometers of the protected areas. Also, from Schmidt et al, 1999, they identified 5 spawning areas in the western portion of the TERSA. Only one of the five spawning areas are located within the Alternative II boundary and would be protected, and to thus support the replenishment effect. For lobsters, we expect their to be long-term net benefits under Boundary Alternative II to the commercial fishery of the TERSA. For reef fish, it is not clear whether the full 13% lost catch from displacement would be replaced from replenishment, but the costs of displacement would be mitigated and the losses expected to be less than the 13% reductions that are the basis for the losses calculated and presented in Table 25.

Boundary Alternative III (Preferred Boundary Alternative)

Crowding and Relocation. For the lobster fishery, there is some potential for crowding costs. This boundary alternative would displace 4,346 traps. A ten percent reduction in traps in the TERSA would provide space for 3,690 traps. However, if the remaining 656 traps are relocated to zones 1-3 in the Keys, there would be more than adequate space given the 10% reduction in traps that took place in Monroe County between 1997-98 and 1998-99 (475,094 to 428, 411). See FMRI, 1998. Lobster fishermen in the TERSA only catch 68% of their lobsters from the TERSA. Thus, lobster fishermen are knowledgeable about fishing in other areas of the Keys where they might move their displaced traps. Thus, under this alternative their would be no crowding costs for lobsters and we expect they would be able to replace catch from other areas. Thus, for lobsters, the potential economic losses identified in Table 25 are not likely to occur under this alternative.

Crowding is not an issue for king mackerel because they are a pelagic species and thus move around and catching them elsewhere is highly likely without interfering with other fishermen. Shrimp fishermen currently only catch ten percent of their total shrimp catch from the TERSA. Displacement of shrimp catch under Boundary Alternative III (Preferred Boundary Alternative) would only be about eight percent of their TERSA catch and less than one percent of their total shrimp catch. It would seem highly likely that there would be no crowding costs from displacement and given the small amounts of catch affected, it is highly likely that shrimp fishermen would be able to replace lost catch from other sites. Thus for king mackerel and shrimp, the potential economic losses identified in Table 25 are not likely to occur under this alternative.

Reef Fish fishermen comprise the largest group of TERSA fishermen. Under Boundary Alternative III (Preferred Boundary Alternative), 40 of the sampled 42 fishermen would be affected. Reef fishermen are knowledgeable of other fishing locations outside the TERSA. In 1997, they caught 52% of their reef fish from areas in the Keys outside the TERSA. However, stocks of reef fish in the TERSA and throughout the Keys appear to be overfished. Boundary Alternative III (Preferred Boundary Alternative) displaces 20% of the reef fish catch in the TERSA. Given the status of reef fish stocks, the losses identified in Table 25 are likely to occur in the short-term until the benefits of replenishment could off-set these losses in the longer-term.

Replenishment. No replenishment benefits to king mackerel or shrimp are expected. For lobsters and reef fish, replenishment benefits are expected. Davis (1998) reports increases in yields of invertebrates and reef fish of 46-50% within three kilometers of the protected areas at other marine reserves. Also, Schmidt *et al.* (1999) identified 5 spawning areas in the western portion of the TERSA. Three of the five spawning areas are located within the alternative III boundary and would be protected, thus bolstering the replenishment effect. For lobsters, long-term net benefits would be expected under Boundary Alternative III (Preferred Boundary Alternative). For reef fish, it is not clear whether the full 20% lost catch from displacement would be replaced from replenishment, but the costs of displacement would be mitigated and the losses expected to be less than the 20% reductions that are the basis for the losses calculated and presented in Table 25.

Boundary Alternative IV

Crowding and Relocation. For the lobster fishery, there is some potential for crowding costs. We estimate that this boundary alternative would displace 6,050 traps. A ten percent reduction in traps in the TERSA would provide space for 3,690 traps. However, if the remaining 2,360 traps are relocated to zones 1-3 in the Keys, there would be more than adequate space given the 10% reduction in traps that took place in Monroe

County between 1997-98 and 1998-99 (475,094 to 428, 411). See FMRI, 1998. Lobster fishermen in the TERSA only catch 68% of their lobsters from the TERSA. Thus, lobster fishermen are knowledgeable about fishing in other areas of the Keys where they might move their displaced traps. Thus, under this alternative there would be no crowding costs for lobsters and fishermen would be able to replace catch from other areas. Thus, for lobsters, the potential economic losses identified in Table 25 are not likely to occur under Boundary Alternative IV.

Crowding is not an issue for king mackerel because they are a pelagic species and thus move around and catching them elsewhere is highly likely without interfering with other fishermen. Shrimp fishermen currently only catch ten percent of their total shrimp catch from the TERSA. Displacement of shrimp catch under Boundary Alternative IV would only be about eight percent of their TERSA catch and less than one percent of their total shrimp catch. It would seem highly likely that there would be no crowding costs from displacement and given the small amounts of catch affected, it is highly likely that shrimp fishermen would be able to replace lost catch from other sites. Thus, for king mackerel and shrimp, the potential economic losses identified in Table 25 are not likely to occur under Boundary Alternative IV.

Reef fish fishermen comprise the largest group of TERSA fishermen. Under Boundary Alternative IV, all 42 of the sampled fishermen would be affected. Reef fishermen are knowledgeable of other fishing locations outside the TERSA. In 1997, they caught 52% of their reef fish from areas in the Keys outside the TERSA. However, stocks of reef fish in the TERSA and throughout the Keys appear to be overfished. Boundary Alternative IV displaces 28% of the reef fish catch in the TERSA. Given the status of reef fish stocks, the losses identified in Table 25 are likely to occur in the short-term until the benefits of replenishment could off-set these losses in the longer-term.

Replenishment. No replenishment benefits to king mackerel or shrimp are expected. For lobsters and reef fish, replenishment benefits are expected. Davis (1998) reports increases in yields of invertebrates and reef fish of 46-50% within three kilometers of the protected areas at other marine reserves. Also, Schmidt *et al.* (1999) identified 5 spawning areas in the western portion of the TERSA. Four of the five spawning areas are located within the Alternative IV boundary and would be protected, thus bolstering the replenishment effect. For lobsters, we expect their to be long-term net benefits under alternative IV to the commercial fishery of the TERSA. For reef fish, it is not clear whether the full 28% lost catch from displacement would be replaced from replenishment, but the costs of displacement would be mitigated and the losses expected

to be less than the 28% reductions that are the basis for the losses calculated and presented in Table 25.

Boundary Alternative V

Crowding and Relocation. For the lobster fishery, there is some potential for crowding costs. This boundary alternative would displace 6,487 traps. A ten percent reduction in traps in the TERSA would provide space for 3,690 traps. However, if the remaining 2,797 traps are relocated to zones 1-3 in the Keys, there would be more than adequate space given the 10% reduction in traps that took place in Monroe County between 1997-98 and 1998-99 (475,094 to 428, 411). See FMRI, 1998. Lobster fishermen in the TERSA only catch 68% of their lobsters from the TERSA and they are knowledgeable about fishing in other areas of the Keys where they might move their displaced traps. Thus, under this boundary alternative there would be no crowding costs for lobsters and fishermen would be able to replace catch from other areas. Therefore, for lobsters, the potential economic losses identified in Table 25 are not likely to occur under Boundary Alternative V.

Crowding is not an issue for King Mackerel because they are a pelagic species and thus move around and catching them elsewhere is highly likely without interfering with other fishermen. Shrimp fishermen currently only catch ten percent of their total shrimp catch from the TERSA. Displacement of shrimp catch under Boundary Alternative V would only be about ten percent of their TERSA catch and about one percent of their total shrimp catch. It would seem highly likely that there would be no crowding costs from displacement and given the small amounts of catch affected, it is highly likely that shrimp fishermen would be able to replace lost catch from other sites. Thus, for king mackerel and shrimp, the potential economic losses identified in Table 25 are not likely to occur under Boundary Alternative V.

Reef fish fishermen comprise the largest group of TERSA fishermen. Of the 90 TERSA fishermen sampled, 42 were reef fish fishermen. Under Boundary Alternative V, all 42 would be affected. Reef fishermen are knowledgeable of other fishing locations outside the TERSA. In 1997, they caught 52% of their reef fish from areas in the Keys outside the TERSA. However, stocks of reef fish in the TERSA and throughout the Keys appear to be overfished. Boundary Alternative V displaces 29% of the reef fish catch in the TERSA. Given the status of reef fish stocks, the losses identified in Table 25 are likely to occur in the short-term until the benefits of replenishment could off-set these losses in the longer-term.

Replenishment. No replenishment benefits to king mackerel or shrimp are expected. For lobsters and reef fish, replenishment benefits are expected. Davis (1998) reports increases in yields of invertebrates and reef fish of 46-50% within three kilometers of the protected areas at other marine reserves. Also, Schmidt *et al.* (1999) identified 8 spawning areas in the western portion of the TERSA. Severn of the eight spawning areas are located within the Alternative V boundary and would be protected, thus bolstering the replenishment effect. For lobsters, long-term net benefits under Alternative V are expected. For reef fish, it is not clear whether the full 29% lost catch from displacement would be replaced from replenishment, but the costs of displacement would be mitigated and the losses expected to be less than the 29% reductions that are the basis for the losses calculated and presented in Table 25.

COMMERCIAL SHIPPING

No effect for any of the alternatives.

TREASURE SALVORS

No expected effect for any of the alternatives. One permit for inventorying submerged cultural resources in Sanctuary waters was issued for the Tortugas area of the Sanctuary. There were no submerged cultural resources found on the Tortugas Bank. Currently, it is unknown whether there are any submerged cultural resources on Riley's Hump, located in Tortugas South.

OTHER POTENTIAL BENEFITS

In both the recreation industry (fishing and diving) and the commercial fishery sections above, the potential benefits to recreational and commercial fisheries from the replenishment effect of an ecological reserve were discussed. Also discussed in the recreation industry section were the potential benefits to non-consumptive recreational users (divers). Below, several of the most important benefits of an ecological reservenon-use economic values, scientific values, and education values-are discussed.

Non-use Economic Values. Non-use or passive use economic values encompass what economists refer to as option value, existence value and other non-use values. See Kopp and Smith (1993) for a detailed discussion. All non-use economic values are based on the fact that people are willing to pay some dollar amount for a good or service they want but do not currently use or consume directly. In the case of an ecological reserve, they are not current visitors (users), but derive some benefit from the knowledge that the

reserve exists in a certain condition and are willing to pay some dollar amount to ensure that actions are taken to keep the reserve in that condition.

Option value is a bit different from other non-use economic values in that option value is a willingness to pay for the possibility of some future use. The concept of option value was first introduced by Weisbrod (1964). As argued by Weisbrod, an individual uncertain as to whether he will visit some unique site at some future point in time would be willing to pay a sum in excess of his consumer's surplus to assure that the site would be available in the future should he wish to visit it. Option value then is characterized by uncertainty of both future supply and future demand. Some have questioned whether option value is a legitimate economic value, Freeman (1993). But, the U.S. Environmental Protection Agency (EPA) still lists option value as a legitimate value to be included in intrinsic benefits when conducting benefit-cost analysis required for proposed regulations by Executive Order 12886.

Other non-use values have traditionally been labeled according to motive (e.g., existence value, bequeath value). The key distinctions between option value and other non-use values are that the other non-use values do not relate to any future use and uncertainty is not a factor. Existence value is an individual's willingness to pay a dollar amount to simply know that a resource will be protected in a given state. Bequeath value is an individual's willingness to pay a dollar amount to ensure the resource will be protected in a given state so one's heirs may have the opportunity to enjoy it. The motive themselves are unimportant as to the value's legitimacy, since, in economics, people's motives for their willingness to pay for any good or service are not questioned. Motives with respect to non-use values are used simply to differentiate them from use values. Randall and Stoll (1983) argued that when estimating non-use economic values, non-use economic values cannot be separated from use values for users of the resource. Methods available for estimating non-use economic values are only capable of revealing "total value" which cannot be broken down into separate components of use and non-use. Pure non-use economic values can only be estimated for non-users.

The terminology of "passive use" economic values has become more accepted when referring to non-use economic values. This change in terminology grew out of the debate over whether non-use economic values could actually be measured. People must have some knowledge of the resource they are being asked to place a dollar value on whether it is through a newspaper, magazine, television show, etc. People must first learn about the resource and it's current state and then must make a decision about what they would be willing to pay to ensure that the resource will be protected in that state. It is of key importance that the individuals are making this decision under their budget constraints.

That is, willingness to pay is constrained by a person's income and wealth and the person is forced to make a budget allocation between spending for protection of the resource or for something else.

To date there are no known studies that have estimated non-use or passive use economic values for coral reefs or marine ecological reserves. However, Spurgeon (1992) has offered two sets of identifiable factors that will dictate the magnitude of non-use or passive use economic values. First, non-use economic values will be positively related to the quality, condition, and uniqueness of the ecosystem on a national or global scale. Second, the size of population, standard of education, and environmental perception of people in the country owning or having jurisdiction over the ecosystem will be positively related to non-use or passive use economic values. Thus, non-use or passive use economic values are determined by both supply and demand conditions. The existence of many similar sites would reduce the value. Although Spurgeon limits his scope to the people in the country owning or having jurisdiction over the ecosystem, people from all over the world may have non-use or passive use economic values for ecosystem protection in other countries. Debt-for-nature-protection swaps being conducted by The Nature Conservancy in South America are just one example. The legitimacy of including the values of people from other countries is more a judicial concern than an economic one. In some judicial proceedings, people from other countries might not have legal standing over issues of resource protection and their economic values may be eliminated from inclusion in the proceedings.

A literature search revealed 19 studies in which non-use economic values for natural resource protection efforts were estimated. Desvouges *et al.* (1992) summarizes 18 of the 19 studies. The remaining study was by Carson *et al.* (1992) on the Exxon Valdez Oil Spill. Sixteen (16) of the 18 studies summarized in Desvouges *et al.* (1992) reported values (not adjusted for inflation) of \$10 or more per household per year for a broad variety of natural resource protection efforts. Of the two (2) studies that reported values of less than \$10 per household per year, one reported a value of \$3.80 per household per year for adding one park in Australia and \$5.20 per household per year for a second park (these estimates were from a national sample of Australians). The other study that estimated non-use economic values of less than \$10 per household per year was a study of Wisconsin resident's willingness to pay for protecting bald eagles and striped shiners in that state. For the bald eagle, non-use economic values had an estimated range of \$4.92 to \$28.38 per household per year, while for striped shiners the values ranged from \$1.00 to \$5.66 per household per year. Total value ranged from \$6.50 to \$75.31 per household per year.

Only two (2) of the 18 studies summarized in Desvouges et al (1992) used national samples of U.S. households, the others were limited to state or regional populations. The Exxon Valdez Oil Spill Study (Carson et al, 1992) used a national sample of U.S. households. An important caveat is that the sample included only English speaking households and excluded Alaskan residents. Alaskan residents were excluded to limit the sample to primarily non-users of Prince William Sound (site of the oil spill) and non English speaking households were eliminated because the researchers were not able to convert their questionnaires to other languages. This limited the sample to representing only 90% of U.S. households.

Carson *et al.* (1992) reported a median willingness to pay \$31 per household. The payment was a lump sum payment through income taxes and covered a ten-year period. The funds would go into a trust fund to pay for equipment and other costs necessary to prevent a future accident like the Exxon Valdez in Prince William Sound. After 10 years, double hull tankers would be fully implemented and the need for the protection program would expire. Mean willingness to pay was higher and more variable to model specification than the median willingness to pay, so the authors argued that the median value was a conservative estimate. A non-use economic value of \$31 per household based on a sample that was representative of only 90% of the U.S. population of households was also considered conservative since non English speaking people probably have positive non-use economic values as do Alaskans.

Estimate of Non-use Economic Values. Given what is known about non-use economic values, a range of "conservative" (*i.e.*, lower bound) estimates of non-use or passive use economic values for an ecological reserve in the Tortugas can be developed. To do this requires the following assumptions and facts:

Assumptions:

One (1) percent of U.S. households would have some positive non-use or passive economic use values for an ecological reserve in the Tortugas.

The one (1) percent of U.S. households, on average, would be willing to pay either \$3 per household per year, \$5 per household per year, or \$10 per household per year for an ecological reserve in the Tortugas.

Fact:

As of July 1, 1997, there were 113 million households in the U.S.

Using the above assumptions and the number of U.S. households in 1997, a probable lower bound set of estimates for the non-use or passive use economic values for the Tortugas Ecological Reserve is estimated.

	\$3/household/year	\$5/household/year	\$10/household/year
1997 Annual Amount	\$3.39 million	\$5.65 million	\$11.3 million
1997 Asset Value of			
Ecological Reserve:			
@ 3% discount rate	\$113 million	\$188.3 million	\$376.7 million

The 1997 annual willingness to pay for the ecological reserve would range between \$3.39 million and \$11.3 million, depending on the assumed willingness to pay per household. Since the ecological reserve would exist into the indefinite future (into perpetuity), an estimated range of the asset values of the ecological reserve based simply on non-use economic value can be calculated. This latter estimate requires the assumption of a constant annual willingness to pay (value per household does not change and/or the number of households does not change) and a real discount rate of 3% to convert future dollar amounts to their present value. Since the population will increase in the future, this is again a conservative estimate. The asset value of an ecological reserve in the Tortugas for just non-use economic value is estimated to be between \$113 million to \$376.7 million. The asset value represents what someone would be willing to pay today for an ecological reserve in the Tortugas to ensure the future annual flow of non-use economic values.

If the estimated annual non-use economic values with the maximum potential losses are compared to the displaced recreational users and commercial fisheries (losses in consumer's surplus and economic rents), the non-use economic values would exceed the maximum potential losses to all current consumptive users under all the alternatives analyzed (Table 27). Thus, there would be net national benefits to adopting any of the alternatives for the proposed Tortugas Ecological Reserve.

Table 27. A Comparison of Nonuse Economic Values with Consumer's Surplus and Economic Rents from the Recreation Industry and Commercial Fisheries: Assuming Maximum Pontential Losses and Without Considering Mitigating Factors

_	Alternatives						
·				Ш			
Industry/Range of Values		П		Preferred		IV	V
Recreation Industry	\$	102,965	\$	127,029	\$	320,791	\$ 381,108
Commercial Fisheries	\$	473,097	\$	879,973	\$	1,103,808	\$ 1,239,587
Total	\$	576,062	\$	1,007,002	\$	1,424,599	\$ 1,620,695
Nonuse Value							
Lowest		+		+		+	+
Mid-range		+		+		+	+
Highest		+		+		+	+

⁺ Means Nonuse Value exceeds the sum of recreational industry and commercial fishery maximum potential losses.

The non-use economic values would be expected to be greater the larger the area protected. But as described earlier, the willingness to pay would be expected to be positively related to both the characteristics of those valuing the reserve and the characteristics of what they are asked to value. Since the estimates of non-use economic values are based on an assumed range of values (at the lowest end of the distribution of values estimated in other studies), the values of the different alternatives cannot be compared in dollar terms. However, following the suggestions of Spurgeon, the characteristics of the U.S. population that would support the statement that the above estimates would likely be lower bound estimates can be demonstrated.

Factors Supporting Positive Non-use Economic Value. Three studies based on national surveys of U.S. households that evaluated adult perceptions and concerns about the environment were reviewed. Each of the surveys demonstrated that U.S. citizens have a high level of concern about the environment and believe the environment is threatened and requires action. In addition, one of the studies focused specifically on ocean-related issues (SeaWeb, 1996) and found strong support for marine protected areas. Also, the assumption that only one (1) percent of U.S. households would be willing to pay for an ecological reserve would appear to be a conservative lower bound estimate since the Roper survey (Roper 1990) indicated that in 1990 eight (8) percent of U.S. households made financial contributions to environmental organizations. Selected results from the three studies are summarized below.

Environmental Opinion Study, Inc. (National s	sample of 804 households conducted 18-26 May 1991)
Identification with Environmental Label:	%
Strong Environmentalist	$\frac{\lambda}{31}$
Weak Environmentalist	29
Lean Towards Environmentalism	30
Neutral	6
Anti-Environmentalist	4

Roper 1989 and 1990 National Surveys		
1. Things the Nation Should Make a Major Effort on Now		_
	1989 (%)	1990 (%)
a. Trying to solve the problem of crime and drugs	78	88
b. Taking steps to contain the cost of health care	70	80
c. Trying to improve the quality of the environment	56	78
d. Trying to improve the quality of public school education	N/A	77
2. Contribute money to environmental groups	7	8

SeaWeb 1996. (National Sample of 900 U.S. Households 10-15 May, 1996)						
1. Condition of the ocean	49% very	38% somewhat				
	important	important				
2. Destruction of the ocean on quality of life						
a. Today	52% very serious	35% somewhat				
	,	serious				
b. 10 years from now	63% very serious	23% somewhat				
		serious				
3. Oceans threatened by human activity	82% agree					
4. The federal government needs to do more to help protect the oceans	85% agree to					
	strongly agree					
5. Destruction of ocean plants/ animals	56% very serious					
-	problem					
6. Overfishing by commercial fishermen	45% very serious					
	problem					
7. Deterioration of coral reefs	43% very serious					
	problem					
8. Protect sanctuaries where fishing, boating, etc, prohibited	62% strongly					
	agree					
9. Support efforts to set up Marine Sanctuaries	24% say they are					
	almost certain to					
	take this action					
10. Marine Sanctuaries where no human activity is permitted	19% say they are					
	almost certain to					
	take this action					

The U.S. population is certainly a high income and highly educated population and, as the results above predictably show, the U.S. population has a high environmental concern. However, since the characteristics of the people valuing the reserve would be constant (U.S. households) across different proposed ecological reserve boundary alternatives, to differentiate among alternatives would require that some measurements

that would serve as indicators of the relative quality, condition and uniqueness of the proposed reserve across alternatives be compared. Unfortunately, the information has not been compiled in a manner that would enable this to be done at this time.

Ecological reserves provide a multitude of environmental benefits. Sobel (1996) provides a long list of these benefits. Most of those benefits have been covered above. Scientific and education values were categorized by Sobel into those things a reserve provides that increase knowledge and understanding of marine systems. Sobel provides the following lists of benefits:

Scientific and Education Values

- Provides long-term monitoring sites
- Provides focus for study
- Provides continuity of knowledge in undisturbed site
- Provides opportunity to restore or maintain natural behaviors
- Reduces risks to long-term experiments
- Provides controlled natural areas for assessing anthropogenic impacts, including fishing and other impacts

Education

- Provides sites for enhanced primary and adult education
- Provides sites for high-level graduate education

OTHER REGULATIONS

Boundary Alternative I

This alternative would be taking no-action, that is, not expanding the Sanctuary boundary and not establishing a Tortugas Ecological Reserve.

Boundary Alternative II

This alternative limits the reserve to the existing Sanctuary boundary for a total area of approximately 55 square nautical miles (Fig. 28). This alternative includes a portion of

Sherwood Forest and the coral pinnacles north of Tortugas Bank; it does not include Riley's Hump. It includes some coral and hardbottom habitat north of the DRTO.

Regulatory Alternative A: Apply existing Sanctuary-wide and, with minor modifications, existing ecological reserve regulations to Tortugas North and South. The provisions of this alternative applicable to Tortugas South are not relevant under this boundary alternative. The Sanctuary-wide regulations already apply to Tortugas North and the effects of the ecological reserve regulations have been analyzed under the no-take discussion above. The existing ecological reserve regulations would be revised to reflect that fishing would be prohibited in the Tortugas Ecological Reserve except to the extent authorized by 50 CFR Parts 622 and 635 (it is anticipated that no fishing would be authorized in the Tortugas Ecological Reserve by these Parts).

Regulatory Alternative B: Apply existing Sanctuary-wide and, with minor modifications, existing ecological reserve regulations to Tortugas North and South (as described in Regulatory Alternative A); and prohibit anchoring in and control access to Tortugas South via permit, require call-in for entering and leaving, and prohibit vessels longer than 100 ft LOA from using a mooring buoy. The provisions of this alternative applicable to Tortugas South are not relevant under this boundary alternative. The Sanctuary-wide regulations already apply to Tortugas North and the effects of the ecological reserve regulations have been analyzed under the no-take discussion above. The existing ecological reserve regulations would be revised to reflect that fishing would be prohibited in the Tortugas Ecological Reserve except to the extent authorized by 50 CFR Parts 622 and 635 (it is anticipated that no fishing would be authorized in the Tortugas Ecological Reserve by these Parts).

Regulatory Alternative C (Preferred Regulatory Alternative): Apply existing Sanctuary-wide and, with minor modifications, existing ecological reserve regulations to Tortugas North and South (as described in Regulatory Alternative A); and prohibit anchoring in and control access to Tortugas North and South via permit, require call-in for entering and leaving, and prohibit vessels longer than 100 ft LOA from using a mooring buoy (as described in Regulatory Alternative B). The provisions of this alternative applicable to Tortugas South are not relevant under this boundary alternative. The Sanctuary-wide regulations already apply to Tortugas North and the effects of the ecological reserve regulations have been analyzed under the no-take discussion above. The existing ecological reserve regulations would be revised to reflect that fishing would be prohibited in the Tortugas Ecological Reserve except to the extent authorized by 50 CFR Parts 622 and 635 (it is anticipated that no fishing would be authorized in the Tortugas Ecological Reserve by these Parts).

This regulatory alternative has no incremental impact on commercial fishing or recreational consumptive users since they are displaced by the "no-take" regulation. The dive operator servicing nonconsumptive diving and currently operating in Tortugas North would be prohibited from anchoring. His vessel is less than 100 ft LOA and thus he would be unaffected by the prohibition on mooring. The location and availability of mooring buoys would constrain the number and choice of available dive sites. It is unknown whether this would have any impact on the future business volume of dive operators or the quality of the experience to nonconsumptive divers. The extent of impact would be dependent on the number and locations of mooring buoys (to be determined).

This regulatory alternative would have little impact on commercial shipping because continuous transit would be allowed. Vessels 50m or greater in registered length are already prohibited from anchoring in 19.3% of Tortugas North. The main effect would be to ban such vessels from anchoring on the remainder of Tortugas North. There would be no incremental impact to treasure salvors since they would be displaced by the "no-take" regulation. The one dive operator servicing nonconsumptive diving and currently operating in Tortugas North would be required to obtain Tortugas access permits. Any new dive operators would also be required to obtain a permit. There would be minor time costs associated with obtaining a permit and getting permission to access the reserve. It is expected that fulfilling all the permit requirements and obtaining permission to access the reserve will not exceed 10 minutesof each permittee's time for each visit to the reserve. No special professional skills would be necessary to apply for a permit.

Regulatory Alternative D: Apply existing Sanctuary-wide and, with minor modifications, existing ecological reserve regulations to Tortugas North and South (as described in Regulatory Alternative A); prohibit anchoring in and control access to Tortugas North via permit, require call-in for entering and leaving, and prohibit vessels longer than 100 ft LOA from using a mooring buoy (as described in Regulatory Alternative B); and prohibit anchoring and restrict access to Tortugas South to research or education activities only. Because the provisions of this alternative applicable to Tortugas South are not relevant under this boundary alternative, the impacts of this alternative are the same as described for Regulatory Alternative C, above. The existing ecological reserve regulations would be revised to reflect that fishing would be prohibited in the Tortugas Ecological Reserve except to the extent authorized by 50 CFR Parts 622 and 635 (it is anticipated that no fishing would be authorized in the Tortugas Ecological Reserve by these Parts).

Boundary Alternative III (Preferred Boundary Alternative)

This alternative involves a Sanctuary boundary expansion and represents the WG's recommendation adopted by the SAC and recommended to NOAA and the State of Florida for a reserve with a total area of approximately 151 nm² (Fig. 29). It is NOAA's preferred boundary alternative.

Regulatory Alternative A: Apply existing Sanctuary-wide and, with minor modifications, existing ecological reserve regulations to Tortugas North and South. Boundary Alternative III includes areas currently outside the Sanctuary boundary. A small portion of Tortugas North and all of Tortugas South would be outside the existing Sanctuary boundary. The Sanctuary-wide regulations would become effective in the expansion areas of Tortugas North and South. The existing and proposed Sanctuary regulations and their impacts are presented in Table 28 of the DSEIS/SMP. More detailed descriptions of the regulations are included in Appendix C to the DSEIS/SMP. The effects of the ecological reserve regulations have been analyzed under the no-take discussion above. The existing ecological reserve regulations would be revised to reflect that fishing would be prohibited in the Tortugas Ecological Reserve except to the extent authorized by 50 CFR Parts 622 and 635 (it is anticipated that no fishing would be authorized in the Tortugas Ecological Reserve by these Parts).

Regulatory Alternative B: Apply existing Sanctuary-wide and, with minor modifications, existing ecological reserve regulations to Tortugas North and South (as described in Regulatory Alternative A); and prohibit anchoring in and control access to Tortugas South via permit, require call-in for entering and leaving, and prohibit vessels longer than 100 ft LOA from using a mooring buoy (as described in Regulatory Alternative B). Boundary Alternative III includes areas currently outside the Sanctuary boundary. A small portion of Tortugas North and all of Tortugas South would be outside the existing Sanctuary boundary. The Sanctuary-wide regulations would become effective in the expansion areas of Tortugas North and South. The existing and proposed Sanctuary regulations and their impacts are presented in Table 28 of the DSEIS/SMP. More detailed descriptions of the regulations are included in Appendix C to the DSEIS/SMP. The existing ecological reserve regulations would be revised to reflect that fishing would be prohibited in the Tortugas Ecological Reserve except to the extent authorized by 50 CFR Parts 622 and 635 (it is anticipated that no fishing would be authorized in the Tortugas Ecological Reserve by these Parts).

The effects of the ecological reserve regulations have been analyzed under the no-take discussion above. The prohibition on anchoring would have no incremental

impact on commercial fishing or recreational consumptive users since they are displaced by the "no-take" regulation. The one dive operator servicing nonconsumptive diving and currently operating in Tortugas North would be prohibited from anchoring. There are no known recreational dive operators servicing Tortugus South. The location and availability of mooring buoys would constrain the number and choice of available dive sites. It is unknown whether this would have any impact on the future business volume of dive operators or the quality of the experience to nonconsumptive divers. The extent of impact would be dependent on the number and locations of mooring buoys (to be determined). The prohibition on anchoring would impact commercial shipping in the boundary expansion areas, especially in Tortugas South. The prohibition on anchoring in Tortugas North is discussed under Boundary/Regulatory Alternative II.C above. Anchoring by large commercial vessels is known to occur on Riley's Hump, which would be included in the Sanctuary as part of Tortugas South under Boundary Alternative III and thus would be subject to the anchoring prohibition. The impact of this regulation on commercial vessel operators is expected to be small since other anchorages are available a short distance outside the Sanctuary boundary.

There would be no incremental impact on treasure salvors from the no-anchoring prohibition since they would be displaced by the "no-take" regulation. The permit requirements would have no incremental impact on fishermen or salvors because they would be displaced by the "no-take" regulations. There are no known nonconsumptive dive operators currently operating in Tortugas South. Any nonconsumptive dive operators operating in Tortugas South in the future would be required to obtain Tortugas access permits. It is not possible to gauge the extent of any such future activity. There would be minor time costs associated with obtaining a permit and getting permission to access the reserve. It is expected that fulfilling all the permit requirements and obtaining permission to access the reserve would not exceed 10 minutes of each permittee's time for each visit to the reserve. No special professional skills would be necessary to apply for a permit.

Regulatory Alternative C (Preferred Regulatory Alternative): Apply existing Sanctuary-wide and, with minor modifications, existing ecological reserve regulations to Tortugas North and South (as described in Regulatory Alternative A); and prohibit anchoring in and control access to Tortugas North and South via permit, require call-in for entering and leaving, and prohibit vessels longer than 100 ft LOA from using a mooring buoy (as described in Regulatory Alternative B). The only difference between the impacts of this regulatory alternative from those discussed under Regulatory Alternative B would be those associated with the requirement to obtain a permit for other

than continuous transit access to Tortugas North. The permit requirements would have no incremental impact on fishermen or salvors because they would be displaced by the "no-take" regulations. There is only one known nonconsumptive dive operator currently operating in Tortugas North. He and any new nonconsumptive dive operators operating in Tortugas North would be required to obtain Tortugas access permits. There would be minor time costs associated with obtaining a permit and getting permission to access the reserve. It is expected that fulfilling all the permit requirements and obtaining permission to access the reserve would not exceed 10 minutes of each permittee's time for each visit to the reserve. No special professional skills would be necessary to apply for a permit. The existing ecological reserve regulations would be revised to reflect that fishing would be prohibited in the Tortugas Ecological Reserve except to the extent authorized by 50 CFR Parts 622 and 635 (it is anticipated that no fishing would be authorized in the Tortugas Ecological Reserve by these Parts).

Regulatory Alternative D: Apply existing Sanctuary-wide and, with minor modifications, existing ecological reserve regulations to Tortugas North and South (as described in Regulatory Alternative A); prohibit anchoring in and control access to Tortugas North via permit, require call-in for entering and leaving, and prohibit vessels longer than 100 ft LOA from using a mooring buoy (as described in Regulatory Alternative B); and prohibit anchoring and restrict access to Tortugas South to research or education activities only. The only difference between the impacts of this regulatory alternative from those discussed under Regulatory Alternative C would be those associated with limiting noncontinuous transit access to Tortugas South to research/educational purposes. For the commercial fisheries, salvors, and recreational consumptive users, there would be no incremental impacts since the "no-take" regulation would displace these user groups. There are no known nonconsumptive dive operators currently operating in Tortugas South and no recreational diving is known to occur there. Under this alternative, none would be allowed in the future. The existing ecological reserve regulations would be revised to reflect that fishing would be prohibited in the Tortugas Ecological Reserve except to the extent authorized by 50 CFR Parts 622 and 635 (it is anticipated that no fishing would be authorized in the Tortugas Ecological Reserve by these Parts).

Boundary Alternative IV

This alternative involves an expansion to the south by 23 nm² of Tortugas North to make it conterminous with the NPS's proposed Research/Natural Area within the DRTO for a total area of approximately 175 nm² not including the Park area (Fig. 30). It also involves the same boundary expansion as Boundary Alternative III.

Regulatory Alternative A: Apply existing Sanctuary-wide and, with minor modifications, existing ecological reserve regulations to Tortugas North and South. A small portion of Tortugas North and all of Tortugas South would be outside the existing Sanctuary boundary. The Sanctuary-wide regulations would become effective in the expansion areas of Tortugas North and South. The existing and proposed Sanctuary regulations and their impacts are presented in Table 28 of the DSEIS/SMP. More detailed descriptions of the regulations are included in Appendix C to the DSEIS/SMP. The effects of the ecological reserve regulations which, under Boundary Alternative IV would apply to a larger area because of the southern expansion of Tortugas North, have been analyzed under the no-take discussion above. The existing ecological reserve regulations would be revised to reflect that fishing would be prohibited in the Tortugas Ecological Reserve except to the extent authorized by 50 CFR Parts 622 and 635 (it is anticipated that no fishing would be authorized in the Tortugas Ecological Reserve by these Parts).

Regulatory Alternative B: Apply existing Sanctuary-wide and, with minor modifications, existing ecological reserve regulations to Tortugas North and South (as described in Regulatory Alternative A); and prohibit anchoring in and control access to Tortugas South via permit, require call-in for entering and leaving, and prohibit vessels longer than 100 ft LOA from using a mooring buoy. A small portion of Tortugas North and all of Tortugas South would be outside the existing Sanctuary boundary. The Sanctuary-wide regulations would become effective in the expansion areas of Tortugas North and South. The existing and proposed Sanctuary regulations and their impacts are presented in Table 28 of the DSEIS/SMP. More detailed descriptions of the regulations are included in Appendix C to the DSEIS/SMP. The existing ecological reserve regulations would be revised to reflect that fishing would be prohibited in the Tortugas Ecological Reserve except to the extent authorized by 50 CFR Parts 622 and 635 (it is anticipated that no fishing would be authorized in the Tortugas Ecological Reserve by these Parts).

The effects of the ecological reserve regulations which under Boundary Alternative IV would apply to a larger area because of the southern expansion of Tortugas North have been analyzed under the no-take discussion above. The prohibition on anchoring would have no incremental impact on commercial fishing or recreational consumptive users since they are displaced by the "no-take" regulation. There are no known recreational dive operators servicing Tortugus South. The location and availability of mooring buoys would constrain the number and choice of available dive sites. It is unknown whether this would have any impact on the future business volume of dive operators or the quality of the experience to nonconsumptive divers. The extent of

impact would be dependent on the number and locations of mooring buoys (to be determined).

The prohibition on anchoring would impact commercial shipping in the boundary expansion areas, especially in Tortugas South. The prohibition on anchoring in Tortugas North is discussed under Boundary/Regulatory Alternative II.C. above. Anchoring by large commercial vessels is known to occur on Riley's Hump, which would be included in the Sanctuary as part of Tortugas South under Boundary Alternative IV and thus would be subject to the anchoring prohibition. The impact of this regulation on commercial vessel operators is expected to be small since other non-coral reef anchorages outside the Sanctuary boundary are available a short distance away.

There would be no incremental impact on treasure salvors from the no-anchoring prohibition since they would be displaced by the "no-take" regulation.

The permit requirements would have no incremental impact on fishermen or salvors because they would be displaced by the "no-take" regulations. There are no known nonconsumptive dive operators currently operating in Tortugas South. Any nonconsumptive dive operators operating in Tortugas South in the future would be required to obtain Tortugas access permits. It is not possible to gauge the extent of any such future activity. There would be minor time costs associated with obtaining a permit and getting permission to access the reserve. It is expected that fulfilling all the permit requirements and obtaining permission to access the reserve would not exceed 10 minutesof each permittee's time for each visit to the reserve. No special professional skills would be necessary to apply for a permit.

Regulatory Alternative C (Preferred Regulatory Alternative): Apply existing Sanctuary-wide and, with minor modifications, existing ecological reserve regulations to Tortugas North and South (as described in Regulatory Alternative A); and prohibit anchoring in and control access to Tortugas North and South via permit, require call-in for entering and leaving, and prohibit vessels longer than 100 ft LOA from using a mooring buoy (as described in Regulatory Alternative B). The only difference between the impacts of this regulatory alternative from those discussed under Alternative B would be those associated with the requirement to obtain a permit for other than continuous transit access to Tortugas North. Under this boundary alternative there are 2.75 more person-days of recreational nonconsumptive use than under Boundary Alternatives II and III. While the area of Tortugas North would be increased by the expansion to the south, the permit requirements would have no incremental impact on fishermen or salvors because they would be displaced by the "no-take" regulations. There

is only one known nonconsumptive dive operator currently operating in Tortugas North. He and any new nonconsumptive dive operators operating in Tortugas North would be required to obtain Tortugas access permits. There would be minor time costs associated with obtaining a permit and getting permission to access the reserve. It is expected that fulfilling all the permit requirements and obtaining permission to access the reserve would not exceed 10 minutesof each permittee's time for each visit to the reserve. No special professional skills would be necessary to apply for a permit. The existing ecological reserve regulations would be revised to reflect that fishing would be prohibited in the Tortugas Ecological Reserve except to the extent authorized by 50 CFR Parts 622 and 635 (it is anticipated that no fishing would be authorized in the Tortugas Ecological Reserve by these Parts).

Regulatory Alternative D: Apply existing Sanctuary-wide and, with minor modifications, existing ecological reserve regulations to Tortugas North and South (as described in Regulatory Alternative A); prohibit anchoring in and control access to Tortugas North via permit, require call-in for entering and leaving, and prohibit vessels longer than 100 ft LOA from using a mooring buoy (as described in Regulatory Alternative B); and prohibit anchoring and restrict access to Tortugas South to research or education activities only. The only difference between the impacts of this regulatory alternative from those discussed under regulatory Alternative C would be those associated with limiting non-continuous transit access to Tortugas South to research/educational purposes. For the commercial fisheries, salvors, and recreational consumptive users, there would be no incremental impacts since the "no-take" regulation would displace these user groups. There are no known nonconsumptive dive operators currently operating in Tortugas South and no recreational diving is known to occur there. Under this alternative, none would be allowed in the future. The existing ecological reserve regulations would be revised to reflect that fishing would be prohibited in the Tortugas Ecological Reserve except to the extent authorized by 50 CFR Parts 622 and 635 (it is anticipated that no fishing would be authorized in the Tortugas Ecological Reserve by these Parts).

Boundary Alternative V

This alternative involves a Sanctuary boundary expansion to the west by three minutes ending at longitude 83'09" instead of 83'06" and would increase the reserve area to 190 nm² (Fig. 31). Tortugas North would be expanded to the west and Tortugas South would be shortened to the north. Sanctuary-wide regulations would be applied to the expansion area.

Regulatory Alternative A: Apply existing Sanctuary-wide and, with minor modifications, existing ecological reserve regulations to Tortugas North and South. The Sanctuary-wide regulations would become effective in the expansion area. The existing and proposed Sanctuary regulations and their impacts are presented in Table 28 of the DSEIS/SMP. More detailed descriptions of the regulations are included in Appendix C to the DSEIS/SMP. The effects of the ecological reserve regulations which, under Boundary Alternative V apply to a larger area because of the Sanctuary expansion, have been analyzed under the no-take discussion above. The existing ecological reserve regulations would be revised to reflect that fishing would be prohibited in the Tortugas Ecological Reserve except to the extent authorized by 50 CFR Parts 622 and 635 (it is anticipated that no fishing would be authorized in the Tortugas Ecological Reserve by these Parts).

Regulatory Alternative B: Apply existing Sanctuary-wide and, with minor modifications, existing ecological reserve regulations to Tortugas North and South (as described under regulatory Alternative A); and prohibit anchoring in and control access to Tortugas South via permit, require call-in for entering and leaving, and prohibit vessels longer than 100 ft LOA from using a mooring buoy. A small portion of Tortugas North and all of Tortugas South would be outside the existing Sanctuary boundary. The Sanctuary-wide regulations would become effective in the expansion area. The existing and proposed Sanctuary regulations and their impacts are summarized in Table 28 of the DSEIS/SMP. More detailed descriptions of the regulations are included in Appendix C to the DSEIS/SMP. The existing ecological reserve regulations would be revised to reflect that fishing would be prohibited in the Tortugas Ecological Reserve except to the extent authorized by 50 CFR Parts 622 and 635 (it is anticipated that no fishing would be authorized in the Tortugas Ecological Reserve by these Parts).

The effects of the ecological reserve regulations which, under Boundary Alternative V apply to a larger area because of the Sanctuary expansion, have been analyzed under the no-take discussion above. The prohibition on anchoring would have no incremental impact on commercial fishing or recreational consumptive users since they are displaced by the "no-take" regulation. There are no known recreational dive operators servicing Tortugus South. The location and availability of mooring buoys would constrain the number and choice of available dive sites. It is unknown whether this would have any impact on the future business volume of dive operators or the quality of the experience to nonconsumptive divers. The extent of impact would be dependent on the number and locations of mooring buoys (to be determined).

The prohibition on anchoring would impact commercial shipping in the boundary expansion area, especially in Tortugas South. Anchoring by large commercial vessels is known to occur on Riley's Hump, which would be included in the Sanctuary as part of Tortugas South under Boundary Alternative V and thus would be subject to the anchoring prohibition. While the Sanctuary area has been expanded, the impact of this regulation on commercial vessel operators is still expected to be small since other non-coral reef anchorages are available a short distance away outside the Sanctuary boundary.

There would be no incremental impact on treasure salvors from the no-anchoring prohibition since they would be displaced by the "no-take" regulation.

The permit requirements would have no incremental impact on fishermen or salvors because they would be displaced by the "no-take" regulations.

There are no known nonconsumptive dive operators currently operating in Tortugas South. Any nonconsumptive dive operators operating in Tortugas South in the future would be required to obtain Tortugas access permits. It is not possible to gauge the extent of any such future activity. There would be minor time costs associated with obtaining a permit and getting permission to access the reserve. It is expected that fulfilling all the permit requirements and obtaining permission to access the reserve would not exceed 10 minutes of each permittee's time for each visit to the reserve. No special professional skills would be necessary to apply for a permit.

Regulatory Alternative C (Preferred Regulatory Alternative): Apply existing Sanctuary-wide and, with minor modifications, existing ecological reserve regulations to Tortugas North and South (as described in Regulatory Alternative A); and prohibit anchoring in and control access to Tortugas North and South via permit, require callin for entering and leaving, and prohibit vessels longer than 100 ft LOA from using a mooring buoy (as described in Regulatory Alternative B). The only difference between the impacts of this regulatory alternative from those discussed under Regulatory Alternative B would be those associated with the requirement to obtain a permit for other than continuous transit access to Tortugas North. Under this boundary alternative there are 3.25 more person-days of recreational nonconsumptive use than under Boundary Alternatives IV. While the area of Tortugas North would be increased by the expansion to the west, the permit requirements would have no incremental impact on fishermen or salvors because they would be displaced by the "no-take" regulations. There is one known nonconsumptive dive operator currently operating in Tortugas North. He and any new nonconsumptive dive operators operating in Tortugas North would be required to obtain Tortugas access permits. There would be minor time costs associated with obtaining a permit and getting permission to access the reserve. It is expected that fulfilling all the permit requirements and obtaining permission to access the reserve would not exceed 10 minutesof each permittee's time for each visit to the reserve. No special professional skills would be necessary to apply for a permit. The existing ecological reserve regulations would be revised to reflect that fishing would be prohibited in the Tortugas Ecological Reserve except to the extent authorized by 50 CFR Parts 622 and 635 (it is anticipated that no fishing would be authorized in the Tortugas Ecological Reserve by these Parts).

Regulatory Alternative D: Apply existing Sanctuary-wide and, with minor modifications, existing ecological reserve regulations to Tortugas North and South (as described in Alternative A); prohibit anchoring in and control access to Tortugas North via permit, require call-in for entering and leaving, and prohibit vessels longer than 100 ft LOA from using a mooring buoy (as described in Regulatory Alternative B); and prohibit anchoring and restrict access to Tortugas South to research or education activities only. The only difference between the impacts of this regulatory alternative from those discussed under Regulatory Alternative C would be those associated with limiting noncontinuous transit access to Tortugas South to research/educational purposes. For the commercial fisheries, salvors, and recreational consumptive users, there would be no incremental impacts since the "no-take" regulation would displace these user groups. There are no known nonconsumptive dive operators currently operating in Tortugas South and no recreational diving is known to occur there. Under this alternative, none would be allowed in the future. The existing ecological reserve regulations would be revised to reflect that fishing would be prohibited in the Tortugas Ecological Reserve except to the extent authorized by 50 CFR Parts 622 and 635 (it is anticipated that no fishing would be authorized in the Tortugas Ecological Reserve by these Parts).

Treasure Salvors	
Commercial Shipping	
Recreation Non-consumptive	Boundary Alternative II
Recreation Consumptive	
Commercial Fishing	
Regulation	1. No Take

living or dead organism, (a) Possessing, moving, algae, seagrass or other resources can be shown removed from, or taken attempting any of these vessel in the ecological otherwise injuring any fish, invertebrates, and reserve provided such narvesting, removing, marine plants may be reserve, as applicable, within, the ecological activities. However, being stowed in a disturbing, breaking, prior to entering and cutting, spearing, or possessed aboard a similar storage area including shells, or taking, damaging, bottom formation, invertebrate, fish, narvested within, cabin, locker, or not to have been coral, marine

Potential Loss Maximum

Additional potential about \$8,000 per fishing operation. Additionally 24 lobster, 6 shrimp, 15 revenue potentially lost multi-species fisheries. king mackerel, and 37 FERSA. On average, hrough the multiplier directly. About \$411 or 6 % of the harvest optential losses to 10 ish houses and other ootentially impacted. Some operations are potentially impacted 51 of the 105 to 110 housand in harvest commercial fishing reef fish operations evenue from the small businesses operations are mpact.

Potential Loss Maximum į

potentially impacted and diving for lobsters, 20% ousiness revenue would recreation consumptive \$13,700 of lost revenue On average, maximum for spear fishing, and estimated to be about about 14% of profits. profits per operation. would be potentially operations operating 9 of 12 charter boat activities, 9.48% of ootential losses are nclude 26.6% for within the TERSA revenue would be and \$5,580 of lost impacted. Direct 2.9% for fishing. Across all three

Potential Loss Maximum Ą

dive operation providing gains to one charter boat Indirect gains to several small businesses due to the multiplier impacts. No losses. Potential consumptive divers. services to non-Gains from

corresponding multiplier charter boat services and Improvements in quality of experience leading to improvements in quality impacts on other small increase in demand for size of various sea life. diversity, number and of sites in terms of businesses.

Potential Loss Maximum Ą

Potential Loss

No impact.

A. Maximum

inventorying submerged issued for the Tortugas Sanctuary waters was area of the Sanctuary. No expected impact. cultural resources in submerged cultural resources found. One permit for There were no

> and Net Impact setting Factors

No impact.

Factors, Off-Mitigating

œ.

and Net Impact setting Factors Factors, Off-Mitigating ĸ

No mitigating factors or Sanctuary will not issue cultural resources were located on Tortugas Since no submerged permits for treasure Bank, no expected ecological reserve. offsetting factors. salvaging in the impact.

> number of small firms hrough the multiplier

> > during transit through

osses to an unknown

	4
	•
	Œ
	Ū
	V
-	
	⊂
	2
	Ξ
	ma
,	3
ζ	3
ζ	2
ζ	1
ζ	1
ζ	1
ζ	1
ζ	1
7	
ζ	1
ζ	2
ζ	2
ζ	7. 10 %
	7. 10 %
	7. 10 %
	7. 10 %
	7. 10 %
	7. 10 %
	2
	7. 10 %
	7. 10 %
	7. 10 %
	7. 10 %
	7. 10 %
	7. 10 %
	7. 10 %
	7. 10 %
	7. 10 %
	7. 10 %
	7. 10 %
	7. 10 %
	7. 10 %
	7. 10 %
	7. 10 %
	7. 10 %
	7. 10 %
	V no stagenm X
	V no stream X/ ald
	Z Impacts on Z
	V no stagenm X
	V no stagenm X

1. No Take (continued) such reserve, provided further that such vessel is in continuous transit through the ecological reserve. (b) Fishing by any means. (c) Touching living or standing on a living or attanding on a living or dead coral formation. Sanctuary. For king mackerel is a pelagic species that is highly mobile and could		Recreation Consumptive Bounda impacts. Only a fraction of a percent of the total tourist/recreation business in Monroe County. B. Mittigating Factors, Off-setting Factors and Net Impact mitigation with no losses is a high	Recreation Non-consumptive Co Boundary Alternative II (continued) of rs, rrs, ars	Commercial Shipping nued)	Treasure Salvors
		ent cent coe actro	Non-consumptive ry Alternative II (contir	Commercial Shipping nued)	Treasure Salvors
= _		eent o	ry Alternative II (contir	nued)	
-		mpacts. Only a fraction of a percent of he total our styrecreation our six received by Monroe County. B. Mitigating Factors, Off-setting Factors and Net Impact outgation. Complete mitigation with no osses is a high			
		mpacts. Only a fraction of a percent of the total courist/recreation usiness in Monroe County. B. Mitigating Factors, Off-setting Factors and Net Impact in Substitution. Complete mitigation with no osses is a high			
_		fraction of a percent of he total courist/recreation business in Monroe County. B. Mitigating Factors, Off-setting Factors and Net Impact and Net Impact observation. Complete mitigation with no osses is a high			
	ct bbster the e not cause a's gram	he total courist/recreation business in Monroe County. B. Mitigating Factors, Off-setting Factors and Net Impact Substitution. Complete mitigation with no osses is a high			
	bster, the e not sause a's gram	ourist/recreation ousiness in Monroe County. B. Mitigating Factors, Off-setting Factors and Net Impact Substitution. Complete mitigation with no osses is a high			
	bbster, the e not cause a's gram	Dounty. B. Mitigating Factors, Off-setting Factors and Net Impact Substitution. Complete mitigation with no osses is a high			
	, the e not sause a's gram	County. B. Mitigating Factors, Off-setting Factors and Net Impact Substitution. Complete mitigation with no osses is a high			
	e not zause a's gram	B. Mitigating Factors, Off-setting Factors and Net Impact Substitution. Complete mitigation with no osses is a high			
	zause a's gram	B. Mitigating Factors, Off-setting Factors and Net Impact Substitution. Complete mitigation with no osses is a high			
	a's gram	Off-setting Factors and Net Impact Substitution. Complete mitigation with no osses is a high			
	ogram re	and Net Impact Substitution. Complete mitigation with no osses is a high			
	9	Substitution. Complete mitigation with no osses is a high			
		Substitution. Complete mitigation with no osses is a high			
		mitigation with no osses is a high			
		osses is a high			
Sanctuary. For k mackerel operation potential losses a likely to occur be king mackerel is pelagic species the highly mobile an					
mackerel operation potential losses a likely to occur be king mackerel is pelagic species the highly mobile an		probability because only			
potential losses a likely to occur be king mackerel is pelagic species th highly mobile an		a small portion of the			
likely to occur be king mackerel is pelagic species th highly mobile an		Tortugas Bank is			
king mackerel is pelagic species the highly mobile an		included in the			
pelagic species the highly mobile an		ecological reserve. All			
highly mobile an		users can substitute to			
		other sites on the			
be caught in other		southern half of			
locations. For shrimp		Tortugas Bank. Long-			
operations, losses are		term Benefits from			
not likely to occur		Replenishment Effect.			
because shrimp caught		Net result is no short			
in the proposed reserve		term losses and long-			
are such a small	t	term gains to small			
percentage of total		businesses that are			
catch. Highly likely		directly and indirectly			
that lost catch could be	be	dependent on			
made up from other		recreational			

	_	
4	_	
-	C	2
	đ	1
	7	₹
	Ξ	_
	Σ	
٠	-	٠
	Ξ	
	Σ	
	r	1
	7	₹
į,	_	,
- 7	_	
	r,	•
	ă	ŝ
	7	:
	9	2
	ď	2
	Q.	,
	c	
	Ξ	
	7	٦
	ř	í
		2
(Υ	1
-		
	_	-
•		3
	α	3
	c	
	Σ	_
ζ	1	٦
•	•	-
	_	-
	5	
	C	2
	V	2
	÷	₹
	ξ	ŝ
	ď	3
		1
	Ξ	
	۲	-
ı.	-	
-		
		٠
(×	2
ì	_	í
'		1
	a	1
	4	_
	ē	٦
	1	3
	c.	3
F		-
L		

able 28. Impacts on Small Businesses (continued)	I Businesses (continued)		Industries Impacted		
			manage ica rimbaceca		
		Recreation	Recreation		
Regulation	Commercial Fishing	Consumptive	Non-consumptive	Commercial Shipping	Treasure Salvors
(Landy of Land		Bound	Boundary Alternative II (continued)	(nued)	
. No Take (continued)					
	the potential losses are likely to occur in the short term because reef fish stocks are overfished throughout	Consumptive use in the TERSA.			
	ule Salictual y.				
	Long-term Benefits				
	from Replenishment.				
	No expected benefits to				
	king mackerel or shrimp				
	operations. For lobster				
	operations, expected net				
	benefits from				
	replenishment effect of				
	ecological reserve. For				
	reef fish operations, it is				
	not clear whether the				
	full 13 percent lost catch				
	from displacement				
	would be replaced from				
	replenishment, but the				
	costs of displacement				
	would be mitigated and				
	the losses to be less than				
	the 13 percent reduction				
	in the maximum loss				
	case.				

Table 28. Impacts on Small Businesses (continued)

			Industries Impacted		
		Recreation	Recreation		
Regulation	Commercial Fishing	Consumptive	Non-consumptive	Commercial Shipping	Treasure Salvors
		Bour	Boundary Alternative II (continued)	nued)	
Anchoring/Required					
Discharges or Deposits					
(a) Anchoring on coral.	No incremental impact	No incremental impact	One charter operation that currently operates	No impact.	No incremental impact
(b) Anchoring when	regulations already	consumptive users are	in Tortugas North		displaced by "no take"
mooring buoys or	displace all commercial	already displaced by	potentially impacted.		regulations.
uesigliateu anchoring areas are	usining.	no take regulations.	constrain number and		
available			choice of available dive		
			sites. It is unknown		
(c) Discharges or			whether this will impact		
deposits except			on future business of		
cooling water or			dive operators. Impact		
engine exhaust.			is dependent on the		
			number and distribution		
			(locations) of mooring		
			buoys (to be		
			determined). Prohibition		
			against discharges or		
			deposits will result in no		
			incremental impact.		
3. No Access					
Alternative A: Apply	No incremental impact.	No incremental impact.	No incremental impact.	No incremental impact.	No incremental impact
existing ecological	See regulations 1 and 2	See regulations 1 and 2	See regulations 1 and 2	See regulations 1 and 2	since 'no take''
reserve regulations to	above. Tortugas South	above. Tortugas South	above. Tortugas South	above. Tortugas South	regulations displace
South.	alternative.	alternative.	alternative.	alternative.	ucasure sarvaging.

Table 28. Impacts on Small Businesses (continued)

RegulationCommercial Fishing3. No Access(continued)Alternative B: Apply existing ecological reserve regulations to Tortugas North and South (as described in anchoring in and control access to TortugasNo incremental impact. See regulations 1 and 2 above. Tortugas South not in this boundary alternative.Alternative A). Prohibit anchoring in and control access to Tortugas South via permit and require call-in, call-out. Use of mooring buoys in length.			manani ka minpacka		
Z S S E E		Recreation	Recreation		
	al Fishing	Consumptive	Non-consumptive	Commercial Shipping	Treasure Salvors
		Bour	Boundary Alternative II (continued)	nued)	
,	al impact. Is 1 and 2 gas South undary	No incremental impact. See regulations 1 and 2 above. Tortugas South not in this boundary alternative.	No incremental impact. See regulations 1 and 2 above. Tortugas South not in this boundary alternative.	No impact.	No incremental impact since "no take" regulations displaces treasure salvaging.
Alternative C (Preferred): Apply existing ecological existing ecological reserve regulations to Tortugas North and South (as described in Alternative A). Prohibit anchoring in and control access to Tortugas North and South via permit and require call- in, call-out (as described in Alternative B). Use of mooring buoys by vessels 100° or less in length.	al impact nercial ady "no take"	No incremental impact because recreational consumptive users are already displaced by "no take" regulations.	Currently one charter dive operator operates in Tortugas North, while none operate in the South. Minor amount of time cost to charter operations in reporting to Sanctuary staffer to obtain permit and to notify when entering a leaving ecological reserve. None of the current operators have vessels over 100 feet in length. Time costs expected to be limited to less than 15 minutes to obtain permit and access permission per visit to the reserve.	No impact.	No incremental impact since "no take" regulations displace treasure salvaging.

Table 28. Impacts on Small Businesses (continued)

	tactor of the commence of commence of the comm		Industries Impacted		
		Recreation	Recreation		
Regulation	Commercial Fishing	Consumptive	Non-consumptive	Commercial Shipping	Treasure Salvors
		Bour	Boundary Alternative II (continued)	nued)	
3. No Access					
(continued)					
Alternative D: Apply	No incremental impact	No incremental impact	Currently one dive	No impact.	No incremental impact
existing ecological	since commercial	since recreational	operator operates in		since "no take"
reserve regulations to	fishing is already	consumptive users are	Tortugas North, none in		regulations displace
Tortugas North and	displaced by "no take"	already displaced by	Tortugas South. Minor		treasure salvaging.
Tortugas South (as	regulations.	"no take" regulations.	time costs to dive		
described in Alternative			charter operators in		
A). Prohibit anchoring			reporting to Sanctuary		
in Tortugas North and			staffer to obtain permit		
South and control			and to notify when		
accesss to Tortugas			entering and leaving		
North via permit and			ecological reserve.		
require call-in, call-out			Time cost is expected to		
(as described in			be less than 15 minutes		
Alternative B). Restrict			per operation per visit to		
access to Tortugas			the reserve.		
South to research or					
educational activities					
only. Use of mooring					
buoys by vessels 100'					
or less in length.					

Table 28. Impacts on Small Businesses (continued)

Regulation	Commercial Fishing	Recreation Consumptive	Recreation Non-consumptive	Commercial Shipping	Treasure Salvors
1. No Take		, ,	Boundary Alternative III: Preferred	erred	
(a) Possessing, moving, harvesting, removing,	A. Maximum Potential Loss	A. Maximum Potential Loss	A. Maximum Potential Loss	A. Maximum Potential Loss	A. Maximum Potential Loss
taking, damaging, disturbing breaking	64 of the 105 to 110	9 of 12 charter hoat	No losses Potential	No impact	No expected impact
cutting, spearing, or	commercial fishing	operations operating	gains to one charter boat	INO IIIIpact.	One permit for
otherwise injuring any	operations are	within the TERSA	dive operation providing	B. Mitigating Factors,	inventorying submerged
coral, marine	potentially impacted.	would be potentially	services to non-	Off-setting Factors	cultural resources in
invertebrate, fish,	Some operations are	impacted. Direct	consumptive divers.	and Net Impact	Sanctuary waters was
bottom formation,	multi-species fisheries.	business revenue would	Indirect gains to several		issued for the Tortugas
algae, seagrass or other	27 lobster, 15 shrimp,	include 26.6% for	small businesses due to	No impact.	area of the Sanctuary.
living or dead organism,	16 king mackerel, and	diving for lobsters, 20%	the multiplier impacts.		There were no
including shells, or	40 reef fish operations	for spear fishing, and	Gains from		submerged cultural
attempting any of these	potentially impacted	6.3% for fishing.	improvements in quality		resources found.
activities. However,	directly. About \$844	Across all three	of sites in terms of		
fish, invertebrates, and	thousand in harvest	recreation consumptive	diversity, number and		B. Mitigating Factors,
marine plants may be	revenue potentially lost	activities, 11.7% of	size of various sea life.		Off-setting Factors
possessed aboard a	or 12 % of the harvest	revenue would be	Improvements in quality		and Net Impact
vessel in the ecological	revenue from the	potentially impacted and	of experience leading to		
reserve provided such	TERSA. On average,	almost 16% of profits.	increase in demand for		No mitigating factors or
resources can be shown	about \$13,000 per	On average, maximum	charter boat services and		offsetting factors.
not to have been	fishing operation.	potential losses are	corresponding multiplier		Sanctuary will not issue
harvested within,	Additionally, potential	estimated to be about	impacts on other small		permits for treasure
removed from, or taken	losses to 10 fish houses	\$13,700 of lost revenue	businesses.		salvaging in the
within, the ecological	and other small	and \$5,580 of lost			ecological reserve.
reserve, as applicable,	businesses through the	profits per operation.	B. Mitigating Factors,		Since no submerged
by being stowed in a	multiplier impact.	Additional potential	Off-setting Factors		cultural resources were
cabin, locker, or similar		losses to an unknown	and Net Impact		located on Tortugas
storage area prior to		number of small firms			Bank, no expected
entering and during transit through		through the multiplier impacts. Only a fraction	No mitigating or off- setting factors. Net		impact.
			gams (see A above).		

Table 28. Impacts on Small Businesses (continued)

Treasure Salvors																													
cial Shipping	(continued)																												
tion Recreation Prive Commer Roundary Alternative III. Professed (continued)	Auernauve III: Freiefred																												
Recreation Consumptive	Poundary.	of a percent of the total tourist/recreation	business in Monroe County.		B. Mitigating Factors,	Off-setting Factors and Net Impact	•	Substitution. Complete	mitigation with no	losses is a high	probability because only	a small portion of the	Tortugas Bank is	included in the	ecological reserve. All	users can substitute to	other sites on the	southern half of	Tortugas Bank.		Long-term Benefits	from Replenishment	Effect. Net result is no	short term losses and	long-term gains to small	businesses that are	directly and indirectly	dependent on	
Commercial Fishing		B. Mitigating Factors, Off-	setting Factors and Net Impact		Relocation. For lobster	fishing operations, the potential losses are not	likely to occur because	the State of Florida's	trap reduction program	and fishermen are	knowledgeable of other	fishing locations	throughout the	Sanctuary. For king	mackerel operations,	potential losses are not	likely to occur because	king mackerel is a	pelagic species that is	highly mobile and could	be caught in other	locations. For shrimp	operations, losses are	not likely to occur	because shrimp caught	in the proposed reserve	are such a small	percentage of total	catch. Figniy likely that lost catch could be made
Regulation	1. No Take (continued)	such reserve, provided further that such vessel	is in continuous transit through the ecological	reserve.		(b) Fishing by any means.		(c) Touching living or	dead coral, including	but not limited to,	standing on a living or	dead coral formation.																	

Table 28. Impacts on Small Businesses (continued)

Treasure Salvors			
Commercial Shipping 1	continued)		
Recreation Non-consumptive	Boundary Alternative III: Preferred (continued)		
Recreation Consumptive	Boundary	recreational consumptive use in the TERSA.	
Commercial Fishing		up from other locations. For reef fish, the potential losses are likely to occur in the short term because reef fish stocks are overfished throughout the Sanctuary.	Long-term Benefits from Replenishment. No expected benefits to king mackerel or shrimp operations. For lobster operations, expected net benefits from replenishment effect of ecological reserve. For reef fish operations, it is not clear whether the full 20 percent lost catch from displacement would be replaced from replenishment, but the costs of displacement would be mitigated and the losses to be less than the 20 percent reduction in the maximum loss case.
Regulation	1. No Take (continued)		

Table 28. Impacts on Small Businesses (continued)

Treasure Salvors		No incremental impact since treasure salvaging displaced by "no take" regulations.		No incremental impact since "no take" regulations displace treasure salvaging.
Treasn		No increme since treasu displaced by regulations.		No incr since "r regulat treasur
Commercial Shipping	(continued)	No impact.		No incremental impact. See regulations 1 and 2 above.
Recreation Non-consumptive	Boundary Alternative III: Preferred (continued)	One charter operation that currently operates in Tortugas North potentially impacted. Mooring buoy use will constrain number and choice of available dive sites. It is unknown whether this will impact on future business of dive operators. Impact is dependent on the number and distribution (locations) of mooring buoys (to be determined). Prohibition against discharges or deposits results in no incremental impact.		No incremental impact. See regulations 1 and 2 above.
Recreation Consumptive	Boundary	No incremental impact since recreational consumptive users are already displaced by "no take" regulations.		No incremental impact. See regulations 1 and 2 above.
Commercial Fishing		No incremental impact since "no take" regulations already displace all commercial fishing.		No incremental impact. See regulations 1 and 2 above.
Regulation	2. No Anchoring/Required Mooring Buoy Use/No Discharges or Deposits.	(a) Anchoring on coral. (b) Anchoring when mooring buoys or designated anchoring areas are available (c) Discharges or deposits except cooling water or engine exhaust.	3. No Access	Alternative A: Apply existing ecological reserve regulations to Tortugas North and South.

		١
	•	4
	11	۳
	z	4
	d	J
	-	•
	•	-
	-	-
٠	-	-
	÷.	
	U	9
	۷.	
	ځ	
	5	
,	Š	
ζ	2	
ζ	7	
ζ	7	
ζ	2	
ζ	7	
ζ	2	
ζ		
ζ	2	•
ζ	27 20 2	•
ζ	7 20 0	•
	7 7 2	•
	7 20 01	•
	710 010	•
	712	•
	2 L C 0 1 L	•
	77 77 27 77	•
	77 77 27	•
	150 of 017 V	•
	Tracto or Vr	•
	3129010 01 VI	•
	12 12 of of other	•
	most of the	
	massife on Viv	•
	manage on Vn	•
	Threate on An	
	A transacte on Viv	
	The property X	
	X Transporte on Vit	
	A Industry of Ar	
	A hopote on X	
	A Imports on An	
	A hopote on X	

•			Industries Impacted		
		Recreation	Recreation		
Regulation	Commercial Fishing	Consumptive	Non-consumptive	Commercial Shipping	Treasure Salvors
		Boundary	Boundary Alternative III: Preferred (continued)	(continued)	
3. No Access (continued)					
Alternative B: Apply existing ecological reserve regulations to Tortugas North and South (as described in Alternative A). Prohibit anchoring in and control access to Tortugas South via permit and require call-in, call-out. Use of mooring buoys by vessels 100° or less in length.	No incremental impact. See regulations 1 and 2 above.	No incremental impact. See regulations 1 and 2 above.	No incremental impact. See regulations 1 and 2 above.	No impact.	No incremental impact since "no take" regulations displace treasure salvaging.
Alternative C (Preferred): Apply existing ecological reserve regulations to Tortugas North and South (as described in Alternative A). Prohibit anchoring in and control access to Tortugas North and South via permit and require call- in, call-out (as described in Alternative B). Use of mooring buoys by vessels 100° or less in length.	No incremental impact because commercial fishing is already displaced by "no take" regulations.	No incremental impact because recreational consumptive users are already displaced by "ho take" regulations.	Currently one charter dive operator operate in Tortugas North, while none operate in the South. Minor amount of time cost to charter operations in reporting to Sanctuary staffer to obtain permit and to notify when entering and leaving ecological reserve. permission. None of the current operators have vessels over 100 feet in length. Time costs expected to be limited to less than 15 minutes to obtain permit and access permission per visit to the reserve.	No impact.	No incremental impact since "no take" regulations displace treasure salvaging.

Table 28. Impacts on Small Businesses (continued)

			Industries Impacted		
		Recreation	Recreation		
Regulation	Commercial Fishing	Consumptive	Non-consumptive	Commercial Shipping	Treasure Salvors
		Boundary	Boundary Alternative III: Preferred (continued)	(continued)	
3. No Access					
Alternative D. Apply	No incremental impact	No incremental impact	Currently one dive	No impact	No incremental impact
existing ecological	since commercial	since recreational	operator operates in		since "no take"
reserve regulations to	fishing is already	consumptive users are	Tortugas North, none in		regulations displace
Tortugas North and	displaced by "no take"	already displaced by	Tortugas South. Minor		treasure salvaging.
Tortugas South (as	regulations.	"no take" regulations.	time costs to dive		
described in Alternative			charter operators in		
A). Prohibit anchoring			reporting to Sanctuary		
in Tortugas North and			staffer to obtain permit		
South and control			and to notify when		
accesss to Tortugas			entering and leaving		
North via permit and			ecological reserve.		
require call-in, call-out			Time cost is expected to		
(as described in			be less than 15 minutes		
Alternative B). Restrict			per operation per visit to		
access to Tortugas			the reserve.		
South to research or					
educational activities					
only. Use of mooring					
buoys by vessels 100'					
or less in length.					
4. Boundary Expansion	4. Boundary Expansion Areas: Additional Sanctuary-wide Regulations	ry-wide Regulations			
Prohibited Activities					
a. Mineral and	No impact because the	No impact because the	No impact because the	No impact because the	No impact because the
hydrocarbon	regulations only affect	regulations only affect	regulations only affect	regulations only affect	regulations only affect
•		-			

hydrocarbon firms (they

mineral and

mineral and

hydrocarbon firms (they

mineral and

mineral and hydrocarbon firms (they

hydrocarbon firms (they

development and

production.

exploration,

mineral and

are not small businesses).

are not small businesses).

are not small businesses).

are not small businesses).

hydrocarbon firms (they are not small businesses).

Table 28. Impacts on Small Businesses (continued)

			Industries Impacted		
		Recreation	Recreation		
Regulation	Commercial Fishing	Consumptive	Non-consumptive	Commercial Shipping	Treasure Salvors
		Boundary	Boundary Alternative III: Preferred (continued)	(continued)	
4. Boundary Expansion	4. Boundary Expansion Areas: Additional Sanctual	ry-wide Regulations (continued)	inued)		
Prohibited Activities					
(continued)	,	,	;	;	;
b. Removal of,	No impact because the	No impact because the	Not applicable.	Not applicable.	Not applicable.
injury to, or	commercial and	commercial and			
possession of coral	personal taking of coral	personal taking of coral			
or live rock.	and IIVe rock IS	and live rock is			
	rock aquaculture	cuitonny mogai.			
	permits will not be				
	issued and none are				
c. Alteration of,	Not applicable.	Not applicable.	Not applicable.	Not applicable.	Not applicable.
or construction on		1	1		
the seabed					
(exemptions are					
made for					
installation of nav					
aids & mooring					
buoys).					
d. Discharge or	No impact. Other	No impact. Other	No impact. Other	No impact. Other	No incremental impact
deposit of	existing regulations	existing regulations	existing regulations	existing regulations	since " no take"
materials or other	already prohibit such	already prohibit such	already prohibit such	already prohibit such	regulations displace
matter except	discharges.	discharges.	discharges.	discharges.	treasure salvaging.
cooling water or					
engine exhaust.					

4	7	4
	ă	ì
	Ē	3
	Ξ	
•	Ξ	3
	5	
	ç	?
,	٤	_
	r,	_
	đ	j
	Ų	2
	DOCODO	2
	Ž	
•	7	_
	ž	ź
1	Ý	١
_		
÷	Ξ	
	5	
	۶	
(/	2
	2	
	Ċ)
	r.	_
٠	Ť	۲
	11 12 2 TC	3
	ć	5
	2	
Þ	٢	
(×	Ó
(1
	1)
1	6	5
ĺ	σ	27
E		

			Industries Impacted		
		Recreation	Recreation		
Regulation	Commercial Fishing	Consumptive	Non-consumptive	Commercial Shipping	Treasure Salvors
		Boundary A	Boundary Alternative III: Preferred (continued)	(continued)	
4. Boundary Expansion	Areas: Additional Sanctua	4. Boundary Expansion Areas: Additional Sanctuary-wide Regulations (continued)	nued)		
Prohibited Activities					
(continued) e. Oneration of	No incremental impact	No incremental impacts	No impact expected	No impact	No incremental impact
vessels that strike	because commercial	because recreational	because dive operators		since "no take"
or injure coral or	fishing already	consumptive users	already operate in this		regulation displaces
seagrass;	displaced by "no take"	already displaced by "no	manner. No firms		treasure salvaging.
anchoring on live coral in denths	regulations.	take" regulations.	currently operate in these areas.		
less than 40';					
exceeding 4 knots					
or creating wakes					
in designated					
areas; injuring or taking birds or					
marine mammals.					
f. Conduct of	Not applicable.	No incremental impact	No impact expected	Not applicable.	Not applicable.
diving/ snorkeling		because recreational	because use of flags is		
without a dive flag		consumptive users are	already required by		
		take" regulation.	regulations. No firms		
)	currently operate in		
g. Release of	No impact because	No impact because	No impact because	No impact because	No incremental impact
exotic species.	release of exotic species	release of exotic species	release of exotic species	release of exotic species	since " no take"
	other laws and there are	other laws.	other laws.	other laws.	regulation displaces treasure salvaging.
	no known aquaculture				
	operations in the areas.				

4		_
1	Ç	,
	ā	٦.
	u	,
	_	₹
	_	•
	_	4
	-	-
٠	-	4
	+	ے
	`~	4
	~	-
	-	•
	•	,
	٠	1
v.	•	•
•	_	_
	U	כי
	ä	₹
	ď.	,
	Ü	n
	۳.	ć
	U	2
	4	>
	4	•
	_	۹
	-	۹
٠	-	◂
	71	n
	=	4
	Ξ	3
		=
r	T	٦
	_	۹
٠	_	۹
	_	4
	4	₹
		2
	۲	Ξ
	ζ	=
,	Š	=
ζ	5	2
ζ	7	2
ζ	7	1
ζ	7	101
ζ		
ζ	2	
ζ	_	
ζ	_	
	_	110
	_	10 10
	_	
	_	
	7 10 of 02	
	_	
	_	
	_	
	_	
	_	
	_	
	_	
	_	
	_	
	_	
	_	10 110 011 011
	_	10 CO
	_	7 40. HILD 20. OH OH
	_	C 40. HILD 20.0 OH OH
	_	10 48: HILDACES OIL DIE
	_	215 40: HILDACES OIL 211
	_	1010 40: HILDUCES OIL DIE
	_	401C 40: HILDUCKS OIL DIL
	_	aoic 20. Hilbacks Oil Dil
	_	1 ao 10 20. HILDae 13 OH DH
	_	1 ao 10 20. HILDaces OH DH
	_	1 apric 20. Hillpaces Oll Dil

			Industries Impacted		
		Recreation	Recreation		
Regulation	Commercial Fishing	Consumptive	Non-consumptive	Commercial Shipping	Treasure Salvors
		Boundary	Boundary Alternative III: Preferred (continued)	(continued)	
4. Boundary Expansion	Areas: Additional Sanctua	4. Boundary Expansion Areas: Additional Sanctuary-wide Regulations (continued)	inued)		
Prohibited Activities (continued)					
h. Damage or	No incremental impact	No Incremental impact	No incremental impact	No incremental impact	No incremental impact
removal of	because commercial	because recreational	expected because such	expected because such	since " no take"
markers.	fishing is already	consumptive users are	prohibitions already	prohibitions already	regulation displaces
	displaced by "no take"	already displaced by "no	exist for markers placed	exist for markers placed	treasure salvaging.
	regulations.	take regulations.	by other governmental entities and the	by other governmental entities and the	
			regulation only applies	regulation only applies	
			to Sanctuary markers. No firms currently	to Sanctuary markers.	
			operate in these areas.		
i. Movement of,	Not applicable.	Not applicable.	Not applicable.	Not applicable.	No incremental impact
to, or possession of					regulations displace
Sanctuary					treasure salvaging.
historical					
resources. i. Take or	No impact because	No impact because	Not applicable.	Not applicable.	Not applicable.
possession of	wildlife is already	wildlife is already	7.T.		JJ
protected wildlife.	protected by other	protected by other			
	applicable law.	applicable law.			
k. Possession or	No incremental impact	No incremental impact	Not applicable.	Not applicable.	Not applicable.
use of explosives	because commercial	because recreational			
or electrical	fishing is already	consumptive users are			
discharges (intent is to apply to take	displaced by 'no take'	already displaced by "ho take" remilations			
of marine species).	Centanons.	no tano regulations.			
(J					

Table 28. Impacts on Small Businesses (continued)

•			Industries Impacted		
		Recreation	Recreation		
Regulation	Commercial Fishing	Consumptive	Non-consumptive	Commercial Shipping	Treasure Salvors
		Boundary	Boundary Alternative III: Preferred (continued)	(continued)	
4. Boundary Expansion	4. Boundary Expansion Areas: Additional Sanctuary-wide Regulations (continued)	ry-wide Regulations (cont	inued)		
Prohibited Activities					
(continued)					
l. Harvest or	No incremental impact	No incremental impact	Not applicable.	Not applicable.	Not applicable.
possession of	because commercial	because recreational			
marine life species	fishing is already	consumptive users are			
(effect is to extend	displaced by "no take"	already displaced by			
current State law	regulations. Currently	"no take" regulations.			
into Federal	there are no marine life				
waters).	collectors operating in				
	these areas.				
m. Interference	No incremental impact	No incremental impact	No impact expected	No impact expected	No incremental impact
with law	because commercial	because recreational	because this provision is	because this provision is	since " no take"
enforcement.	fishing is already	consumptive users are	consistent with existing	consistent with existing	regulations displace
	displaced by "no take"	already displaced by	laws providing for	laws providing for	treasure salvaging.
	regulations.	"no take" regulations.	penalties for interfering	penalties for interfering	
			with law enforcement.	with law enforcement.	
			No firms currently		
			operate in these areas.		

	•	4
	U	7
	-	d
	а	2
	-	_
	•	4
	+	-
٠	-	-
		_
	•	u
	-	7
7	7	_
ζ	7	2
ζ	7	2
ζ	7	2
ζ	2	
ζ	7	
ζ	2	
ζ	5	
7	`	
ζ	`	
(Ü	2
	Ü	
	Ü	
	Ü	
	`	
	Ü	
	Ü	
	Ü	3
	Ü	
	Ü	
	Ü	
	Ü	
	Ü	
	Ü	
	Ü	
	Ü	
	Ü	
	Ü	
	Ü	
	Ü	20. HIDGCES OH 51
	Ü	40. HILDUCES OIL 21
	Ü	20. HILDUCES OIL 21
	Ü	C 40. HILDACES OIL 21
	Ü	10 40 HILDACES OH 21
	D JX Innacte	10 40. HILDACES OIL 21
	Ü	OIC 70: HILDUCKS OIL 21
	A muscle	UC 70. HILDUCES OH 21
	D JX Innacte	1015 40: HILDUANS
	A muscle	active 40. Hillipaces off of
	A muscle	action and a second of
	A muscle	1 a C 1 C 2 C 1 I I I C 2 C 1 C 1
	A muscle	1 a DIC 20. HILDacus OII DI
	A muscle	1 a DIC 20. HILDacus OII DI

taking, damaging, taking, damaging, taking, damaging, taking, damaging, cutting, spearing, or cooral, marine prinvertebrate, fish, bottom formation, malgae, seagrass or other 2 living or dead organism, 10 including shells, or attempting any of these pactivities. However, diffish, invertebrates, and marine plants may be repossessed aboard a or	A. Maximum Potential Loss 65 of the 105 to 110 commercial fishing operations are potentially impacted. Some operations are multi-species fisheries. 27 lobster, 14 shrimp, 16 king mackerel, and 42 reef fish operations potentially impacted directly. About \$1.12 million in harvest revenue potentially lost or 16.45 % of the	A. Maximum Potential Loss 10 of 12 charter boat operations operating within the TERSA would be potentially impacted. Direct business revenue would include 73.3% for diving for lobsters, 59% for spear fishing, and 10.5% for fishing. Across all three recreation consumptive activities, 28.7% of revenue would be	A. Maximum Potential Loss No losses. Potential gains to one charter boat dive operation providing services to non- consumptive divers. Indirect gains to several small businesses due to the multiplier impacts. Gains from improvements in quality of sites in terms of diversity, number and size of various sea life. Improvements in quality	A. Maximum Potential Loss No impact. B. Mitigating Factors, Off-setting Factors and Net Impact No impact.	A. Maximum Potential Loss No expected impact. One permit for inventorying submerged cultural resources in Sanctuary waters was issued for the Tortugas area of the Sanctuary. There were no submerged cultural resources found. Currently, it is unknown whether there are any submerged cultural resources found.
arves ne TE verag er fis dditi ssses ad otl usine nultip	harvest revenue from the TERSA. On average, about \$17,300 per fishing operation. Additionally, potential losses to 10 fish houses and other small businesses through the multiplier impact.	potentially impacted and almost 41% of profits. On average, maximum potential losses are estimated to be about \$37,380 of lost revenue and \$14,500 of lost profits per operation. Additional potential losses to an unknown number of small firms through the multiplier impacts. Only a fraction	of experience leading to increase in demand for charter boat services and corresponding multiplier impacts on other small businesses. B. Mitigating Factors, Off-setting Factors and Net Impact No mitigating or offsetting factors.		Hump, located in Tortugas South. B. Mitigating Factors, Off-setting Factors and Net Impact No mitigating factors or offsetting factors. Sanctuary will not issue permits for treasure salvaging in the ecological reserve.

Table 28. Impacts on Small Businesses (continued)

radio 20. mipaees on ome	radic 20: Impacts on Small Dashiesses (Continued)		Industries Impacted		
		Recreation	Recreation		
Regulation	Commercial Fishing	Consumptive	Non-consumptive	Commercial Shipping	Treasure Salvors
1. No Take (continued)		Bound	Boundary Alternative IV (continued)	inued)	
such reserve, provided	B. Mitigating Factors,	of a percent of the total			Since no submerged
further that such vessel	Off-setting Factors	tourist/recreation			cultural resources were
is in continuous transit	and Net Impact	business in Monroe			located on Tortugas
through the ecological		County.			Bank, no expected
reserve.	Relocation. For lobster				impact.
	fishing operations, the	B. Mitigating Factors,			
(b) Fishing by any	potential losses are not	Off-setting Factors			
means.	likely to occur because	and Net Impact			
	ule State of Florida's	Contrational on Trades this			
(c) I ouching living or	trap reduction program	Substitution. Under this			
dead coral, including	and fishermen are	diving for lobeters and			
but not limited to,	knowledgeable of other	470% of spearfishing would			
standing on a living or	fishing locations	be displaced. The			
dead coral formation.	throughout the	potential for substituting to			
	Sanctuary. For king	alternative sites is greatly			
	mackerel operations,	reduced compared with			
	potential losses are not	Alternatives II and III.			
	likely to occur because	The reason is that under			
	king mackerel is a	this alternative all of the			
	pelagic species that is	Tortugas Bank falls within			
	highly mobile and could	this boundary alternative.			
	be caught in other	Some substitution is			
	locations. For shrimp	possible, but the			
	operations, losses are	effects rises considerably			
	not likely to occur	for diving for lobsters and			
	because shrimp caught	spearfishing. For fishing,			
	in the proposed reserve	substitution mitigating all			
	are such a small	the losses is still highly			
	percentage of total				

Table 28. Impacts on Small Businesses (continued)

Treasure Salvors		
Commercial Shipping	tinued)	
Recreation Non-consumptive	Boundary Alternative IV (continued)	
Recreation Consumptive	Bou	probable since only opercent of fishing activity would be displaced. This represents a relatively low amount of activity and given the wide distribution of this activity in the study area, crowding effects are still a low probability. Long-term Benefits from Replenishment Effect. For diving for lobsters and spearfishing, it is not clear whether there would be significant benefits offisite given that most of this activity currently takes place on the Tortugas Bank and none of the Bank is available for these activities. Not much is known about other areas that might benefit from the replenishment effect and where users could relocate to reap these benefits.
Commercial Fishing		catch. Highly likely that lost catch could be made up from other locations. For reef fish, the potential losses are likely to occur in the short term because reef fish stocks are overfished throughout the Sanctuary. Long-term Benefits from Replenishment. No expected benefits to king mackerel or shrimp operations. For lobster operations, expected net benefits from replenishment effect of ecological reserve. For reef fish operations, it is not clear whether the full 28 percent lost catch from displacement would be replaced from replenishment, but the
Regulation	I. No Take (continued)	

Treasure Salvors		
Commercial Shipping	tinued)	
Recreation Non-consumptive	Boundary Alternative IV (continued)	
Recreation Consumptive	Bour	Whether the activities displaced could find alternative sites where both quantity and quality of activity could be maintained or enhanced seems less likely given the extent of displacement. For fishing, the small amount of displacement relative to the entire area plus the wide distribution of fishing activity still makes it highly likely that long-term benefits of replenishment will more than offset the potential losses from displacement with net benefits to this group. Net result is short term losses and low likelihood of long-term gains to small businesses that are directly and indirectly dependent on recreational consumptive use in the TERSA. For fishing, small amount of displacement not likely to result in short term losses and likely long-term gains.
Commercial Fishing		costs of displacement would be mitigated and the losses to be less than the 28 percent reduction in the maximum loss case.
Regulation	I. No Take (continued)	

Table 28. Impacts on Small Businesses (continued)

Treasure Salvors		No incremental impact since treasure salvaging displaced by "no take" regulations.		No incremental impact since "no take" regulations displace treasure salvaging.
Commercial Shipping	inued)	No impact.		No incremental impact. See regulations 1 and 2 above.
Recreation Non-consumptive	Boundary Alternative IV (continued)	One charter operation that currently operates in Tortugas North potentially impacted. Mooring buoy use will constrain number and choice of available dive sites. It is unknown whether this will impact on future business of dive operators. Impact is dependent on the number and distribution (locations) of mooring buoys (to be determined). Prohibition on discharges or deposits results in no incremental impact.		No incremental impact. See regulations 1 and 2 above.
Recreation Consumptive	Bour	No incremental impact since recreational consumptive users are already displaced by "no take" regulations.		No incremental impact. See regulations 1 and 2 above.
Commercial Fishing		No incremental impact since "no take" regulations already displaces all commercial fishing.		No incremental impact. See regulations 1 and 2 above.
Regulation	2. No Anchoring/Required Mooring Buoy Use/No Discharges or Deposits	 (a) Anchoring on coral. (b) Anchoring when mooring buoys or designated anchoring areas are available (c) Discharges or deposits except cooling water or engine exhaust. 	3. No Access	Alternative A: Apply existing ecological reserve regulations to Tortugas North and South.

(continued)
Businesses
Small
mpacts on
le 28. I
Tab

•			Industries Impacted		
		Recreation	Recreation		
Regulation	Commercial Fishing	Consumptive	Non-consumptive	Commercial Shipping	Treasure Salvors
		Boun	Boundary Alternative IV (continued)	nued)	
3. No Access (continued)					
Alternative B: Apply existing ecological reserve regulations to Tortugas North and South (as described in Alternative A). Prohibit anchoring in and control access to Tortugas South via permit and require call-in, call-out. Use of mooring buoys by vessels 100° or less in length.	No incremental impact. See regulations 1 and 2 above.	No incremental impact. See regulations 1 and 2 above.	No incremental impact. See regulations 1 and 2 above.	No impact.	No incremental impact since "no take" regulations displaces treasure salvaging.
Alternative C (Preferred): Apply existing ecological reserve regulations to Tortugas North and South (as described in Alternative A). Prohibit anchoring in and control access to Tortugas North and South via permit and require call- in, call-out (as described in Alternative B). Use of mooring buoys by vessels 100° or less in length.	No incremental impact because commercial fishing is already displaced by "no take" regulations.	No incremental impact because recreational consumptive users are already displaced by "ho take" regulations.	Currently one charter dive operator operates in Tortugas North, while none operate in the South. Minor amount of time cost to charter operations in reporting to Sanctuary staffer to obtain permit and to notify when entering and leaving ecological reserve The current operator does not have vessels over 100 feet in length. Time costs expected to be limited to less than 15 minutes to obtain permit and access permission per visit to the reserve.	No impact.	No incremental impact since "no take" regulations displace treasure salvaging.

Table 28. Impacts on Small Businesses (continued)

			Industries Impacted		
		Recreation	Recreation		
Regulation	Commercial Fishing	Consumptive	Non-consumptive	Commercial Shipping	Treasure Salvors
		Boun	Boundary Alternative IV (continued)	nued)	
3. No Access (continued)					
Alternotive D. Amely	M. in Susan Later San	Months in the contract of the	Commonthy and dive	Mo immont	Me in constant later of the
Alternative D: Apply existing ecological	No incremental impact since commercial	No incremental impact since recreational	Currently one dive operator operator	No impact.	No incremental impact since "no take"
reserve regulations to	fishing is already	consumptive users are	Tortugas North, none in		regulations displace
Tortugas North and	displaced by "no take"	already displaced by	Tortugas South. Minor		treasure salvaging.
Tortugas South (as	regulations.	"no take" regulations.	time costs to the dive		
described in Alternative			charter operator in		
A). Prohibit anchoring			reporting to Sanctuary		
in Tortugas North and			staffer to obtain permit		
South and control			and to notify when		
accesss to Tortugas			entering and leaving		
North via permit and			ecoligcal reserve Time		
require call-in, call-out			cost is expected to be		
(as described in			less than 15 minutes per		
Alternative B). Restrict			operation per visit to the		
access to Tortugas			reserve.		
South to research or					
educational activities					
only. Use of mooring					
buoys by vessels 100'					
or less in length.					
4. Boundary Expansion	4. Boundary Expansion Areas: Additional Sanctua	ry-wide Regulations			
Prohibited Activities					
a. Mineral and	No impact because the	No impact because the	No impact because the	No impact because the	No impact because the
hydrocarbon	regulations only affect	regulations only affect	regulations only affect	regulations only affect	regulations only affect
exploration,	mineral and	mineral and	mineral and	mineral and	mineral and
development and	hydrocarbon firms (they	hydrocarbon firms (they	hydrocarbon firms (they	hydrocarbon firms (they	hydrocarbon firms (they
production.	are not small	are not small	are not small	are not small	are not small
	Odsiliesses).	ousmesses).	Ousmesses).	Ousinesses).	ousinesses).

Table 28. Impacts on Small Businesses (continued)

			Industries Impacted		
		Recreation	Recreation		
Regulation	Commercial Fishing	Consumptive	Non-consumptive	Commercial Shipping	Treasure Salvors
		Boun	Boundary Alternative IV (continued)	tinued)	
4. Boundary Expansion	4. Boundary Expansion Areas: Additional Sanctual	ry-wide Regulations (continued)	inued)		
Prohibited Activities					
(continued)					
b. Kemoval ot,	No impact because the	No impact because the	Not applicable.	Not applicable.	Not applicable.
injury to, or	commercial and	commercial and			
possession of coral	personal taking of coral	personal taking of coral			
or live rock.	and live rock is	and live rock is			
	currently illegal. Live	currently illegal.			
	rock aquaculture				
	permits will not be				
	issued and none are				
	currently in existence.				
c. Alteration of,	Not applicable.	Not applicable.	Not applicable.	Not applicable.	Not applicable.
or construction on					
the seabed					
(exemptions are					
made for					
installation of nav					
aids & mooring					
buoys).					
d. Discharge or	No impact. Other	No impact. Other	No impact. Other	No impact. Other	No incremental impact
deposit of	existing regulations	existing regulations	existing regulations	existing regulations	since " no take"
materials or other	already prohibit such	already prohibit such	already prohibit such	already prohibit such	regulations displace
matter except	discharges.	discharges.	discharges.	discharges.	treasure salvaging.
cooling water or					
engine exhaust.					

_
(pai
ontine
ပ
usinesses
М
=
Sma
on
npacts
1
58
Table

			Industries Impacted		
		Recreation	Recreation		
Regulation	Commercial Fishing	Consumptive	Non-consumptive	Commercial Shipping	Treasure Salvors
,		Boun	Boundary Alternative IV (continued)	inued)	
4. Boundary Expansion	4. Boundary Expansion Areas: Additional Sanctuary-wide Regulations (continued)	rry-wide Regulations (conti	nued)		
Prohibited Activities (continued)					
e. Operation of	No incremental impact	No incremental impacts	No impact expected	No impact.	No incremental impact
vessels that strike	because commercial	because recreational	because dive operators		since " no take"
or injure coral or	fishing already	consumptive users	already operate in this		regulations displace
seagrass;	displaced by "no take"	already displaced by "no	manner. No firms		treasure salvaging.
anchoring on live	regulations.	take" regulations.	currently operate in		
coral in depths			these areas.		
less than 40';					
exceeding 4 knots					
or creating wakes					
in designated					
areas; injuring or					
taking birds or					
marine mammals.					
f. Conduct of	Not applicable.	No incremental impact	No impact expected	Not applicable.	Not applicable.
diving/ snorkeling		because recreational	because use of flags is		
without a dive		consumptive users are	already required by		
flag.		already displaced by "no	other Federal and State		
		take" regulations.	regulations. No firms currently operate in		
Dologo of	No immed booms	Mo immost bossings	these areas.	Mo immost bosons	Months Introduced in
g. Nelease 01 exofic species.	release of exotic species	release of exotic species	release of exotic species	release of exotic species	since " no take"
	is already prohibited by	is already prohibited by	is already prohibited by	is already prohibited by	regulations displace
	other laws and there are	other laws.	other laws.	other laws.	treasure salvaging.
	no known aquaculture				
	operations in the areas.				

Table 28. Impacts on Small Businesses (continued)

			Industries Impacted		
		Recreation	Recreation		
Regulation	Commercial Fishing	Consumptive	Non-consumptive	Commercial Shipping	Treasure Salvors
		Bour	Boundary Alternative IV (continued)	nued)	
4. Boundary Expansion	Areas: Additional Sanctua	4. Boundary Expansion Areas: Additional Sanctuary-wide Regulations (continued)	inued)		
Prohibited Activities (continued)					
h. Damage or	No incremental impact	No Incremental impact	No incremental impact	No incremental impact	No incremental impact
removal of	because commercial	because recreational	expected because such	expected because such	since " no take"
markers.	fishing is already	consumptive users are	prohibitions already	prohibitions already	regulations displace
	displaced by "no take" regulations.	already displaced by "no take" regulations.	exist for markers placed by other governmental	exist for markers placed by other governmental	treasure salvagıng.
	0	0	entities and the	entities and the	
			regulation only applies	regulation only applies	
			to Sanctuary markers. No firms currently	to Sanctuary markers.	
			operate in these areas.		
i. Movement of,	Not applicable.	Not applicable.	Not applicable.	Not applicable.	No incremental impact
removal of, injury					since " no take"
to, or possession of					regulations displace
Sanctuary historical					treasure salvaging.
resources.					
j. Take of	No impact because	No impact because	Not applicable.	Not applicable.	Not applicable.
possession of	wildlife is already	wildlife is already			
protected wildlife.	protected by other	protected by other			
J. Doctor	applicable law.	applicable law.	Mot see Hook lo	Mot ossilicatela	Mot one lines
K. POSSESSION OF use of explosives	No incremental impact	No incremental impact	not applicable.	not applicable.	not applicable.
or electrical	fishing is already	consumptive users are			
discharges (intent	displaced by "no take"	already displaced by			
is to apply to take	regulations.	"no take" regulations.			
or marine species).					

Table 28. Impacts on Small Businesses (continued)

			Industries Impacted		
•		Recreation	Recreation		
Regulation	Commercial Fishing	Consumptive	Non-consumptive	Commercial Shipping	Treasure Salvors
		Bour	Boundary Alternative IV (continued)	nued)	
4. Boundary Expansion	Areas: Additional Sanctua	4. Boundary Expansion Areas: Additional Sanctuary-wide Regulations (continued)	inued)		
Prohibited Activities					
(continued)					
l. Harvest or	No incremental impact	No incremental impact	Not applicable.	Not applicable.	Not applicable.
possession of	because commercial	because recreational			
marine life species	fishing is already	consumptive users are			
(effect is to extend	displaced by "no take"	already displaced by			
current State law	regulations. Currently	"no take" regulations.			
into Federal	there are no marine life				
waters).	collectors operating in				
	these areas.				
m. Interference	No incremental impact	No incremental impact	No impact expected	No impact expected	No incremental impact
with law	because commercial	because recreational	because this provision is	because this provision is	since " no take"
enforcement.	fishing is already	consumptive users are	consistent with existing	consistent with existing	regulations displace
	displaced by "no take"	already displaced by	laws providing for	laws providing for	treasure salvaging.
	regulations.	"no take" regulations.	penalties for interfering	penalties for interfering	
			with law enforcement.	with law enforcement.	
			No firms currently		
			operate in these areas.		

4	_	
•	C	J
	ñ	i
	7	4
	Ξ	٥
	_	٠
	Ξ	
٠.	Ξ	3
	Έ	-
	۲	-
	\sim	2
	7	ί,
į,	0	,
`	_	-
		_
	ž	4
	Q.	J
	Ū	2
	Ü	ń
	ã	í
	4	4
	2	
•	=	-
	7	-
	ř	í
	-	_
1	~	٦
۲	_	٠
:	_	7
	ā	÷
	2	4
	3	-
	7	-
7	-/	٦
٠	•	-
	,	_
	2	
	2	
	5	
	2	1
	100	3
	of c of c	3
	of on	
	orte on	
	no street	
	ŝ	
	ŝ	
	mnacte on	
	ŝ	
	ŝ	
	ŝ	
	ŝ	
	ŝ	
	ŝ	1000000
	ŝ	2 40. HILDGCB OIL
	ŝ	IC 40: HILDACES OIL
	ŝ	10 CO. HILLDROW
	ŝ	OIC 40: HILDACES OIL
	ŝ	able 20. Hillipaces off
	ŝ	table 20. Hillbacks off
	ŝ	1 april 20. 1111 paces off
	ŝ	1 a C 1 a C

Regulation	Commercial Fishing	Recreation Consumptive	Recreation Non-consumptive	Commercial Shipping	Treasure Salvors
1. No Take			Doubleally Alternative v		
(a) Possessing, moving, harvesting, removing,	A. Maximum Potential Loss	A. Maximum Potential Loss	A. Maximum Potential Loss	A. Maximum Potential Loss	A. Maximum Potential Loss
taking, damaging,					
disturbing, breaking,	65 of the 105 to 110	11 of 12 charter boat	No losses. Potential	No impact.	No expected impact.
cutting, spearing, or	commercial fishing	operations operating	gains to one charter boat		One permit for
otherwise injuring any	operations are	within the TERSA	dive operation providing	B. Mitigating Factors,	inventorying submerged
coral, marine	potentially impacted.	would be potentially	services to non-	Off-setting Factors	cultural resources in
invertebrate, fish,	Some operations are	impacted. Direct	consumptive divers.	and Net Impact	Sanctuary waters was
bottom formation,	multi-species fisheries.	business revenue would	Indirect gains to several		issued for the Tortugas
algae, seagrass or other	27 lobster, 14 shrimp,	include 86.66% for	small businesses due to	No impact.	area of the Sanctuary.
living or dead organism,	16 king mackerel, and	diving for lobsters, 69%	the multiplier impacts.		There were no
including shells, or	42 reef fish operations	for spear fishing, and	Gains from		submerged cultural
attempting any of these	potentially impacted	12.88% for fishing.	improvements in quality		resources found.
activities. However,	directly. About \$1.22	Across all three	of sites in terms of		Currently, it is unknown
fish, invertebrates, and	million in harvest	recreation consumptive	diversity, number and		whether there are any
marine plants may be	revenue potentially lost	activities, 34% of	size of various sea life.		submerged cultural
possessed aboard a	or 17.9 % of the harvest	revenue would be	Improvements in quality		resources on Riley's
vessel in the ecological	revenue from the	potentially impacted and	of experience leading to		Hump, located in
reserve provided such	TERSA. On average,	about 48% of profits.	increase in demand for		Tortugas South.
resources can be shown	about \$18,843 per	On average, maximum	charter boat services and		
not to have been	fishing operation.	potential losses are	corresponding multiplier		B. Mitigating Factors,
harvested within,	Additionally, potential	estimated to be about	impacts on other small		Off-setting Factors
removed from, or taken	losses to 10 fish houses	\$40,248 of lost revenue	businesses.		and Net Impact
within, the ecological	and other small	and \$15,668 of lost			
reserve, as applicable,	businesses through the	profits per operation.	B. Mitigating Factors,		No mitigating factors or
by being stowed in a	multiplier impact.	Additional potential	Off-setting Factors		offsetting factors.
cabin, locker, or similar		losses to an unknown	and Net Impact		Sanctuary will not issue
storage area prior to		number of small firms			permits for treasure
entering and during transit through		through the multiplier impacts. Only a fraction	No mitigating or offsetting factors. Net		salvaging in the ecological reserve.
			gains (see A above).		

Table 28. Impacts on Small Businesses (continued)

	Treasure Salvors		Since no submerged cultural resources were located on Tortugas Bank, no expected impact.
	Commercial Shipping	inued)	
Industries Impacted	Recreation Non-consumptive	Boundary Alternative V (continued)	
	Recreation Consumptive	, ,	of a percent of the total tourist/recreation business in Monroe County. B. Mitigating Factors, Off-setting Factors and Net Impact Substitution. This alternative displaces 87% of the diving for lobsters and 85% of the spearfishing. Substitution possibilities for these activities are extremely low given that this alternative eliminates access to the Tortugas Bank. Losses close to the maximum potential are more likely for these two activities. For fishing, mitigating all the losses through substitution is still highly probable since only 8% of the fishing activity would be displaced. This represents a low amount of activity and given the wide distribution of fishing activity throughout the study area, crowding effects are still a low probability.
	Commercial Fishing		B. Mitigating Factors, Off-setting Factors and Net Impact Crowding and Relocation. For lobster fishing operations, there is some potential for crowding costs. However, the potential losses are not likely Ito occur because the State of Florida's trap reduction program and fishermen are knowledgeable of other fishing locations throughout the Sanctuary. For king mackerel operations, potential losses are not likely to occur because king mackerel is a pelagic species that is highly mobile and could be caught in other locations. For shrimp operations, losses are
Table 20. Impacts on Small Businesses (communed)	Regulation	1. No Take (continued)	such reserve, provided further that such vessel is in continuous transit through the ecological reserve. (b) Fishing by any means. (c) Touching living or dead coral, including but not limited to, standing on a living or dead coral formation.

4	7	4
	ď	i
	Ē	3
	۲	=
•	Ξ	3
	ξ	
	ç	
`	۲	_
	u	0
	ā	j
	2	ה ה
	ă	í
	2	
•	5	7
	ž	Ĵ
(Υ	١
_		
٠	_	
	ĉ	4
	2	
ζ	/)
	2	
	Ċ)
	u	0
٠	÷	7
	Č	ŝ
	ć	5
	3	
×	+	
9	×	Ś
(_	1
	1	2
-	ć	5
		3
	α	3
E	c	3

ilvors		
Treasure Salvors		
Commercial Shipping	inued)	
Recreation Non-consumptive	Boundary Alternative V (continued)	
Recreation Consumptive	Bou	Long-term Benefits from Replenishment Effect. Although four of the five spawning sites identified in the western portion of the TERSA are within this boundary alternative, the displacement from the entire Tortugas Bank makes it highly unlikely that those diving for lobsters or spearfishing will benefit and will most likely suffer losses close to the maximum potential. For fishing, the stock effects or replenishment effect could be substantial. Whether the benefits would be large enough to offset displacement cannot be determined. But given the past experience with reserves, it is still somewhat likely that long-term benefits would offset
Commercial Fishing		not likely to occur because shrimp caught in the proposed reserve are such a small percentage of total catch. Highly likely that lost catch could be made up from other locations. For reef fish, the potential losses are likely to occur in the short term because reef fish stocks are overfished throughout the Sanctuary. Long-term Benefits from Replenishment. No expected benefits to king mackerel or shrimp operations. For lobster operations, expected net benefits from replenishment effect of
Regulation	1. No Take (continued)	

Table 28. Impacts on Small Businesses (continued)

Recreation Non-consumptive Commercial Shipping Treasure Salvors	Boundary Alternative V (continued)	
Recreation Consumptive	Bound	displacement costs yielding net benefits to fishing. Net result is short term losses and long-term losses to small businesses that are directly and indirectly dependent on recreational diving for lobsters and spearfishing in the TERSA. Possibility of small short term losses to fishing, but long-term gains from replenishment effect.
Commercial Fishing		ecological reserve. For reef fish operations, it is not clear whether the full 29 percent lost catch from displacement would be replaced from replenishment, but the costs of displacement would be mitigated and the losses to be less than the 29 percent reduction in the maximum loss case.
Regulation	1. No Take (continued)	

Table 28. Impacts on Small Businesses (continued)

Treasure Salvors		No incremental impact since treasure salvaging displaced by "no take" regulations.		No incremental impact since "no take" regulations displace treasure salvaging.
Commercial Shipping	nued)	No impact.		No incremental impact. See regulations 1 and 2 above.
Recreation Non-consumptive	Boundary Alternative V (continued)	One charter operation currently operating in Tortugas North potentially impacted. Mooring buoy use will constrain number and choice of available dive sites. It is unknown whether this will impact on future business of dive operators. Impact is dependent on the number and distribution (locations) of mooring buoys (to be determined). Prohibition against discharges or deposits results in no incremental impact.		No incremental impact. See regulations 1 and 2 above.
Recreation Consumptive	Bour	No incremental impact since recreational consumptive users are already displaced by "no take" regulations.		No incremental impact. See regulations 1 and 2 above.
Commercial Fishing		No incremental impact since "no take" regulations already displace all commercial fishing.		No incremental impact. See regulations 1 and 2 above.
Regulation	2. No Anchoring/Required Mooring Buoy Use/No Discharges or Deposits	(a) Anchoring on coral. (b) Anchoring when mooring buoys or designated anchoring areas are available (c) Discharges or deposits except cooling water or engine exhaust.	3. No Access	Alternative A: Apply existing ecological reserve regulations to Tortugas North and South.

Table 28. Impacts on Small Businesses (continued)

•			Industries Impacted		
		Recreation	Recreation		
Regulation	Commercial Fishing	Consumptive	Non-consumptive	Commercial Shipping	Treasure Salvors
		Boun	Boundary Alternative V (continued)	nued)	
3. No Access (continued)					
Alternative B: Apply existing ecological reserve regulations to Tortugas North and South (as described in Alternative A). Prohibit anchoring in and control access to Tortugas South via permit and require call-in, call-out. Use of mooring buoys by vessels 100° or less in length.	No incremental impact. See regulations 1 and 2 above.	No incremental impact. See regulations 1 and 2 above.	No incremental impact. See regulations 1 and 2 above.	No impact.	No incremental impact since "no take" regulations displace treasure salvaging.
Alternative C (Preferred): Apply existing ecological reserve regulations to Tortugas North and South (as described in Alternative A). Prohibit anchoring in and control access to Tortugas North and South via permit and require call- in, call-out (as described in Alternative B). Use of mooring buoys by vessels 100° or less in length.	No incremental impact because commercial fishing is already displaced by "no take" regulations.	No incremental impact because recreational consumptive users are already displaced by "no take" regulations.	Currently one charter dive operator operates in Tortugas North, while none operate in the South. Minor amount of time cost to charter operations in reporting to Sanctuary staffer to obtain permit and to notify when entering and leaving ecological reserve. The current operator does not have vessels over 100 feet in length. Time costs expected to be limited to less than 15 minutes to obtain permit and access permission per reserve.	No impact.	No incremental impact since "no take" regulations displace treasure salvaging.

Table 28. Impacts on Small Businesses (continued)

ted		ive Commercial Shipping Treasure Salvors	(continued)		No impact. No incremental impact since "no take" regulation displaces inor treasure salvaging. Any regulation displaces treasure salvaging. By sed to ed to since "no take" regulation displaces treasure salvaging.		the No impact because the No impact because the regulations only affect regulations only affect mineral and mineral and they hydrocarbon firms (they hydrocarbon firms (they
Industries Impacted	Recreation	Non-consumptive	Boundary Alternative V (continued)		Currently one dive operator operates in Tortugas North, none in Tortugas South. Minor time costs to the dive charter operator in reporting to Sanctuary staffer to obtain permit and to notify when entering and leaving ecological reserve. Time cost is expected to be less than 15 minutes per operation per visit to the reserve.		No impact because the regulations only affect mineral and hydrocarbon firms (they
	Recreation	Consumptive	Bo		No incremental impact since recreational consumptive users are already displaced by "no take" regulations.	ary-wide Regulations	No impact because the regulations only affect mineral and hydrocarbon firms (they
		Commercial Fishing			No incremental impact since commercial fishing is already displaced by "no take" regulations.	4. Boundary Expansion Areas: Additional Sanctuary-wide Regulations Prohibited Activities	No impact because the regulations only affect mineral and hydrocarbon firms (they
racie 20. impacts on omain desinesses (commune)	-	Regulation		3. No Access (continued)	Alternative D: Apply existing ecological reserve regulations to Tortugas North and Tortugas South (as described in Alternative A). Prohibit anchoring in Tortugas North and sccess to Tortugas North and access to Tortugas North via permit and require call-in, call-out (as described in Alternative B). Restrict access to Tortugas South to research or educational activities only. Use of mooring buoys by vessels 100° or less in length.	4. Boundary Expansion / Prohibited Activities	a. Mineral and hydrocarbon exploration, development and

Table 28. Impacts on Small Businesses (continued)

			Industries Impacted		
		Recreation	Recreation		
Regulation	Commercial Fishing	Consumptive	Non-consumptive	Commercial Shipping	Treasure Salvors
		Bour	Boundary Alternative V (continued)	inued)	
4. Boundary Expansion	4. Boundary Expansion Areas: Additional Sanctua	ry-wide Regulations (continued)	nued)		
Prohibited Activities (continued)					
b. Removal of,	No impact because the	No impact because the	Not applicable.	Not applicable.	Not applicable.
injury to, or	commercial and	commercial and			
possession of coral	personal taking of coral	personal taking of coral			
or live rock.	and live rock is	and live rock is			
	currently illegal. Live	currently illegal.			
	permits will not be				
	issued and none are				
•	currently in existence.		11 .1		
c. Alteration of,	Not applicable.	not applicable.	Not applicable.	not applicable.	not applicable.
or construction on					
the seabed					
(exemptions are					
made for					
installation of nav					
aids & mooring					
buoys).					
d. Discharge or	No impact. Other	No impact. Other	No impact. Other	No impact. Other	No incremental impact
deposit of	existing regulations	existing regulations	existing regulations	existing regulations	since " no take"
materials or other	already prohibit such	already prohibit such	already prohibit such	already prohibit such	regulations displace
matter except	discharges.	discharges.	discharges.	discharges.	treasure salvaging.
cooling water or					
engine exhaust.					

4	7	
	۲	
	9	4
	Ξ	2
	۲	
•	Ξ	3
	2	
	Ċ	5
	ē.	i
'	_	_
	7	,
	ă.	í
	U	5
	V)
	1)
	ς	
•	7	_
	~	į
	5	
£	1	4
٠	Ξ	3
	2	2
	۲	
ζ	7	
•	•	4
	5	
		_
	Ÿ	3
	3	ì
	maste	3
	ĉ	5
	7	-
	₽	
۲	-	
		٠
C	X	2
($\overline{}$	1
	a)
	4	
	C)
	σ	3
E	_	
٠		

			Industries Impacted		
		Recreation	Recreation		
Regulation	Commercial Fishing	Consumptive	Non-consumptive	Commercial Shipping	Treasure Salvors
		Bour	Boundary Alternative V (continued)	nued)	
4. Boundary Expansion	Areas: Additional Sanctua	4. Boundary Expansion Areas: Additional Sanctuary-wide Regulations (continued)	nued)		
Prohibited Activities (continued)					
e. Operation of	No incremental impact	No incremental impacts	No impact expected	No impact.	No incremental impact
vessels that strike	because commercial	because recreational	because dive operators		since " no take"
or injure coral or	fishing already	consumptive users	already operate in this		regulations displace
seagrass;	displaced by 'no take'	already displaced by "no	manner. No firms		treasure salvaging.
coral in denths	regulations.	tane regulations.	these areas		
less than 40';					
exceeding 4 knots					
or creating wakes					
in designated					
areas; injuring or					
taking birds or					
marine mammals.					
f. Conduct of	Not applicable.	No incremental impact	No impact expected	Not applicable.	Not applicable.
diving/ snorkeling		because recreational	because use of flags is		
without a dive		consumptive users are	already required by		
flag.		already displaced by "no	other Federal and State		
		take" regulations.	regulations. No firms		
			currently operate in these areas		
g. Release of	No impact because	No impact because	No impact because	No impact because	No incremental impact
exotic species.	release of exotic species	release of exotic species	release of exotic species	release of exotic species	since " no take"
•	is already prohibited by	is already prohibited by	is already prohibited by	is already prohibited by	regulations displace
	other laws and there are	other laws.	other laws.	other laws.	treasure salvaging.
	no known aquaculture)
	operations in the areas.				

Table 28. Impacts on Small Businesses (continued)

			Industries Impacted		
		Recreation	Recreation		
Regulation	Commercial Fishing	Consumptive	Non-consumptive	Commercial Shipping	Treasure Salvors
		Bour	Boundary Alternative V (continued)	nued)	
4. Boundary Expansion	Areas: Additional Sanctua	4. Boundary Expansion Areas: Additional Sanctuary-wide Regulations (continued)	(panu)		
Prohibited Activities (continued)					
h. Damage or	No incremental impact	No Incremental impact	No incremental impact	No incremental impact	No incremental impact
removal of	because commercial	because recreational	expected because such	expected because such	since "no take"
markers.	fishing is already	consumptive users are	prohibitions already	prohibitions already	regulations displace
	displaced by "no take"	already displaced by "no	exist for markers placed	exist for markers placed	treasure salvaging.
	regulations.	tane regulations.	entities and the	entities and the	
			regulation only applies	regulation only applies	
			to Sanctuary markers. One firm currently	to Sanctuary markers.	
	;	;	operates in these areas.	;	;
1. Movement of,	Not applicable.	Not applicable.	Not applicable.	Not applicable.	No incremental impact
removal of, injury					since " no take"
to, or possession of					regulations displace
Sanctuary					treasure salvaging.
historical					
i. Take or	No impact because	No impact because	Not applicable.	Not applicable.	Not applicable.
possession of	wildlife is already	wildlife is already			
protected wildlife.	protected by other	protected by other			
	applicable law.	applicable law.			
k. Possession or	No incremental impact	No incremental impact	Not applicable.	Not applicable.	Not applicable.
use of explosives	because commercial	because recreational			
or electrical	fishing is already	consumptive users are			
discharges (intent	displaced by "no take"	already displaced by			
is to apply to take	regulations.	"no take" regulations.			
of marine species).					

Table 28. Impacts on Small Businesses (continued)

,			Industries Impacted		
		Recreation	Recreation		
Regulation	Commercial Fishing	Consumptive	Non-consumptive	Commercial Shipping	Treasure Salvors
		Bou	Boundary Alternative V (continued)	nued)	
4. Boundary Expansion	Areas: Additional Sanctua	4. Boundary Expansion Areas: Additional Sanctuary-wide Regulations (continued)	inued)		
Prohibited Activities					
(continued)					
l. Harvest or	No incremental impact	No incremental impact	Not applicable.	Not applicable.	Not applicable.
possession of	because commercial	because recreational			
marine life species	fishing is already	consumptive users are			
(effect is to extend	displaced by "no take"	already displaced by			
current State law	regulations. Currently	"no take" regulations.			
into Federal	there are no marine life				
waters).	collectors operating in				
	these areas.				
m. Interference	No incremental impact	No incremental impact	No impact expected	No impact expected	No incremental impact
with law	because commercial	because recreational	because this provision is	because this provision is	since " no take"
enforcement.	fishing is already	consumptive users are	consistent with existing	consistent with existing	regulations displace
	displaced by "no take"	already displaced by	laws providing for	laws providing for	treasure salvaging.
	regulations.	"no take" regulations.	penalties for interfering	penalties for interfering	
			with law enforcement.	with law enforcement.	
			One firm currently		
			operates in these areas.		

Statement of Estimated Cost of establishing the Tortugas Ecological Reserve-As of October 1999

.

Lahor		
It is estimated that the Science Coordinator devoted fifty perce the working group and to develop the Draft Supplemental Env during the period 1998 to 1999. Other staff contributed lesser	ironmental Impac	t Statement
Salary for 1008	\$50.881.00	
Salary for January - Oct. 1999	\$45 231 00	
Total	\$96 112 00	
Estimated Cost - \$96 112 v 50%	\$48.056.00	
Other staff (for the period 1008 Oct. 00)	\$50,000,00	
Subtotal		\$98.056.00
Mootinas	Cost	
4 Working Meetings where room rental fee was charged	\$2,089.00	
Note: Working Group members were not compensated fo	r	
One sconing meeting where room rental fee was charged	\$789.00	
Staff travel costs	\$3 3/8 00	
Security	\$100.00	
Sub-total		\$6 326 00
Contractors	Cost	
National Park Service for characterization of fish	\$10,000,00	
Language translation services	\$1,028,00	
Data entry of scoping comments	\$375.00	
Sub-total		11 403 00

Draft Supplemental Environmental Impact Statement and Draft Supplemental Management Plan for the Tortugas Ecological Reserve

NOS Administrativa Costs	Cost	
Staff: Two economists at 25% and one Sea Grant Intern at 5	\$34.087.00	
Nati Twit Permittings at 7 to and this Sea Chain Internal	83/11/27 1101	
	*	
Travel: Travel to public meetings and data collection	\$4.280.00	
Contract: Thomas Murray & Associates for data on		
Fishermen	\$20,000,00	
Sub-total		\$58 367 00
NIII-IIII III		313 313 / 1111
TOTAL PLANNING COSTS		\$174 152 00

Costs of implementation of the proposed Tortugas Ecological Reserve:

Management Costs

First Year Startun Costs	Cost
Roundary Ruovs	
Tortugas North: 12 buoys (lighted 3 mi vis) @ \$5000/each	\$60 000 00
Tortugas South: No buovs due to denth	0
Mooring Ruovs	
12 buoys (1 each @ 6 sites) for \$450/each	\$5 400 00
Ruov Installation	
Salaries	\$5,000,00
Housing	
Modular unit installed in Fort Jefferson	\$60,000,00
Furnishings	\$10,000,00
Personnel	
Law Enforcement Officer (1)	\$40,000,00
General sunnort staff (1)	\$40,000,00
Vessels	

Draft Supplemental Environmental Impact Statement and Draft Supplemental Management Plan for the Tortugas Ecological Reserve

Offshore fast hoat (1)	\$70,000,00	
Enforcement Surveillance		
Radar system	\$100,000,00	
Research sunnort		
Sanctuary research vessel (1000/day) x40 days	\$40,000,00	
Nitrox membrane system	\$17,000,00	
Sunnlies		
Fuel tank at Fort etc	\$10,000,00	
Total		\$457 400 00
Annual Costs (approximate)		
Salaries (FTF)	\$120,000,00	
Roat maintenance	\$3,000,00	
Research and monitoring support	\$100,000,00	
Mooring buoy maintenance (salaries)	\$12,000,00	
Mooring buoy maintenance (supplies)	\$7,000,00	

PART VI: SELECTION OF THE PREFERRED ALTERNATIVE

Introduction

This section sets forth the agency's preferred alternative (Fig. 35) and why it was selected.

Preferred Alternative

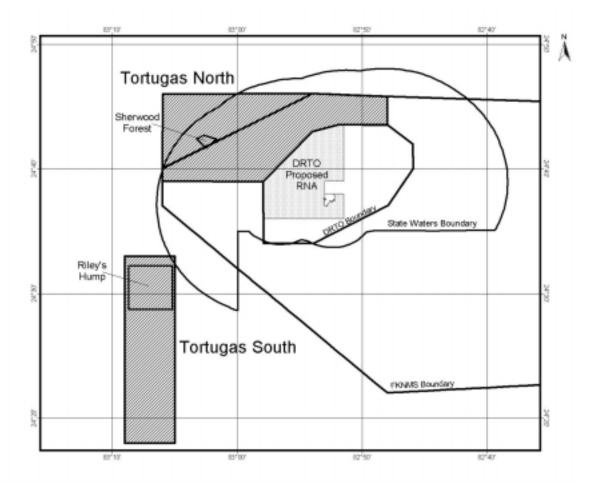
NOAA has selected Boundary Alternative III combined with Regulatory Alternative C as its preferred alternative.

General Rationale

NOAA has adopted Boundary Alternative III and Regulatory Alternative C because this combination achieves the objectives of all five of the criteria listed below. Based on its analysis, NOAA believes that this preferred alternative would adequately protect the nationally significant coral reef resources of the Tortugas region and fulfill the objectives of the FKNMSPA and the NMSA.

The preferred alternative is of sufficient size and imposes adequate protection measures to achieve the goals and objectives of the FKNMSPA and the NMSA while not unduly impacting user groups. Boundary Alternative III (Preferred Boundary Alternative) is consistent with the recommendations of the WG and SAC to NOAA and the State of Florida. While the WG and SAC recommended Regulatory Alternative A (application of the existing Sanctuary-wide and existing ecological reserve regulations) NOAA believes that the more protective approach of Regulatory Alternative C is warranted because of the threat to coral reef resources posed by the anchoring of vessels and the difficulty of enforcing regulations in this remote area, particularly Tortugas South. Coral cover is so high and water depths so deep in the Tortugas that anchoring is virtually impossible without damaging coral. Enforcement would be greatly facilitated by the notice of user presence that would be provided to the FKNMS by the permit requirement.

Figure 35. Preferred alternative.



Comparison of Alternatives

This section compares the four alternatives based on five criteria which are: (1) protect ecosystem integrity, (2) increase scientific understanding, (3) facilitate non-consumptive human activities, (4) protect natural spawning, nursery, and permanent residence areas, and (5) consider socioeconomic impacts. These criteria are consistent with the goals of the Florida Keys National Marine Sanctuary and Protection Act (FKNMSPA), the National Marine Sanctuaries Act (NMSA), the Final Management Plan (MP), the public scoping comments, the Working Group's criteria, and the U.S. Coral Reef Task Force (CRTF) recommendations. The table below describes the objectives of each criteria.

Criteria	Objective	Rationale/Source
Protect ecosystem	Choose an area and protection measures that protect	FKNMSPA, NMSA,
integrity	the highest biological diversity and widest range of	scoping comments, and
	contiguous habitats.	WG
Increase scientific	Choose an area and protection measures that will	FKNMSPA, NMSA,
understanding of	facilitate the monitoring of anthropogenic impacts	scoping comments, and
human effects on	and the evaluation of the efficacy of the ecological	WG
ecosystem processes	reserve for protecting coral reef health and	
	biodiversity.	
Facilitate non-	Choose an area and protection measures that will	FKNMSPA, NMSA, MP
consumptive uses	allow non-consumptive uses and provide a range of	
	habitats to observe and study.	
Protect natural	Choose an area and protection measures that will	MP, scoping comments,
spawning, nursery, and	protect known or reported spawning areas and	and WG
permanent residence	habitat that supports resident fish and other marine	
areas	life.	
Minimize adverse	Choose an area and protection measures that meets	FKNMSPA, NMSA,
socioeconomic impacts	the objectives of the other criteria but that does not	scoping comments, and
	unduly impact users.	WG

Protect ecosystem integrity. Boundary Alternative II does not encompass enough range of habitat to adequately protect the integrity of the ecosystem. The critical areas of Sherwood Forest and Riley's Hump are not part of this alternative. Alternative II offers no insurance against the effects of a catastrophic event (e.g., cold weather, low salinity) that could potentially damage resources of the area. Boundary Alternatives III, IV and V include a sufficient range of viable habitats to protect ecosystem integrity and include two replicate components which help to ensure against the effects of catastrophic events. The increased area of Boundary Alternatives IV and V has negligible increased benefit to protecting ecosystem integrity compared to Alternative III. Regulatory Alternative A would not adequately protect ecosystem integrity because of the threat to coral reef resources by anchoring. Regulatory Alternative B would not adequately protect ecosystem integrity in Tortugas North because of the threat to coral reef resources by anchoring and would not provide notice to FKNMS of the presence of users to facilitate enforcement. Regulatory Alternative C adequately protects ecosystem integrity and facilitates enforcement. Regulatory Alternative D would adequately protect ecosystem integrity and facilitates enforcement but would unduly restrict uses in Tortugas South.

- Increase scientific understanding of human effects on ecosystem processes. Given the absence of unexploited areas in the Tortugas region, Boundary Alternatives II-V would serve to increase our scientific understanding of marine ecosystems, their response to management and their recovery from fishing impacts. Boundary Alternatives III-V offer the added scientific benefit of protecting Riley's Hump which would add to our knowledge of effective reserve design regarding networks and energy flow between reserves. Also, the inclusion of Tortugas South will significantly add to our knowledge of the importance of the Tortugas region in sustaining the Florida Keys ecosystem. Boundary Alternatives IV and V encompass all of Tortugas Bank that would compromise the study of fishing effects because there would be no comparable habitat for use as a reference site. Regulatory Alternatives A, B, and C would provide for essentially the same level of scientific understanding. Regulatory Alternative D would facilitate the most scientific understanding of human effects on ecosystem processes because it would create a research/education-only area in the Tortugas which could serve as a reference to areas where recreational diving is not allowed.
- Facilitate non-consumptive uses. All of the alternatives would serve well in enhancing opportunities for non-consumptive activities such as education, photography, underwater wilderness opportunities, and ecotourism. Boundary Alternatives III-V provide enhanced opportunities over Alternative II because of the addition of Tortugas South. Regulatory Alternatives A, B, and C would provide the same non-consumptive opportunities. Regulatory Alternative D would prohibit all consumptive and non-consumptive activities in Tortugas South other than research and education.
- Protect natural spawning, nursery, and permanent residence areas. Boundary Alternative II protects only one of eight known fish spawning aggregations and does not include Riley's Hump which is a critical source area for larvae. Sherwood Forest, an important permanent residence area for a variety of species, is not part of Alternative II. Boundary Alternative III (Preferred Boundary Alternative) would protect 5 of the 8 known fish spawning areas as well as approximately 87% of the known coral reef habitat and 76% of the known hardbottom habitat. Boundary Alternative IV would encompass 6 out of 8 known fish spawning sites as well as 100% of the known coral and hardbottom habitat. Boundary Alternative V would encompass 7 out of the 8 known fish spawning sites and would protect all of the known coral and hardbottom habitat. Alternative V's expansion of Tortugas North to the west would provide increased protection for deepwater habitats and associated

species. Its reduction in size of Tortugas South would provide less protection for deep water habitat has the least t and associated species.

Minimize adverse socioeconomic impacts. Boundary Alternative II will have the least impact on recreational and commercial users whereas Boundary Alternatives IV and V will have the most. Boundary Alternative III (Preferred Boundary Alternative) has moderate impacts on users, mostly lobster fishermen and handline fishermen. Altenatives IV and V have significantly greater impacts because they include the southern half of Tortugas Bank which is heavily utilized by both recreational and commercial users. Alternative III offers a compromise because it allows for continued exploitation of the southern half of Tortugas Bank including trolling for pelagic species. Ignoring the potential of such effects as replenishment that would result in a net economic benefit, Regulatory Alternative A has significant adverse socioeconomic effects on users including small entities. There are 12 recreational charter operations that would be affected by this alternative and approximately 110 commercial fishing operations all of which are small entities. No lesser degree of protection than that provided by Regulatory Alternative A would provide an adequate degree of protection for the resources of the Tortugas and even Regulatory Alternative A by itself would not provide sufficent protection to coral reef resources from anchoring and would not provide FKNMS adequate notice to facilitate enforcement. Accordingly, other than the no-action alternative, no other regulatory alternatives that would provide a lesser degree of protection were considered. Regulatory Alternative B would provide adequate protection from anchoring damage in the Tortugas South and would provide adequate notification to FKNMS to facilitate enforcement there but would not provide adequate protection to Tortugas North. Regulatory Alternative C would provide both adequate resource protection and adequate notification to FKNMS to facilitate enforcement with insignificant incremental costs to users. NOAA's preferred alternative (Boundary Alternative III/Regulatory Alternative C) could potentially impact, if one assumes no mitigating factors, 9 recreational charter users with total annual revenue losses of approximately \$152,054 and 64 commercial fishermen with total annual revenue losses of approximately \$843,583. Regulatory Alternative D would facilitate the study of fishing impacts and diver impacts but would prohibit any uses of the area.

PART VII: DRAFT SUPPLEMENTAL MANAGEMENT PLAN

The draft supplemental management plan complements the existing Management Plan in several respects. This action further implements the Zoning Action Plan of the MP. Many of the strategies described in the MP that are now being implemented in the majority of the Sanctuary will be applied to the proposed Tortugas Ecological Reserve. However, due to the unique characteristics of the Tortugas region (remoteness, deep water) some new strategies must be developed and implemented. Some of these strategies are described below. NOAA seeks comments on this draft management plan.

Administrative Action Plan

A supplement to the Administrative Action Plan targets the development of a memorandum of understanding to clearly define the roles and responsibilities if the various agencies responsible for resource management in the Tortugas region. The MOU would cover, at a minimum, the following activities: cooperative enforcement, research, and sharing of facilities. Management of the Tortugas Ecological Reserve would necessitate a high degree of coordination and cooperation between the affected agencies particularly the FKNMS and the NPS. Both agencies have similar missions and responsibilities. Consequently, cooperation would not only save money but would also improve resource protection. The NPS has a variety of assets, such as land, housing, dockage, that under a workable agreement, could potentially be used to support management of the ecological reserve. An agreement on the use of these lands and facilities would be pursued by the FKNMS and NPS.

The State of Florida is the co-trustee for a significant portion of the waters and marine resources within the proposed reserve and would co-manage these resources with the FKNMS.

NOAA's National Marine Fisheries Service has a responsibility for managing the fisheries in federal waters of the reserve. NMFS has considerable expertise and some assets that could be utilized in managing the reserve, particularly in the areas of research and monitoring. The Office of Law Enforcement has responsibility for enforcing fishing regulations and has assets and technology that could potentially be used for enforcement.

The U.S. Coast Guard has responsibility for enforcing fishing regulations in federal waters. They have several large offshore patrol vessels based in Key West that could be used, in conjunction with Sanctuary patrol vessels, for enforcement of the reserve areas.

Strategy 1. Develop a Memorandum of Understanding that clearly defines the roles and responsibilities of the various agencies responsible for resource management in the Tortugas region. The MOU should cover, at a minimum, the following activities: cooperative enforcement, research, and sharing of facilities and assets.

Education and Outreach Action Plan

Tortugas Ecological Reserve supplement

- Strategy 1. Facilitate the production of a documentary on the ecological reserve: its development and ecology.
- Strategy 2. Develop a visitor's center in Key West that interprets the resources of the Tortugas region for the visiting public.

Enforcement Action Plan

Tortugas Ecological Reserve supplement

- Strategy 1. Hire additional enforcement officers to patrol the reserve.
- Strategy 2. Install, operate and maintain a surveillance radar.
- Strategy 3. Purchase and install housing at Fort Jefferson.
- Strategy 4. Purchase and maintain one offshore patrol vessel.

Mooring and Boundary Buoy Action Plan

Tortugas Ecological Reserve supplement

- Strategy 1. Install and maintain boundary buoys for Tortugas North.
- Strategy 2. Install and maintain mooring buoys for Tortugas North and South.

Regulatory Action Plan

A supplement to the Regulatory Action Plan would be the issuance of final regulations to implement the boundary expansion and the establishment of the reserve. The supplement would call for extensive coordination with the

State of Florida, the Gulf of Mexico Fishery Management Council, and NMFS to ensure that all approvals and required regulations are obtained and in place. A complementary strategy to the issuance of regulations would be publication on NOAA nautical charts of the new boundaries for the Sanctuary and the reserve.

Research and Monitoring Action Plan

Tortugas Ecological Reserve supplement

- Strategy 1. Hire additional support staff.
- Strategy 2. Design and implement a long-term ecological monitoring program to test the effectiveness of the reserves.
- Strategy 3. Conduct a feasibility study in conjunction with the NPS on reestablishing the Dry Tortugas Marine Laboratory.
- Strategy 4. Establish wireless data transfer capability using the existing Motorola two-way radio network.
- Strategy 5. Establish the Tortugas as a long-term ocean ecosystem observatory with continuous, automated collection of key physical and biological parameters.
- Strategy 6. Design and implement a non-use valuation study of the national significance of the coral reef resources in the Tortugas region.

REFERENCES

Adams, C. and D. Mulkey. 1988. An Economic Overview of Commercial Fisheries Production and Marketing in Lee County, Florida. Economic Information Report 251. Food and Resource Economics Department, Institute of Food and Agricultural Sciences, University of Florida: Gainesville, Florida.

Adams, C. 1992. Economic Activities Associated with Commercial Fishing Industry in Monroe County, Florida. Staff Paper, SP92-27. Food and Resource Economics Department, Institute of Food and Agricultural Sciences, University of Florida: Gainesville, Florida.

Ault, J.S. 1988. Nonlinear numerical simulation models for assessing tropical fisheries with continuously breeding multicohort populations. Ph.D. dissertation, University of Miami, RSMAS. 242 pp.

Ault, J.S. and W. Fox. 1990. Simulation of the effects of spawning and recruitment patterns in tropical and subtropical fish stocks on traditional management assessments. Gulf and Caribbean Fisheries Institute 39: 361-388.

Ault, J.S., J.A. Bohnsack, and G.A. Meester. 1998. A Retrospective Multispecies Assessment of Coral Reef Fish Stocks in the Florida Keys. *Fishery Bulletin* 96(3): 395-414

Bloom, A.L., and Yonekura, N., 1990, Graphic analysis of dislocated Quaternary shorelines: *in* Revelle, R., panel chair, Sea-Level Change. Studies in Geophysics, National Research Council, National Academy Press, Washington, DC, p. 104-115.

Bloom, A.L., and Yonekura, N., 1985, Coastal terraces generated by sea-level change and tectonic uplift: *in* Wodenberg, M.J., ed., Models in Geomorphology. Allen and Unwin, Winchester, MA, p. 139-154.

Bohnsack, J.A. and J.S. Ault. 1996. Management Strategies to Conserve Marine Biodiversity. *Oceanography* 9(1):73-82.

Bohnsack. J.A. and D.E. McClellan. 1998. Summary of Dry Tortugas Research Activities. NOAA, NMFS, SEFSC, Rept. PRD-97/98-25., Miami, FL 33149.

Cahoon, L.B., D.G. Lindquist, *I.E.* Clavijo. 1990. Live Bottoms in the continental shelf ecosystem: a misconception. Proc. Amer. Acad. Underwater Sciences 10th Symp. 39-47.

Carson, R.T., Mitchell, R.C., W.M. Hanemann, Kopp, R.J., Presser, S. and P.A. Ruud. 1992 A contingent valuation study of lost passive use values resulting from the *Exxon Valdez* oil spill. A report to the Attorney General of the State of Alaska. Nov. 10, 1992.

Center for Economic and Management Research (CEMR). 1995. Economic Impact of Commercial Fisheries in the Florida Keys: Case Study – Florida Keys National Marine Sanctuary Draft Management Plan. Report under contract to the Monroe County Commercial Fishermen, Inc. The Center for Economic and Management Research, University of South Florida: Tampa, Florida.

Cha, S. S., M. F. McGowan and W. J. Richards. 1994. Vertical distribution of fish larvae off the Florida Keys, 26 May-5 June 1989. Bull. Mar. Sci. 54(3):828-842.

Chappell, J., and Shackleton, N.J., 1986, Oxygen isotopes and sea level. Nature, v. 324, p. 137-140.

Chiappone, M. and R. Sluka. 1996. Fish and Fisheries, Volume 6. Site Characterization for the Florida Keys National Marine Sanctuary and

environs. Farley Court Publishers, Zenda, Wisconsin 53195.

Colin, P.L. 1980. A brief history of the Tortugas marine laboratory and the Department of Marine Biology, Carnegie Institution of Washington. P. 138 û 147 in M. Sears and D. Merriman (eds.). Oceanography: The past. Springer-Verlag, Berlin.

Cox, C, J.H. Hunt, J.H. Lyons, G.E. Davis. 1996. Nocturnal foraging in the Caribbean spiny lobster, Panularius argus. Proc. 24th Benthic Ecol. Meeting (abstract): 30.

Davenport, C.B. 1926. Alfred Goldsborough Mayor. Biogr. Mem. Nat. Acad. Sci. 21(8): 1-10.

Davis, G.E. 1979. Outer Continental Shelf resource management map. coral distribution, Fort Jefferson National Monument, the Dry Tortugas. U.S. Dep. Interior. Bureau of Land Management, OCS office New Orleans, LA.

Davis, G.E. 1982. A century of natural change in coral distribution at the Dry Tortugas: a comparison of reef maps from 1881-1976. Bull. Mar. Sci. 32(2): 608-623.

Davis, G.E. 1998. Seeking Sanctuaries. National Parks and Conservation Association Magazine. pp.41-42.

Department of Commerce. 1985. Gulf of Mexico coastal and ocean zones strategic assessment: Data atlas. NOAA. Silver Spring, MD.

Department of Commerce. 1995. Draft Environmental Impact Statement/Draft Management Plan for the Florida Keys National Marine Sanctuary. NOAA. Silver Spring, MD.

Department of Commerce. 1996. Final Environmental Impact Statement/Final Management Plan for the Florida Keys National Marine Sanctuary. NOAA. Silver Spring, MD.

Desvouges, W. H., Johnson, F. R., Dunford, R. W., Boyle, K.J., Hudson, S. P. and N.K. Wilson. 1992. *Measuring Non-use Damages Using Contingent Valuation: An Experimental Evaluation of Accuracy*. Research Triangle Institute Monograph 92-1. Exxon Corporation.

Domeier, M.L., C.C. Koenig, and F. C. Coleman. 1996. Reproductive biology of the gray snapper (Lutjanus griseus), with notes on spawning for other Western Atlantic snappers (Lutjanidae). Pp. 189-201 *In* F. Arreguin-Sanchez, J.L. Munro, M.C. Balgos, and D. Pauly (eds). Biology, fisheries, and culture of tropical groupers and snappers. ICLARM Conf. Proc. 48.

Dustan, P. 1985. Community structure of reef building corals in the Florida Keys: Carysfort Reef, Key Largo and Long Key Reef, Dry Tortugas. Atoll Res. Bull. No. 228, 27 pp.

Easley, J.E. Jr., Adams, C., Thurman, W.N. and J. Kincaid, 1993. The Derived Demand for Commercially Harvested Gulf and South Atlantic King Mackerel: Partial and General Equilibrium Models. Project report to the Gulf of Mexico Fishery Management Council.

Easley, J.E. Jr., Thurman, W.N., and H. Park. 1996. The South Atlantic Snapper-Grouper Complex: Demand Estimation for Individual Species and the Composite Complex of Species. Final Report prepared for the National Marine Fisheries Service. MARFIN Project NA47FF0009.

English, D.B.K., Kriesel, W., Leeworthy, V.R. and Wiley, P.C. 1996. Economic Contributions of Recreating Visitors to the Florida Keys/Key West. National Oceanic and Atmospheric Administration: Silver Spring, MD.

Environment Opinion Study, Inc. 1991. Washington, DC

Florida Marine Research Institute (FMRI). 1998. Lobster Trap information. Marine Fisheries Information System. Florida Department of Environmental Protection, Florida Marine Research Institute: St. Petersburg, FL.

Florida Marine Research Institute (FMRI). 1994-1998. Trip Ticket data. Marine Fisheries Information System. Florida Department of Environmental Protection, Florida Marine Research Institute: St. Petersburg, FL.

Fourqurean, J.W., M.J. Durako, M.O. Hall, and L.N. Hefty. in press. Seagrass distribution in south Florida: a multi-agency coordinated monitoring program. In J. W. Porter and K. G. Porter (eds.), Linkages between ecosystems in the south Florida hydroscape: the river of grass continues.

Freeman, Myrick. 1993. The Measurement of Environmental and Resource Values: Theory and Methods. Resources for the Future: Washington, DC.

Gaud, G. 1796. Observations on the Florida Kays, reef and gulf; with directions for sailing along the keys from Jamaica by the Grand Cayman and the west end of Cuba: also, a description, with sailing instructions of the coast of Florida, between the Bay of Spiritu Santo and Cape Sable. To accompany his charts of those coasts, surveyed and published by order of the right honorable the Lords of the Admiralty. To which have been added a description of the east coast of Florida, between Cape Florida and Cape Canaveral; instructions for sailing from the eastward within the Florida reef. Printed for W. Faden, Geographer to his majesty, and to his royal highness the Prince of Wales. London. 28 pp.

Gillig, Dhazn, Capps, Oral Jr., and Griffin, Wade. 1998. Shrimp Ex Vessel Prices Landed from the Gulf of Mexico. *Marine Resource Economics* 13: 89-102.

Halley, R.B. 1979. Guide to sedimentation for the Dry Tortugas. Southeast Geol. Publ. 21, 98 pp Hastings, A. and Botsford, L.W. 1999. Equivalence in Yield from Marine Reserves and Traditional Fisheries Management. <u>Science</u>, May 28.

Hine AC and Mullins HT (1983) Modern carbonate shelf-slope breaks: in, Stanley, D.J., and Moore, G.T., eds., The shelfbreak: Critical interface on continental margins. Society of Economic Paleontologists and Mineralogists Special Publication 33:169-188

Jaap, W.C., W.G. Lyons, P. Dustan, and J. Halas. 1989. Stony coral (Scleractinia and Milleporina) community structure at Bird Key Reef, Ft. Jefferson National Monument, Dry Tortugas, Florida. Fla. Mar. Res. Publ. 46, 31 pp.

Jaap, W.C. and F.J. Sargent 1993. The status of the remnant population of Acropora palmata (Lamarck, 1816) at Dry Tortugas National Park, Florida, with a discussion of possible causes of changes since 1881. Proc. Colloquium on global aspects of coral reefs: hazards and history. University of Miami: 101-105.

Jaap, Walter C., Wheaton, Jennifer, and Forqurean, James. 1998. Dry Tortugas Benthic Community Characterization. Report. Florida Marine Research Institute: St. Petersburg, Fl and Florida International University, Department of Biology: Miami, Fl.

Jackson, J.C. 1997. Reefs since Columbus. In: Lessios, H.A. and Ian G. Macintyre (eds.) Proceedings of the 8th International Coral Reef Symposium. Balboa, Republic of Panama.

Kearney/Centaur. 1984. Economic Impact of the Commercial Fishing Industry in the Gulf of Mexico and South Atlantic Regions. Final Report 8318 to the Gulf and South Atlantic Fisheries Development Foundation, Inc.

Keithly, Walter R. Jr., Roberts, Kenneth J. and Ward, John M. 1993. Effects of Shrimp Aquaculture on the U.S. Market: An Econometric

Analysis. In Aquaculture Models and Economics, edited by Upton Hatch and Henry Kinnucan. Westview Press, Inc.: Boulder, CO.

Kopp, R.J. and V.K. Smith. 1993. Valuing Natural Assets: The Economics of Natural Resource Damage Assessments. Resources for the Future, Washington, DC.

Labeyrie, L., Duplessy, J.C., Blanc, P.L., 1987, Variation in the mode of formation and temperature of ocean deep waters over the past 125 thousand years. Nature, vol. 327, p. 477-482.

Lauck, T., C.W. Clark, M. Mangel, and G.R. Munro. 1998. Implementing the precautionary principle in fisheries management through marine reserves. Ecological Applications 8(1) Supplement, S72-S78.

Lee, T.N., M.E. Clarke, E. Williams, A.F. Szmant and T. Berger. 1994. Evolution of the Tortugas Gyre and its influence on the recruitment in the Florida Keys. *Bulletin of Marine Science* 54(3): 621-646.

Lee, T. N., Johns, E., Wilson, D., and Williams, E. 1999. Site Characterization for the Tortugas Region: Physical Oceanography and Recruitment. Report. University of Miami, Rosenstiel School of Marine Science: Miami, Fl and National Oceanic and Atmospheric Administration, National Marine Fisheries Service, Atlantic Ocean Marine Laboratory: Miami, Fl.

Leeworthy, Vernon R. 1990. An Economic Allocation of Fishery Stocks Between Recreational and Commercial Fishermen: The Case of King Mackerel. A Ph.D. dissertation, Department of Economics, Florida State University: Tallahassee, FL.

Leeworthy, V.R. and Bowker, J.M. 1997. Nonmarket Economic User Values of the Florida Keys/Key West. National Oceanic and Atmospheric Administration: Silver Spring, MD. 41 pp. Leeworthy, V.R. and Vanasse, P. 1999. Economic Contribution of Recreating Visitors to the Florida Keys/Key West: Updates for 1996-97 and 1997-98. National Oceanic and Atmospheric Administration: Silver Spring, MD (Forthcoming June 1999).

Leeworthy, V.R., and P.C. Wiley. 1999. Proposed Tortugas 2000 Ecological Reserve: Draft Socioeconomic Impact Analysis of Alternatives. National Oceanic and Atmospheric Administration, National Ocean Service, Special Projects Office: Silver Spring, MD.

Lidz, B., A. Hine, E. Shinn, and J. Kindinger, 1991, Multiple outer-reef tracts along the south Florida bank margin: Outlier reefs, a new windward-margin model. *Geology*, v. 19, p. 115-118.

Limouzy-Paris, C., M. F. McGowan, W. J. Richards, J. P. Umaran and S. S. Cha. 1994. Diversity of fish larvae in the Florida Keys: Results from SEFCAR. Bulletin of Marine Science 54(3):857-870.

Lindeman, K.C., Pugliese, R., Waugh, G.T. and J.S. Ault. In press. Developmental pathways within a multispecies reef fishery: management applications for essential habitats and marine reserves. Bulletin of Marine Science.

Longhurst, A. R. and D. Pauly. 1987. *Ecology of Tropical Oceans*. Academic Press, New York. 407 p.

Longley, W. H. and S. F. Hildebrand. 1940. New genera and species of fishes from the Tortugas, Florida. *Papers Tortugas Laboratory* 32: 223-85 (issued Sept. 1940). Carnegie Institution of Washington Publication Number 517

Lott, C. 1997. Nekton, plankton and oceanic influences. *In* Site characterization for the Florida

Keys National Marine Sanctuary and environs. Vol. 7. Farley Court of Publishers, Zenda, Wisconsin.

Ludwig, D., R. Hilborn, and C. Walters. 1993. Uncertainty, resource exploitation, and conservation: Lesson from history. *Science* 260: 17.

Ludwig, K., D. Muhs, K. Simmons, R. Halley, E. Shinn, 1996, Sea-level records at ~80 ka from tectonically stable platforms: Florida and Bermuda. *Geology* v. 24, no. 3, p. 211-214.

Mayer, A.G. 1903. The Tortugas, Florida as a station for research in biology. *Science* 17: 190-192.

Milon, Walter J., Larkin, Sherry L., and Ehrhardt, Nelson. 1999. Bioeconomic Models of the Florida Commercial Spiny Lobster Fishery. Draft Report. Sea Grant Report Number 117. Florida Sea Grant Program, University of Florida: Gainesville, FL.

Milon, Walter J., Suman, Daniel O., Shivlani, Manoj, and Cochran, Kathryn. 1997. Commercial Fishers' Perceptions of Marine Reserves of the Florida Keys National Marine Sanctuary. Florida Sea Grant Technical Report, TP-89. Florida Sea Grant Program, University of Florida: Gainesville, FL.

Murphy, L.E. 1993. Dry Tortugas National Park submerged cultural resources assessment. Southwest Cultural Resources Center Professional Paper 45. Santa Fe. 434 pp.

Murray, S.N., R.F. Ambrose, J.A. Bohnsack, L.W. Botsford, M.H. Carr, G.E. Davis, P.K. Dayton, D. Gotshall, D.R. Gunderson, M.A. Hixon, J. Lubchenco, M. Mangel, A. MacCall, D.A. McArdle, J.C. Ogden, J. Roughgarden, R.M. Starr, M.J. Tegner, and M.M. Yoklavich. 1999. No-take reserve networks: Sustaining fishery populations and marine ecosystems. *Fisheries* November 1999, 11-24.

Nash, R. 1967. Wilderness and the American Mind. Yale University Press. New Haven: New Haven, CT.

National Marine Fisheries Service (NMFS). 1997. Fisheries of the United States, Current Fisheries Statistics No. 9700. U.S. Department of Commerce, National Oceanic and Atmospheric Administration, National Marine Fisheries Service: Silver Spring, MD.

National Marine Fisheries Service (NMFS). 1991-1997. Monroe County Landings and Value data. Southeast Fisheries Center, National Marine Fisheries Service: Miami, FL.

Pauly, D., V. Christensen, J. Dalsgaard, R. Froese, and F. Torres. 1998. Fishing down marine food webs. *Science* 279: 860-863.

Plan Development Team. 1990. The potential of marine fishery reserves for reef fish management in the United States Southern Atlantic. NOAA Memo. Contrib. Number CRD/89-90/04.

Peters, E.C., J.J. Oprandy, and P.P. Yevich. 1983. Possible causal agent of ôWhite Band Diseaseö in Caribbean Acroporid corals. J. Invert. Path. 41;(394-396.

Porter, J., J. Battey, and G. Smith. 1982. Perturbation and change in coral reef communities. Proc. Natl. Acad. Sci. 79: 1678-1681.

Potthoff, T. and W. J. Richards. 1970. Juvenile bluefin tuna, Thunnus thynnus (Linnaeus), and other scombrids taken by terns in the Dry Tortugas, Florida. Bulletin of Marine Science 20(2) 389-413.

Randall, Alan and Stoll, John R. 1983. Existence Value in a total Valuation Framework. In Managing Air Quality and Scenic Resources at National Parks and Wilderness Areas. Robert D. Rowe and Lauraine G. Chestnut (eds.) Westview Press. Boulder, Colorado.

Reardon, R. 1998 Dry Tortugas National Park Sea Turtle monitoring program, Monroe County, FL. CA 5280-8-9015. Dry Tortugas National Park, Key West, FL.

Rockland, David B. 1988. The Economic Impact of the Sport and Commercial Fisheries of the Florida Keys. Report prepared for the Everglades Protection Association, Florida Conservation Associates, and The Monroe County Industrial Development Authority. Sports Fishing Institute: Washington, DC.

Roberts, H.H., L.J. Rouse, JR., N.D. Walker, and H. Hudson. 1982. Cold water stress in Florida Bay and northern Bahamas: a product of winter frontal passages. J. Sed. Petrol. 52(1): 145-155.

Roberts, C., W. J. Ballantine, C. D. Buxton, P. Dayton, L. B. Crowder, W. Milon, M. K. Orbach, D. Pauly, and J. Trexler. 1995. Review of the use of marine fishery reserves in the U.S. Southeastern Atlantic. NOAA Tech. Mem. NMFS-SEFSC.

Roberts, C. 1997. Connectivity and management of Caribbean coral reefs. *Science* 278: 1454-1457.

Roberts, C. and N.V. Polunin. 1993. Simple solutions to managing complex fisheries. *Ambio* 22: 363-368.

Schwartz, J. and T. Miller. 1991. The Earth's best friends. *American Demographics* February 1991.

Schmidt, T.W. and L. Pikula 1997. Scientific studies on Dry Tortugas National Park: an annotated bibliography. U.S. Dept. of Commerce, NOAA and U.S. Dept. of the Interior, NPS. 108 pp.

Schmidt, Thomas W., Ault, Jerald S., Bohnsack, James A., Lou, Jiangang, Smith, Steven G. and Harper, Douglas E. 1999. Site Characterization for the Dry Tortugas Region: Fisheries and Essential Habitats. Final Report.

South Florida Natural Resources Center, Everglades National Park: Homestead, Fl; University of Miami, Rosenstiel School of Marine and Atmospheric Science: Miami, Fl and National Oceanic and Atmospheric Administration, National Marine Fisheries Service, Southeast Fisheries Science Center: Miami, Fl.

Schomer, N. S. and R. D. Drew. 1982. An ecological characterization of the lower Everglades, Florida Bay and the Florida Keys. U. S. Fish. & Wildlife Ser., OBS, Washington, DC FWS/OBS-82/58.1. 246 p.

SeaWeb. 1996. Presentation of Findings from a Nationwide Survey and Focus Groups. Conducted by the Mellman Group for the Pew Charitable Trust. Washington, DC.

Shackleton, N.J., 1987, Oxygen isotopes, ice volume and sea level. Quaternary Science Review, vol. 6, p. 183-190.

Shinn, E.A., J.H. Hudson, R.B. Halley, and B.H. Lidz. 1977. Topographic control and accumulation rate of some Holocene coral reefs, South Florida and Dry Tortugas. Proceedings, Third International Coral Reef Symposium 2, Miami, FL, pp 1-7

Snelgrove, P.V.R., 1999. Getting to the bottom of marine biodiversity: sedimentary habitats. BioScience 49(2): 129-138.

Sobel, J. (1996). "Marine reserves: Necessary tools for biodiversity conservation?", *Canadian Museum of Nature*. 1996: 8-18

South Atlantic Fishery Management Council. 1998. Final habitat plan for the South Atlantic region: Essential Fish Habitat requirements for fishery management plans of the South Atlantic Fishery Management Council. Charleston, SC. 639 pp.

Spurgeon, J.P.G. 1992. The Economic Valuation of Coral Reefs. *Marine Pollution Bulletin*: 24(11) 529-536.

Starck, W. A. 1968. A list of fishes of Alligator Reef, Florida with comments on the nature of the Florida reef fauna. *Undersea Biology* 1:4-40.

Thompson, M.J. and T.W. Schmidt 1977. Validation of the species/time random count technique sampling fish assemblages at Dry Tortugas. Proc. Third Int. Coral Reef Symp. 1: 283-288.

Tilmant, J.T., W.C. Jaap, J.L. Wheaton, W. Hudson, 1989. M/V Mavro Vetranic grounding, Pulaski Shoal Reef, Fort Jefferson National Monument. Environmental Impact Assessment. U.S. National Park Service and Florida Dept. of Natural Resources. 27 pp.

Toscano, M., 1996, Late Quaternary Stratigraphy, Sea-Level History, and Paleoclimatology of the southeast Florida Outer Continental Shelf. Unpub. Ph.D. diss., Department of Marine Science, University of South Florida - St. Petersburg, FL, 280 pp.

U.S. Department of Navy. 1990. Environmental assessment of underwater explosion

testing near Key West, Florida, and Amendment 1, short-term limited testing at test areas D and H. Prepared for the Department of Navy, Southern Division of Naval Facilities Engineering Command. Contract No. N62467-88-D-0628. 212 pp. + appendices.

Vaughan, T.W., 1914, Building of the Marquesas and Tortugas atolls and a sketch of the geologic history of the Florida reef tract: Carnegie Institution of Washington Publication 182, Papers of the Department of Marine Biology, v. 5, p. 55-67.

Vondruska, John. 1999. An Analysis of the Demand for King Mackerel. National Oceanic and Atmospheric Administration, National Marine Fisheries Service, Fisheries Economics Office: St. Petersburg, FL. SERO-ECON-99-07.

Wells, J.W. 1932. A Study of the reef Madreporaria of the Dry Tortugas and sediments of coral reefs. Unpublished manuscript. Cornell Univ. Ithaca, NY . 138 pp.

Weisbrod, Burton. 1964. Collective-Consumption Services of Individual-Consumption Goods. *Quarterly Journal of Economics*: 78 (Aug. 1964): 471-77.

.

GLOSSARY

abiotic- not relating to life or living things

accretion- growth or increase in size by gradual external addition

ahermatypic- non reef-building corals

algorithm- process or rules for calculation

anaerobic- capable of living or growing in an environment lacking free oxygen

annelids- any of various worms with cylindrical segmented bodies

anthropogenic- relating to humans; humans as a source of impact

arboreal- relating to, or like, a tree; in referring to species, those that inhabit or frequent trees

ascidians- "sack-like" tunicates; animals in which the larval stage resembles a tadpole but the adult is sedentary and sack-like (*e.g.* sea squirts)

atoll- a ring shaped coral reef enclosing a lagoon.

backcountry- primarily referring to the Florida Bay area of the Keys' islands and waterways

bathymetry- water depth measurement information used to produce depth-contoured charts

benthic communities- bottom-dwelling flora and fauna

Bermuda/Azores high- the subtropical anticyclone positioned over the southern Atlantic Ocean in the Northern Hemisphere; it is most pronounced in spring and summer

bioherm- a mound, dome, or reef-like structure built up by, and composed almost exclusively of, the remains of sedentary organisms, such as corals, algae, or molluscs

biomass- the total mass of living matter within a given volume of environment

biota- animal or plant life of a region considered as a total ecological entity

biotic- relating to life or living things

block-faulted- a type of normal faulting in which the Earth's crust is divided into structural or fault blocks of different elevations and orientations

calcareous- containing characteristics of calcium carbonate, calcium, or limestone

Carolinian- refers to organisms and physical characteristics of the southeastern U.S. coastline

common property resources- resources that are not exclusively controlled by a single agent or source. Access to such resources is not restricted, and therefore the resources can be exploited on a first-come, first-served basis

consumer's surplus- the amount an individual is willing to pay for a good or service over and above what he or she is required to pay. It represents a net value or surplus value. In the context of natural resources and environmental services, consumer's surplus associated with uses of coastal and ocean resources are often referred to as net user values. When related to willingness to pay to protect natural resources in a given condition, independent of use, it is referred to as non-use value or passive use value. For commercial fishing products, it is the net value for the fishery resources.

convective storm- storm characterized by vertically rising air

corallimorphs- false corals

coralline- any animal related to or resembling corals

crenulated (corals)- corals having tiny notches or scallops

crinoids- "sea lilies"; echinoderms that are suspension feeders with jointed arms and appendages that give a feathery appearance resembling a plant

cyclonic storms/systems- a windstorm with a violent whirling movement; a system of rotating winds over a vast area, spinning inward to a low pressure center (counterclockwise in the northern hemisphere) generally causing stormy weather

defaunated- indigenous animals are removed from a particular area

demersal- fishes and other aquatic organisms that live near the bottom of the water column

demosponges- a class of sponges containing 90% of the sponge species, including most of the common and familiar forms.

desiccation- removal of moisture; drying out

detrital- the accumulation of disintegrated material

downwelling- a reverse vertical flow of water, moving from the ocean's surface to great depths; occurs at oceanic convergences

DRTO- Dry Tortugas National Park

echinoderms- radially symmetrical animals that are exclusively marine and possess a spiny skin and a system of water filled canals that aids in

feeding and locomotion. (*e.g.*, sea urchins, sand dollars, and sea cucumbers)

ecological reserve (ER)- an area of contiguous, diverse habitats, within which uses are subject to conditions and prohibitions, including public use restrictions. These are designed to minimize human influences, to provide natural spawning, nursery, and permanent residence areas of the replenishment and genetic protection of marine life, and also to protect and preserve natural assemblages of habitats and species within areas representing the full range of diversity of resources and habitats found throughout the Sanctuary.

economic rents- the amount a producer of a good or service receives over and above the cost of producing a good or service, including a normal return on investment. Economic rents exist because no one owns the natural resources and therefore no one charges for the right to use them. In a limited access fishery, fish are a free resource and economic rents accrue to fishermen because no one charges them for the fish.

Ekman transport- a process of water movement whereby wind-driven surface water moved at a 45° angle to the direction of the wind angle, to the right in the northern hemisphere, to the left in the southern hemisphere. Successively deeper water layers are deflected further than those above them. The resulting net water movement is 90° to the wind.

emergent- breaking the ocean surface

endangered species- a species in danger of becoming extinct that is protected by the Endangered Species Act

endemic- restricted to or native to a particular area or region

epibenthic- organisms that live on the surface of a substrate, including motile organisms such as

gastropods, sea urchins, sea stars, sea cucumbers, sea biscuits, and a wide variety of crustacea

epifauna- animals that live on the ocean bottom, either attached or moving freely over it

epiphytic- any organisms that grow on the blades of seagrasses, including algae, diatoms, and other encrusting organisms

ephemeral- lasting or living only a few days, transitory

escarpment- long steep slope at the edge of a plateau

eutrophication- the process by which nutrientrich waters bring about a high level of biological productivity that may ultimately lead to reduced dissolved oxygen levels

exploitable- able to be legally fished

extirpated- no longer able to be found in a given area or after a given time

fauna- animal life of a particular region

fisheries-dependant- information on fisheries derived from fishermen.

fisheries-independent- information on fisheries derived from empirical studies.

flora- plant life of a particular region

Florida Current- the segment of current between the Gulf of Mexico Loop Current and the Gulf Stream from the Dry Tortugas to the Southeastern tip of Florida, and confined by the 250-meter and 500-meter isobaths

Florida reef tract- the third largest barrier reef in the world, running from the Miami area southwest to the Dry Tortugas **Floridan Aquifer**- the rock mass of South Florida that contains groundwater

foraminifera- an order of planktonic and benthic protozoans having a calcareous shell; perforations through which numerous pseudopodia protrude

gastropods- "Stomach footed" class of molluscs that have only one shell and usually move about on a muscular "foot" (*e.g.*, snail, slug, cowry, limpet)

geographic information system (GIS)- a computer system capable of holding andusing data describing places on the earth's surface.

gorgonian- a type of octocoral (soft coral) commonly found in southeast Florida reefs at depths less than 30 meters; they include sea fans, sea plumes, sea whips, and sea rods

gravid- egg-bearing condition

Gulf of Mexico Loop Current- major surface current in the Gulf of Mexico; enters through Yucatan Straits, flows clockwise into the east central portion of the Gulf, and exits through the Straits of Florida becoming the Florida current and eventually the Gulf Stream

gyre- circular spiral form; used mainly in reference to the circular motion of water in major ocean basins centered in the subtropic highpressure regions

halophytic- type of plant that can survive in saltwater environments

headboat- is also referred to as a party boat. A per person charge is levied to access the boat (charge per head, thus headboat).

heterogeneous- diverse in character, varied in content\

highly migratory species- species which in the course of their life cycle spawn and migrate over great distances.

Holocene Era- designating the present epoch of geologic time

homogeneous- of the same kind, consisting of parts all of the same kind

hot spot- an area of actual or potential trouble

hydrography- the study, description, and mapping of oceans, lakes, and rivers with an emphasis on navigation

hydrology- the science dealing with the nature, distribution, and movement of water on and below the Earth's surface

hypothermic- subnormal temperature

infaunal- organisms that live buried in sediments, including a variety of polychaetes, burrowing crustaceans, and molluscs

isobath- line connecting points of equal depth

isotope- any of two or more forms of an element differing from each other in atomic weight

keystone species- a single species whose activities determine community structure; a species whose presence is critical to that community

larval- the immature stage of many fish and invertebrate species

lithology- the scientific study of rocks usually with the unaided eye or little magnification

live rock- rock to which living marine organisms are attached

Lower Keys- that part of incorporated Monroe County south and/or west of the Seven Mile

Bridge (*i.e.*, Little Duck, Missouri and Ohio Keys, Bahia Honda, West Summerland/Spanish Harbor, and south to Stock Island)

management alternative- a bundle of management strategies that, when employed together, represent the means for achieving a desired level of protection within the Sanctuary

management strategy- an action or physical measure taken to address a specific issue; a management strategy is combined with an implementation incentive or mechanism to induce behavior; an institutional arrangement with authority to act; and a financing scheme to support the costs of implementation

market economic values- includes sales/output, income, employment and tax revenues in a local, regional or national economy.

maximum sustainable yield- management of a fish stock that allows the maximum yearly harvest that can be sustained through time

Middle Keys- that part of unincorporated segment of Monroe County between Seven Mile Bridge and Whale Harbor Bridge (*i.e.*, Islamorada, Upper and Lower Matecumbe, Fiesta Key, Long Key, Conch Key, Walkers Island, Duck Key, Fat Deer Key, Marathon, and Pigeon Key)

military exclusion area- a region or tract reserved for military uses, where unauthorized persons may not enter

nektonic- highly motile organisms, such as fishes and squids that live in, or above, the seagrass canopy

non-market economic values- includes consumer's surplus and economic rents (see definitions of each of these above).

nonpoint source pollutant discharges- those pollutant discharges not associated with a specific

location (*e.g.*, urban and agricultural pesticide runoff)

non-use economic values- values based on the fact that people are willing to pay some dollar amount for a good or service they currently do not use or consume directly. Also referred to as passive use value.

nutrients- any number of organic or inorganic compounds used by plants in primary production (typically nitrogen and phosphorous)

octocorals- coral type that includes sea plumes, sea whips, gorgonians, and soft corals

oolitic- made of a limestone composition consisting of many small grains of carbonate of lime cemented together

passive use economic values- see non-use economic values above.

patch reef- small circular or irregular reefs that arise from the floor of lagoons, behind barrier reefs, or within an atoll

pathogens- any agent, most commonly a microorganism, capable of causing disease

pelagic- free swimming in the open ocean

personal watercraft- a shallow-draft, jet drive watercraft on which the operator sits, kneels, or stands; excludes those vehicles piloted from inside the craft

person-days- a person day is one person doing something for a whole or any part of a day in a defined location.

perturbation- disturbance

planktonic- organisms dependent on water movement and currents as their means of transportation, including phytoplankton, zooplankton, and ichthyoplankton Pleistocene epoch- the first epoch of the Quaternary Period of the Cenozoic Era, beginning approximately 10,000 years ago; characterized by major worldwide climatic fluctuations, the spreading and recession of continental ice sheets with concomitant rise and fall of sea levels, and the appearance of modern humans

point source pollutant discharges- the discharge of pollutants from a distinct and identifiable source, such as a sewer or industrial outfall pipe

polychaeta- class of annelid worms that includes bristle and feather duster worms

potable water- water that is safe to drink

primary production- the production of biomass by plants through photosynthesis

puerulus- the transitional swimming stage of the spiny lobster

recruitment- the addition of new individuals into some life stage or size range of a population. Most often, recruitment is referenced to sexual maturity (that is, recruitment into the spawning stock) or to the size range that is vulnerable to fishing gear used in a specific fishery (recruitment to a fishery)

recruitment pathway- mechanisms which allows for recruitment to a particular area

recruits- juveniles spawned in a given year

replenishment- process by which spawned individuals mature and are made available to a particular fishery

rookery- breeding colony or are where a breeding colony aggregates

scleractinian corals- stony corals. Closely related to sea anemones. Constitute the largest order of anthazoans. Secrete a skeleton composed

promarily of calcium carbonate and are the framework for reef systems

seasonal population- any group of organisms of the same species that occupy a given space at a particular time of year (defined as winter, spring, summer, fall, wet, or dry)

serial overfishing- a process whereby harvesters who are faced with increasingly lower profits and greater debts due to a dwindling resource continue to invest in that fishery, often through government subsidies. Instead of leaving the fishery, fishers choose to upgrade their vessels and equipment in order to earn a living fishing for an already depleted resource

sessile- immobile organisms that are permanently fixed to the substrate

sheet flow- surface water runoff

slough- swamp bog or marsh; especially one that is part of an inlet or backwater

solution holes- depression in the Earth's surface caused by dissolving of substrate composed primarily of calcium carbonate

southwest continental shelf- the submerged shelf of land that slopes gradually from the exposed edge of the continent for a variable distance to the point where the steep descent to the ocean floor begins

spawning aggregations - areas in the ocean where fish of one or many different species form large mating groups

spawning potential ratio- a measure of the stock's potential capacity to produce optimum yield on a sustainable basis expressed as a ratio of unexploited spawning stock biomass to the equilibrium unexploited spawning stock biomass.

spur and groove- coral formation endemic to fringing or bank reefs; spurs are usually

composed of a framework or *Acropora palmata* that form ramparts protruding at right angles to the axis of the reef and projecting into the prevailing wind pattern; the spaces between the spurs are sand channels referred to as grooves

stock- a group of individuals of the same species that share common production characteristics, and support the same basic fisheries. Stocks are often managed as single groups of organisms, even thought they may be comprised of individuals from more than one population of species.

storm surge- water elevation change due especially to tropical or extratropical storms

stratification- layering of the water column based on temperature or salinity

substratum- underlying layer or substance

terrestrial- of or on the earth, of or on dry land

threatened species- plant or animal species believed likely to move into the endangered category in the forseeable future.

toxicant- a poisonous or toxic substance

trophic levels- feeding level within a food chain

turbid- the state of being clouded, opaqued, or obscured by suspended sediment

Upper Keys- that part of unincorporated portion of Monroe County north of Whale Harbor Bridge; geologically, the segment of the Keys comprised of exposed Miami Limestone substrate; includes the area from Marathon to Soldier Key

upwelling - a vertical flow of water, moving from the ocean's depths to the surface; occurs at oceanic convergences and continental or island coastlines

vascular- typically describes tubular structures involved in fluid transport

Draft Supplemental Environmental Impact Statement and Draft Supplemental Management Plan for the Tortugas Ecological Reserve

viviparous- bearing or bringing forth live young, as with most mammals

Working Group- an *ad hoc* subcommittee of the Sanctuary Advisory Council

YBP- years before present

yield- harvested portion of a population.

zoanthids- generally small anemone; may be colonial or solitary, and both symbiotic and free-

living; the most common on the Florida reef tract is *Palythoa caribbea*, referred to as "golden sea mat"

zone- an area or region considered as separate and distinct from others because of its designated use, plant or animal life, etc.

zoning- the act of partitioning areas of land or water into sections dedicated to specific purposes and activities

APPENDICES

Appendix A: Executive Order 13089: Coral Reef Protection

The United States Coral Reef Task Force was established by President William J. Clinton through Executive Order 13089 on June 11, 1998. The Order directs all federal agencies to protect coral reef ecosystems to the extent feasible and calls for additional actions to protect and restore valuable coral reefs.

This proposed action complies with this order by: (1) protecting one of the last remaining healthy coral reefs in the continental U.S., (2) establishing an ocean wilderness area encompassing some coral reef habitat, (3) coordinating with other relevant federal agencies to achieve comprehensive protection of the coral reef resources.

Appendix B: Executive Order 12898: Environmental Justice

On February 11, 1994, President Clinton issued Executive Order 12898, "Federal Actions to Address Environmental Justice in Minority Populations and Low-Income Populations." This Executive Order is designed to focus the attention of federal agencies on the human health and environmental conditions in minority communities and low-income communities.

The proposed action is not expected to adversely impact minority or low-income populations rather it is expected to have a positive impact on these and other groups as fish populations rebound outside of the reserve area. According to the socioeconomic impact analysis the proposed action will not disproportionately affect minorities or low-income groups over other groups. The ethnicity of the groups affected by the preferred alternative is: 78.1% White, 20.3% Hispanic, and 1.6% African American. The ethnicity of Monroe County in 1990 was: 72.1% White, 12.3% Hispanic, and 5.4% African American.

Draft Supplemental Environmental Impact Statement and Draft Supplemental Management Plan for the Tortugas Ecological Reserve

Appendix C. Regulations

This appendix provides the full text of each of the regulations listed in Table 28 that summarizes the impacts of the regulations on small businesses.

FKNMS regulations as amended for Tortugas Ecological Reserve

NOTE TO READER: The following are proposed draft regulations for the proposed Tortugas Ecological Reserve. These regulations would amend Part 922, Subpart P of the National Marine Sanctuary Program regulations. Asterisks (*) are a placeholder for existing regulatory language which is not duplicated here for the sake of brevity.

PART 922-NATIONAL MARINE SANCTUARY PROGRAM REGULATIONS

1. The authority citation for part 922 continues to read as follows:

Authority: 16 U.S.C. 1431 et seq.

2. §922.161 is revised to read as follows:

§ 922.161 Boundary.

The Sanctuary consists of an area of approximately 2900 square nautical miles (9,800 square kilometers) of coastal and ocean waters, and the submerged lands thereunder, surrounding the Florida Keys in Florida. Appendix I to this subpart sets forth the precise Sanctuary boundary.

3. In §922.162, definitions for "Length overall (LOA) or length," "Stem," and "Stern" are added alphabetically as follows:

```
§ 922.162 Definitions.
```

* * * * *

Length overall (LOA) or length means, as used in § 922.167 with respect to a vessel, the horizontal distance, rounded to the nearest foot (with 0.5 ft and above rounded upward), between the foremost part of the stem and the aftermost part of the

stern, excluding bowsprits, rudders, outboard motor brackets, and similar fittings or attachments (see Figure __ of this part).

* * * * *

Stem means the foremost part of a vessel, consisting of a section of timber or fiberglass, or cast, forged, or rolled metal, to which the sides of the vessel are united at the fore end, with the lower end united to the keel, and with the bowsprit, if one is present, resting on the upper end.

Stern means the aftermost part of the vessel.

- 4. In § 922.164, paragraphs (d)(1)(ii), (d)(1)(iii), (d)(1)(v) and (d)(1)(vi) are revised as follows:
 - § 922.164 Additional activity regulations by Sanctuary area

(d)***

(1)***

- (ii) Possessing, moving, harvesting, removing, taking, damaging, disturbing, breaking, cutting, spearing, or otherwise injuring any coral, marine invertebrate, fish, bottom formation, algae, seagrass or other living or dead organism, including shells, or attempting any of these activities except as authorized in paragraph d(1)(iii) of this section. However, fish, invertebrates, and marine plants may be possessed aboard a vessel in an Ecological Reserve or Sanctuary Preservation Area, provided such resources can be shown not to have been harvested within, removed from , or taken within, the Ecological Reserve or Sanctuary Preservation Area as applicable, by being stowed in a cabin, locker, or similar storage area prior to entering and during transit through such reserves or Areas, provided further that in an Ecological Reserve or Sanctuary Preservation Area located in Florida State waters, such vessel is in continuous transit through the Ecological Reserve or Sanctuary Preservation Area.
- (iii) Except for catch and release fishing by trolling in the Conch Reef, Alligator Reef, Sombrero Reef, and Sand Key Sanctuary Preservation Areas, and except for fishing in the Tortugas Ecological Reserve authorized by CFR Parts 622 and 635, fishing by any

means. However, gear capable of harvesting fish may be aboard a vessel in an Ecological Reserve or Sanctuary Preservation Area, provided such gear is not available for immediate use when entering and during transit through such Ecological Reserve or Sanctuary Preservation Area, and not presumption of fishing activity shall be drawn therefrom.

- (iv) ***
- (v) Anchoring in the Tortugas Ecological Reserve. In all other Ecological Reserves and Sanctuary Preservation Areas, placing any anchor in a way that allows the anchor or any portion of the anchor apparatus (including the anchor, chain or rope) to touch living or dead coral, or any attached living organism. When anchoring dive boats, the first diver down must inspect the anchor to ensure that it is not touching living or dead coral, and will not shift in such a way as to touch such coral or other attached organism. No further diving shall take place until the anchor is placed in accordance with these requirements.
- (vi) Except in the Tortugas Ecological Reserve where mooring buoys must be used, anchoring instead of mooring when a mooring buoy is available or anchoring in other than a designated anchoring area when such areas have been designated and are available.
 - 4. In § 922.164, paragraphs (d)(1)(viii) and (d)(1)(ix) are added to read as follows:
 - § 922.164 Additional activity regulations by Sanctuary area
 - * * * * *
 - (d)***
 - (1)***
 - (1)***
- (viii) Except for passage without interruption through the area, for law enforcement purposes, or for purposes of monitoring pursuant to paragraph (d)(2) of this section, entering the Tortugas Ecological Reserve without a valid access permit issued pursuant to § 922.167 or entering or leaving the Tortugas Ecological Reserve with a valid access permit issued pursuant to § 922.167 without notifying FKNMS staff at the Dry Tortugas National Park office by telephone or radio no less than 30 minutes and no more than 6 hours, before entering and upon leaving the Tortugas Ecological Reserve [Need DRTO telephone & radio numbers].

- (ix) Tying a vessel greater than 100 feet (30.48 meters) LOA, or tying more than one vessel (other than vessels carried on board a vessel) if the combined lengths would exceed 100 feet (30.48 meters) LOA, to a mooring buoy or to a vessel tied to a mooring buoy in the Tortugas Ecological Reserve.
 - 5. In § 922.164, paragraph (g) is revised to read as follows:
 - § 922.164 Additional activity regulations by Sanctuary area.
 - * * * * *
- (g) Anchoring on Tortugas Bank. Vessels 50 meters or greater in registered length, are prohibited from anchoring on the portion of Tortugas Bank within the Florida Keys National Marine Sanctuary west of the Dry Tortugas National Park that is outside of the Tortugas Ecological Reserve. The boundary of the area closed to anchoring by vessels 50 meters or greater in registered length is formed by connecting in succession the points at the following coordinates (based on the North American Datum of 1983):
 - (1) 24 deg.39.00'N 83 deg.06.00'W
 - (2) 24 deg.32.00'N 83 deg.00.05'W
 - (3) 24 deg.37.00'N 83 deg.06.00'W
 - (4) 24 deg.40.00'N 83 deg.06.00'W
 - (5) 24 deg.39.00'N 83 deg.06.00'W
 - 6. Revise the heading of § 922.166 to read as follows:
- § 922.166-Permits other than for access to the Tortugas Ecological Reserveapplication procedures and issuance criteria.
 - 7. Renumber § 922.167 as § 922.168 and revise it to read as follows:
- § 922.168-Certification of preexisting leases, licenses, permits, approvals, other authorizations, or rights to conduct a prohibited activity.
- (a) A person may conduct an activity prohibited by Secs. 922.163 or 922.164 if such activity is specifically authorized by a valid Federal, State, or local lease, permit, license,

approval, or other authorization in existence on July 1, 1997, or by any valid right of subsistence use or access in existence on July 1, 1997, provided that:

- (1) The holder of such authorization or right notifies the Director, in writing, within 90 days of July 1, 1997, of the existence of such authorization or right and requests certification of such authorization or right; for the area added to the Sanctuary by the boundary expansion for the Tortugas Ecological Reserve, the holder of such authorization or right notifies the Director, in writing, within 90 days of ______, 2000, of the existence of such authorization or right and requests certification of such authorization or right.
 - (2) The holder complies with the other provisions of this

Sec. 922.168; and

- (3) The holder complies with any terms and conditions on the exercise of such authorization or right imposed as a condition of certification, by the Director, to achieve the purposes for which the Sanctuary was designated.
- (b) The holder of an authorization or right described in paragraph (a) of this section authorizing an activity prohibited by Secs. 922.163 or 922.164 may conduct the activity without being in violation of applicable provisions of Secs. 922.163 or 922.164, pending final agency action on his or her certification request, provided the holder is in compliance with this Sec. 922.168.
- (c) Any holder of an authorization or right described in paragraph (a) of this section may request the Director to issue a finding as to whether the activity for which the authorization has been issued, or the right given, is prohibited by Secs. 922.163 or 922.164, thus requiring certification under this section.
- (d) Requests for findings or certifications should be addressed to the Director, Office of Ocean and Coastal Resource Management; ATTN: Sanctuary Superintendent, Florida Keys National Marine Sanctuary, P.O. Box 500368, Marathon, FL 33050. A copy of the lease, permit, license, approval, or other authorization must accompany the request.
 - (e) The Director may request additional information from the

certification requester as he or she deems reasonably necessary to condition appropriately the exercise of the certified authorization or right to achieve the purposes for which the Sanctuary was designated.

The information requested must be received by the Director within 45 days of the postmark date of the request. The Director may seek the views of any persons on the certification request.

- (f) The Director may amend any certification made under this Sec. 922.168 whenever additional information becomes available justifying such an amendment.
 - (g) Upon completion of review of the authorization or right and

information received with respect thereto, the Director shall communicate, in writing, any decision on a certification request or any action taken with respect to any certification made under this Sec. 922.168, in writing, to both the holder of the certified lease, permit, license, approval, other authorization, or right, and the issuing agency, and shall set forth the reason(s) for the decision or action taken.

- (h) Any time limit prescribed in or established under this Sec. 922.168 may be extended by the Director for good cause.
- (i) The holder may appeal any action conditioning, amending, suspending, or revoking any certification in accordance with the

procedures set forth in Sec. 922.50.

- (j) Any amendment, renewal, or extension made after July 1, 1997, to a lease, permit, license, approval, other authorization or right is subject to the provisions of Sec. 922.49.
 - 8. Add a new § 922.167 to read as follows:
 - § 922.167- Permits for access to the Tortugas Ecological Reserve.
- (a) A person may enter the Tortugas Ecological Reserve other than for passage without interruption through the reserve, for law enforcement purposes, or for purposes of monitoring pursuant to paragraph (d)(2) of § 922.164, if authorized by a valid access permit issued pursuant to § 922.167.
- (b) Access permits must be requested at least 72 hours but no longer than one month before the date the permit is desired to be effective. Access permits do not require written applications or the payment of any fee. Permits may be requested via telephone or radio by contacting FKNMS at any of the following numbers:

Key West office: telephone: (305) 292-0311

Marathon office: telephone: (305) 743-2437

The following information must be provided, as applicable:

- (i) Vessel name.
- (ii) Name, address, and telephone number of owner and operator.
- (iii) Name, address, and telephone number of applicant.
- (iv) USCG documentation, state license, or registration number.
- (v) Home port.
- (vi) Length of vessel and propulsion type (i.e. motor or sail).
- (vii) Number of divers.
- (viii) Requested effective date and duration of permit (2 weeks, maximum).
- (c) The Sanctuary Superintendent will issue a permit to the owner or to the owner's representative for the vessel when all applicable information has been provided. FKNMS will provide a permit number to the applicant and confirm the effective date and duration period of the permit. Written confirmation of permit issuance will be provided upon request.
 - 9. Revise Appendices I, IV, to Subpart P of Part 922 to read as follows:

Appendix I to Subpart P of Part 922--Florida Keys National Marine Sanctuary Boundary Coordinates

(Appendix Based on North American Datum of 1983)

The boundary of the Florida Keys National Marine Sanctuary--

(a) Begins at the northeasternmost point of Biscayne National Park located at approximately 25 degrees 39 minutes north latitude, 80

degrees 05 minutes west longitude, then runs eastward to the point at 25 degrees 39 minutes north latitude, 80 degrees 04 minutes west longitude; and

- (b) Then runs southward and connects in succession the points at the following coordinates:
 - (i) 25 degrees 34 minutes north latitude, 80 degrees 04 minutes west longitude,
- (ii) 25 degrees 28 minutes north latitude, 80 degrees 05 minutes west longitude, and
 - (iii) 25 degrees 21 minutes north latitude, 80 degrees 07 minutes west longitude;
 - (iv) 25 degrees 16 minutes north latitude, 80 degrees 08 minutes west longitude;
- (c) Then runs southwesterly approximating the 300-foot isobath and connects in succession the points at the following coordinates:
 - (i) 25 degrees 07 minutes north latitude, 80 degrees 13 minutes west longitude,
 - (ii) 24 degrees 57 minutes north latitude, 80 degrees 21 minutes west longitude,
 - (iii) 24 degrees 39 minutes north latitude, 80 degrees 52 minutes west longitude,
 - (iv) 24 degrees 30 minutes north latitude, 81 degrees 23 minutes west longitude,
 - (v) 24 degrees 25 minutes north latitude, 81 degrees 50 minutes west longitude,
 - (vi) 24 degrees 22 minutes north latitude, 82 degrees 48 minutes west longitude,
 - (vii) 24 degrees 37 minutes north latitude, 83 degrees 06 minutes west longitude,
 - (viii) 24 degrees 46 minutes north latitude, 83 degrees 06 minutes west longitude,

- (ix) 24 degrees 44 minutes north latitude, 81 degrees 55 minutes west longitude,
- (x) 24 degrees 51 minutes north latitude, 81 degrees 26 minutes west longitude, and
- (xi) 24 degrees 55 minutes north latitude, 80 degrees 56 minutes west longitude;
 - (d) Then follows the boundary of Everglades National Park in a

southerly then northeasterly direction through Florida Bay, Buttonwood Sound, Tarpon Basin, and Blackwater Sound;

- (e) After Division Point, then departs from the boundary of Everglades National Park and follows the western shoreline of Manatee Bay, Barnes Sound, and Card Sound;
- (f) then follows the southern boundary of Biscayne National Park to the southeasternmost point of Biscayne National Park; and
- (g) then follows the eastern boundary of Biscayne National Park to the beginning point specified in paragraph (a).

The shoreward boundary of the Florida Keys National Marine Sanctuary is the mean high-water mark except around the Dry Tortugas where the boundary is coterminous with that of the Dry Tortugas National Park, formed by connecting in succession the points at the following coordinates:

- (a) 24 degrees 34 minutes 0 seconds north latitude, 82 degrees 54 minutes 0 seconds west longitude;
- (b) 24 degrees 34 minutes 0 seconds north latitude, 82 degrees 58 minutes 0 second west longitude;
- (c) 24 degrees 39 minutes 0 seconds north latitude, 82 degrees 58 minutes 0 seconds west longitude;
- (d) 24 degrees 43 minutes 0 seconds north latitude, 82 degrees 54 minutes 0 seconds west longitude;

- (e) 24 degrees 43 minutes 32 seconds north latitude, 82 degrees 52 minutes 0 seconds west longitude;
- (f) 24 degrees 43 minutes 32 seconds north latitude, 82 degrees 48 minutes 0 seconds west longitude;
- (g) 24 degrees 42 minutes 0 seconds north latitude, 82 degrees 46 minutes, 0 seconds west longitude;
- (h) 24 degrees 40 minutes 0 seconds north latitude, 82 degrees 46 minutes 0 seconds west longitude;
- (i) 24 degrees 37 minutes 0 seconds north latitude, 82 degrees 48 minutes 0 seconds west longitude; and
- (j) 24 degrees 34 minutes 0 seconds north latitude, 82 degrees 54 minutes 0 seconds west longitude.

The Florida Keys National Marine Sanctuary also includes the area located within the boundary formed by connecting in succession the points at the following coordinates:

- (a) 24 degrees 33 minutes north latitude, 83 degrees 09 minutes west longitude,
- (b) 24 degrees 33 minutes north latitude, 83 degrees 05 minutes west longitude, and
 - (c) 24 degrees 18 minutes north latitude, 83 degrees 05 minutes west longitude;
- (d) 24 degrees 18 minutes north latitude, 83 degrees 09 minutes west longitude; and
 - (e) 24 degrees 33 minutes north latitude, 83 degrees 09 minutes west longitude.

Appendix IV to Subpart P of Part 922--Ecological Reserves Boundary
Coordinates

The Tortugas Ecological Reserve consists of two discrete areas, Tortugas North and Tortugas South.

The boundary of Tortugas North is formed by connecting in succession the points at the following coordinates:

Point	Latitude	Longitude	
(1)	24 deg.46'00" N	83 deg.06'00" V	W
(2)	24 deg.46'00" N	82 deg.54'00" V	W
(3)	24 deg.47'00" N	82 deg.48'00" V	W
(4)	24 deg.43'32" N	82 deg.48'00" V	W
(5)	24 deg.43'32" N	82 deg.52'00" V	W
(6)	24 deg.43'00" N	82 deg.54'00" V	W
(7)	24 deg.39'00" N	82 deg.58'00" V	W
(8)	24 deg.39'00" N	83 deg.06'00"	W
(9)	24 deg.46'00" N	83 deg.06'00" V	W
The boundary following coord	•	formed by connect	ing in succession the points a
Tortugas So	outh		
Point	Latitud	e Long	itude

(1)...... 24 deg.33'00" N..... 83 deg.09'00" W

Sanctuary-wide Prohibitions

The following sanctuary-wide regulations apply to boundary Alternatives III, IV and V because each of these alternatives includes areas currently outside the boundary of the Sanctuary. Some of these are more restrictive when applied to ecological reserves. The area within Alternative II is already subject to these regulations.

a. Mineral and hydrocarbon exploration, development and production.

"Exploring for, developing, or producing minerals or hydrocarbons within the Sanctuary."

This regulation codifies the prohibition contained in Section 6 (b) of the Florida Keys National Marine Sanctuary Protection Act (FKNMSPA, Pub.L. 101-605, Nov. 16, 1990, 104 Stat. 3089).

b. Removal of, injury to, or possession of coral or live rock.

- (i) Moving, removing, taking, harvesting, damaging, disturbing, breaking, cutting, or otherwise injuring, or possessing (regardless of where taken from) any living or dead coral, or coral formation, or attempting any of these activities, except as permitted under 50 CFR part 638.
- (ii) Harvesting, or attempting to harvest, any live rock from the Sanctuary, or possessing (regardless of where taken from) any live rock within the Sanctuary, except as authorized by a permit for the possession or harvest from aquaculture operations in the Exclusive Economic Zone, issued by the National Marine Fisheries Service pursuant to applicable regulations under the appropriate Fishery Management Plan, or as authorized by the applicable State authority of competent jurisdiction within the Sanctuary for live rock cultured on State submerged lands leased from the State of Florida, pursuant to applicable State law. See § 370.027, Florida Statutes and implementing regulations.

The purpose of this regulation is to protect and preserve an important resource of the Sanctuary. The damage to the resources of the Keys caused by the removal for resale or coral and live rock, from damage due to divers touching coral and live rock, and from vessels running aground are well documented. This was the primary reason for the designation of the Sanctuary by the FKNMSPA. The State of Florida already prohibits the taking of coral and live rock, as do the South Atlantic and Gulf of Mexico Fishery Management Councils. Live rock aquaculture, which may be conducted in Sanctuary waters outside ecological reserves pursuant to a State or Federal permit, will not be permitted in ecological reserves. Touching coral is also prohibited in ecological reserves.

c. Alteration of, or construction on, the seabed.

"Drilling into, dredging, or otherwise altering the seabed of the Sanctuary, or engaging in prop-dredging; or constructing, placing or abandoning any structure, material, or other matter on the seabed of the Sanctuary, except as an incidental result of:

Anchoring vessels in a manner not otherwise prohibited by this part (see $\S\S$ 922.163(a)(5)(ii) and 922.164(d)(1)(v));

- (ii) Traditional fishing activities not otherwise prohibited by this part;
- (iii) Installation and maintenance of navigational aids by, or pursuant to valid authorization by, any Federal, State, or local authority of competent jurisdiction;
- (iv) Harbor maintenance in areas necessarily associated with Federal water resource development projects in existence on July 1, 1997, including maintenance dredging of entrance channels and repair, replacement, or rehabilitation of breakwaters or jetties;
- (v) Construction, repair, replacement, or rehabilitation of docks, seawalls, breakwaters, piers, or marinas with less than ten slips authorized by any valid lease, permit, license, approval, or other authorization issued by any Federal, State, or local authority of competent jurisdiction."

The purpose of this regulation is to protect the seabed. Certain activities have been expressly exempted in order to lessen the costs on users of the Sanctuary. The exempted activities include the installation of navigational aids or mooring buoys.

d. Discharge or deposit of materials or other matter, except cooling water and engine exhaust.

- "(i) Discharging or depositing, from within the boundary of the Sanctuary, any material or other matter, except:
- (A) Fish, fish parts, chumming materials, or bait used or produced incidental to and while conducting a traditional fishing activity in the Sanctuary;
- (B) Biodegradable effluent incidental to vessel use and generated by a marine sanitation device approved in accordance with section 312 of the Federal Water Pollution Control Act, as amended, (FWPCA), 33 U.S.C. 1322 et seq.;
- (C) Water generated by routine vessel operations (*e.g.*, deck wash down and graywater as defined in section 312 of the FWPCA), excluding oily wastes from bilge pumping; or
 - (D) Cooling water from vessels or engine exhaust;
- (ii) Discharging or depositing, from beyond the boundary of the Sanctuary, any material or other matter that subsequently enters the Sanctuary and injures a Sanctuary resource or quality, except those listed in paragraph (a)(4)(i) (A) through (D) of this section and those authorized under Monroe County land use permits or under State permits."

This regulation has less exemptions than that for the Sanctuary waters located outside ecological reserves.

e. Operation of vessels.

- "(i) Operating a vessel in such a manner as to strike or otherwise injure coral, seagrass, or any other immobile organism attached to the seabed, including, but not limited to, operating a vessel in such a manner as to cause prop-scarring.
- (ii) Having a vessel anchored on living coral other than hardbottom in water depths less than 40 feet when visibility is such that the seabed can be seen.
- (iii) Except in officially marked channels, operating a vessel at a speed greater than 4 knots or in manner which creates a wake:
 - (A) Within an area designated idle speed only/no wake;
- (B) Within 100 yards of navigational aids indicating emergent or shallow reefs (international diamond warning symbol);

- (C) Within 100 feet of the red and white "divers down" flag (or the blue and white "alpha" flag in Federal waters);
 - (D) Within 100 yards of residential shorelines; or
 - (E) Within 100 yards of stationary vessels.
- (iv) Operating a vessel in such a manner as to injure or take wading, roosting, or nesting birds or marine mammals.
- (v) Operating a vessel in a manner which endangers life, limb, marine resources, or property."

These restrictions apply to the operation of all vessels, including personal water craft (PWC).

To a certain extent, these activities are already prohibited by existing laws and may result in violations of the Endangered Species Act (ESA) and the Marine Mammal Protection Act (MMPA) for certain Sanctuary resources. The restriction on operating a vessel in a manner which endangers life, limb, marine resources, and property is based primarily on existing restrictions in State law.

f. Conduct of diving/snorkeling without a flag.

"Diving or snorkeling without flying in a conspicuous manner the red and white 'divers down' flag (or the blue and white "alpha" flag in Federal waters)."

This prohibition is designed to prevent user conflicts and to protect the health and safety of diver/snorkelers from being damaged inadvertently by other Sanctuary users. The alternative of not including this regulation was rejected because it already mirrors Federal and State regulations already require the use of a dive flag and the regulation merely adopts existing requirements to be consistent.

g. Release of exotic species.

"Introducing or releasing an exotic species of plant, invertebrate, fish, amphibian, or mammals into the Sanctuary."

The damage to the Florida environment and to other areas of the United States from inadvertent or deliberate release of exotic species is well-known. The alternative of not

including this regulation was rejected because it mirrors Federal and State laws and adopts this rule to be consistent with them.

h. Damage or removal of markers.

"Marking, defacing, or damaging in any way or displacing, removing, or tampering with any official signs, notices, or placards, whether temporary or permanent, or with any navigational aids, monuments, stakes, posts, mooring buoys, boundary buoys, trap buoys, or scientific equipment."

The overall cost to managers of markers, their placement, and upgrade is not insignificant but is necessary for the safety of Sanctuary users and for the protection of fragile ecological areas. The alternative of not including this regulation was rejected since there is no cost associated with a prohibition on removing or damaging a marker. If a Sanctuary user damages a marker, it was felt that person should bear the costs of repair or replacement.

i. Movement of, removal of, injury to, or possession of Sanctuary historical resources.

"Moving, removing, injuring, or possessing, or attempting to move, remove, injure, or possess, a Sanctuary historical resource."

The regulation prohibits the removal or injury of Sanctuary historical resources. Permits will not be issued for recovery of historical resources in an ecological reserve or in any areas where coral or significant amounts of seagrass or other significant natural resources would be injured by recovery of submerged historical resources.

This regulation is more restrictive in an ecological reserve.

j. Take or possession of protected wildlife.

"Taking any marine mammal, sea turtle, or seabird in or above the Sanctuary, except as authorized by the Marine Mammal Protection Act, as amended, (MMPA), 16 U.S.C. 1361 et seq., the Endangered Species Act, as amended, (ESA), 16 U.S.C. 1531 et seq., and the Migratory Bird Treaty Act, as amended, (MBTA) 16 U.S.C. 703 et seq."

Taking or possessing protected wildlife is prohibited, except pursuant to permits, under a variety of statutes such as the Marine Mammal Protection Act and the Endangered Species Act. Civil penalties under the National Marine Sanctuary Act and the FKNMSPA will facilitate enforcement.

k. Possession or use of explosive or electrical discharges.

"Possessing, or using explosives, except powerheads, or releasing electrical charges within the Sanctuary."

This restriction is primarily to protect Sanctuary resources from non-selective destructive fishing practices. Use of explosives or electrical discharges to collect marine species already is prohibited in State waters by the State of Florida and by the National Marine Fisheries Service in Federal waters. This regulation remains in effect but is superceded by the more restrictive "no-take" regulation applicable to the ecological reserve.

l. Harvest or possession of marine life species.

"Harvesting, possessing, or landing any marine life species, or part thereof, within the Sanctuary, except in accordance with rules 46-42.001 through 46-42.003, 46-42.0035, and 46-42.004 through 46-42.007, and 46.42.009 of the Florida Administrative Code, reproduced in Appendix VIII to this subpart, and such rules shall apply mutatis mutandis (with necessary editorial changes) to all Federal and State waters within the Sanctuary."

This regulation remains in effect but is superceded by the more restrictive "no-take" regulation applicable to the ecological reserve.

m. Interference with law enforcement.

"Interfering with, obstructing, delaying or preventing an investigation, search, seizure, or disposition of seized property in connection with enforcement of the Acts or any regulation or permit issued under the Acts."

This regulation codifies the NMSA statutory prohibition and is intended to protect enforcement officers and the integrity of the enforcement process, including the collection of evidence.

Appendix D: Working Group Membership

	Name		Affiliation	Address	
Dr.	James	Bohnsack	NMFS, SE Fisheries	Miami	FL
			Science Center		
Mr.	Robert	Brock	Everglades National Park	Homestead	FL
Mr.	John	Brownlee	Recreational fisherman	Islamorada	FL
Maj.	Bruce	Buckson	Florida Marine Patrol	Tallahassee	FL
Mr.	Billy	Causey	Florida Keys National	Marathon	FL
			Marine Sanctuary		
Ms.	Felicia	Coleman	Gulf of Mexico Fishery	Tallahassee	FL
			Management Council		
Mr.	Ed	Conklin	Florida Dept. of	Tallahassee	FL
			Environmental Protection		
Mrs.	Fran	Decker	Citizen	Marathon	FL
Mr.	Don	DeMaria	Commercial Fisherman	Summerland	FL
				Key	
Mr.	Richard	Diaz	Commercial Fisherman	Key West	FL
Dr.	Nick	Funicelli	US Geological Survey	Gainesville	FL
Mr.	Peter	Gladding	Commercial Fisherman	Key West	FL
Mr.	Andy	Griffiths	Charter boat captain	Key West	FL
Ms.	Debra	Harrison	World Wildlife Fund	Marathon	FL
Mr.	Ben	Haskell	Florida Keys National	Marathon	Fl
			Marine Sanctuary		
Mr.	Dave	Holtz	Citizen	Key West	FL
Mr.	Tony	Iarocci	Commercial Fisherman	Grassy Key	FL
Dr	Joseph	Kimmel	National Marine Fisheries	St. Petersburg	FL
			Service		
Mr.	Don	Kincaid	Recreational diver	Key West	FL
Mr.	Peter	Moffitt	South Atlantic Fishery	Swansboro	NC
			Management Council		
Dr.	Erich	Mueller	Mote Marine Lab	Summerland	FL
				Key	
Dr.	Russ	Nelson	Florida Marine Fisheries	Tallahassee	FL
			Commission		
Mr.	Gene	Proulx	NOAA Office of Law	St. Petersburg	FL
			Enforcement		
Mr.	Alex	Stone	ReefKeeper International	Miami	FL
BMC	Bob	Thomas	U.S. Coast Guard	Key West	FL

Appendix E: List of agencies and persons consulted on boundary expansion and partial list of agencies and entities receiving DSEIS/DSMP

Department of Defense		
Department of Energy		
Environmental Protection Agency		
Department of Transportation		
Department of Interior		
Department of State		
Governor of Florida		
South Atlantic Fishery Management Council		
Gulf of Mexico Fishery Management Council		
U. S. House of Representatives, Committee on		
Commerce, Science and Transportation		
U.S. Senate, Committee on Resources		
Monroe County Board of County Commissioners		

Appendix F: Summary of public scoping comments on the ecological reserve

Public scoping meetings were held in October and November 1998 at the following locations: Washington, DC; Fort Myers, Florida; Miami, Florida; Marathon, Florida, and Key West, Florida. The purpose of these meetings was to solicit public comments on the idea of establishing an ecological reserve. A total of 223 comments were received: 89% of which were in support of the idea of establishing a reserve, 9% were opposed, and 2% were undecided. The following is a breakdown of the number of comments received on certain issues (note: the numbers are not additive as commenters commented on more than one issue).

Issues mentioned in support of reserve		
	# comments	
Should be a no-take area	69	
Include a portion of the Dry Tortugas N.P.	65	
Reserve should be large	60	
Protect a range of habitats	55	
Support protection (single statement)	46	
Enhance/protect fisheries	36	
Protect biodiversity	24	
Protect ecosystem structure/integrity	22	
Protect all life stages	16	
Important reference/baseline value	15	
Provide for monitoring and research	14	
Provide for future uses	10	
K.I.S.S. (keep regs. simple/consistent to avoid confusion)	10	
Provide for adequate enforcement	9	
Protect spawning stock/population age structure	7	
Maintain wilderness	7	

Draft Supplemental Environmental Impact Statement and Draft Supplemental Management Plan for the Tortugas Ecological Reserve

Replenishment of fisheries	6
Protect source of larvae	5
Protect seabirds	5
Provide for adequate education	5
Include Sherwood Forest	5
Should require reservations to enter area	4
No-entry at all	4
Include Riley's Hump	2
Allow sportfishing/catch and release	2
Protect genetic information	1
No-anchor at Sherwood Forest	1
Provide financial assistance	1
Allow snorkel/diving	1
Rotate reserves	1
Protect 50% of study area	1
Issues mentioned in opposition to reserve	
Don't restrict recreational fishers	8
Don't restrict access to public resource	4
Don't support reserve (single statement)	4
Already have a reserve (DRTO)	3
PERSONAL WATERCRAFT (neither opposed nor support)	
Don't restrict them	2
DEMOGRAPHICS	
Florida (outside of Monroe)	50%
Monroe County	28%
Out-of-state	22%

Appendix G. NMFS rationale for implementing the Tortugas Ecological Reserve

Document Reference #: NMFS/SER23:MB:10-28-99

FISHERIES MANAGEMENT:

• Implements ecosystem based management and utilizes the precautionary approach to marine resource utilization and protection. Currently, there are 49 species in the Gulf of Mexico whose stock condition is unknown; 5 species are overfished, and 2 are approaching an overfished condition (NMFS 1999).

FISH STOCK PROTECTION AND REBUILDING OF OVERFISHED STOCKS:

- Riley's Hump (proposed Tortugas South) is "the only known remaining area of mutton snapper (*Lutjanus analis*) spawning aggregations in U.S. Gulf of Mexico waters" (GMFMC 1993).
- Added protection for jewfish (*Epinephelus itajara*), Nassau grouper (*Epinephelus striatus*), speckled hind (*Epinephelus drummondhayi*), and warsaw grouper (*Epinephelus nigritus*) from incidental bycatch and release mortality.
- Would help to rebuild the overfished stocks of red snapper (*Lutjanus* campechanus), king mackerel (*Scomberomorus cavalla*), Nassau grouper, and jewfish.
- Increased reproductive success and larval transport via the Gulf of Mexico loop would benefit the southwest Florida fisheries for spiny lobster, stone crab, snapper and grouper fisheries.
- Protection of numerous managed and unmanaged species that currently are not afforded any spatial protection.

ESSENTIAL FISH HABITAT AND CORAL REEF PROTECTION:

• The proposed ecological reserve(s) are major adult year-round areas for gray snapper (*Lutjanus griseus*), cobia (*Rachycentron canadum*), and stone crab (*Menippe mercenaria*); adult year-round areas for spiny lobster (*Panulirus argus*), Spanish mackerel (*Scomberomorus maculatus*), king mackerel (*Scomberomorus cavalla*), greater amberjack (*Seriola dumerili*), and lesser amberjack (*Seriola fasciata*); nursery areas for

yellowtail snapper (*Ocyurus chrysurus*) and lane snapper (*Lutjanus synagris*); and an adult area during the summer for dolphin (*Coryphaena hippurus*) (GMFMC 1998).

- Fulfills Magnuson-Stevens Fishery Conservation and Management Act requirements to "...minimize to the extent practicable adverse effects on such habitat caused by fishing, and identify other actions to encourage the conservation and enhancement of such habitat..." (§303(a)(7)).
- The coral reefs of the Dry Tortugas are explicitly identified in the Gulf of Mexico Generic Amendment for Addressing Essential Fish Habitat Requirements and are "...critical elements of the Dry Tortugas system" (GMFMC 1998).
- Fulfills the objectives of the Fishery Management Plan for Coral and Coral Reefs of the Gulf of Mexico and South Atlantic "...to minimize adverse human impacts, to provide special management to particular habitat areas, to increase public awareness of the resource, and to provide a coordinated management regime" (GMFMC, SAFMC 1982).
- Fulfills the Presidential Coral Reef Initiative to protect coral reefs by mandating federal agencies to "...utilize their programs and authorities to protect and enhance the conditions of such ecosystems" (June 11, 1998).

RESEARCH:

• The proposed reserve(s) can serve as scientific controls for assessing impacts of exploitation and effects of fishing gear on habitat. No-take areas are essential in order to assess the impacts of exploitation on natural ecosystem structure and function.

BENEFICIAL ECONOMIC IMPACTS:

- Potential increase in Catch Per Unit Effort of spiny lobster and reef fish species, increasing economic benefits for the southern Florida commercial and recreational fishing communities.
 - Potential increase in eco-tourism (diving) spending in Florida Keys.

ECOLOGICAL RESERVE SELECTION:

• Proposed sites were developed by a working group consensus representing all impacted user groups and utilizing the best scientific evidence, local knowledge, and public input.

Appendix H: No-take Reserve Networks: Sustaining fishery populations and marine ecosystems

Copyright ©1999, American Fisheries Society. Republished and excerpted with permission.

By Steven N. Murray, Richard F. Ambrose, James A. Bohnsack, Louis W. Botsford, Mark H. Carr, Gary E. Davis, Paul K. Dayton, Dan Gotshall, Don R. Gunderson, Mark A. Hixon, Jane Lubchenco, Marc Mangel, Alec MacCall, Deborah A. McArdle, John C. Ogden, Joan Roughgarden, Richard M. Starr, Mia J. Tegner, and Mary M. Yoklavich

ABSTRACT

Improved management approaches are needed to reduce the rate at which humans are depleting exploited marine populations and degrading marine ecosystems. Networks of no-take marine reserves are promising management tools because of their potential to (1) protect coastal ecosystem structure and functioning, (2) benefit exploited populations and fisheries, (3) improve scientific understanding of marine ecosystems, and (4) provide enriched opportunities for non-extractive human activities. By protecting marine ecosystems and their populations, no-take reserve networks can reduce risk by providing important insurance for fishery managers against overexploitation of individual populations. Replicated reserves also foster strong scientific testing of fishery and conservation management strategies. Reserve networks will require social acceptance, adequate enforcement, and effective scientific evaluation to be successful. Processes for reserve establishment should accommodate adaptive management so boundaries and regulations can be modified to enhance performance. However, even well-designed reserve networks will require continued conservation efforts outside reserve boundaries to be effective. Establishing networks of no-take reserves is a process-oriented, precautionary management strategy that protects functional attributes of marine ecosystems. As an addition to fishery management practices and other conservation efforts, no-take reserve networks may improve the status of exploited populations while conserving marine resources for future generations.

Few of the world's coastal regions remain undisturbed by human activities (GESAMP 1991; NRC 1995; Vitousek *et al.* 1997). During the past century, America's coastal ecosystems have been changed by inputs of pollutants, modifications of watersheds, destruction of habitats, invasions of exotic species, and extractions of living resources (Suchanek 1994; Lubchenco *et al.* 1995; NRC 1995). Despite good intentions, existing efforts to manage and protect marine resources frequently are inadequate.

Many marine ecosystems show reduced biodiversity and other signs of degradation (Suchanek 1994; Lubchenco et al. 1995; NRC 1995). Moreover, many populations of exploited fish and invertebrates are declining in numbers and average size despite the efforts of fishery managers (FAO 1995; Roberts 1997; NRC 1999). In the United States, the tradition of open access and a lack of political will to change management strategies have inhibited implementation of effective measures to protect marine resources. Even marine ecosystems believed to be protected strongly, including many of those contained within U.S. marine sanctuaries and national parks, allow commercial and recreational fishing (Dugan and Davis 1993; McArdle 1997). Clearly, improved management approaches are required to sustain

fisheries and effectively protect U.S. marine ecosystems and the goods and services they provide. Here, we discuss the potential of networks of no-take marine reserves to protect fishery populations and marine ecosystems.

Fisheries

Globally, the use of marine fish stocks is at or near a sustainable limit, and many populations are currently overexploited (NRC 1999). More than 40% of the world's marine fishery populations is heavily to fully exploited, and 25% is classified as overexploited, depleted, or recovering (NRC 1999). In the last decade, this high exploitation rate has led to the partial or complete collapse of many of the world's fisheries, and new, unexploited populations are no longer available to replace depleted stocks (Vitousek et al. 1997). Even in countries with active fishery management, the regulatory process has not prevented overfishing of many stocks. For example, in the United States, 36% of fishery stocks with known status under federal purview was classified as overutilized based on 1992-1994 data, and only 20% was underutilized with the potential to be fished more heavily (NMFS 1996).

Fishing activities also harm more than targeted populations. Many individuals of nontargeted species are

killed incidentally as bycatch or discards and through the ghost-fishing of abandoned gear (NRC 1999). Global bycatch and discards between 1988 and 1990 amounted to approximately onethird of total landed biomass (Alverson et al. 1994), making the ecological consequence of bycatch and discard mortality a serious problem of modern fisheries management (Dayton et al. 1995; NRC 1999). Fishing also can change the genetic structure of exploited populations (Ricker 1981; Smith et al. 1991; Law et al. 1993). The selective removal of certain species by fishing can modify species interactions and result in changes that cascade throughout marine communities (Dayton et al. 1995; Hixon and Carr 1997; NRC 1999). Other fishing activities such as trawling and dredging disturb and alter seafloor habitats, and can modify the structure and diversity of benthic communities (Auster et al. 1996; Collie et al. 1997; Thrush et al. 1998).

Fishery management

Clearly, improved fishery management practices are needed to prevent overfishing and the serial depletion of exploited populations. Management of most fisheries is still based on single-species models despite the fact that multiple species are caught in almost every fishery (Mangel *et al.* 1996; Roberts 1997; NRC 1999). Existing single-species population models require a reliable time series of

survey and catch-at-age data to reconstruct trends in stock biomass and exploitation rates. However, it is seldom possible to develop accurate models because of inadequate data, difficulties in estimating critical model parameters, and problems in accounting for environmental variability and uncertainty. Although increasingly promoted by fishery scientists and managers, multispecies models require even more information than singlespecies models and still are subject to problems of parameter estimation and in accounting for large, unexpected disturbances (NRC 1999). Thus, it is difficult to model exploited populations, to evaluate the risk involved in any fishery management decision, and to know when management actions are truly working to sustain fishery stocks. This can be true even for well-studied fisheries with seemingly stable populations (Gordon and Munro 1996; Hall 1998; Lauck et al. 1998).

Consequently, fishery managers need to allow for uncertainties and to use caution when establishing sustainable catch levels to protect against overfishing (Mangel et al. 1996; Hall 1998; Lauck et al. 1998). Because overexploitation often takes years to detect, the mid-course corrections in catch or effort needed to sustain targeted stocks may not be implemented soon enough if landings are set too high (Dayton 1998). Current practices usually place the burden of

proof on fishery scientists by requiring overwhelming evidence of resource damage before limitations are placed on fisheries (Garcia 1994; Mangel et al. 1996; Botsford et al. 1997). However, even when the scientific evidence suggests that a fishery resource is being depleted, the political will to take a precautionary approach and restrict fishing is often lacking. Existing management practices also make it difficult to regulate new fisheries such as the commercial live-fish fishery off California, where fishing effort has increased ten-fold but catches only fourfold in the 1990s (Hardy 1996). Without immediate restrictions, this live-fish fishery may deplete many shallow-water West Coast fishes. Moreover, the removal of urchin-consuming California sheephead (Semicossyphus pulcher), a principal target of the live-fish fishery in southern California, could lead to destructive overgrazing by unfished urchin species in kelp forest communities (Dayton et al. 1998).

Other threats to marine ecosystems

Human activities other than fishing also threaten marine ecosystems. Landbased activities of an expanding human population harm marine ecosystems through the discharge of sediments, pesticides, sewage, industrial pollutants, and high concentrations of nutrients (Lubchenco *et al.* 1995; Agardy 1997;

Vitousek et al. 1997). Nearly 40% of the world's population is concentrated within 100 km of the sea (Cohen et al. 1997). In the United States, almost half of the population can be found in coastal regions that account for only 5% of the land, and this population is growing by more than 1% each year (Culliton et al. 1990; NOAA 1990). The development of U.S. waterfront property has led to extensive destruction and modification of natural coastal habitats, including more than 70% of the original wetlands in Maryland and Connecticut, and 90% in California (Dahl et al. 1991). With greater coastal population densities, more people visit the shore for educational and recreational activities such as fishing, tidepool exploring, swimming, diving, and collecting organisms. Evidence is accumulating that these activities can harm coastal ecosystems (Hawkins and Roberts 1992; Keough et al. 1993; Brosnan and Crumrine 1994) and that existing management practices need to be reconsidered.

Marine reserves

Restricting fishing in nursery and spawning grounds or closing areas to rebuild depleted stocks has long been part of fishery management practices (Fogarty 1999). The establishment of no-take reserves, and specifically no-take reserve networks, however, has not received much attention despite the potential of reserves to improve fishery stocks and to

fisheries and fishery support management. Marine reserves encompass less than one-quarter of 1% of the world's oceans, and only a fraction of these protected areas has been designated no-take reserves (McAllister 1996). Few no-take marine reserves exist in the United States. Planned networks of notake reserves have not been instituted in North America until recently, when a set of no-take reserves was established in the Florida Keys National Marine Sanctuary (Bohnsack 1998a). Even in Florida, however, the combined area of the reserves comprising the network consists of less than 0.5% of the sanctuary's waters (Ogden 1997). In California, notake reserves protect only 0.2% of state waters (McArdle 1997, 1998), and planned reserve networks do not exist.

Knowledge of requirements for effective marine reserves is less welldeveloped compared with terrestrial reserves, where a working theoretical framework exists for design and management (Simberloff 1988; Barrett and Barrett 1997). Because marine and terrestrial systems differ substantially, many of the management principles derived from terrestrial experiences are not applicable to marine reserves (Agardy 1997; Allison et al. 1998). Understanding the factors that determine population and community dynamics in marine systems is much more difficult than on land (Caley et al. 1996; Hixon 1998). For example, humans commercially exploit mostly plants and herbivores in terrestrial systems, whereas in the ocean predators are frequently targeted (Hixon and Carr 1997; Steneck 1998). Also, marine ecosystems are influenced to a much greater extent by variable, unpredictable physical processes (Agardy 1997; Botsford *et al.* 1997) and are more likely to experience decadal-scale shifts in physical conditions compared with their terrestrial counterparts (Steele 1991, 1998).

Moreover, because ocean currents transport organisms and materials great distances, marine sites are exposed to much broader regional influence than sites on land. Because many marine populations depend on larval recruitment from distant sources for replenishment (Roughgarden et al. 1994; Botsford et al. 1994; Palmer et al. 1996), sites providing sources of larvae and eggs need to be connected hydrographically to recipient sites to ensure the maintenance of local populations (Roberts 1998). The dependence of many marine populations on other areas for recruitment strongly underscores the need for multiple reserves that protect populations over regional scales (Ballantine 1995, 1997; Roberts 1998).

Benefits of no-take reserve networks

Protect ecosystem structure and functioning

Self-sustaining networks of marine reserves can potentially protect ecosystems by protecting habitats and communities from extractive activities that can lead to significant loss of biodiversity and changes in species interactions (Dayton et al. 1995; Boehlert 1996; Hixon and Carr 1997). Individual reserves can vary in design and management objectives (Agardy 1997), but effective networks that protect ecosystem structure and functioning should consist of a core of no-take reserves in which extraction of all living organisms is prohibited. In the absence of effective protection, many populations of predatory fish and other pelagic and continental shelf species already have been reduced to levels so low that they no longer perform their former ecological roles (Dayton et al. 1995, 1998; Pauly et al. 1998). Networks of no-take marine reserves can (1) help recover fishery populations; (2) eliminate mortality of nontargeted species within protected areas due to bycatch, discards, and ghost fishing; (3) protect reserve habitats from damage by fishing gear; and (4) increase the probability that rare and vulnerable habitats, species, and communities are able to persist.

Increase scientific understanding

Networks of no-take marine reserves can serve as sites for increasing scientific knowledge and understanding of marine ecosystems and their management. Without unexploited areas against which to measure change, scientists have little ability to fully evaluate the true impacts of fishing or other forms of human disturbance on marine populations and communities (Roberts 1997; Dayton et al. 1998). No-take reserve networks provide the required benchmark sites for separating effects of extractive human activities from those caused by natural shifts in physical regimes. This is important because natural oceanographic variability can significantly affect marine systems (NRC 1999) but can almost never be evaluated in the presence of cumulative effects of anthropogenic disturbance without benchmark sites (Dayton et al. 1995, 1998; Botsford et al. 1997). Baseline data from unfished stocks also can vastly improve estimates of population parameters for harvested species (Smith et al. 1999). The opportunity to improve understanding of marine ecosystems is particularly critical since modifications of physical, chemical, and biological systems by human activities are proceeding in new ways, at faster rates, and over larger spatial scales than ever before (Lubchenco 1998).

Enhance non-extractive human activities

No-take marine reserves create social and economic opportunities that otherwise would be impossible by supporting human activities dependent on minimally disturbed sites. These include activities such as wilderness experiences, ecotourism, scientific research, and advanced marine education. Other nonextractive activities also might be enhanced by no-take reserves, including diving, underwater photography, cultural and aesthetic uses, and environmental education. Many of these activities have substantial social and economic benefits that in some regions may even exceed the extractive uses of marine reserves (Dixon and Sherman 1990; Brock 1994; U.S. Department of Commerce 1996).

Benefit fishery populations

No-take reserve networks can directly and indirectly benefit exploited marine populations and fisheries. It has been repeatedly shown that the abundances, average sizes, and spawning biomass of exploited populations will rebound in no-take reserves (Rowley 1994; Bohnsack 1995; Roberts *et al.* 1995). These demographic changes are a predicted outcome of reserve protection because many fish and invertebrates live longer, reach greater body size, and produce significantly more eggs and larvae in the absence of fishing mortality (Bohnsack 1992, 1995; Roberts and

Polunin 1993). No other form of fishery management provides the opportunity for a segment of a fishery stock to realize its full ecological and demographic potential.

No-take marine reserves have the potential to enhance exploited populations and benefit fisheries by

- larvae Dispersing that replenish fishing grounds removed from reserve source populations (Carr and Reed Rowley 1993: 1994; Bohnsack 1998b); however, the degree of augmentation will depend on the species, oceanographic existing conditions, and the magnitude of fishing mortality outside protected areas (Carr and Reed 1993; Sladek Nowlis and Roberts 1999);
- Exporting biomass to adjacent fishing grounds in the form of emigrating juveniles and adults (Russ and Alcala 1989; Rowley 1994; Bohnsack 1998b); and
- Protecting portions of exploited stocks from genetic changes, altered sex ratios, and other disruptions caused by selective fishing mortality (Ricker 1981; Law *et al.* 1993; Bohnsack 1992,

1998b).

Support fisheries and fishery management

No-take marine reserves also can support and benefit fisheries and fishery management. Sound fisheries management must allow for effects of changing environmental conditions and uncertainty or inaccuracies in stock assessment and projected sustainable catch levels (Roberts 1997; Dayton 1998; Lauck *et al.* 1998). Refugia provided by sufficiently large, no-take reserve networks can

- 1. Decrease the likelihood of stock collapse because reserves can act as regional buffers against unanticipated fishing mortality, unforeseen management errors, or environmental changes (Bohnsack 1998b). Hence, reserve networks that partition targeted species into exploited and unexploited populations can be used as a bet-hedging strategy to reduce risk to fishery managers over regional scales (Roberts 1997; Dayton 1998; Lauck *et al.* 1998);
- 2. Accelerate the rate of recovery of overexploited populations because of the increased spawning stock located in reserves (Bohnsack 1998b);
- 3. Theoretically decrease variability in annual catches by augmenting some fishery stocks, especially when reserves are large, and fishing mortality is high outside reserve boundaries (Sladek Nowlis and Yoklavich 1998; Sladek Nowlis and Roberts 1999);
- 4. Serve as sites for collecting valuable fishery-independent data and for conducting fishery research that cannot be carried out in exploited areas (Lindeboom 1995); and
- 5. Prevent modification and degradation of critical marine habitat caused by fishing practices (Dayton *et al.* 1995; Allison *et al.* 1998).

Designing effective reserve networks

Certain guidelines apply to the design of any marine reserve network regardless of its geographic location (Table 1). First, the goals, objectives, and expectations of each reserve in the

network should be specified together with the species, communities, and habitats targeted for protection. Individual reserves can have different goals, but a reserve network should form a protective system that connects ecosystem functioning over regional scales. Thus, reserves forming the

network should be distributed along latitudinal, depth, or other environmental gradients, and protect representative species and habitat types found in different biogeographic regions. For example, reserve networks in California should include habitats such as nearshore coastal waters, offshore islands, the edges of the continental slope, submarine

canyons, and seamounts off the coast, whereas those in Florida should contain mangroves, seagrass beds, and coral reefs.

Table 1. Guidelines for developing functional reserve networks that link ecological processes (extended from Ballantine 1995, 1997).

- 1. Reserves should have clearly identified goals, objectives, and expectations.
- Clearly identify and describe the purposes of each reserve.
- Clearly identify the species, communities, and habitats to be protected.
- Clearly identify the projected role and contribution of each reserve to the network.
- 2. Reserves should represent a wide variety of environmental conditions.
- Locate reserves in each biogeographic region, in the path of major currents, and in major upwelling cells.
- Distribute reserves across latitudinal and depth clines in each biogeographic region.
- Design reserves to match the scale of ecological and oceanographic processes.
- Include representative habitat types and biotic communities.
- Consider habitat quality inside and outside each reserve.
- Establish reserves in areas with high and low levels of human disturbance.
- 3. Reserves should be replicated in each biogeographic region.
- Replicate reserves to protect similar habitats and biotic communities to maximize effectiveness and to guard against excessive damage from catastrophic events.
- Replicate reserves to ensure effective designs for experimental and monitoring studies.
- 4. Reserves should accommodate adaptive management.
- Develop flexible management practices to enable science-based revisions of reserve regulations and boundaries.
- Develop scientific research and monitoring programs to evaluate biological and social performance.
- Plan reserves to meet current and expected future needs.
- 5. Reserves should be of sufficient size to be self-sustaining.
- Design reserve networks so coverage is large enough to sustain populations after local catastrophic events.
- Make individual reserves large enough to limit deleterious edge effects and to facilitate enforcement.

The design of reserve networks should be based on knowledge of the natural systems, species' life cycles and habitat requirements, and existing conditions such as the degree of degradation or integrity of targeted habitats and populations. Individual reserve placement should take into account oceanographic conditions and major currents to maximize biological exchange among reserves and between adult and nursery habitats (Carr and Reed 1993; Carr and Raimondi 1998). For example, Pacific Coast reserves should include major upwelling cells that occur along the coast approximately every 100 km (Starr 1998) because the proximity of spawning adults to upwelling jets may be an important factor for dispersal and recruitment of several fish species, including rockfishes (Yoklavich et al. 1996; Morgan and Botsford 1998). In addition, eddies or counter currents near upwelling jets may enhance recruitment of invertebrates (Wing et al. 1995; Alexander and Roughgarden 1996; Bjorkstedt and Roughgarden 1997).

The type, distribution, and quality of habitats inside and outside reserve boundaries should be considered when locating individual marine reserves. Realizing the goal of improving fishing outside reserves requires suitable and sufficient habitat to support populations inside reserve boundaries, and the availability of appropriate habitat in

adjacent fishing grounds where stocks are to be extracted (Carr and Reed 1993; DeMartini 1993). Reserve sites should be chosen based on available historical data and expected ecological benefits. They can include regions that have been subjected to both high and low levels of human disturbance. Whereas pristine areas and lightly exploited populations often are regarded as excellent candidates for protection, highly degraded systems also offer opportunities to restore marine ecosystems (Agardy 1997; Roberts 1998). In fact, highly exploited areas such as those adjacent to urban population centers may show stronger responses to reserve designation (Sladek Nowlis and Roberts 1997), but their success will depend on protection against other forms of human disturbance (Allison et al. 1998).

Replication of reserves is important for risk management because multiple reserves can serve as a hedge against isolated catastrophic events that affect populations or destroy habitat. Moreover, given the spatial and temporal variation of environmental processes that influence larval survival, protection of similar habitats in multiple locations can increase the chances that reserves will improve recruitment of individual species (Roberts 1998; Starr 1998). Reserves also must be replicated over appropriate regional scales to facilitate the scientific research and monitoring programs needed to provide accurate biological and social feedback on performance (NRC 1995; Ballantine 1997). Replication strengthens statistical inference and is important for rigorously testing hypotheses on reserve functions. Hence, the availability of replicated reserves is crucial for science-based improvement of reserve design and for increasing knowledge of fundamental processes in changing marine systems.

The common approach of establishing small, isolated reserves compromises the ability to achieve most conservation objectives, including enhancing fishery populations and improving fisheries (Roberts 1998). Whereas individual reserves can differ in size depending on their purpose (Carr et al. 1998), to be self-sustaining, an effective network must include reserves of sufficient size and number to protect key habitats and species' populations regardless of what happens outside reserve boundaries. Effective networks could include (1) large reserves that protect a substantial portion (e.g., 20%-50%) of the spawning stock of a vulnerable species (e.g., Mangel 1998; Sladek Nowlis and Yoklavich 1998; Sladek Nowlis and Roberts 1999), (2) reserves that protect typical habitats and communities (e.g., 10%-20% of habitat coverage; Plan Development Team 1990), and (3) small reserves that protect critical, sensitive, or unique habitats, areas, or species.

Although more information about reserve size and the optimal distances for spacing reserves is needed to design networks that meet many management objectives, the best way to gather this information is to implement reserve systems and study how they function. Therefore, initial attempts to establish reserve sizes and locations must be based on reserve goals and the best available scientific data and models. Better guidance for reserve design will be possible when results from research performed in reserves become available, and when new scientific data on critical parameters such as recruitment and dispersal are obtained for populations targeted for protection. In the interim, the previously described lines of reasoning provide a strong rationale for significantly expanding the small, insufficient amount of marine habitat now being protected by no-take reserves if the goal is to enhance fishery populations (NRC 1999). Additionally, estimates of the habitat and home-range requirements for protecting spawning stocks (Bohnsack 1994; Starr 1998), and models of adult spillover (Polacheck 1990; DeMartini 1993) and larval export (Quinn et al. 1993; Sladek Nowlis and Roberts 1997, 1999) consistently support the need for a sizable increase in reserve areas that exclude fishing.

To be effective in the long term, reserve networks must be founded on adaptive resource management, where design modifications can be made using feedback loops between science and management (Agardy 1997; Allison *et al.* 1998). Improved scientific understanding of network function can lead to changes in the boundaries, locations, and regulations of individual reserves in an effort to better attain reserve goals. Therefore, effective scientific research and monitoring programs must be developed together with the establishment of reserve networks.

Reserve evaluation

To achieve desired goals, reserves and reserve networks must be both properly designed and evaluated (Carr Raimondi 1998). Improper evaluation or misunderstanding of reserve goals can lead to inaccurate perceptions of reserve performance. For example, well-designed reserves might make important contributions to the larval replenishment of exploited populations, but flawed methods of evaluation (e.g., poor measures of recruitment. measurements at inappropriate temporal or spatial scales, and low statistical power to detect changes) can fail to demonstrate their positive effects. Similarly, reserves also may protect some species but not others such as abalone and sea urchins in the presence of sea otters (Parker and Kalvass 1992; Karpov and Tegner 1992) or some fish populations under heavy predation by pinnipeds (Schmitt, et al.

1995). If the status of such a species forms the foundation for reserve evaluation, reserve performance may be perceived as unsatisfactory when, in fact, reserves have protected ecosystem functioning and increased regional abundances of other fishery stocks and populations. Timely and rigorous evaluation of reserve performances is essential if reserves are to function as effective management tools. If a reserve fails to yield expected results, and this failure is not detected in a timely manner, a false sense of insurance can be imparted to managers, user groups, and society. This mistaken security may jeopardize the future not only of an individual reserve, but also of regional policy, when reserve failure is ultimately detected (Carr and Raimondi 1998). For example, misperceptions of reserve protection might lead to resource collapse and environmental degradation if other management strategies have been relaxed or if fishing intensity has been allowed to expand or intensify outside reserve boundaries.

Strong scientific evaluation of reserve performance can be challenging because of difficulties in implementing rigorous statistical procedures to detect reserve effects over a large range of spatial and temporal scales. The inherent variability of marine systems can hinder the ability to detect, for example, a statistically significant increase in fish abundance within a reserve relative to

reference areas, or reserve contributions to the larval recruitment of fishery stocks outside reserve boundaries. This problem emphasizes the need to develop stronger empirical and analytical approaches for evaluating reserve success. Modeling approaches to reserve evaluation will encounter many of the same problems that make parameter estimation difficult when employing typical models for assessing fishery stocks. Clearly, much greater scientific attention will be required to develop successful models (and model parameterization).

Social considerations

Social attitudes, economic concerns, institutional structures, and political processes must be considered to establish effective marine reserve networks. The potential for reserve networks to serve as successful resource management tools will be limited if the ways people value and use resources associated with reserves are not taken into account (Fiske 1992). This is because resource users frequently resist establishment of marine reserves or other conservation measures that restrict human activities. Part of this resistance is because the goals and economic and social benefits of marine reserves often are not well articulated by those promoting reserve protection or well understood by users who resist reserve establishment.

Restriction, termination, or displacement of activities such as fishing,

oil development, and pollutant discharge involve real and perceived socioeconomic costs that must be weighed against the expected benefits of creating reserves. Other issues that must be considered when assessing the potential benefits of reserve networks include the uncertainties of traditional fishery management; the magnitude of human impact on ocean ecosystems; and the importance of intact, functioning marine ecosystems. Because a critical goal of no-take reserve networks is to protect and sustain ecosystem functioning, the value of such functions must be recognized before benefits can be fully appreciated. However, a societal problem is the failure to appreciate the importance of ecosystem goods and services (Peterson and Lubchenco 1997), in part because most user groups focus only on extracting tangible marine products over short time scales. Moreover, a mismatch between operative scales for ecological, time socioeconomic, and political processes can result in inaccurate expectations of the time-course for reserve outcomes to be realized. For example, considering the longevity and erratic recruitment of many rockfishes, it might be decades before reserve benefits to rockfish stocks outside reserve areas can be demonstrated (Yoklavich 1998). Such a lag would be perceived as too long for most fishers whose social and economic well-being is contingent on shorter schedules. Distinguishing real from perceived costs and weighing short- against long-term costs and benefits are issues that must be addressed when a reserve network is being established.

Knowledge of human systems can be used to anticipate potential support and opposition to establishing marine reserve networks or locating individual reserve sites. Recognition of the need for reserves, particularly in more remote settings, often comes from outside local communities (Wells and White 1995), but sociopolitical inertia can be difficult to overcome without adequate local support. Local individuals, groups, and institutions can greatly assist efforts to design and manage reserves (Johannes 1982; Fiske 1992; Walters and Butler 1995). Additionally, local or "traditional" knowledge of natural conditions can complement scientific knowledge and often provide otherwise unavailable and important information (Inglis 1993; Neis 1995). Institutional planning and coordination also are essential among local, state, and federal agencies (Agardy 1997).

Too often, U.S. reserves have been initiated by the public or special interest groups in response to a perceived opportunity or threat and created in the absence of a larger, regional plan. In California, this bottom-up tradition has resulted in a poorly designed, fragmented collection of individual reserves with unmatched or unclear objectives and

weakly defined management goals (McArdle 1997, 1998). To develop effective reserve networks, better planning and adequate governmental mechanisms for creating functional reserves must be achieved, including structures that facilitate coordination among U.S. agencies with overlapping jurisdictions.

The success of no-take reserves depends on compliance with regulations (e.g., Causey 1995; Ticco 1995; Proulx 1998), yet too often reserve management and enforcement practices have been weak (Beatley 1991; Alder 1996). Reserves may create incentives for some to break rules, especially if social or legal institutions are inadequate. This is because poaching can have high payoffs when reserves successfully protect valuable fishery populations such as abalone (Tegner et al. 1992, 1996). Compliance can be voluntary but in many cases may occur only with realistic levels of enforcement by responsible agencies and the threat of meaningful penalties for poaching. For example, in southern California, where most rocky shores are easily accessible, unlawful collecting and poaching of intertidal organisms have been widespread in existing reserves because enforcement has been virtually nonexistent (Murray 1998).

Granting exceptions to restrictions can compromise the performance of notake reserves or reserve networks. Fishers

frequently resist plans to establish reserves that eliminate fishing and often cite a lack of evidence in support of reserve benefits. However, the burden of proof should be shifted, with fishing exemptions granted only in certain cases (e.g., fishing for migratory species, subsistence fishing by indigenous peoples using traditional or equivalent gear) where it can be shown that extractive activities will not prevent reserves from achieving their conservation goals. In some cases, it even may be necessary to restrict or limit nonextractive recreational activities. Because marine reserves can attract human visitors, increases in nonextractive use also can damage resources and potentially compromise reserve performance (Broome and Valentine 1993).

Conclusions

Impacts of human disturbance on marine ecosystem services and sustainability, including overfishing, are well documented (NRC 1995, 1999; Vitousek *et al.* 1997). Changes in ecosystem structure and functioning, and declines in exploited marine populations become even more likely as the pressures of fishing and other human activities increase. Moreover, fisheries and environmental managers are being challenged by marine systems that are changing in new and unpredictable ways, ranging from broad climatic changes (NRC 1999) to the more-regional

cumulative impacts of human activities (Lubchenco 1998). Declining trends in the health of America's fishery populations and marine ecosystems need to be offset by improved management approaches. Continued depletion of many exploited populations and reductions in marine biodiversity are likely outcomes if existing practices are maintained as the principal vehicles for managing fisheries and protecting marine ecosystems (Ludwig et al. 1993; Boehlert 1996). Improvements in fishery data and models, and the advocacy of more precautionary approaches toward establishing sustainable catch levels are needed, but alone they may be insufficient to significantly improve the status of many exploited populations.

Marine reserves are receiving increasing attention and have been identified as a viable management strategy for promoting the sustainable use of ocean resources (Costanza et al. 1998: NRC 1999). No-take reserve networks offer opportunities to improve the status of exploited populations, benefit fisheries management, and increase understanding of marine ecosystems. By protecting resident populations and ecosystem functioning, networks of no-take reserves provide a precautionary approach for managing wild resources. Reserve populations ensure against inaccuracies and inherent uncertainties in fishery models as well as unpredictable fluctuations in fishery stocks (Hall 1998;

Lauck *et al.* 1998). No-take reserve networks might enhance and make more stable the landings of many fishery populations throughout the long term compared with existing practices (Sladek-Nowlis and Roberts 1997). Besides directly benefitting exploited stocks, effective reserves add an ecosystem-based management tool that focuses on processes and functioning, and extends fishery and conservation benefits beyond individual targeted populations (Agardy 1997; Roberts 1998; NRC 1999).

The degree to which no-take reserve networks can improve a fishery will be difficult to predict but will be based on characteristics of the species being protected and the network design. Nevertheless, a sufficient theoretical framework now exists for designing reserve networks in the United States. The short-term negative socioeconomic effects of implementing no-take reserve networks should be less than the longterm repercussions of overfishing, including the disruptions that result from stock collapses. Short-term reductions in fishery landings, and the resulting social and economic adjustments required by fishers, may be mitigated partially by phasing in reserves to distribute the loss of fishing grounds and related catches throughout several years. During this period the benefits obtained from reserves may begin to offset losses due to displacement of fishing activities (Sladek Nowlis and Roberts 1997).

Bvprotecting targeted untargeted populations from extractive activities, no-take reserve networks also provide areas with intact ecosystems that enhance opportunities to build scientific understanding of complex marine processes. Without no-take reserve networks, fewer opportunities will be available to investigate and understand marine ecosystem functioning and to use this knowledge to improve fisheries management and conservation measures. Public access to reserves can increase the types and quality of many important nonextractive human activities that require minimally disturbed areas such as education, ecotourism, photography, recreational diving, fish watching, cultural activities, and wilderness enjoyment (Bohnsack 1998b). The economic and social benefits of nonextractive uses of a reserve in many cases can exceed its extractive value (Dixon and Sherman 1990; Brock 1994; U.S. Department of Commerce 1996). Although high levels of nonextractive use significantly affect coastal populations (Brosnan and Crumrine 1994; Addessi 1995; Keough and Quinn 1998), these effects can be offset where necessary (e.g., easily accessible urban shores and popular shallow-water reefs) by restricting or limiting public access and through public education. Public acceptance, a requirement for reserve

success, can be strong with local support, education, direct experience, and adequate enforcement (Fiske 1992; Wolfenden *et al.* 1994; Ballantine 1995).

No-take reserve networks can complement existing management practices, improve efforts to interrupt declining trends in fishery populations, and help preserve marine ecosystems for future generations. However, reserve networks can only supplement other management policies because ocean currents move across reserve boundaries (Allison et al. 1998), and on-site managers cannot control characteristics of reserve waters or recruitment of reserve populations dependent on sources outside reserve boundaries. Individual reserves or reserve networks cannot alone produce desired fishery and conservation outcomes (Roberts 1998; NRC 1999). The effectiveness of even well-designed reserve networks must depend on conservation and fishery management efforts undertaken outside reserve boundaries (Agardy 1997; Allison et al. 1998; Fogarty 1999).

Author affiliations:

Steven N. Murray is a professor of biology, Department of Biological Science, California State University, Fullerton, CA 92834-6850. Richard F. Ambrose is director, Environmental Science and Engineering Program, University of California, Los Angeles. James A. Bohnsack is a research fishery

biologist, NOAA/NMFS, Miami, Florida. Louis W. Botsford is a professor of and fisheries biology; wildlife Department of Wildlife, Fish, and Conservation Biology; University of California, Davis, Mark H. Carr is an assistant professor, Department of Biology, University of California, Santa Cruz. Gary E. Davis is senior scientist, Channel Islands National Park, Ventura, California. Paul K. Dayton is a professor of marine ecology, Scripps Institution of Oceanography, University of California, San Diego. Dan Gotshall, of Sea Challengers in Monterey, is a senior marine biologist who retired from the California Department of Fish and Game. Don R. Gunderson is a professor, School of Fisheries, University of Washington, Seattle. Mark A. Hixon is a professor of marine ecology, Department of Zoology, Oregon State University (OSU), Corvallis. Jane Lubchenco is the Wayne and Gladys Valley professor of marine biology and distinguished professor of zoology, OSU. Marc Mangel is a professor of environmental studies and marine sciences, Department Environmental Studies, University of California, Santa Cruz. Alec MacCall is chief, Groundfish Analysis Branch, NMFS, Tiburon Laboratory, California. Deborah A. McArdle is a marine advisor, University of California Sea Grant Extension Program, Santa Barbara. John C. Ogden is director, The Florida Institute of Oceanography, Petersburg. Joan Roughgarden is a professor of population biology, Biological Science, Stanford University, California. Richard M. Starr is a marine advisor, University of California, Sea Grant Extension Program, Moss Landing. Mia J. Tegner is a research marine biologist, Scripps Institution of Oceanography, University of California, San Diego. Mary M. Yoklavich is a research fishery biologist, NMFS, Pacific Fisheries Environmental Laboratory, Pacific Grove, California.

References

Addessi, L. 1995. Human disturbance and long-term changes on a rocky intertidal community. Ecol. Appl. 4:786-797.

Agardy, M. T. 1997. Marine protected areas and ocean conservation. Academic Press, San Diego, California.

Alder, J. 1996. Costs and effectiveness of education and enforcement, Cairns Section of the Great Barrier Reef Marine Park. Environ. Manag. 20:541-551.

Alexander, S. E., and J. Roughgarden. 1996. Larval transport and population dynamics of intertidal barnacles: a coupled benthic/oceanic model. Ecol. Monogr. 66:259-275.

Allison, G. W., J. Lubchenco, and M. H. Carr. 1998. Marine reserves are necessary but not sufficient for marine conservation. Ecol. Appl. 8(Supplement):S79-S92.

Alverson, D. L., M. H. Freeberg, S. A. Murawski, and J. G. Pope. 1994. A global assessment of fisheries bycatch and discards. Fisheries Tech. Pap. No. 339. Food and Agriculture Organization, Rome.

Archibald, C., W. Shaw, and B. M. Leaman. 1981. Growth and mortality estimates of rockfishes (Scorpaenidae) from B.C. coastal waters 1977-1979. Can. Tech. Rep. Fish. Aquat. Sci., No. 1048.

Auster, P. J., R. J. Malatesta, R. W. Langton, L. Watling, P. C. Valentine, C. L. S. Donaldson, E. W. Langton, A. N. Shepard, and I. G. Babb. 1996. The impacts of mobile fishing gear on seafloor habitats of the Gulf of Maine (Northwest Atlantic). Implications for conservation of fish populations. Rev. Fisheries Sci. 4:185-202.

Ballantine, W. J. 1995. Networks of "notake" marine reserves are practical and necessary. Pages 13-20 in N. L. Shackel and J. H. M. Willison, eds. Marine protected areas and sustainable fisheries. Science and Management of Protected Areas Association, Wolfville, Nova Scotia.

_____. 1997. 'No-take' marine reserve networks support fisheries. Pages 702-706 in D. A. Hancock, D. C. Smith, A. Grant, and J. P. Beumer, eds. Developing and sustaining world fisheries resources: the state and management. 2nd World Fisheries Congress, Brisbane, Australia.

Barrett, N. E., and J. P. Barrett. 1997.
Reserve design and the new conservation theory.
Pages 236-251 in S. T. A. Pickett, R. S. Ostfeld,
M. Shachak, and G. E. Likens, eds. The
ecological basis of conservation: heterogeneity,
ecosystems, and biodiversity. Chapman and Hall,
New York.

Beatley, T. 1991. Protecting biodiversity in coastal environments. Coast. Manag. 19:1-19.

Bjorkstedt, E., and J. Roughgarden. 1997. Larval transport and coastal upwelling: an application of HF radar in ecological research. Oceanography 10:64-67.

Boehlert, G. W. 1996. Biodiversity and the sustainability of marine fisheries. Oceanography 9:28-35.

Bohnsack, J. A. 1992. Reef resource habitat protection: the forgotten factor. Marine Recreational Fisheries 14:117-129.

1994. How marine fishery reserves
can improve reef fisheries. Proc. Gulf Caribb.
Fish. Inst. 43:217-241.

_____. 1995. Maintenance and recovery of reef fishery productivity. Pages 283-313 in N. V.

C. Polunin, and C. M. Roberts, eds. Management of reef fisheries. Chapman and Hall, London.

_____. 1998a. Marine reserves: lessons from Florida. Pages 89-99 in M. M. Yoklavich, ed. Marine harvest refugia for West Coast rockfish: a workshop. NOAA-TM-NMFS-SWFSC-255, La Jolla, California.

_____. 1998b. Application of marine reserves to reef fisheries management. Aust. J. Ecol. 23:298-304.

Botsford, L. W., C. L. Moloney, A. Hastings, J. L. Largier, T. M. Powell, K. Higgins, and J. F. Quinn. 1994. The influence of spatially and temporally varying oceanographic conditions on meroplanktonic metapopulations. Deep-Sea Res. 41:107-145.

Botsford, L. W., J. C. Castilla, and C. H. Peterson. 1997. The management of fisheries and marine ecosystems. Science 277:509-515.

Brock, R. E. 1994. Beyond fisheries enhancement: artificial reefs and ecotourism. Bull. Mar. Sci. 55:1181-1188.

Broome, G., and P. Valentine. 1993. Principles of social impact assessment and its application to managing the Great Barrier Reef. (Cooperative Research Centres) Reef Research Centre, Townsville, Australia.

Brosnan, D. M., and L. L. Crumrine. 1994. Effects of human trampling on marine rocky shore communities. J. Exp. Mar. Biol. Ecol. 177:79-97.

Caley, M. J., M. H. Carr, M. A. Hixon, T. P. Hughes, G. P. Jones, and B. A. Menge. 1996. Recruitment and the local dynamics of open marine populations. Ann. Rev. Ecol. Syst. 27:477-500.

Carr, M. H., and P. T. Raimondi. 1998. Concepts relevant to the design and evaluation of fishery reserves. Pages 27-31 in M. M. Yoklavich, ed. Marine harvest refugia for West Coast rockfish: a workshop. NOAA-TM-NMFS-SWFSC-255, La Jolla, California.

Carr, M. H., and D. C. Reed. 1993. Conceptual issues relevant to marine harvest refuges: examples from temperate reef fishes. Can. J. Fish. Aquat. Sci. 50:2019-2028.

Causey, B. D. 1995. Enforcement in marine protected areas. Pages 119-148 in S. Gubbay, ed. Marine protected areas. Principles and techniques for management. Chapman and Hall, London.

Cohen, J. E., C. Small, A. Mellinger, J. Gallup, and J. Sachs. 1997. Estimates of coastal populations. Science 278:1211-1212.

Collie, J. S., G. A. Escanero, and P. C. Valentine. 1997. Effects of bottom fishing on the benthic megafauna of Georges Bank. Mar. Ecol. Progr. Ser. 155:159-172.

Costanza, R., F., and 15 coauthors. 1998. Principles for sustainable governance of the oceans. Science 281:198-199.

Culliton, T. J., M. A. Warren, T. R. Goodspeed, D. G. Remer, C. M. Blackwell, and J. MacDonough. 1990. Fifty years of population change along the nation's coast. Second report of the coastal trend series. Office of Oceanography and Marine Assessment, National Oceanic and Atmospheric Administration, Washington, DC.

Dahl, T. E, C. E. Johnson, and W. E. Frayer. 1991. Status and trends of wetlands in the coterminous United States mid-1970's to mid-1980's. U.S. Department of Interior, U.S. Fish and Wildlife Service, Washington, DC.

Dayton, P. K. 1998. Reversal of the burden of proof in fisheries management. Science 279:821-822.

- Dayton, P. K., S. F. Thrush, M. T. Agardy, and R. J. Hofman. 1995. Environmental effects of marine fishing. Aquat. Conserv. Mar. Freshw. Ecosyst. 5:205-232.
- Dayton, P. K., M. J. Tegner, P. B. Edwards, and K. L. Riser. 1998. Ghost communities and the problem of reduced expectation in kelp forests. Ecol. Appl. 8:309-322.
- DeMartini, E. E. 1993. Modeling the potential of fishery reserves for managing Pacific coral reef fishes. Fish. Bull. 91:414-427.
- Dixon, J. A., and P. B. Sherman. 1990. Economics of protected areas: a new look at benefits and costs. Island Press, Washington DC.
- Dugan, J. E., and G. E. Davis. 1993. Applications of marine refugia to coastal fisheries management. Can. J. Fish. Aquat. Sci. 50:2029-2042.
- FAO (Food and Agriculture Organization). 1995. The state of world fisheries and aquaculture. United Nations FAO, Rome.
- Fiske, S. J. 1992. Sociocultural aspects of establishing marine protected areas. Ocean Coast. Manag. 17:25-46.
- Fogarty, M. J. 1999. Essential habitat, marine reserves, and fishery management. Trends Ecol. Evol. 14:133-134.
- Garcia, S. M. 1994. The precautionary principle: its implications in capture fisheries management. Ocean Coast. Manag. 22:99-125.
- Gordon, D. V., and G. Munro, eds. 1996. Fisheries and uncertainty: a precautionary approach to resource management. University of Calgary Press, Calgary.
- Hall, S. J. 1998. Closed area for fisheries management—the case consolidates. Trends Ecol. Evol. 13:297-298.

- Hardy, R. 1996. Management and assessment of rockfish resources in Central California. Annual performance report. Federal Aid in Sport Fish Restoration Act. California Department of Fish and Game, Marine Resources Division, Monterey, California.
- Hawkins, J. P., and C. M. Roberts. 1992. A direct test of the effects of protective management on abundance and yield of tropical marine resources. J. Conseil Int. l'Explor. Mer 47:40-47.
- Hixon, M. A. 1998. Population dynamics of coral-reef fishes: controversial concepts and hypotheses. Aust. J. Ecol. 23:192-201.
- Hixon, M. A., and M. H. Carr. 1997. Synergistic predation, density dependence, and population regulation in marine fish. Science 277:946-949.
- Inglis, J., ed. 1993. Traditional ecological knowledge: concepts and cases. International Program on Traditional Ecological Knowledge: International Development Research Centre, Ottawa.
- Johannes, R. E. 1982. Traditional conservation methods and protected marine areas in Oceania. Ambio 11:258-261.
- Karpov, K. A., and M. J. Tegner. 1992. Abalones. Pages 33-36 in W. S. Leet, C. M. Dewees, and C. W. Haugen, eds. California's living marine resources and their utilization. California Sea Grant Extension Publication UCSGEP-92-12, Davis, California.
- Keough, M. J., G. P. Quinn, and A. King. 1993. Correlations between human collecting and intertidal mollusc populations on rocky shores. Conserv. Biol. 7:378-390.
- Keough, M. J., and G. P. Quinn. 1998. Effects of periodic disturbances from trampling

on rocky intertidal algal beds. Ecol. Appl. 8:141-161.

Lauck, T., C.W. Clark, M. Mangel, and G.R. Munro. 1998. Implementing the precautionary principle in fisheries management through marine reserves. Ecological Applications 8(1) Supplement, S72-S78.

Law, R., J. M. McGlade, and T. K. Stokes, eds. 1993. The exploitation of evolving resources: proceedings of an international conference held at Julich, Germany, 3-5 September 1991. Lecture notes in biomathematics, Volume 99. Springer-Verlag, Berlin.

Lindeboom, H. J. 1995. Protected areas in the North Sea: an absolute need for future marine research. Helgoländer Meeresunters. 49: 591-602.

Lubchenco, J. 1998. Entering the century of the environment: the need for a new social contract for science. Science 279:491-497.

Lubchenco, J., G. W. Allison, S. A.
Navarrete, B. A. Menge, J. C. Castilla, O. Defeo,
C. Folke, O. Kissakin, T. Norton, and A. M.
Wood. 1995. Coastal systems. Pages 370-381 in
United Nations Environmental Programme, ed.
Global biodiversity assessment. Cambridge
University Press, Cambridge.

Ludwig, D., R. Hilborn, and C. Walters. 1993. Uncertainty, resource exploitation, and conservation: lessons from history. Science 260:17-18.

Mangel, M. 1998. No-take areas for sustainability of harvested species and a conservation invariant for marine reserves. Ecology Letters 1:87-90.

Mangel, M., and 41 coauthors. 1996. Principles for the conservation of wild living resources. Ecol. Appl. 6:338-362.

McAllister, D. E. 1996. The status of the world ocean and its biodiversity. Ocean Voice International, Ottawa.

McArdle, D. A. 1997. California Marine Protected Areas. Publication No. T-039. California Sea Grant College System, La Jolla, California.

McArdle, D. A. 1998. The status of California marine protected areas. Pages 74-85 in O. T. Magoon, H. Converse, B. Baird, and M. Miller-Henson, eds. California and the world ocean `97. Taking a look at California's ocean resources: an agenda for the future. American Society of Civil Engineers, Reston, VA.

Morgan, L. E., and L. W. Botsford. 1998. The influence of larval transport and retention zones on recruitment patterns and the design of harvest refugia for rockfish. Pages 41-49 in M. M. Yoklavich, ed. Marine harvest refugia for West Coast rockfish: a workshop. NOAA-TM-NMFS-SWFSC-255, La Jolla, California.

Murray, S. N. 1998. Effectiveness of marine life refuges on southern California shores. Pages 1,453-1,465 in O. T. Magoon, H. Converse, B. Baird, and M. Miller-Henson, eds. California and the world ocean `97. Taking a look at California's ocean resources: an agenda for the future. American Society of Civil Engineers, Reston, Virginia.

NMFS (National Marine Fisheries Service). 1996. Our living oceans. The economic status of U.S. fisheries, 1996. U.S. Dept. Commerce, NOAA Tech. Memo. NMFS F/SPO-22. Silver Spring, Maryland.

NOAA (National Oceanic and Atmospheric Administration). 1990. Estuaries of the United States: vital statistics of a national resource base. National Ocean Service, National Oceanic and Atmospheric Administration, Washington, DC.

NRC (National Research Council). 1995. Understanding marine biodiversity: a research agenda for the nation. National Academy Press, Washington, DC.

_____. 1999. Sustaining marine fisheries. National Academy Press, Washington, DC.

Neis, B. 1995. Fishers' ecological knowledge and marine protected areas. Pages 265-272 in N. Shackell, and J. H. M. Willison, eds. Marine protected areas and sustainable fisheries. Science and Management of Protected Areas Association, Wolfville, Nova Scotia.

Ogden, J. C. 1997. Marine managers look upstream for connections. Science 278:1,414-1,415.

Palmer, M. A., J. D. Allan, and C. A. Butman. 1996. Dispersal as a regional process affecting the local dynamics of marine and stream benthic invertebrates. Trends Ecol. Evol. 11:322-326.

Parker, D., and P. Kalvass. 1992. Sea urchins. Pages 41-43 in W. S. Leet, C. M. Dewees, and C. W. Haugen, eds. California's living marine resources and their utilization. California Sea Grant Extension Publication UCSGEP-92-12, Davis, California.

Pauly, D., V. Christensen, J. Dalsgaard, R. Froese, and F. Torres, Jr. 1998. Fishing down marine food webs. Science 279:860-863.

Peterson, C. H., and J. Lubchenco. 1997. Marine ecosystem services. Pages 177-194 in G. Daily, ed. Nature's services: societal dependence on natural ecosystems. Island Press, Washington, DC.

Plan Development Team. 1990. The potential of marine fishery reserves for reef fish management in the U.S. southern Atlantic.

NOAA Tech. Mem., NMFS-SEFC-261. U.S. Department of Commerce, Washington, DC.

Polacheck, R. 1990. Year around closed areas as a management tool. Natural Resource Modeling 4:327-353.

Proulx, E. 1998. The role of law enforcement in the creation and management of marine reserves. Pages 74-77 in M. M. Yoklavich, ed. Marine harvest refugia for West Coast rockfish: a workshop. NOAA-TM-NMFS-SWFSC-255, La Jolla, California.

Quinn, J. F., S. R. Wing, and L. W. Botsford. 1993. Harvest refugia in marine invertebrate fisheries: models and applications to the red sea urchin, Strongylocentrotus franciscanus. Amer. Zool. 33:537-550.

Ricker, W. E. 1981. Changes in the average size and average age of Pacific Salmon. Can. J. Fish. Aquat. Sci. 38:1636-1656.

Roberts, C. M. 1997. Ecological advice for the global fisheries crisis. Trends Ecol. Evol. 12:35-38.

_____. 1998. Sources, sinks, and the design of marine reserve networks. Fisheries 23(7):16-19.

Roberts, C. M., W. J. Ballantine, C. D. Buxton, P. Dayton, L. B. Crowder, W. Milon, M. K Orbach, D. Pauly, and J. Trexler. 1995. Review of the use of marine fishery reserves in the U.S. southeastern Atlantic. NOAA Tech. Memo. NMFS-SEFSC 376, Miami, Florida.

Roberts, C. M., and N. V. C. Polunin. 1993. Marine reserves: simple solutions to managing complex fisheries? Ambio 22:363-368.

Roughgarden, J., S. Pennington, and S. Alexander. 1994. Dynamics of the rocky intertidal zone with remarks on generalization in

ecology. Phil. Trans. Roy. Soc. London B., 343:79-85.

Rowley, R. J. 1994. Marine reserves in fisheries management. Aquat. Conserv. Mar. Freshw. Ecosyst. 4:233-254.

Russ, G. R., and A. C. Alcala. 1989. Effects of extreme fishing pressure on an assemblage of coral reef fishes. Mar. Ecol. Prog. Ser. 56:13-27.

Schmitt, C. C., S. J. Jeffries, and P. J. Gearin. 1995. Pinniped predation on marine fish in Puget Sound. Pages 630-637 in Puget Sound Research '95, proceedings. Puget Sound Water Quality Authority, Olympia, Washington.

Simberloff, D. 1988. The contribution of population and community ecology to conservation science. Ann. Rev. Ecol. Syst. 19:473-512.

Sladek Nowlis, J., and C. M. Roberts. 1997. You can have your fish and eat it, too: theoretical approaches to marine reserve design. Pages 1907-1910 in H. A. Lessios and I. G. MacIntyre, eds. Proceedings of the Eighth International Coral Reef Symposium, Volume 2. Smithsonian Tropical Research Institute, Balboa, Panama.

_____. 1999. Fisheries benefits and optimal design of marine reserves. Fish. Bull. 97:604-616.

Sladek Nowlis, J., and M. Yoklavich. 1998. Design criteria for rockfish harvest refugia from models of fish transport. Pages 32-40 in M. M. Yoklavich, ed. Marine harvest refugia for West Coast rockfish: a workshop. NOAA-TM-NMFS-SWFSC-255, La Jolla, California.

Smith, P. J., R. I. C. C. Francis, and M. McVeagh. 1991. Loss of genetic diversity due to fishing pressure. Fish. Res. 10:309-316.

Smith, B. S., L. W. Botsford, and S. R. Wing. 1999. Estimation of growth and mortality

parameters from size frequency distributions lacking age patterns: the red sea urchin (Strongylocentrotus franciscanus) as an example. Can. J. Fish. Aquat. Sci. 55:1236-1247.

Starr, R. M. 1998. Design principles for rockfish reserves on the U.S. West Coast. Pages 50-63 in M. M. Yoklavich, ed. Marine harvest refugia for West Coast rockfish: a workshop. NOAA-TM-NMFS-SWFSC-255, La Jolla, California.

Steele, J. H. 1991. Can ecological theory cross the land-sea boundary? J. Theor. Biol. 153:425-436.

_____. 1998. Regime shifts in marine ecosystems. Ecol. Appl. 8(Supplement):S33-S36.

Steneck, R. S. 1998. Human influences on coastal ecosystems: Does overfishing create trophic cascades? Trends Ecol. Evol. 13:429-430.

Suchanek, T. H. 1994. Temperate coastal marine communities: biodiversity and threats. Amer. Zool. 34:100-114.

Tegner, M. J., J. D. Martini, and K. A. Karpov. 1992. The California red abalone fishery: a case study in complexity. Pages 370-383 in S. A. Shepherd, M. J. Tegner, and S. A. Guzmán del Próo, eds. Abalone of the world. Blackwell Scientific Publications, Oxford.

Tegner, M. J., L. V. Basch, and P. K. Dayton. 1996. Near extinction of an exploited marine invertebrate. Trends Ecol. Evol. 11:278-280.

Thrush, S. F., J. E. Hewitt, V. J. Cummings, P. K. Dayton, M. Cryer, S. J. Turner, G. A Funnell, R. G. Budd, C. J. Milburn, and M. R. Wilkinson. 1998. Disturbance of the marine benthic habitat by commercial fishing: impacts at the scale of the fishery. Ecol. Appl. 8:866-879.

Ticco, P. C. 1995. The use of marine protected areas to preserve and enhance marine biological diversity: a case study approach. Coast. Manag. 23:309-314.

U.S. Department of Commerce. 1996.
Appendix M: Assessment of the potential costs and benefits of the final management plan regulations. Pages M1-M34 in Florida Keys National Marine Sanctuary: Final Management Plan/Environmental Impact Statement, Vol. III. Sanctuaries and Reserves Division, National Oceanic and Atmospheric Administration, Washington, DC.

Vitousek, P. M., H. A. Mooney, J. Lubchenco, and J. M. Melillo. 1997. Human domination of Earth's ecosystems. Science 277:494-499.

Walters, B. B., and M. Butler. 1995. Should we see lobster buoys bobbing in a marine park? Pages 205-213 in N. Shackell, and J. H. M. Willison, eds. Marine protected areas and sustainable fisheries. Science and Management of Protected Areas Association, Wolfville, Nova Scotia.

Wells, S., and A. T. White. 1995. Involving the community. Pages 61-84 in S. Gubbay, ed. Marine protected areas. Principles and techniques for management. Chapman and Hall, London.

Wing, S. R., L. W. Botsford, J. L. Largier, and L. E. Morgan. 1995. Spatial variability in settlement of benthic invertebrates in an intermittent upwelling system. Mar. Ecol. Progr. Ser. 128:199-211.

Wolfenden, J., F. Cram, and B. Kirkwood. 1994. Marine reserves in New Zealand: a survey of community reactions. Ocean Coast. Manag. 25:31-51.

Yoklavich, M. M., ed. 1998. Marine harvest refugia for West Coast rockfish: a workshop.

NOAA-TM-NMFS-SWFSC-255, La Jolla, California.

Yoklavich, M. M., V. J. Loeb, M. Nishimoto, and B. Daly. 1996. Nearshore assemblages of larval rockfishes and their physical environment off Central California during an extended El Niño event, 1991-1993. Fish Bull. 94:766-782.