### APPENDIX A

# GAZETTEER OF LOCALITIES

The sites of seabird colonies and other locations in this catalog are listed below. Names given are as they appear on U.S. Geological Survey topographic maps unless they are in quotation marks. Names in quotation marks for the referred-to sites and locations do not appear on these maps nor do lower case site-and-location name description modifiers. Names in quotation marks are derived from (1) National Oceanic and Atmospheric Administration, National Ocean Survey, Nautical Charts; (2) local use; (3) the literature; (4) previous investigators; or (5) were assigned by the authors.

Name	Colony	Latitude and Longitude
Abbey Island	174 014	47°42'58"N, 124°25'10"W
Agate Bay	156 182	48°09'30"N, 123°44'00"W
Aleck Rocks	156 162	48°25'23"N, 122°50'48"W
Alexander Island	174 010	47°47'52"N, 124°30'16"W
Allan Island	156 170	48°27'55"N, 122°42'12"W
Allen Point, SE cliffs	175 030	47°20'25"N, 122°39'50"W
Anacortes, waterfront	156 134	48°31'24"N, 122°36'20"W
Anderson Island, south end	175 054	47°07'30"N, 122°42'00"W
Armitage Island	156 117	48°32'09"N, 122°47'42"W
"Bald Island" (see Jagged Island)	155 009	
Bare Island	156 013	48°43'48"N, 123°00'47"W
Barnes Island	156 070	48°42'00"N, 122°46'24"W
Barren Island	156 084	48°37'22"N, 123°09'34"W
Battleship Island	156 082	48°37'30"N, 123°11'03"W
Bell Island	156 107	48°35'46"N, 122°58'46"W
Belle Rock	156 159	48°29'35"N, 122°45'12"W
Bellingham Bay, waterfront north	156 047	48°45'20"N, 122°30'00"W
Bellingham Bay, waterfront south	156 076	48°43'40"N, 122°30'40"W
Ben-Ure Island	156 176	48°24'12"N, 122°37'43"W
Bird Rock	156 095	48°35'54"N, 123°00'49"W
Bird Rocks	156 024	48°29'08"N, 122°45'43"W
Blaine	156 039	48°59'18"N, 122°45'19"W
Blakely Rock	175 016	47°35'40"N, 122°28'48"W
Blind Island	156 164	48°25'27"N, 122°49'34"W
Blind Island	156 108	48°35'06"N, 122°56'15"W
Blowers Bluff	156 186	48°14'30"N, 122°39'40"W
Bodelteh Island, east	155 060	48°10'30"N, 124°45'18"W

```
48°10'33"N, 124°45'33"W
Bodelteh Island, middle
                                          155 059
                                                     48°10'33"N, 124°45'44"W
Bodelteh Island, west
                                         155 058
                                                     48°10'32"N, 124°45'30"W
Bodelteh Islands
                                         155 006
                                                     48°25'58"N, 122°48'02"W
Boulder Island
                                          156 167
                                                     47°33'45"N, 122°37'20"W
47°33'15"N, 122°38'30"W
48°27'09"N, 122°55'15"W
Bremerton, ferry dock
                                          175 014
Bremerton, shipyard
                                          175 013
                                          156 140
Buck Island
                                                     48°28'48"N, 122°42'06"W
Burrows Island
                                          156 168
                                                     48°39'07"N, 123°07'43"W
Cactus Island, east
                                          156 057
                                                     48°39'04"N, 123°08'10"W
Cactus Island, west
                                         156 056
                                                     48°39'00"N, 123°07'50"W
Cactus Islands
                                         156 017
                                                     47°55'58"N, 124°41'02"W
                                          174 002
Cake
                                                     48°10'00"N, 124°44'00"W
Cape Alava, mainland
                                          155 062
                                                     46°16'30"N, 124°03'00"W
                                          174 108
Cape Disappointment
                                                     47°21'22"N, 124°19'04"W

48°22'50"N, 124°43'20"W

47°58'00"N, 124°40'26"W

47°58'00"N, 124°40'30"W
Cape Elizabeth
                                          174 098
                                         155 002
Cape Flattery, mainland
                                          174 033
Cape Johnson, mainland
Cape Johnson, offshore rocks
                                         174 034
                                                     48°00'20"N, 124°43'16"W
                                          155 010
Carroll Island
                                                     48°25'20"N, 122°49'13"W
Castle Island
                                          156 031
                                                     48°26'30"N, 122°54'30"W
Charles Island
                                          156 147
                                                     48°51'24"N, 122°43'53"W
Cherry Point
                                          156 046
                                                     48°23'40"N, 124°40'30"W
Chibahdehi Rocks
                                          155 015
                                                     48°40'38"N, 122°30'05"W
Chuckanut Island
                                          156 078
                                                     48°41'05"N, 122°30'05"W
Chuckanut Rock
                                          156 077
                                                     48°42'08"N, 122°45'48"W
48°35'24"N, 123°00'13"W
Clark Island
                                          156 069
Cliff Island
                                          156 100
                                                     48°24'58"N, 122°49'17"W
Colville Island
                                          156 032
                                                     47°56'55"N, 122°39'56"W
Colvos Rock, south
                                          175 002
                                                     47°57'06"N, 122°40'10"W
Colvos Rock, north
                                          175 001
                                                     47°17'00"N, 122°24'12"W
Commencement Bay, Hylebos Waterway
                                          175 038
                                                     47°16'07"N, 122°25'15"W
Commencement Bay, Milwaukee
                                          175 037
                                                     47°17'50"N, 122°25'08"W
Commencement Bay, NE shore
                                          175 039
Commencement Bay, St. Paul
                                                     47°15'57"N, 122°25'48"W
                                          175 036
                                                     47°16'33"N, 122°27'40"W
Commencement Bay, SW shore
                                          175 035
                                                     48°35'31"N, 122°40'22"W
Cone Island, east
                                          156 124
                                                     48°35'40"N, 122°40'56"W
                                          156 122
Cone Island, north
                                                     48°35'35"N, 122°40'56"W
                                          156 123
Cone Island, south
                                                     48°35'43"N, 123°01'04"W
Coon Island
                                          156 096
                                                     47°09'09"N, 124°11'45"W
Copalis Rock
                                          174 022
                                                     48°27'44"N, 122°50'36"W
Crab Island
                                          156 158
Cutts Island
                                          175 031
                                                     47°19'15"N, 122°41'09"W
                                                     48°34'20"N, 122°42'30"W
Cypress Island
                                          156 125
                                                     47°56'08"N, 124°40'01"W
Dahdayla
                                          174 040
                                                     48°39'51"N, 123°04'00"W
48°27'10"N, 122°55'00"W
Danger Rocks
                                          156 060
Davis Bay, cliffs
                                          156 141
                                                     48°27'30"N, 122°56'36"W
Deadman Island
                                          156 139
                                                     48°30'35"N, 122°48'30"W
Decatur Island
                                          156 160
                                                     48°24'27"N, 122°40'05"W
Deception Island
                                          156 173
                                                     47°40'36"N, 124°28'57"W
Destruction Island
                                          174 016
                                                     48°30'26"N, 123°00'30"W
Dinner Island
                                         156 102
                                                     48°36'24"N, 122°58'21"W
                                          156 104
Double Island, north
```

```
48°36'16"N, 122°58'21"W
                                                 156 105
Double Island, south
                                                              48°38'16"N, 122°38'21"W
48°38'00"N, 122°47'12"W
48°31'58"N, 122°33'06"W
48°59'45"N, 122°45'36"W
48°58'50"N, 122°46'25"W
48°09'30"N, 123°06'54"W
Doe Island
                                                 156 072
Dot Island
                                                 156 132
Drayton Harbor, northeast
                                                 156 040
Drayton Harbor, southwest
                                                 156 041
                                                 156 183
Dungeness, wharf
                                                               48°10'00"N, 123°09'00"W
Dungeness Spit
                                                 156 202
                                                               47°35'40"N, 122°23'15"W
Duwamish Head, waterfront
                                                 175 017
                                                               47°37'15"N, 122°30'30"W
                                                 175 015
Eagle Harbor
                                                               47°11'17"N, 122°41'40"W
                                                 175 049
Eagle Island
                                                               47°48'50"N, 122°23'09"W
                                                 175 005
Edmonds, ferry dock
                                                              47 48 50 N, 122 23 09 W

48°39'54"N, 122°35'00"W

48°38'23"N, 122°34'35"W

46°40'00"N, 123°57'30"W

47°18'01"N, 124°16'00"W

47°17'57"N, 124°16'01"W

48°13'36"N 124°42'42"W
                                                 156 008
Eliza Island
                                                 156 080
Eliza Rock
Ellen Sands, complex
                                                 195 001
"Erin"
                                                 174 101
                                                 174 102
"Erin's Bride"
                                                               48°13'36"N, 124°42'43"W
                                                 155 054
Father
                                                               48°13'36"N, 124°42'41"W
Father and Son
                                                 155 005
                                                               48°36'50"N, 123°00'20"W
Fawn Island
                                                 156 091
                                                               47°22'44"N, 124°20'38"W
Flat Rock
                                                 174 019
                                                               48°10'00"N, 124°46'00"W
Flattery Rocks
                                                 155 066
                                                               48°38'51"N, 123°04'52"W
                                                 156 020
Flattop Island
                                                              48 38 51"N, 123 04 52"W

48°25'12"N, 122°52'00"W

48°32'43"N, 122°51'12"W

48°01'55"N, 124°42'06"W

48°27'56"N, 122°50'13"W
"Flint Beach Island"
                                                 156 161
Flower Island
                                                 156 022
Foot Rock
                                                 155 068
Fortress Island
                                                 156 156
                                                               47°15'00"N, 122°37'30"W
                                                 175 033
Fox Island
                                                               48°41'55"N, 122°57'00"W
Freeman Island
                                                 156 063
                                                               48°32'00"N, 123°00'20"W
Friday Harbor
                                                 156 101
                                                               48°32'18"N, 122°50'42"W
Frost Island
                                                 156 115
                                                 155 022
                                                               48°22'52"N, 124°43'51"W
Fuca's Pillar
"Gargoyle Rock"
                                                               48°39'12"N, 122°29'43"W
                                                 156 081
                                                               47°33'50"N, 122°20'45"W
Georgetown Reach, north
                                                 175 023
                                                               47°13'04"N, 122°39'30"W
47°51'15"N, 124°34'00"W
Gertrude Island
                                                  175 048
Giants Graveyard
                                                 174 005
                                                               47°20'22"N, 122°43'25"W
Glen Cove, cliff N of
                                                 175 029
                                                               46°58'40"N, 124°04'10"W
Goose Island
                                                 174 023
                                                               48°27'30"N, 122°57'18"W
Goose Island
                                                 156 026
                                                               48°39'47"N, 123°10'17"W
Gossip Island
                                                 156 051
                                                 175 051
                                                               47°06'10"N, 122°56'38"W
Green Cove, bank NE of
                                                               47°16'52"N, 122°41'26"W
Green Point
                                                 175 032
                                                               47 16'52"N, 122 41'26"W

47°17'46"N, 124°16'59"W

47°18'08"N, 124°16'45"W

47°06'50"N, 122°53'27"W

48°39'17"N, 123°08'44"W

48°39'04"N, 123°05'18"W
                                                  174 021
Grenville Arch
                                                  174 100
Grenville Pillar
                                                  175 052
Gull Harbor, cliff
                                                  156 052
Gull Reef, west
                                                  156 018
Gull Rock
                                                               46°40'55"N, 124°02'15"W
"Gunpowder Island"
                                                  174 106
                                                               48°35'04"N, 123°09'11"W
Guss Island
                                                  156 086
                                                               47°48'56"N, 124°30'29"W
"Half Round Rock"
                                                  174 082
                                                               47°48'44"N, 124°31'45"W
"Half Round Rock, outer"
                                                  174 083
                                                               48°26'06"N, 122°54'37"W
Hall Island
                                                  156 030
                                                               47°12'10"N, 122°58'06"W
48°01'55"N, 124°43'00"W
Hammersley Inlet, eastern third
                                                  175 043
                                                  155 067
Hand Rock
```

```
47°35'20"N, 122°21'00"W
Harbor Island, north waterfront
                                           175 021
                                                       48°28'13"N, 122°58'12"W
                                           156 138
Harbor Rock
                                           156 133
                                                       48°31'28"N, 122°32'48"W
Hat Island
                                                       47°26'49"N, 124°20'31"W
                                           174 094
Hogsback
                                                       47°26'16"N, 124°20'30"W
Hogsback, Little
                                           174 095
                                                       47°46'12"N, 124°28'30"W
                                           174 088
Hoh Head
                                                      48°23'54"N, 122°34'06"W
48°32'10"N, 122°34'06"W
48°33'45"N, 122°52'14"W
                                           156 180
Hope Island
Huckleberry Island
                                           156 130
                                           156 114
Humphrey Head
                                                       48°25'37"N, 122°53'18"W
Iceburg Island
                                          156 151
                                                       48°05'23"N, 122°44'00"W
Indian Island, bar
                                          156 196
                                                       48°03'05"N, 122°44'30"W
                                           156 198
Indian Island, navy dock
                                                       48°34'52"N, 122°36'48"W
                                           156 129
Jack Island
                                                       47°59'48"N, 124°41'40"W
                                           174 027
Jagged Island
                                                       47°54'22"N, 124°38'50"W
                                           174 003
James Island
                                                      48°30'45"N, 122°46'26"W
47°45'55"N, 124°27'30"W
48°00'35"N, 122°13'37"W
                                           156 119
James Island
                                           174 089
Jefferson Cove, mainland cliff
                                           156 201
Jetty Island
                                                       48°40'00"N, 123°09'00"W
                                           156 015
Johns Island
                                                       48°36'53"N, 123°02'42"W
                                           156 090
Jones Island
                                                       47°36'30"N, 124°22'25"W
Kalaloch
                                           174 091
                                                       48°23'00"N, 124°43'43"W
                                           155 020
Kessiso Rocks
                                           175 008
                                                       47°42'00"N, 122°36'45"W
Keyport, pier
                                           156 189
                                                       48°09'28"N, 122°40'09"W
Keystone, wharf
                                                       48°05'36"N, 122°43'20"W
                                           156 197
Killisut Harbor, north bluff
                                                       47°47'39"N, 122°29'40"W
48°45'40"N, 122°24'00"W
48°31'50"N, 122°47'15"W
                                           175 006
Kingston, ferry dock
                                           156 204
Lake Whatcom
                                           156 118
Lawson Rock
                                                       47°42'40"N, 122°37'00"W
                                           175 007
Lemolo
                                                       48°31'12"N, 123°09'03"W
Lime Kiln Bay
                                           156 088
                                                       48°41'41"N, 122°45'22"W
                                           156 004
Lone Tree Island
                                           156 029
                                                       48°26'32"N, 122°55'20"W
Long Island
                                                       48°26'00"N, 122°52'30"W
                                           156 143
Lopez Island, south shore
                                                       48°28'30"N, 122°53'00"W
                                           156 142
Lopez Island
                                                       48°35'22"N, 123°01'27"W
48°32'37"N, 123°09'47"W
Low Island
                                           156 021
                                           156 087
Low Island
                                                       48°40'15"N, 122°40'00"W
Lummi Rocks
                                           156 007
                                                       47°49'38"N, 124°30'52"W
"Mainland Cave"
                                           174 078
                                                       48°30'32"N, 122°34'21"W
March Point, piers
                                           156 135
                                           156 002
                                                       48°44'50"N, 122°50'00"W
Matia Island
                                                       47°23'00"N, 122°26'00"W
                                           175 027
Maury Island
                                                       48°35'46"N, 123°01'17"W
McConnell Island
                                           156 094
                                                       47°14'57"N, 122°51'40"W
47°44'54"N, 124°26'54"W
McMicken Island
                                           175 046
                                           174 013
Middle Rock
                                                       48°44'54"N, 122°43'00"W
"Migley Rocks"
                                           156 075
                                                       48°19'28"N, 122°49'06"W
Minor Island
                                           156 033
                                                       48°26'54"N, 122°55'40"W
Mummy Rocks
                                           156 027
                                                       48°23'24"N, 124°42'47"W
                                           155 017
Mushroom Rock
                                                       47°06'50"N, 122°40'06"W
Nisqually Reach, east shoreline
                                            175 055
                                                       46°18'00"N, 124°04'35"W
                                            174 107
North Head
                                                       47°45'00"N, 124°28'30"W
48°25'09"N, 122°40'06"W
North Rock
                                            174 012
Northwest Island
                                            156 172
```

```
48°02'00"N, 124°41'00"W
                                            155 069
"Norwegian Creek"
                                                        48°35'28"N, 123°01'00"W
                                            156 098
Nob Island
                                                        48°36'14"N, 123°05'28"W
                                            156 089
O'Neal Island
                                                        48°16'30"N, 122°39'00"W
                                            156 200
Oak Harbor
                                                        48°36'22"N, 122°57'09"W
                                            156 106
Oak Harbor
                                                        48°09'02"N, 123°38'18"W
Observatory Point
                                            156 205
                                                        47°03'30"N, 122°54'30"W
Olympia, waterfront
                                            175 053
                                                        48°09'28"N, 124°44'52"W
                                            155 007
Ozette Island
                                                        48°00'25"N, 124°43'27"W
                                            155 070
"Paahwoke-it"
                                                        48°43'40"N, 122°53'42"W
Parker Reef
                                            156 062
                                                        48°24'25"N, 122°38'33"W
                                            156 174
Pass Island
                                                        48°47'05"N, 122°57'10"W
                                           156 001
Patos Island
                                                        48°47'06"N, 122°58'00"W
                                           156 044
Patos Island, Little
                                                        48°38'24"N, 122°45'01"W
Peapod, Middle
                                           156 074
                                                        48°38'32"N, 122°44'37"W
Peapod, North
                                            156 009
                                                        48°38'03"N, 122°45'27"W
                                            156 010
Peapod, South
                                                        48°38'21"N, 122°45'00"W
                                            156 073
Peapod Rocks
                                                        48 38 21 "N, 122 45 00 "W

48°14'22"N, 122°41'45"W

48°12'52"N, 122°43'00"W

48°13'00"N, 122°43'25"W

47°46'28"N, 124°30'15"W
                                           156 185
Penn Cove, north shore
                                           156 188
Penn Cove, south shore
                                            156 187
Penn Cove, southwest shore
                                            174 011
Perkins Reef
                                                        47°13'25"N, 122°42'55"W
Pitt Island
                                            175 047
                                                        46°55'38"N, 124°10'37"W
                                            174 103
Point Brown, jetty
                                                        46°54'21"N, 124°08'37"W
Point Chehalis, jetty
                                            174 104
                                                        47°18'42"N, 122°32'00"W
                                            175 034
Point Defiance
                                            174 020
                                                        47°18'00"N, 124°16'45"W
Point Grenville, complex
                                                        47°18'18"N, 124°16'07"W
Point Grenville, mainland cliffs
                                            174 099
                                                        47°54'55"N, 122°31'30"W
                                             175 004
Point No Point
                                                        48°14'50"N, 124°41'58"W
47°30'36"N, 122°29'40"W
48°13'51"N, 122°46'00"W
Point of the Arches
                                             155 004
                                            175 025
Point Southworth
                                            156 184
Point Partridge
                                                        48°58'30"N, 123°01'30"W
                                            156 037
Point Roberts, southeast
                                                        48°59'02"N, 123°05'04"W
                                            156 036
Point Roberts, west
                                                        48°53'40"N, 122°47'00"W
                                            156 042
Point Whitehorn, north
                                                        48°53'00"N, 122°46'30"W
Point Whitehorn, south
                                            156 043
                                                        48°32'20"N, 122°46'50"W
                                            156 023
Pointer Island
                                                        48°36'04"N, 123°10'00"W
                                            156 085
Pole Island
                                                        48°07'02"N, 123°24'38"W
Port Angeles
                                            156 190
                                                        47°55'09"N, 122°41'06"W
48°06'38"N, 122°45'46"W
48°05'34"N, 122°47'28"W
Port Ludlow
                                            175 003
                                            156 194
Port Townsend, bluffs
                                            156 193
Port Townsend, mill dock
                                                        48°05'36"N, 122°44'00"W
                                            156 195
Port Townsend, tower
                                                        48°07'00"N, 123°03'00"W
Port Williams
                                            156 191
                                                        48°37'07"N, 123°10'00"W
Posey Island
                                            156 083
                                                        47°22'30"N, 122°19'20"W
                                            175 041
Poverty Bay
                                            156 035
                                                        48°07'40"N, 122°55'50"W
Protection Island
                                                        48°44'42"N, 122°49'12"W
Puffin Island
                                            156 003
                                                        47°52'50"N, 124°37'59"W
Quillayute Needle
                                             174 052
                                                        47°54'31"N, 124°38'40"W

48°28'35"N, 122°49'50"W

48°36'18"N, 123°00'52"W

48°28'55"N, 122°49'35"W
Quillayute Needles, group
                                             174 043
Ram Island
                                             156 155
                                             156 092
Reef Island
                                             156 153
Rim Island
```

```
48°39'26"N, 123°07'47"W
                                         156 054
Ripple Island
                                                    47°49'55"N, 124°33'13"W
48°28'48"N, 122°49'41"W
                                         174 007
Rounded Island
Rum Island
                                         156 154
                                                    48°32'09"N, 122°33'21"W
Saddlebag Island
                                         156 131
                                                    48°20'32"N, 124°32'35"W
                                         155 011
Sail Rock
                                                    48°21'42"N, 124°32'42"W
                                         155 013
Sail Rock & Seal Rock
                                                    47°40'30"N, 122°24'36"W
                                         175 009
Salmon Bay
                                                    46°57'45"N, 124°03'25"W
                                         174 024
Sand Island
                                                    46°15'45"N, 123°57'45"W
Sand Island, East
                                         195 002
                                                    46°16'30"N, 124°01'20"W
47°09'00"N, 122°55'56"W
                                         174 109
Sand Island, West
Sanderson Harbor, cliff NE of
                                         175 045
                                                    47°59'14"N, 124°41'24"W
                                         174 031
Sandy Island, group
                                                    48°26'00"N, 122°40'30"W
Sares Head
                                         156 171
                                                    48°41'00"N, 123°11'20"W
Satellite Island
                                         156 049
                                                    48°01'52"N, 122°41'48"W
                                         156 203
Scow Bay
                                                    47°27'03"N, 124°24'15"W
                                         174 093
Sea Lion Rock
                                                    47°59'32"N, 124°43'36"W
                                         174 001
Sea Lion Rock (Jagged Islet)
                                                    48°21'45"N, 124°32'50"W
                                         155 012
Seal Rock
                                                    47°36'30"N, 122°20'00"W
Seattle, downtown
                                         175 019
                                                    47°35'00"N, 122°21'06"W
47°36'20"N, 122°21'00"W
Seattle, East Waterway
                                         175 020
                                        175 018
Seattle, waterfront
Seattle, west waterfront
                                                    47°35'00"N, 122°22'15"W
                                        175 024
                                                    47°34'45"N, 122°21'30"W
Seattle, West Waterway/Harbor
                                         175 022
                                                    48°26'17"N, 122°54'22"W
                                         156 148
Secar Rock
                                                    48°59'27"N, 122°46'08"W
                                         156 038
Semiahmoo Spit
                                                    48°38'24"N, 123°08'57"W
                                         156 019
Sentinel Island
                                         156 058
                                                    48°38'25"N, 123°09'22"W
Sentinel Rock
                                         156 127
                                                    48°30'30"N, 122°41'15"W
Shannon Point
                                                    48°37'19"N, 122°57'25"W
                                         156 067
Sheep Island
                                                    47°12'40"N, 122°05'12"W
                                         175 042
Shelton
                                                    48°15'11"N, 124°42'30"W
                                         155 039
"Silver Sides"
                                                    48°41'23"N, 122°45'30"W
                                         156 006
Sister, Little
                                                    48°41'33"N, 122°45'28"W
Sister Island, middle
                                         156 005
                                                    48°41'02"N, 122°45'30"W
                                         156 071
Sisters, The
                                                    48°24'48"N, 122°34'42"W
Skagit Island
                                         156 179
                                                    48°43'56"N, 123°02'00"W
                                         156 012
Skipjack Island
                                                    48°38'22"N, 122°59'07"W
                                         156 065
Skull Island
                                                    48°27'57"N, 122°49'55"W
48°23'29"N, 124°41'38"W
48°29'44"N, 122°51'42"W
                                         156 157
Skull Island
                                         155 016
Slant Rock
Small Island
                                         156 152
                                                    47°37'45"N, 122°22'48"W
Smith Cove, piers
                                         175 011
                                                    48°19'08"N, 122°50'32"W
                                         156 034
Smith Island
                                                    48°19'16"N, 122°49'47"W
Smith and Minor Islands
                                         156 181
                                                    48°13'36"N, 124°42'39"W
                                         155 055
Son
                                                    47°41'57"N, 124°25'30"W
                                         174 015
South Rock
                                                    48°15'16"N, 124°42'58"W
                                         155 003
Spike Rock
                                                    47°24'29"N, 124°21'46"W
Split Rock
                                         174 018
                                                    47°11'08"N, 122°56'25"W
48°33'42"N, 122°44'03"W
48°24'26"N, 122°37'50"W
                                         175 044
Steamboat Island
                                         156 126
Strawberry Island
Strawberry Island
                                         156 175
Stuart Island, Turn Point
                                                    48°41'20"N, 123°14'18"W
                                        156 048
                                                    48°45'30"N, 122°54'00"W
Sucia Island, complex
                                         156 045
```

```
"Swinomish Islands, east"
                                                    48°27'40"N, 122°30'38"W
                                         156 178
                                                    48°28'15"N, 122°31'27"W
"Swinomish Islands, west"
                                         156 177
                                                    48°25'07"N, 122°50'51"W
Swirl Island
                                         156 163
                                                    47°52'52"N, 124°38'06"W
"Table Rock"
                                         174 051
Tacoma/Commencement Bay
                                                    47°17'00"N, 122°26'30"W
                                         175 040
                                                    48°23'32"N, 124°44'07"W
Tatoosh Island, complex
                                         155 001
                                                    48°34'42"N, 122°59'10"W
Tift Rocks/Egg Rock
                                         156 109
                                                    47°50'08"N, 124°32'20"W
Toleak Point
                                         174 006
Tongue Point
                                         156 206
                                                    48°10'00"N, 123°42'05"W
"Tower Rock"
                                         174 100
                                                    47°18'08"W, 124°16'45"W
Towhead Island
                                                    48°36'48"N, 122°42'43"W
                                         156 121
Travis Spit
                                         156 192
                                                    48°04'50"N, 123°02'00"W
Trump Island
                                         156 120
                                                    48°30'16"N, 122°50'09"W
Tskawahyah Island
                                         155 061
                                                    48°10'16"N, 124°46'02"W
                                                    47°27'50"N, 124°20'40"W
Tunnel Island
                                         174 092
                                                    48°32'00"N, 122°58'12"W

48°36'57"N, 122°51'50"W

47°39'00"N, 122°17'30"W

48°09'07"N, 124°44'45"W
Turn Island
                                         156 111
Twin Rocks
                                         156 113
Union Bay
                                         175 012
"Unnamed Island"
                                         155 064
"Unnamed Island"
                                                    48°09'14"N, 124°43'50"W
                                         155 065
"Unnamed Island"
                                                    48°26'32"N, 122°55'45"W
                                         156 144
                                                    48°35'57"N, 123°01'27"W
"Unnamed Island"
                                         156 093
"Unnamed Rock"
                                                    48°23'22"N, 124°43'08"W
                                         155 018
                                                    48°23'06"N, 124°43'42"W
"Unnamed Rock"
                                         155 019
                                                    48°22'16"N, 124°43'52"W
"Unnamed Rock"
                                         155 023
                                                    48°22'13"N, 124°44'03"W
"Unnamed Rock"
                                         155 024
                                                    48°22'09"N, 124°43'58"W
"Unnamed Rock"
                                         155 025
                                                    48°22'12"N, 124°43'44"W
"Unnamed Rock"
                                         155 026
"Unnamed Rock"
                                         155 027
                                                    48°21'58"N, 124°43'38"W
"Unnamed Rock"
                                                    48°21'06"N, 124°42'15"W
                                         155 028
"Unnamed Rock"
                                                    48°19'08"N, 124°40'00"W
                                         155 030
"Unnamed Rock"
                                                    48°18'08"N, 124°41'17"W
                                         155 031
"Unnamed Rock"
                                         155 032
                                                    48°17'55"N, 124°40'29"W
"Unnamed Rock"
                                                    48°17'52"N, 124°40'41"W
                                         155 033
                                                    48°16'49"N, 124°41'03"W
"Unnamed Rock"
                                         155 034
"Unnamed Rock"
                                                    48°16'47"N, 124°41'00"W
                                         155 035
"Unnamed Rock"
                                         155 036
                                                    48°16'45"N, 124°41'02"W
"Unnamed Rock"
                                                    48°16'42"N, 124°40'58"W
                                         155 037
"Unnamed Rock"
                                                    48°16'39"N, 124°40'51"W
                                         155 038
"Unnamed Rock"
                                                    48°15'12"N, 124°42'26"W
                                         155 040
"Unnamed Rock"
                                                    48°15'07"N, 124°42'25"W
                                         155 041
"Unnamed Rock"
                                                    48°15'02"N, 124°42'15"W
                                         155 042
                                                    48°14'58"N, 124°42'15"W
"Unnamed Rock"
                                         155 043
                                                    48°14'54"N, 124°42'11"W
"Unnamed Rock"
                                         155 044
"Unnamed Rock"
                                         155 045
                                                    48°14'56"N, 124°42'11"W
"Unnamed Rock"
                                         155 046
                                                    48°14'55"N, 124°42'03"W
"Unnamed Rock"
                                         155 047
                                                    48°14'48"N, 124°42'03"W
"Unnamed Rock"
                                         155 048
                                                    48°14'54"N, 124°42'01"W
"Unnamed Rock"
                                         155 049
                                                    48°14'32"N, 124°42'32"W
"Unnamed Rock"
                                         155 050
                                                    48°14'32"N, 124°42'27"W
                                                    48°14'32"N, 124°42'37"W
"Unnamed Rock"
                                         155 051
"Unnamed Rock"
                                                    48°14'22"N, 124°42'21"W
                                         155 052
```

"Unnamed			053		124°42'16"W
"Unnamed	Rock"	155	056	48°13'35"N,	
"Unnamed		155	057	48°10'39"N,	124°45'49"W
"Unnamed		155	063	48°09'28"N,	124°45'15"W
"Unnamed	Rock"	174	026	47°59'59"N,	124°41'28"W
"Unnamed	Rock"	174	028	47°59'47"N,	124°41'24"W
"Unnamed	Rock"	174	029	47°59'42"N,	124°41'24"W
"Unnamed	Rock"	174	030	47°59'30"N,	124°40'58"W
"Unnamed	Rock"	174	032	47°58'12"N,	124°40'54"W
"Unnamed	Rock"	174	035	47°57'32"N,	124°40'31"W
"Unnamed	Rock"	174	036	47°57'30"N,	124°40'14"W
"Unnamed	Rock"	174	037		124°40'24"W
"Unnamed	Rock"	174	038	47°57'13"N,	124°40'20"W
"Unnamed	Rock"	174	039	47°57'05"N,	124°40'13"W
"Unnamed	Rock"	174	041	47°54'38"N,	124°39'00"W
"Unnamed	Rock"	174	042		124°39'02"W
"Unnamed	Rock"	174	044	47°53'32"N,	
"Unnamed	Rock"	174	045		124°37'38"W
"Unnamed	Rock"	174	046		124°37'42"W
"Unnamed	Rock"	174	047		124°38'35"W
"Unnamed	Rock"	174	048		124°38'16"W
"Unnamed	Rock"		049	47°53'02"N,	
"Unnamed	Rock"	174	050	47°53'02"N,	
"Unnamed	Rock"	174	054	47°52'20"N,	
"Unnamed	Rock"		056	47°52'22"N,	124°36'06"W
"Unnamed	Rock"		057	47°52'20"N,	
"Unnamed			058	47°52'27"N,	
"Unnamed	Rock"		059	47°52'32"N,	
"Unnamed	Rock"		060	47°52'05"N,	
"Unnamed			061	47°51'58"N,	124°34'09"W
"Unnamed			062	47°51'40"N,	124°33'43"W
"Unnamed			063	47°51'22"N,	
"Unnamed	Rock"		064	47°51'22"N,	
"Unnamed			065	47°51'15"N,	
"Unnamed			066	47°51'11"N,	
"Unnamed			067	47°51'02"N,	
"Unnamed			068	47°51'02"N,	
"Unnamed			069	47°50'39"N,	
"Unnamed			070	47°50'40"N,	
"Unnamed			071	47°50'22"N,	124°32'20"W
"Unnamed			073	47°49'58"N	124°32'30"W
"Unnamed			074		124°32'02"W
"Unnamed			075		124°32'12"W
"Unnamed			076		124°32'12"W
"Unnamed			076	47°49'44"N,	
"Unnamed			077		124°31'03"W
"Unnamed			080		124°30'48"W
"Unnamed			081		124°30'40"W
"Unnamed			084		124°31'46"W
"Unnamed			085		124°31'46"W
"Unnamed			086		124°31'00"W
"Unnamed			085	47°46'17"N,	
Damamed	KOOK	1/4	UO /	4/40.T/.N'	124 40 2/ W

```
47°26'14"N, 124°20'29"W
"Unnamed Rock"
                                        174 096
                                                   47°23'55"N, 124°21'45"W
"Unnamed Rock"
                                        174 097
"Unnamed Rock" (see 174 051)
                                        174 004
                                        174 072
                                                   47°50'00"N, 124°32'41"W
"Unnamed Rock"
                                                   48°39'13"N, 123°08'31"W
"Unnamed Rock"
                                        156 053
                                                   48°39'15"N, 123°07'55"W
"Unnamed Rock"
                                        156 055
                                                   48°41'40"N, 122°54'23"W
"Unnamed Rock"
                                        156 064
                                                   48°29'24"N, 123°06'30"W
"Unnamed Rock"
                                        156 136
                                                   48°28'58"N, 123°05'00"W
"Unnamed Rock"
                                        156 137
"Unnamed Rock"
                                        156 145
                                                   48°26'18"N, 122°55'30"W
                                        156 146
                                                   48°26'22"N, 122°55'07"W
"Unnamed Rock"
                                                   48°25'18"N, 122°49'29"W
"Unnamed Rock"
                                        156 165
                                                   48°25'00"N, 122°49'32"W
"Unnamed Rock"
                                        156 166
                                                   48°39'54"N, 123°10'24"W
"Unnamed Rock"
                                        156 050
                                                   48°40'10"N, 123°04'15"W
"Unnamed Rock"
                                        156 059
                                                   48°38'02"N, 122°59'28"W
"Unnamed Rock"
                                        156 066
                                                   48°44'36"N, 122°48'53"W
"Unnamed Rock"
                                        156 068
                                                   48°38'52"N, 123°07'34"W
"Unnamed Rock"
                                        156 061
                                                   48°35'27"N, 123°01'05"W
"Unnamed Rock"
                                        156 099
                                                   48°25'57"N, 122°52'58"W
"Unnamed Rock"
                                        156 149
                                                   48°25'52"N, 122°52'51"W
                                        156 150
"Unnamed Rock"
                                                   48°33'45"N, 122°55'16"W
                                        156 110
"Unnamed Rock"
                                                   48°31'42"N, 122°58'10"W
48°22'54"N, 124°43'46"W
                                        156 112
"Unnamed Rock"
"Unnamed Rocks"
                                        155 021
                                                   47°52'35"N, 124°36'34"W
"Unnamed Rocks"
                                        174 053
                                                   47°52'15"N, 124°36'18"W
"Unnamed Rocks"
                                        174 055
                                                   47°45'15"N, 124°27'15"W
"Unnamed Rocks"
                                        174 090
                                                   47°25'00"N, 122°29'00"W
Vashon Island
                                        175 026
                                                   48°36'37"N, 122°36'22"W
Vendovi Island
                                         156 128
                                                   48°36'48"N, 122°58'24"W
                                         156 103
Victum Island
                                                   48°38'00"N, 122°37'17"W
Viti Rocks
                                         156 011
                                                   48°22'55"N, 124°35'50"W
Waadah Island
                                         155 014
                                                   48°20'19"N, 124°40'55"W
Waatch Point, rock
                                         155 029
                                                   48°42'05"N, 123°01'48"W
Waldron Island
                                         156 014
                                                   47°39'15"N, 122°25'14"W
                                         175 010
West Point
                                                   48°26'51"N, 122°56'26"W
Whale Rocks
                                        156 028
                                                   46°41'25"N, 124°02'30"W
"Whaleback Island"
                                        174 105
                                        156 199
                                                   48°10'00"N, 122°40'00"W
Whidbey Island
                                        156 079
                                                   48°39'38"N, 122°30'08"W
Whiskey Rock
                                                   46°54'40"N, 124°04'40"W
                                         174 025
Whitcomb Island
                                                   48°08'05"N, 124°44'00"W
48°40'04"N, 123°04'14"W
                                         155 008
White Rock
                                         156 016
White Rock
                                                   48°27'03"N, 122°42'17"W
Williamson Rocks
                                         156 025
                                                   47°24'42"N, 124°21'17"W
Willoughby Rock
                                         174 017
                                                   48°32'26"N, 122°49'20"W
Willow Island
                                         156 116
                                                   47°20'45"N, 122°47'40"W
Windy Bluff
                                         175 028
                                                   48°35'33"N, 123°01'50"W
                                         156 097
Yellow Island
                                                   47°09'00"N, 122°56'00"W
                                         175 050
Young Cove, bank E of
                                                   48°28'32"N, 122°41'22"W
                                         156 169
Young Island
```

# APPENDIX B

# OBSERVATION POINTS FOR SEABIRD COLONIES

Bird-watching, birding, or nature observation has become a major non-consumptive recreational pursuit in North America, people often travel great distances to see hard-to-find species or rarities from other parts of the world. This is true in Washington situation and the exists not only for birds general but also for species breeding in the State.

With this greatly increased interest and awareness of the natural world, more and more people are attempting to see seabirds, particularly where they A few years ago a Horned Puffin appeared on one relatively accessible colony in Washington, and within a short period of time bird-watchers converged on area, having chartered boats in order to try to add the species to their "Washington list." It is with this experience in mind and with concern for the welfare of the birds and their reproductive success that include we section. Some cautions are also introduced here for the welfare of persons viewing seabirds.

Seabird colonies in Washington, as elsewhere, tend to be in inaccessible because of the need of the birds for security from predation and disturbance. Thus many colonies are offshore and

must be viewed at a distance, usually with a telescope, or must be approached in a boat. preferable method is former because possibilities for turbance are minimal. The use of boats allows close approach but also introduces possible distur-bance stress and this is not only undesirable but is illegal in some Many nesting islands are cases. wildlife refuges and entry forbidden. Maintaining a distance of perhaps 100-200 yards from a colony is necessary in many cases to prevent birds being frightened, taking flight, and causing loss of eggs or young to predators or A further cause being crushed. for caution in using small boats in Washington is that in many it can be extremely areas hazardous. Along the outer coast, there are very few places where boats can be rented or launched--Neah Bay, LaPush, Grays Harbor, Willapa Bay, and Ilwaco--and only the first two are near colonies. Even in the summer, sea conditions can change within a few minutes heavy swells or fog and quickly create dangerous circumstances around rocks islands or make entry into harbor impossible. In the inside waters, particularly in the San Juans, navigation near rocks can be very hazardous due to very strong tidal and inexperienced currents, sailors are well advised to be extremely cautious, even during ideal weather. There are a number of places in the State where the summer resident seabirds can be observed, perhaps even better than on the colonies themselves. Most of these are included in Wahl and Paulson (1981) and full details are given there.

Trips to view pelagic birds on ocean encounter not only the nesting species, including stormpetrels and Cassin's Auklets not visible from shore, but also such species as Black-footed Albatrosses (<u>Diomedea nigripes</u>), Northern Fulmars (Fulmarus glacialis), and several species of shearwaters. Details can be obtained through the Seattle Audubon Society.

Ocean jetties at Ocean Shores, Westport, and Ilwaco (north jetty of the Columbia River) extend out from shore and allow, in good excellent views of conditions, Birds rest on and seabirds. forage around the jetties, and vast numbers pass by during Pigeon migration. Guillemots often nest in crevices in the jetties themselves, and large numbers of gulls, cormorants, sea ducks, rock shorebirds, and other species can be seen in season.

The lighthouse site at Point Wilson, Fort Worden State Park, near Port Townsend is an excellent location all year. Rhinoceros Auklets from Protection Island feed offshore, and large numbers of many species of birds forage in the strong tidal currents off the point.

Point Roberts, reached through Canada, is the extreme north-western tip of Whatcom County. Lighthouse Park, at the southwest

tip of the Point, is an excellent place to see seabirds close to shore, especially when the tide is running.

Green Point, in Washington Park, Anacortes, overlooks Rosario Strait and, while Bird Rocks can be seen by telescope in the distance, this spot is best known for spectacular flights of cormorants moving between roosts and foraging areas and for large numbers of Common Murres and many other species feeding in the tidal convergences.

Deception Pass, at the north end of Whidbey Island is reached by entering Deception Pass State Park and also has large flocks of birds feeding in strong tidal currents. Pigeon Guillemots, cormorants, loons, and many other species are often present.

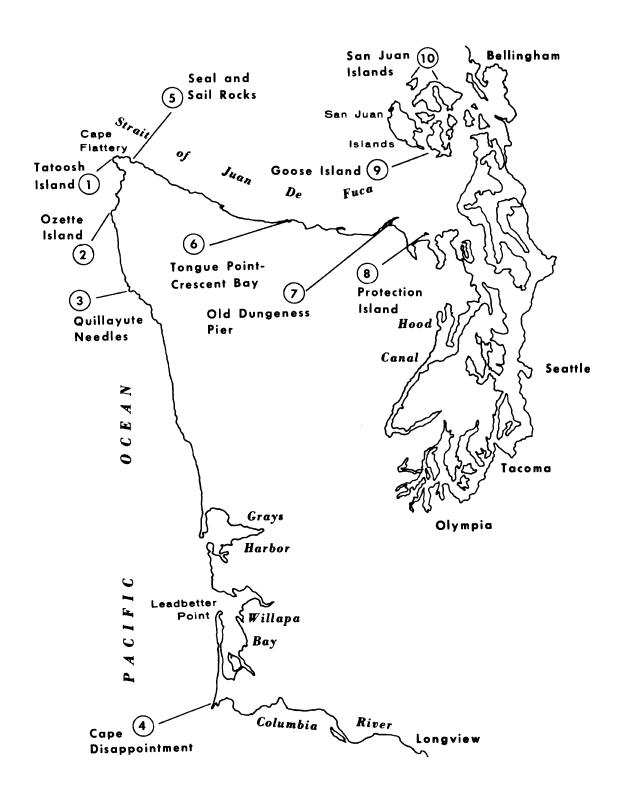
Washington also has what many other places do not--passenger and ferries traveling through car waters where there are seabirds to observe in the appropriate season. While the routes in the southern inland waters of Puget Sound do not often encounter many birds, two Washington State Ferry routes do have abundant The "Keystone Ferry" birds. between Whidbey Island and Port Townsend crosses the tidal fronts of Admiralty Inlet, which drains most of Puget Sound into the Strait of Juan de Fuca and the While large Pacific Ocean. numbers of birds of many species may be seen during the 35-minute most abundant crossing, the species are Rhinoceros Auklets in summer, and Common Murres in winter, and qulls during all Thousands of Rhinoceros seasons. from the colonies at Auklets, Smith Protection Island and

Island, can be seen particularly on the west side of Admiralty Inlet. Tufted Puffins are also possible here.

The other ferry route with good bird observation possibilities is the ferry from Anacortes to Friday Sidney, Harbor orBritish Columbia. The ferry passes, at distance, some number a of important colonies. Foraging birds and others moving from one feeding area to another are often seen close to the vessel. ferry to Sidney normally passes close to Mandarte Island, B.C., which has hundreds of nesting cormorants, thousands of nesting gulls, as well as Pigeon Guillemots and Black Oystercatchers. This is one of the largest colonies in the inside waters of Washington and British Columbia. Bald Eagles are often seen in the San Juans and Gulf Islands, with largest numbers in winter.

excellent location One viewing nesting seabirds is not listed below. That is Point Grenville, where the many offshore rocks and islands can be seen well the lighthouse However, the access to this former Coast Guard station is question-The property able at present. itself is now under Ouinault Tribal jurisdiction and Indian access has not been allowed recently, at least at writing of this catalog.

Hiking the outer coastal beaches of the Olympic National Park has been a popular form of recreation for years. Many of the offshore nesting colonies may be seen from along the shore, though a telescope is necessary and transporting the necessary equipment while back-packing makes this out of the question for most people.



VIEW POINT: Cape Flattery

COLONY: Tatoosh Island

ACCESS Follow the signs in

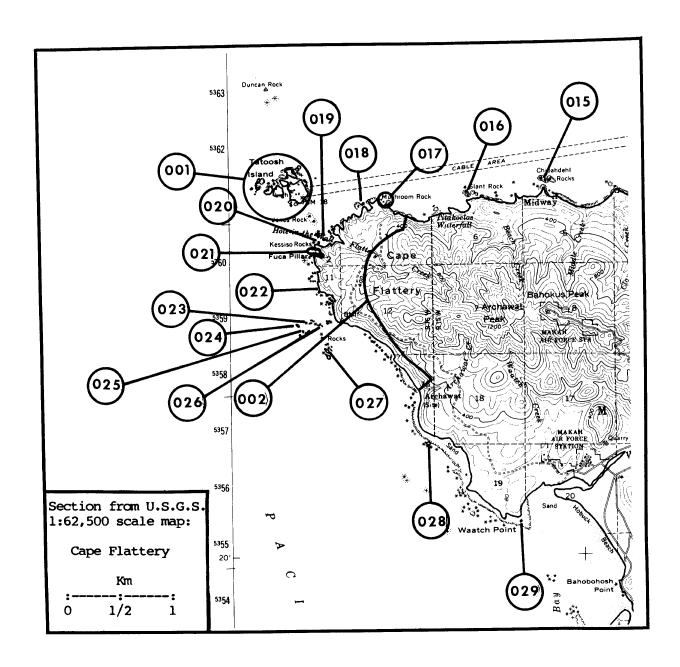
Neah Bay to "Cape Flattery." The road from the west end of Neah Bay circles the Cape itself. The parking area for the trail to the Cape Flattery viewpoint on the cliffs is about 5 miles from Neah Bay. It is about one-half mile down a trail, with

down a trail, with some stepping over tree roots under the forest, to the edge of the cliffs.

### SEABIRD SPECIES:

From the viewpoint at the edge of the cliffs--caution is advised: do not get too close to the edge--

Tatoosh Island is visible offshore, and with a telescope, birds can be seen on nesting territories or flying to and from foraging areas offshore. Pelagic Cormorants, Black Oystercatchers, Glaucous-winged Gulls, Common Murres, Pigeon Guillemots, and Tufted Puffins may be clearly, if distantly, seen. Leach's and Fork-tailed Storm-Petrels and Cassin's Auklets nest here, too, but are strictly nocturnal and only infrequently seen near the island during daylight hours. Pelagic Cormorants and Black Oystercatchers also nest on sea stacks closer to Cape Flattery and can be seen there also. A great amount of bird activity can often be seen from Cape Flattery, from vast flocks of shearwaters feeding at the entrance to the Strait of Juan de Fuca, to flocks of migrating Brants and hawks passing in the spring. Gray Whales may be seen during their spring migration, with some passing directly under the cliff view point.



Cape Alava

COLONY:

Bodelteh Islands,

Ozette Island

ACCESS:

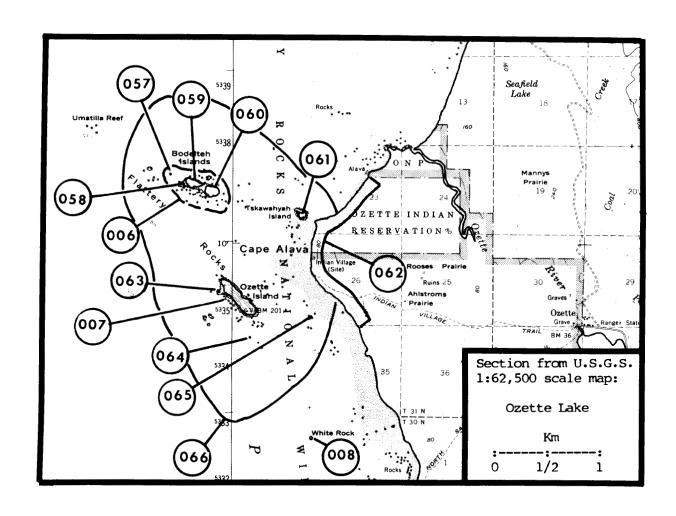
The Cape Alava trail is 3.3 miles long, from Lake Ozette to the Cape. The trail is reached by a road

leavi

leaving Highway 110 west of Sekiu.

# SEABIRD SPECIES:

Pelagic Cormorants, Black Oystercatchers, Glaucous-winged Gulls, Common Murres, Guillemots and Tufted Puffins can be seen by telescope on the islands offshore. In addition, storm-petrels and Cassin's Auklets nest there. One of the few places in the State where Sea Otters may be seen from shore is near Ozette Island, to the south of Cape Alava.



Rialto Beach or

LaPush

COLONY:

Quillayute Needles

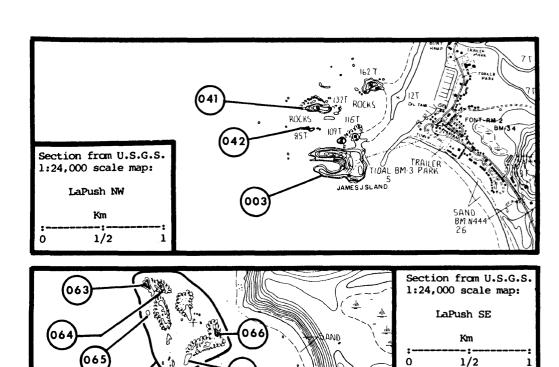
ACCESS:


Leave Highway just north of Forks, go about 10.5 miles where the right fork in the road goes to Mora Campground, Olympia National Park, and then to Rialto Beach, just the river across from LaPush. The left fork goes to

the town of LaPush.

## SEABIRD SPECIES:

the Rialto Beach, From Quillayute Needles are visible just beyond wooded James Island. With a telescope, nesting murres, quillemots, and Tufted Puffins, may be seen along with many other species, including Harlequin Ducks histronicus), (<u>Histrionicus</u> scoters, Bald Eagles (Haliaectus and shorebirds. <u>leucocephalus</u>), For better views of the Quillayute Needles colonies, take the road to LaPush (left-hand fork). LaPush it is possible to walk the beach south and from there to look at the offshore islands and their colonies.





LaPush U.S. Coast Guard

Cape Disappointment Interpretive Center

overlook, lighthouse

COLONY:

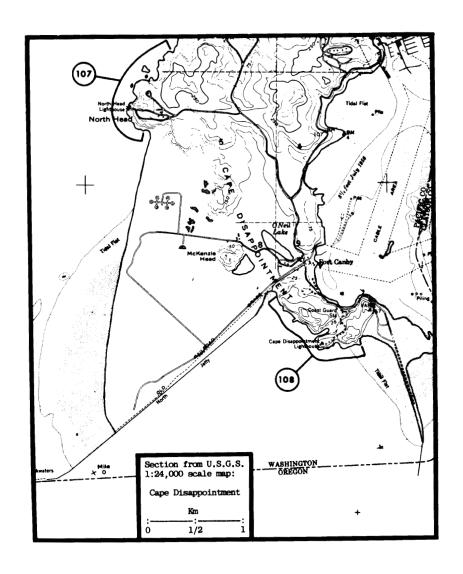
Cape Disappointment


ACCESS:

Reach the Lewis and Clark Interpretive Center by following directions from Ilwaco. The access trail to the Cape Disappointment lighthouse is also marked.

SEABIRD SPECIES:

The nesting Brandt's and Pelagic cormorants can be seen by peering over the edge of the cliff at the interpretative center (stay behind the fence!) or from the lighthouse site with a telescope. This is one of only four known locations where Brandt's Cormorants nest in Washington and views here are good.





Cape Disappointment (174108) U.S. Coast Guard

Highway 112 east of

Neah Bay

COLONY:

Seal and Sail Rocks

ACCESS:

Pull off where space permits. Can be viewed by small boat

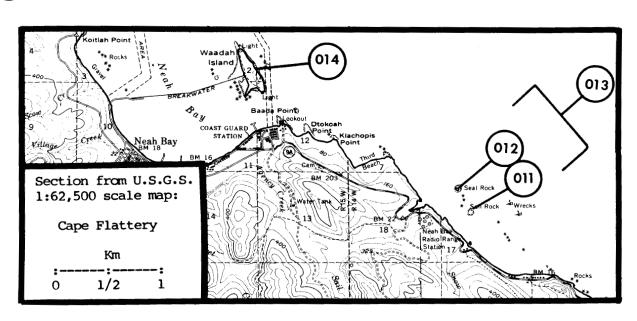
from a distance.

**SEABIRD SPECIES:** 

Cormorants, Black Oyster-catchers, Glaucous-winged Gulls, Pigeon Guillemots, and Tufted Puffins can be seen by telescope on these rocks: the only sizeable colony between Cape Flattery and

Port Angeles.

5



Tongue Point, Salt

Creek Recreation

Area

COLONY:

Tongue Point-Crescent Bay


ACCESS:

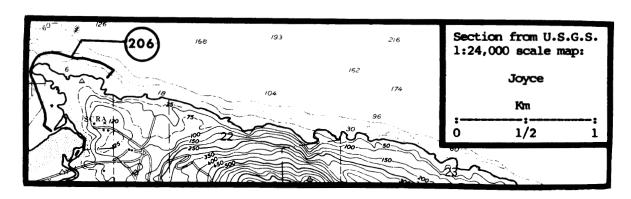
Leave Highway 112 about 13 miles west of Port Angeles at signs from Salt Creek Recreation Area (Clallam County Park). Follow the road through the camping area to

Tongue Point.

**SEABIRD SPECIES:** 

While this is not a "colony" as such, it is a good place to see Black Oystercatchers and Pigeon Guillemots at close range during the nesting season. Marbled Murrelets are usually here, too.





VIEW POINT: Old Dungeness ("3

Crabs")

COLONY: Abandoned pier

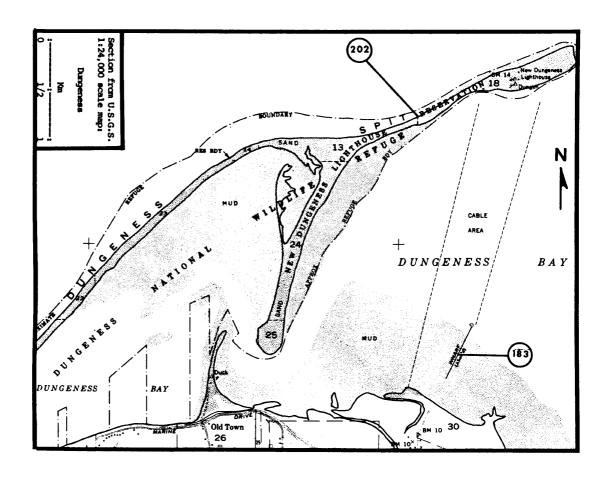
ACCESS: Limited parking is

available at the end of the road next to the 3 Crabs Restaurant (do not

use the restaurant parking lot).

**SEABIRD SPECIES:** 

The old pier offshore is used by nesting Pelagic Cormorants and Glaucous-winged Gulls, which can be seen quite closely by telescope.



VIEW POINT: Boat

COLONY: Protection Island

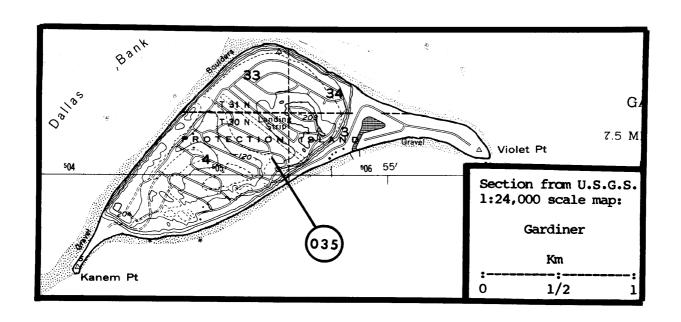
ACCESS: Boats may be rented or larger vessels

chartered in Port Townsend.

### SEABIRD SPECIES:

This colony contains the largest number of Rhinoceros Auklets in Washington, along with impressive concentrations οf Black Oystercatchers, gulls, Pigeon Guillemots, and Tufted Puffins. However, this colony is included in this section only because it is so well known and accessible, and compared to the open ocean coast, is in relatively sheltered waters. Because of possible disturbance of nesting cormorants,

puffins, and hauled-out harbor seals, close approach is ill-The north side of the advised. island is fraught with gational hazards and puffins in chased off be particular can cliffs on the south side. Most of the nesting seabirds can be seen much better at foraging areas. Rhinoceros Auklets can be seen close at hand at dusk offshore from the west end of the island as they bring food to chicks. Thousands of Rhinos feed during the daytime in Admiralty Inlet and can be seen from Point Wilson and the Keystone Ferry. The completion acquisition of Protection Island by the U.S. Fish and Wildlife Service as a refuge subsequent and development facilities interpretive and programs will minimize disturbance to animals and provide viewing possibilities in the future.



VIEW POINT: Cattle Point

COLONY: Goose Island

ACCESS: Drive from Friday Harbor on San Juan

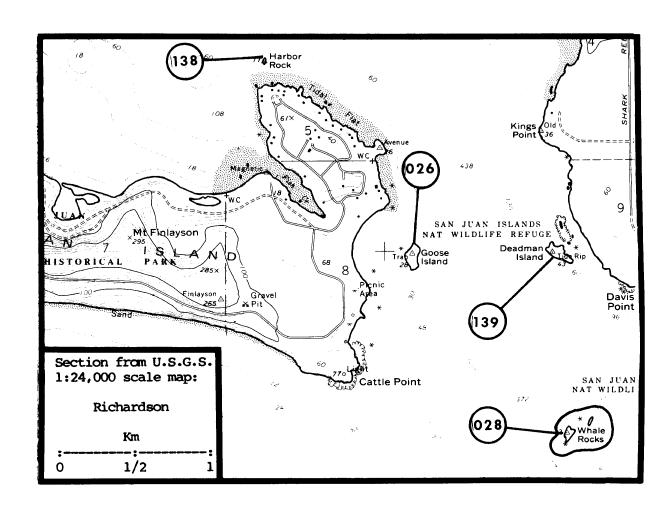
Island to Cattle
Point at the south
end. There is a
State Department of

Natural Resources park on the site of an old lighthouse

generator station.

# **SEABIRD SPECIES:**

Goose Island is a small island offshore from Cattle Point, in the narrow entrance to San Glaucous-winged Gulls Channel. and Black Oystercatchers here, and many other seabirds can be seen foraging in the tidal currents and along the shorelines. Whale Rocks and Mummy Rocks are visible to the east, near Lopez These are very important Island. cormorant roosting sites. lions may be seen near them in the winter, and Minke Whales may be seen in the passage. Eagles are also numerous in the area, and river otters may be seen.



VIEW POINT: Boat

COLONY: Colonies in San Juan

Islands area

ACCESS: Small boats may be

chartered in Anacortes and Friday

Harbor.

# SEABIRD SPECIES:

There are many accessible small islands throughout the San Juan Islands. Almost all of these already have a great deal of disturbance due to small boats, scuba diving, and other

activities, however, and close approach is not advised.

Species nesting in the San Juans include Double-crested and Pelagic cormorants, Black Oystercatcher, Glaucous-winged Gulls, Guillemot, and very few Tufted Puffins. Refer to individual site maps and listings for specifics. Marbled Murrelets may be seen in numbers at several locations in the San Juan Islands. The shoreline of Lopez Island near Point Colville and Watmough Head, Peavine Pass, and Obstruction Pass between Orcas and Blakely Islands, and the southwestern shoreline of Lummi Island are among the best places.

Colville Island (156032) D. Marshall

## APPENDIX C

### NUMBERS OF PIGEON GUILLEMOTS AND MARBLED MURRELETS

All of the marine waters east of Cape Flattery have been systematically surveyed for the presence of marine birds during the summer breeding period. Marine waters of the Strait of Juan de Fuca, San Juan Islands, Georgia Strait, and northeastern bays surveyed during June of 1978 and 1979, using a variety of platforms of observation, such as a small airplane, a smallboat, Washington State Ferry, and land sites (see Manuwal et al. 1979b and Wahl et al. 1981 for details of sites, transect routes, census methods). The results of these surveys for Pigeon Guillemots and Marbled Murrelets are summarized in Appendix Table 1.

The marine waters of Puget Sound (waters south of Admiralty Inlet) and Hood Canal were first systematically surveyed in summer 1982. During this survey, the entire marine shoreline was sampled from a small boat, a small airplane, in some cases, from shore (see Wahl and Speich 1984 for details). All open waters were also sampled. The numbers of Pigeon Guillemots Marbled and Murrelets observed are listed in Appendix Table 2.

As pointed out in the Species Accounts, these surveys are only samples; actual numbers of breeding individuals of each species are likely larger.

Censuses are sensitive variety of factors. Environmental conditions such as sun glare and area, water surface glare condition, and tidal stage all affect the detectability of birds during censuses. The activity patterns of the species determine their presence on the surface during surveys. Pigeon Guillemots often loaf on shore beaches, rocks, logs, and cliff ledges, making detection difficult, especially aircraft. Censuses made during feeding periods likely will fail to detect birds beneath the water Birds may also dive to surface. avoid the approaching boat or aircraft and go undetected. During incubation period, the the incubating adult in the nest would of course also go unobserved.

There have been no systematic surveys along the outer coast of Washington, sensitive to Pigeon Guillemots and Marbled Murrelets, which would allow quantification of their numbers. Numerous pelagic trips out of Westport over the continental slope have shown the species to be rare in deep waters (Wahl, pers. Pigeon Guillemots are found all along the coast where suitable nesting habitat is found. observations are recorded in the colony-site tables in this catalog. Apparently, few if any birds nest along the long stretches of

beaches south of Pt. Grenville, except as observed in the rocks of the jetties at the entrance to Grays Harbor and the cliffs of Cape Disappointment. Marbled Murrelets have been observed along the entire nearshore area of the outer coast. Birds are often seen in the entrance channels of Grays Harbor and Willapa Bay. Birds have been observed in the shallow coastal waters north of the Grays Harbor entrance. During surveys

of the north coastal islands between Pt. Grenville and Cape Flattery, during the summers of 1978 and 1979, Marbled Murrelets were often observed. However, these observations were from a Zodiac and were incidental to colony surveys. Marbled Murrelets appear to stay in shallow waters, and within 1 or 2 miles of shore. Comments on numbers are found in the Species Accounts.

Table 1. Projected totals of Pigeon Guillemots and Marbled Murrelets by  ${\tt MESA}^{\tt a}$  study area subregions, summer of 1978 and 1979.

Subre	gion			Project	ed totals
Number <sup>b</sup>	Area <sup>c</sup> (km²)	Name	Catalog map area	Pigeon Guillemot	Marbled
	()(111 )		area	Guillemot	
0101	840.8	Swiftsure Bank <sup>e</sup>	155	0	0
0201	1883.7	Strait of Juan de Fuca (Outer) •	155	0	0
0203	5.4	Cape Flattery	155	10	1
0204	4.5	Neah Bay	155	2	4
0205	12.9		155 155	<del></del>	25
0205	3.2	Neah Bay to Clallam Bay		20	
0200	20.8	Clallam Bay	155	2	15
0207	20.8	Clallam Bay to Crescent	155 /156	0.0	
0208		Bay	155/156	80	4
0208	1.1 9.0	Crescent Bay	156	15	4
0209	9.0	Crescent Bay to Ediz Hook	156	120	20
0301	1630.8	Strait of Juan de Fuca			
0001	1030.0	(Inner) e	156	50	10
0302	0.4	Ediz Hook	156	(+) <sup>9</sup>	(+)
0303	10.4	Port Angeles	156		
0304	24.0	Voice of America	156	10 150	0 150
0305	4.0	Dungeness Spit	156	150	25
0306	12.0		156		
0307	21.4	Dungeness Bay/Harbor Jamestown	156	40	(+)
0307	13.8	Sequim Bay	156 156	90	0
0309	4.8	Miller Peninsula		15	1
0309	3.1		156	90	30
0310	37.1	Protection Island	156	560	0
0311	10.7	Discovery Bay'	156	30	1 3
0312	21.0	Quimper Peninsula	156	60	
0313	0.3	Whidbey Island Smith Island	156	30	10
0314	5.6		156	20	0
0316		Deception Pass	156	15	10
	8.9	Lopez Island (south shore)	156	170	30
0317	3.5	San Juan Island (south shore)	156	2	3
0401	40.9	Admiralty Inlet <sup>f</sup>	156	35	10
0501	73.9	Bellingham Channel <sup>f</sup>	156	80	10
0502	10.2	Guesnes Channel	156	30	20
0503	11.5	Fidalgo Bay	156	3	2

(continued)

Table 1. Continued

Subre	egion			<u>Projected</u>	<u>totals<sup>d</sup></u>
£.	_		Catalog		
Number <sup>b</sup>	Area <sup>c</sup>	Name	map	Pigeon	Marbled
	(km²)		area	Guillemot	Murrelet
0504	80.0	Padilla Bay <sup>f</sup>	156	20	30
0505	66.0	Samish Bay <sup>t</sup>	156	20	60
0506	158.0	Bellingham Bay <sup>f</sup>	156	30	25
0507	16.1	Hale Passage	156	20	260
0601	25.0	Lummi Bay <sup>f</sup>	156	(?)	(+)
0602	14.1	Cherry Point	156	30	20
0603	19.0	Birch Bay <sup>†</sup>	156	30	1
0604	9.5	Semiahmoo Spit	156	1	10
0605	12.8	Drayton Harbor	156	1	5
0606	157.0	Boundary Bay <sup>†</sup>	156	40	340
0607	34.4	San Juan Islands -			
		Northern Tier'	156	130	30
0608	288.3	Georgia Strait <sup>e</sup>	156	60	320
0701	16.3	Pt. Roberts	156	10	170
0702	6.1	Tsuwwassem Bay	156	0	2
0703	364.5	Georgia Strait <sup>e</sup>	156	10	110
0801	338.7	Northern Haro Strait	156	150	110
0802	224.4	Southern Haro Strait <sup>†</sup>	156	30	0
0901	123.2	Southern Rosario Straiț <sup>f</sup>	156	50	40
0902	83.1	Central Rosario Strait	156	30	2
0903	92.2	Northern Rosario Strait <sup>f</sup>	156	40	10
1001	103.6	President Channel <sup>f</sup>	156	50	10
1002	50.0	Northern Areas <sup>f</sup>	156	5	2
1101	13.7	Speiden Channel <sup>f</sup>	156	20	0
1102	36.1	Northern San Juan	356	•	2
1103	48.5	Channel <sup>f</sup> Southern San Juan	156	1	2
		Channel <sup>f</sup>	156	4	0
1104	2.5	Wusp Pass	156	3	2
1105	8.8	Upright Channeļ <sup>e</sup>	156	0	3
1106	32.9	Harney Channel <sup>†</sup>	156	10	10
1107	2.5	Obstruction Pass	156	2	2
1108	0.9	Thatcher Pass	156	1	(+)
1201	6.0	Mosquito/Roche Complex	156	40	0

(continued)

Table 1. Concluded

Subre	gion			Projected	d totals
Numberb	Area <sup>c</sup> (km²)	Name	Catalo map area	g Pigeon Guillemot	Marbled Murrelet
1202	1.5	Friday Harbor	156	0	0
1203	15.0	Griffin Bay	156	0	15
1205	1.9	Fisherman Bay	156	0	0
1206	4.6	Swifts/Shoal Bays	156	10	5
1207	2.0	Deer Harbor	156	10	2
1208	9.1	West Sound	156	2	0
1209	29.6	East Sound <sup>f</sup>	156	1	0
1210	23.9	Lopez Sound	156	20	<u> </u>
TOTALS				2,605	1,991

### NOTES:

- a. Refers to Marine Ecosystem Analysis Program, National Oceanic and Atmospheric Administration, Seattle, Washington. For full details of this extensive project see Wahl et al. 1981.
- b. These are MESA subregion numbers. Many numbers were assigned during the MESA project. The numbering system was then subsequently extended to cover all marine waters of Washington (Wahl and Speich 1980). Subregion boundaries, although arbitrary, generally follow natural geographic and oceanographic features. Subregion boundaries and numbers are shown in maps on pages 502-507.
- c. The surface area, km<sup>2</sup>, of the subregion.
- d. These are projected totals based on the mean density calculated from all censuses in the subregions in June of 1978 and 1979. The mean density was extended to the Subregion Area to obtain the projected totals. For full details see Wahl et al. (1981).
- e. This subregion consists entirely of offshore waters, greater than 20 m deep. See Wahl et al. (1981) for full details. If no comments are made, the subregion consists entirely or primarily of nearshore waters less than 20 m deep.
- f. This subregion contains nearshore waters and significant proportions of offshore waters. See Appendix A in Wahl et al. 1981 for full details.
- g. Number present indeterminant but probably small.

Table 2. Numbers of Pigeon Guillemots and Marbled Murrelets observed during censuses of Puget Sound nearshore waters, Summer 1982. All nearshore areas were surveyed 100% except for Admiralty Inlet (0401) with only 20% of the nearshore area surveyed and Penn Cove/Crescent Harbor (1402) with only 75% of the nearshore area surveyed.

		Catalog		Numbers o	bserved
Sul	oregion	map	Survey	Pigeon	Marbled
Number	Name	area	Survey type <sup>b</sup>	Guillemot	Murrelet
0401	Admiralty Inlet	156	В	7	3
0402	Southern Admiralty				
	Inlet	156/175	A/B	43	20
0403	Port Townsend	156	В	71	159
0404	Oak Bay	156/175	В	21	49
0405	Killisut Harbor	•	В	118	0
1401	Skagit Bay	156	A	6	2
1402	Penn Cove/Crescent				
	Harbor	156	S	88	0
1403	Saratoga Passage	156	A	9	21
1404	Holmes Harbor	156	A	1	4
1405	Port Susan	156	A	5	2
1406	Possession Sound	156/175	A	8	24
1501	Hood Canal Entrance	175	A	28	26
1502	Port Ludlow	175	В	3	1
1503	Port Gamble	175	A	0	0
1504	Northern Hood Canal	175	Α	3	10
1505	Central Hood Canal	175	Α	0	2
1506	Dabob Bay	175	A	6	17
1507	Quilcene Bay	175	A	0	2
1508	Southern Hood Canal	175	A	2	8
1509	Anna's Bay	175	A	0	18
1510	Great Bend	175	A	3	3
1601	Northern Puget Sound	175	A	10	1
1602	Northcentral Puget				
	Sound	175	A/B	32	4
1603	Central Puget Sound	175	В	15	12
1604	Elliott Bay	175	В	4	0
1605	East Passage	175	A	0	1
1606	Colvos Passage	175	A	1	0
1607	Commencement Bay	175	В	10	0
1635	Dalco Passage	175	В	2	0
1608	The Narrows	175	В	3	2

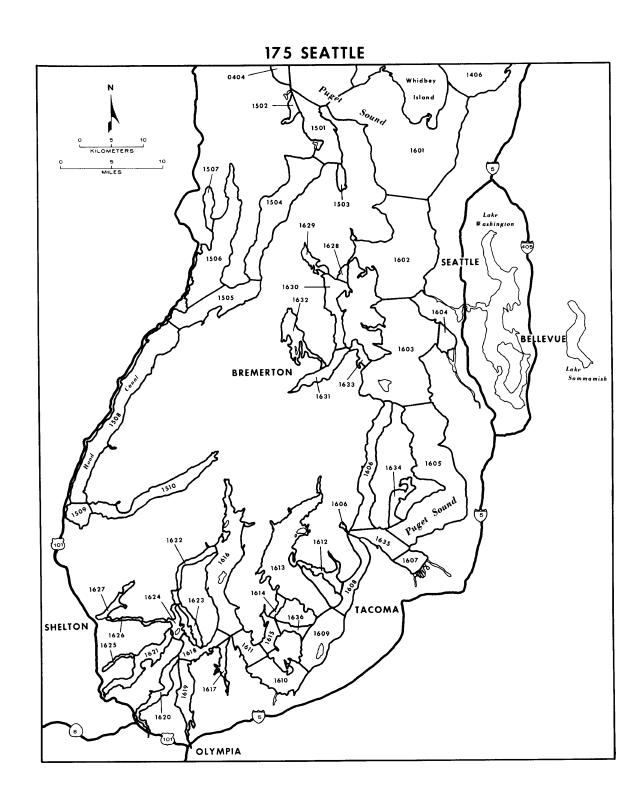
(Continued)

Table 2. Concluded

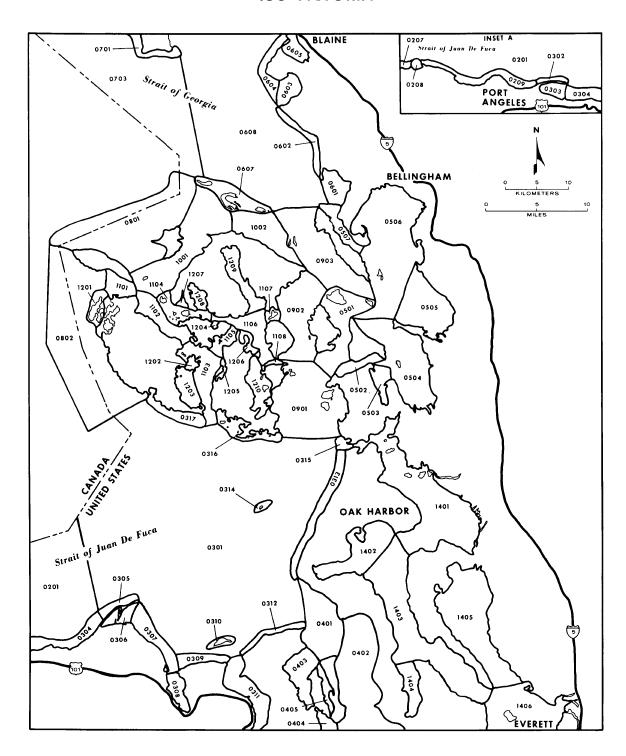
Subregion Number <sup>a</sup> Name		Catalog map area	Survey type <sup>b</sup>	<u>Numbers ob</u> Pigeon M Guillemot	arbled
1609	Steilacoom	175	В	6	3
1610	Nisqually Reach	175	В	28	12
1611	Treble Point/				
	Johnson Point	175	В	35	2
1612	Hale Passage	175	В	11	0
1613	Carr Inlet	175	В	105	4
1614	Pitt Passage	175	В	18	0
1636	Balch Passage	175	В	8	0
1615	Drayton Passage	175	В	9	4
1616	Case Inlet	175	В	93	5
1617	Henderson Inlet	175	В	12	0
1618	Dana Passage	175	В	9	
1619	Budd Inlet	175	В	36	0
1620	Eld Inlet	175	В	21	0
1621	Totten Inlet	175	В	44	0
1622	Pickering Passage	175	В	8	0
1623	Peale Passage	175	В	11	0
1624	Squaxin	175	В	19	0
1625	Skookum Inlet	175	В	8	0
1626	Hammersley Inlet	175	В	49	0
1627	Oakland Bay	175	В	1	0
1628	Agate Passage	175	В	27	0
1629	Liberty Bay	175	В	20	0
1630	Port Orchard	175	В	46	4
1631	Sinclair Inlet	175	В	8	0
1632	Dyes Inlet	175	В	18	0
1633	Rich Passage	175	В	1	1
1634	Quartermaster Harbor	175	S	3	_1
TOTALS				1,153	429

a. These are MESA subregion numbers. Many numbers were assigned during the MESA project. The numbering system was then subsequently extended to cover all marine waters of Washington (Wahl and Speich 1980). Subregion boundaries, although arbitrary, generally follow natural geographic and oceanographic features. Subregion boundaries and numbers are shown in maps on pages 501-506.

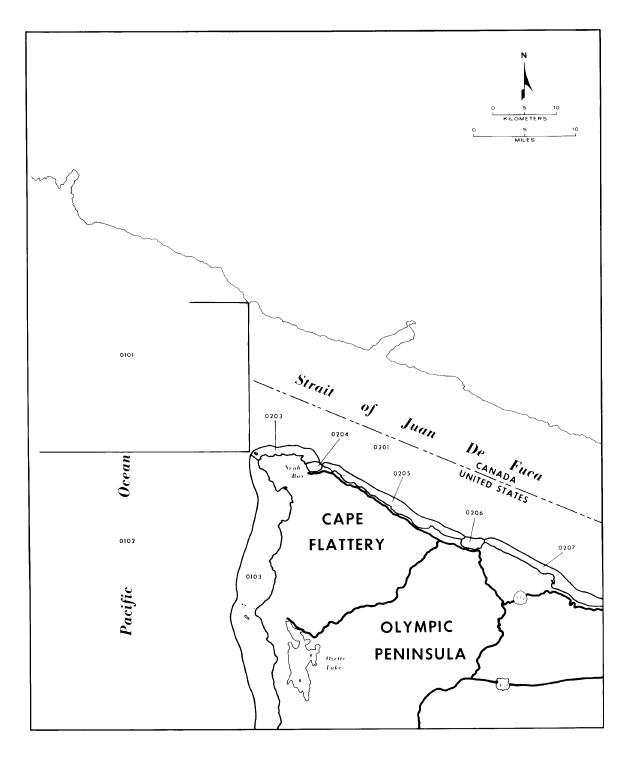
b. Survey type (observation platform) codes: A = airplane; B = small boat (and Washington State Ferry); and S = shoreline.

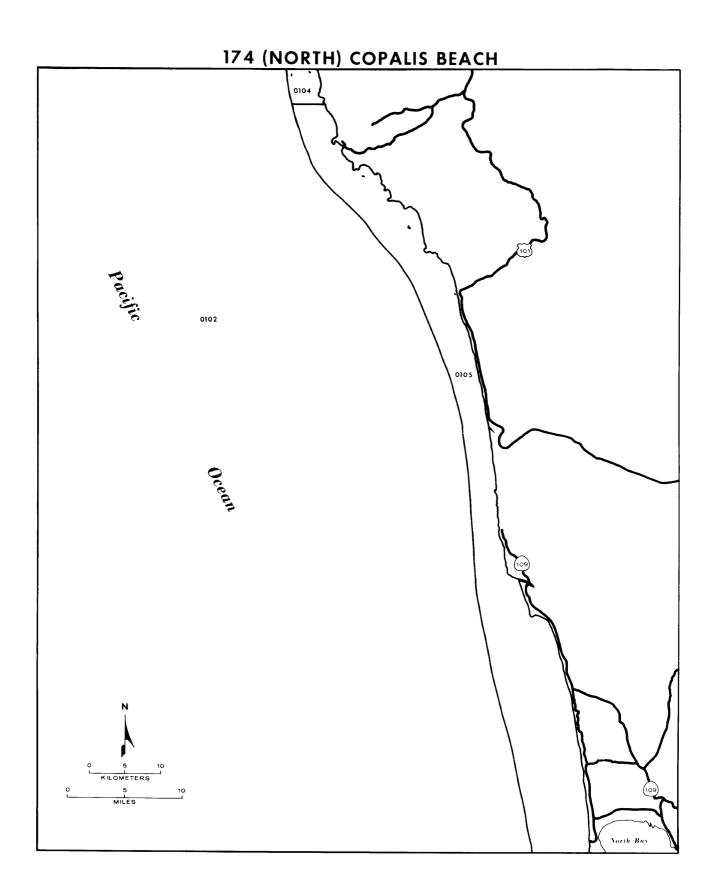


# 156 VICTORIA

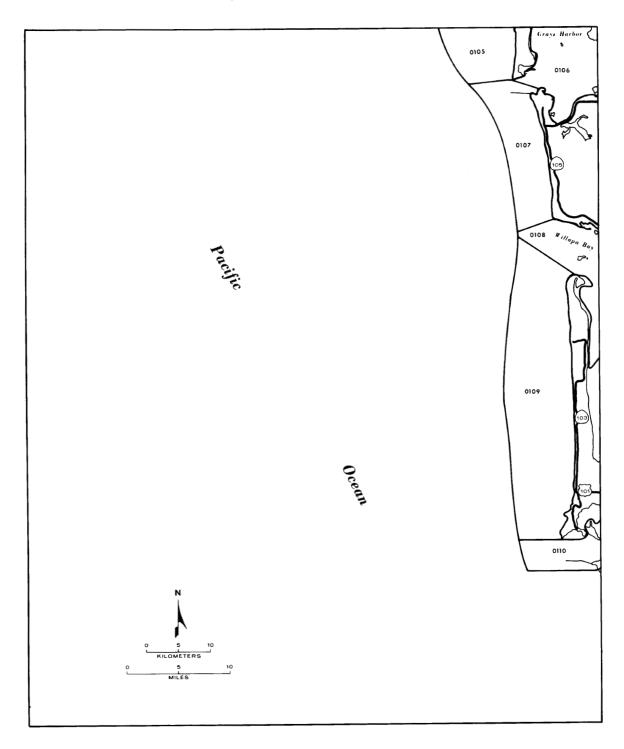


# 155 CAPE FLATTERY

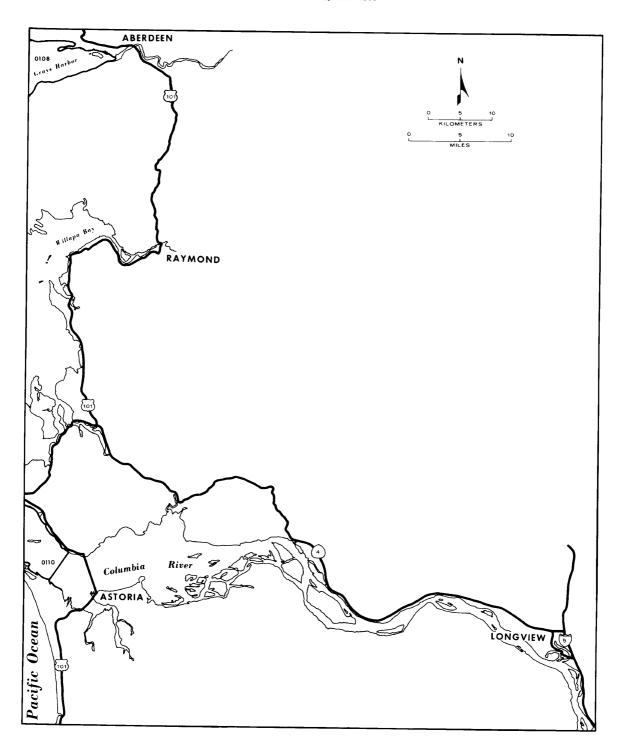




174 (SOUTH) COPALIS BEACH



# 195 HOQUIAM



APPENDIX D
PHOTOGRAPH SITE INDEX

Site Name	Site Number	Page
Alexander Island	(174010)	345, 346
Abbey Rock	(174014)	347
Bare Island	(156013)	147
Bird Rocks	(156024)	161, 168
Bird Rocks (South Rock)	(156024)	160
Bodelteh Island, east	(155060)	324, 325
Bodelteh Island, middle	(155059)	312, 313, 324
Bodelteh Island, west	(155058)	312, 313
Buck Island	(156140)	242
Cake	(174002)	337, 341, 400
Cakesosta	(174050)	367
Cape Disappointment	(174108)	433, 486
Cape Flattery, mainland	(155002)	288
Carroll Island	(155010)	297, 299
Castle Island	(156031)	174
Colville Island	(156032)	175, 180, 493
Colville Annex	(156166)	175, 257
Dahdayla	(174040)	368
Deadman Island	(156139)	228
Deception Island	(156173)	258
Destruction Island	(174016)	402, 403
"Dhuoyautzachtahl"	(174049)	367, 371
Dungeness Spit	(156202)	278
Dungeness, Wharf	(156183)	263
Erin	(174101)	409
Erin's Bride	(174102)	409
Father-and-Son	(155054, 155055)	309
Flower Island	(156022)	154
Gertrude Island	(175048)	124
Goose Island	(156026)	167
Goose Island	(174023)	416, 417
Graveyard Spit	•	·
(Dungeness Spit)	(156202)	279
Grenville Pillar	(174100)	406
Grenville Arch	(174021)	407, 408
Gull Rock	(156018)	153

(Continued)

APPENDIX D. Concluded

Site Name	Site Number	Page
Gunpowder Island	(174106)	423, 430, 431
Hall Island	(156030)	173
Iceburg Island	(156151)	256
Jagged Island	(174027)	356, 361, 364
James Island	(174003)	401
La Push		484
Little Hogsback	(174095)	405
Lone Tree Island	(156004)	135
Lummi Rocks	(156007)	136
North Head	(174107)	432
Northwest Island	(156172)	258
Ozette Island	(155007)	293, 327
"Paahwoke-it"	(155070)	299, 323
Pass Island	(156174)	258
Patos Island	(156001)	131
Peapod, North	(156009)	196
Peapod, South	(156010)	197
Peapod, Middle	(156074)	207
Perkins Reef	(174011)	377
Pt. Grenville	(174099)	406, 407
Point-of-Arches	(155004)	290, 326
Pointer Island	(156023)	157
Port Angeles	(156190)	264, 274
Protection Island		
Protection Island	(156035)	181, 183, 190
Puffin Island	(156002)	192, 194
	(156003)	133
Quillayute Needle	(174052)	375, 388 343, 370
Rounded Island	(174007)	343, 379
Sand Island	(174024)	83, 419
Sea Lion Rock	(174001)	335
Secar Rock	(156148)	246
Sister, Little	(156006)	135
Sister, Middle	(156005)	135
Skipjack Island	(156012)	143
Smith and Minor Islands	(156181)	262
Split Rock	(174018)	352, 394
Table Rock	(174051)	367, 369
Tatoosh Island	(155001)	287, 328, 329
Tunnel Island	(174092)	404
Viti Rocks (North)	(156011)	141
Whaleback Island	(174105)	430
Whitcomb Island	(174025)	428
White Rock	(156016)	150
White Rock	(155008)	301
Williamson Rocks	(156025)	165
Willoughby Rock	(174017)	23, 351, 394

# APPENDIX E

# AVAILABILITY AND PUBLISHING STATUS OF WATERBIRD ATLASES AND CATALOGS

Most of the listed atlases or catalogs are no longer available from the U.S. Fish and Wildlife Service, but may be found in the Federal Documents section in some libraries under the Superintendent of Documents code I 49.89/2 (see your local librarian for the location of the nearest library designated as a Federal Depository). Most may also be ordered from the National Technical Information Service (NTIS) at a cost (NTIS/U.S. Department of Commerce/5285 Port Royal Road/Springfield, VA 22161).

### ATLANTIC COAST:

- Erwin, R.M., and C.E. Korschgen. 1979. Coastal waterbird colonies: Maine to Virginia, 1977. An atlas showing colony locations and species composition. U.S. Fish Wildl. Serv. FWS/OBS-79/08. 647 pp. NTIS PB80 147 945
- Osborn, R.G., and T.W. Custer. 1978. Herons and their allies: atlas of Atlantic coast colonies, 1975 and 1976. U.S. Fish Wildl. Serv. FWS/OBS-77/08. 211 pp. NTIS PB297 864
- Portnoy, J.W., R.M. Erwin, and T.W. Custer. 1981. Atlas of gull and tern colonies: North Carolina to Key West, Florida (including pelicans, cormorants, and skimmers). U.S. Fish Wildl. Serv. FWS/OBS-80/05. 121 pp. NTIS PB82 116 054

# FLORIDA:

Nesbitt, S.A., J.C. Ogden, H.W. Kale II, B.W. Patty, and L.W. Rowse. 1982. Florida atlas of breeding sites for herons and their allies: 1976-78. U.S. Fish Wildl. Serv. FWS/OBS-81/49. 449 pp. NTIS PB83 138 438

# **GULF COAST:**

Portnoy, J.W. 1977. Nesting colonies of seabirds and wading birds - coastal Louisiana, Mississippi, and Alabama. U.S. Fish Wildl. Serv. FWS/OBS-77/07. 126 pp. NTIS PB 286 216

### TEXAS:

Texas Colonial Waterbird Society. 1982. An atlas and census of Texas waterbird colonies 1973-1980. Caesar Kleberg Wildlife Research Institute, Texas A&I University, Kingsville. 358 pp. (not available from USFWS)

### GREAT LAKES:

Scharf, W.C. 1978. Colonial birds nesting on man-made and natural sites in the U.S. Great Lakes. U.S. Army Eng. Waterways Exp. Stn., Vicksburg, Miss. Tech. Rep. 0-78-10, and U.S. Fish Wildl. Serv. FWS/OBS-78/15. 136 pp. + appendixes. NTIS AD A061 818

## CALIFORNIA:

Sowls, A.L., A.R. DeGange, J.W. Nelson, and G.S. Lester. 1980. Catalog of California seabird colonies. U.S. Fish Wildl. Serv. FWS/OBS-80/37. 371 pp. NTIS PB81 212 599

### OREGON:

Pitman, R.L, J. Hodder, M.R. Graybill, and D.H. Varoujean. 1988. Catalog of Oregon seabird colonies. U.S. Fish Wildl. Serv. Biol. Rep. 88(7). (Unpubl)

# ALASKA:

Sowls, A.L., S.A. Hatch, and C.J. Lensink. 1978. Catalog of Alaska seabird colonies. U.S. Fish Wildl. Serv. FWS/OBS-78/78. 153 pp. + appendixes.

# UNITED STATES:

Spendelow, J.A., and S.R. Patton. 1988. National atlas of coastal waterbird colonies in the contiguous United States: 1976-82. U.S. Fish Wildl. Serv. Biol. Rep. 88(5). x +326 pp.

REPORT DOCUMENTATION	1. REPORT NO. Biological Report 88	(6)* <sup>2.</sup>	3. Recipi	ient's Accession No.
PAGE 4. Title and Subtitle		\ \ \ \ \ \ \ \ \ \ \ \ \ \ \ \ \ \ \	5. Repor	t Date
Catalog of Washington Seabird Colonies		1	gust 1989	
Catalog of Washington Seabild Colonies			6.	
7. Author(s) S.M. Speich and	T.R. Wahl		8. Perfor	rming Organization Rept. No
9. Performing Organization Name a	nd Address		10. Proje	act/Task/Work Unit No.
			11. Cont	ract(C) or Grant(G) No.
12. Sponsoring Organization Name	and Address		(G)	
			13. Type	of Report & Period Covered
Department of t	dildlife Service The Interior			
Washington, DC	20240		14.	***************************************
15. Supplementary Notes *OCS Study repo	rt number: MMS 89-005	4		
16. Abstract (Limit: 200 words)				
Washington. It of more than 30 of the State. report.  For each colony location and silocation by la	, and species compose documents more than 400,000 birds, within Eighteen species of secribed, this reported of the colony and titude and longitude sources of informations.	the m seabir ort co a tab	sting areas, with a arine shoreline had ds are discussed in ntains a map showing le with the colony cies present, numb	total pitats n this ng the name, per of
17. Document Analysis a. Descrip				
b. Identifiers/Open-Ended Term	rs.			
Seabird color Colonial bird			birds	
c. COSATI Field/Group				
18. Availability Statement			19. Security Class (This Report)	21. No. of Pages
Unlimited dist	mihution		Unclassified	viii + 510

Unlimited distribution

22. Price

20. Security Class (This Page)
Unclassified