





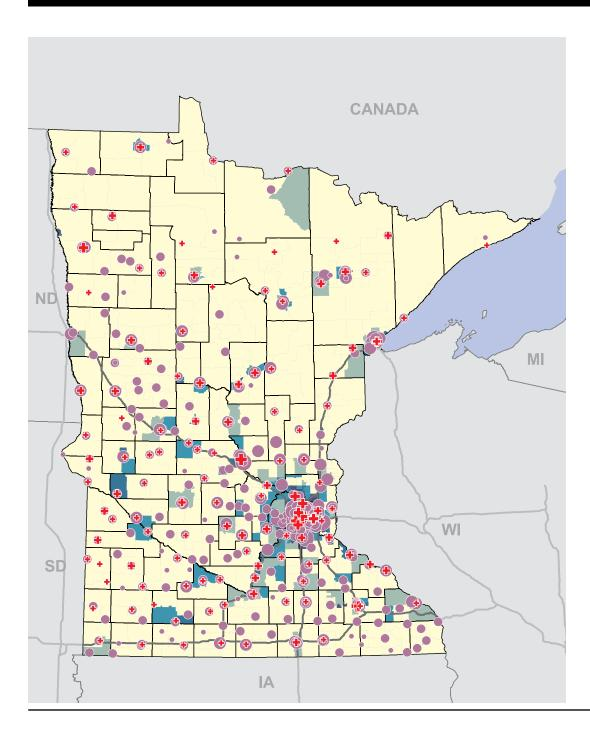
**County Boundary** 

### Roads

#### Number of SNF/NF Beds

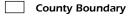
- 200 or More
- 100 to 199
- 50 to 99
- Fewer than 50

- 500 or More
- 200 to 499
- 100 to 199
- Fewer than 100







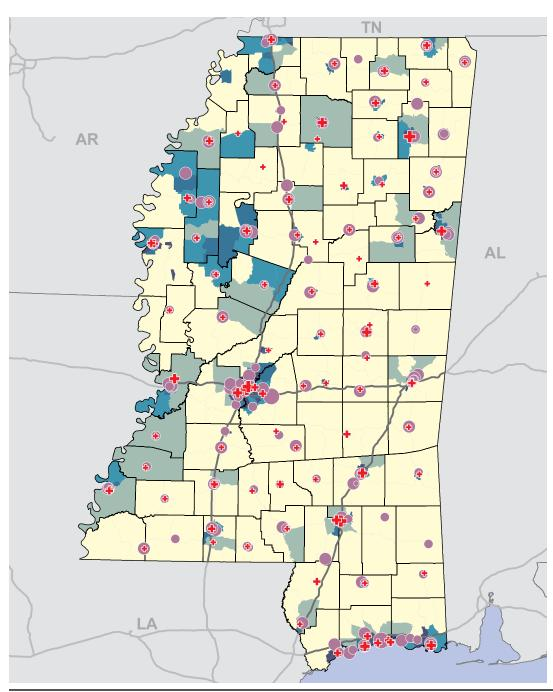


#### Roads

#### Number of SNF/NF Beds

- 200 or More
  - 100 to 199
- 50 to 99
- Fewer than 50

- 500 or More
- 200 to 499
- 100 to 199
- Fewer than 100







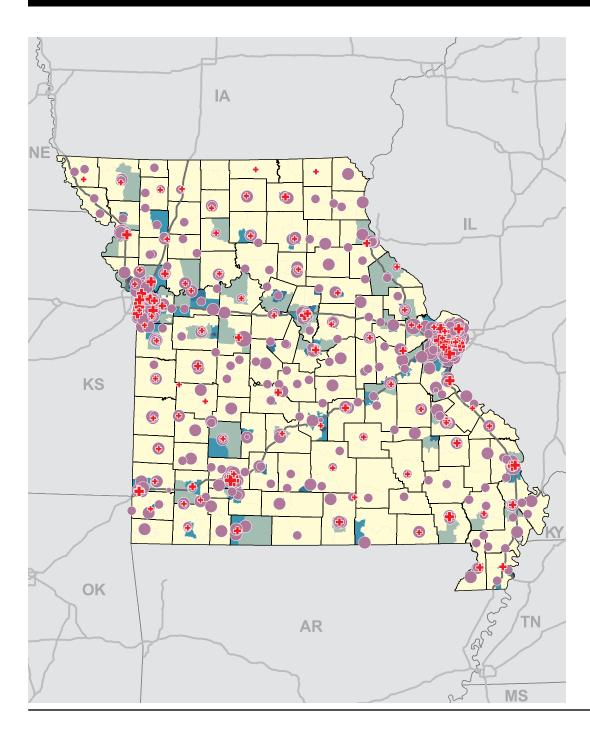
**County Boundary** 

Roads

#### Number of SNF/NF Beds


- 200 or More
- 100 to 199
- 50 to 99
- Fewer than 50

- 500 or More
- 200 to 499
- 100 to 199
- Fewer than 100







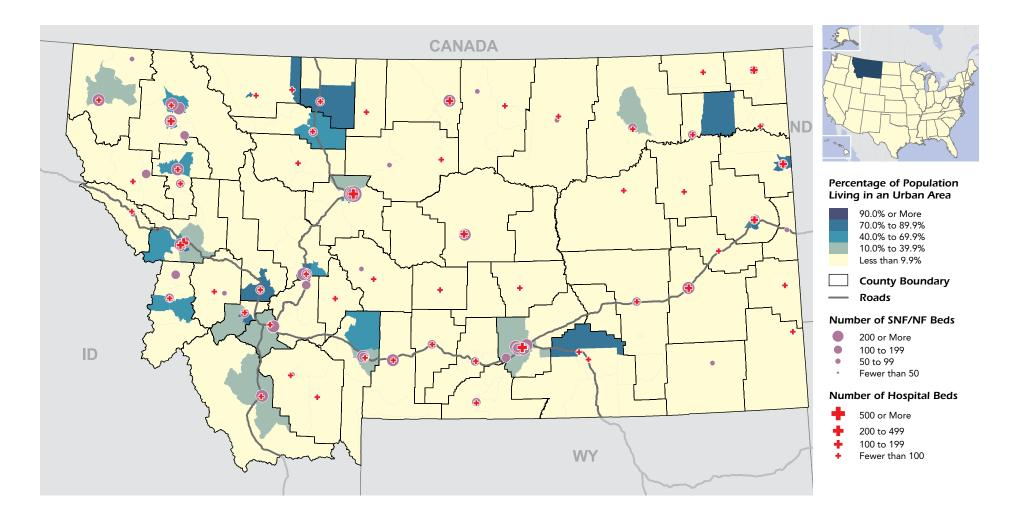


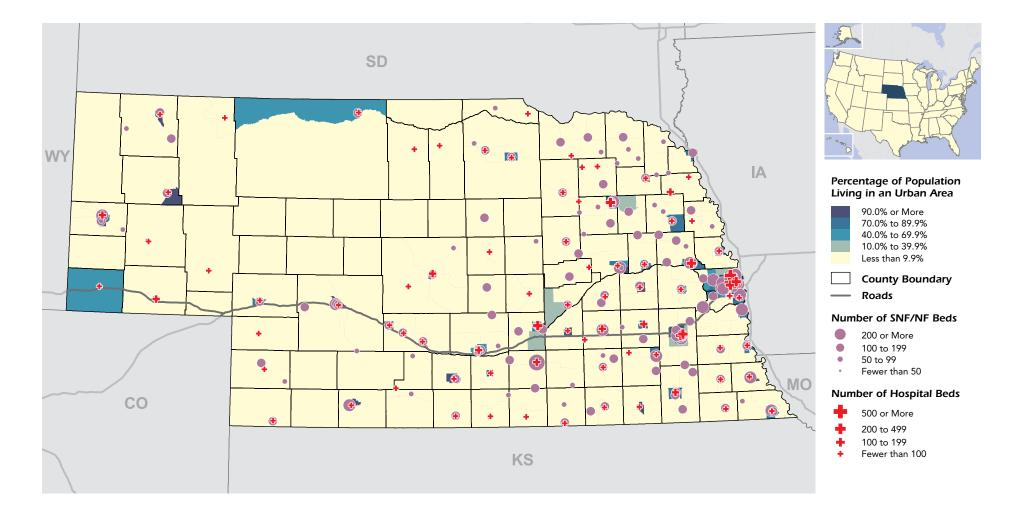
#### Roads

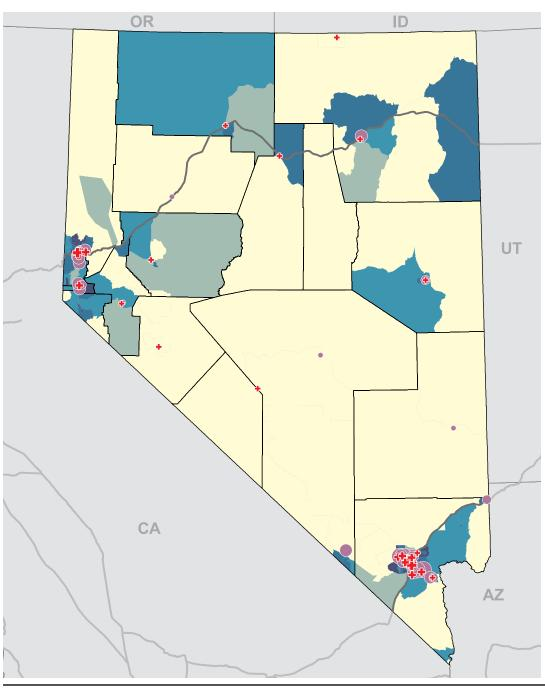
#### Number of SNF/NF Beds

- 200 or More
- 100 to 199
- 50 to 99
- Fewer than 50

- 500 or More
- 200 to 499
- 100 to 199
- Fewer than 100











Less than 9.9%

### County Boundary

— Roads

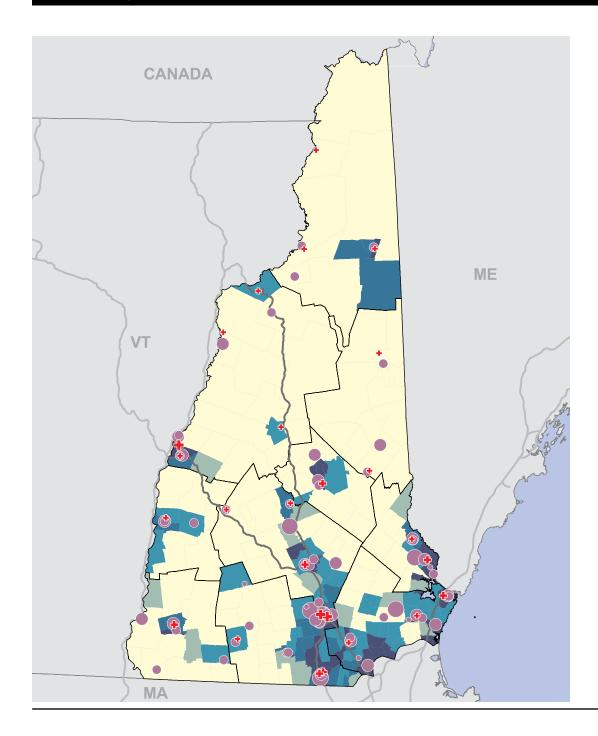
#### Number of SNF/NF Beds

- 200 or More
- 100 to 199
- 50 to 99
- Fewer than 50

### Number of Hospital Beds

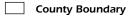
### + 500 or More

- 300 01 1010
- 200 to 499
- + 100 to 199
- Fewer than 100









#### Roads

#### Number of SNF/NF Beds

- 200 or More
- 100 to 199
- 50 to 99
- Fewer than 50

- 500 or More
- 200 to 499
- 100 to 199
- Fewer than 100