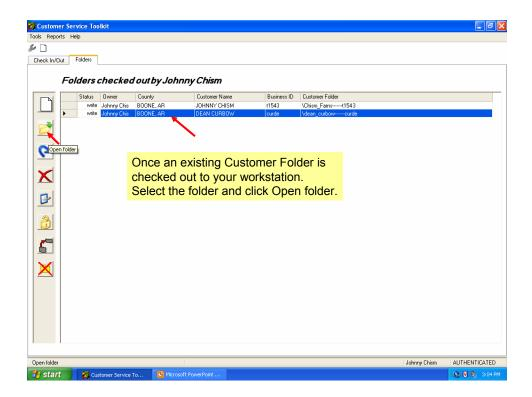
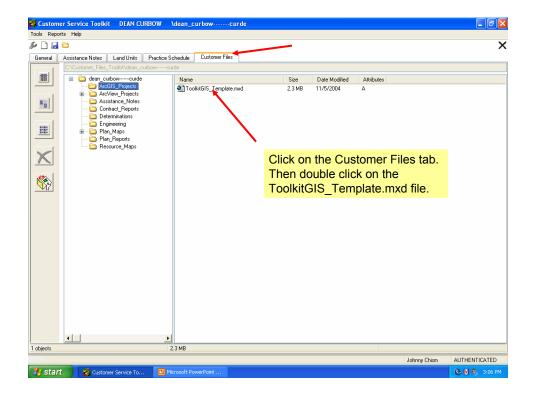
Linking Existing Digitized Land Units to a Map

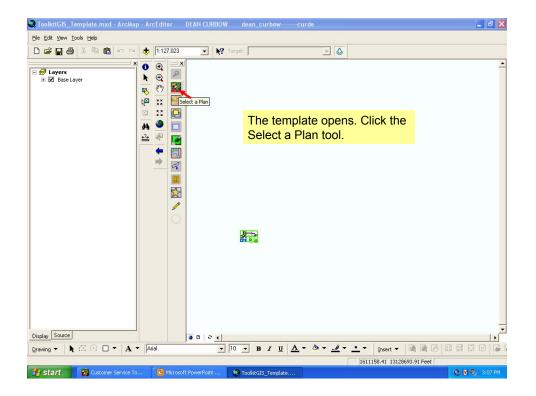
Toolkit 2004



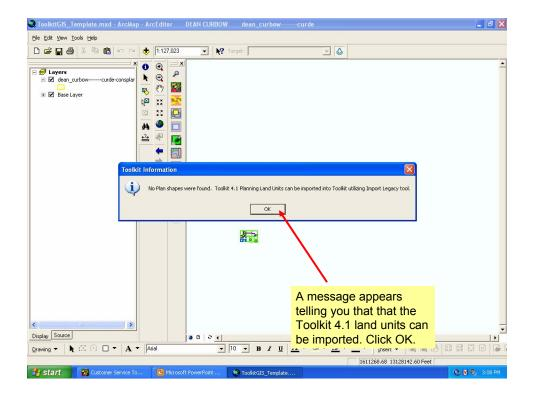
🔀 Customer Service Toolkit DEAN CURBOW \dean_curbowcurde	- 7 🛛
Tools Reports Help	
N 🗋 🔜 😂	×
General Assistance Notes Land Units Practice Schedule Customer Files	
Plan Unmapped Select a Plan Tract Number Lend Unit Acres NRCS Land Use Local Land Use Click the Land Units tab. Use the Drop- down button to select the plan. Expand Collapse	
Add Land Unit Copy Land Unit	
Johnny Chism	AUTHENTICATED
🐉 Start 🔰 💥 Customer Service To 📴 Microsoft PowerPoint	() ♥ ♥, 3:05 PM

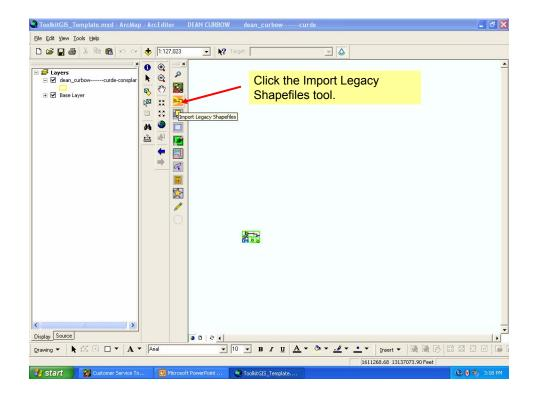
ls Reports Help								
🗋 🛃 🗀 👘								
eneral Assistance Notes	Land Units	Practice Schedule	Customer Files					
Plan								
		Unmapped						
dean_curbowcurde-conspla	2 ×	I Jaci N	umber Land Unit	Acres NRCS Land Use	Local Land Use	CRA	HEL	
		405	1	22.8 Pasture		116A.2		
 Tract 405 		405	2	10.8 Pasture		116A.2		
		405	3	9.5 Pasture		116A.2		
		405	4	7.5 Pasture		116A.2		
		405	5	7.1 Pasture		116A.2		
		405	6	3.3 Pasture 3.2 Pasture		116A.2 116A.2		
		405	8	6.1 Pasture		116A.2		
		405	9	24.7 Pasture		116A.2		
		405	3	24.7 Fasture		1169.2		
	though	these la	nd units w	s appear. No ere digitized ersion of Too	in			
	though ArcVie still sho	these la w in the p	nd units w previous ve mapped. T	ere digitized	in Ikit, they			
	though ArcVie still sho with the	these la w in the p w as un	nd units w previous ve mapped. T	ere digitized ersion of Too	in Ikit, they			
	though ArcVie still sho with the	these la w in the p w as un	nd units w previous ve mapped. T	ere digitized ersion of Too	in Ikit, they	Init	CopyLand	IUnit
	though ArcVie still sho with the	these la w in the p w as un	nd units w previous ve mapped. T	ere digitized ersion of Too	in Ikit, they be linked	Init	Copy Land	

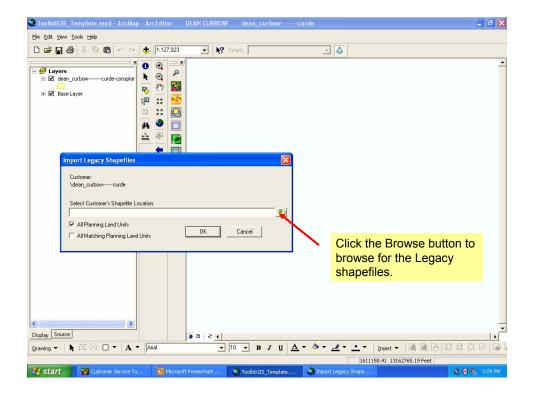




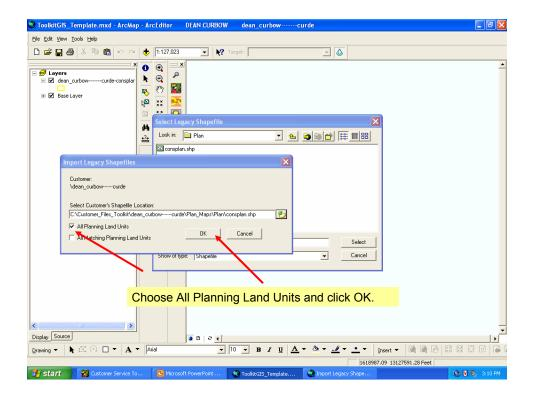
ToolkitGIS_Ten	nplate.mxd - ArcMap - ArcEditor DEAN CURBOW dean_curbowc	urde 📃 🖬 🔀
Eile Edit View Too	ils <u>H</u> elp	
D 📽 🖬 🎒	Ä 🗈 🛍 🗠 ↔ 🔸 1:127,023 💽 😽 Target:	
Eavers	er Customer Folder: deam_cutbowcurde Select a Plan Customer Folder: deam_cutbowcurde Select a Plan Cutomer Folder: deam_cutbow	
	OK Cancel Select the cus	stomer's
	plan and click	
Display Source		▼ ▼
Drawing - k		• ð • <u></u> • Insert • 👰 @ 🗄 🖬 🖬 🙀
-		1611268.68 13128142.60 Feet
🦺 start	🚰 Customer Service To 📴 Microsoft PowerPoint 🔍 ToolkitGIS_Template	😰 Select a Plan



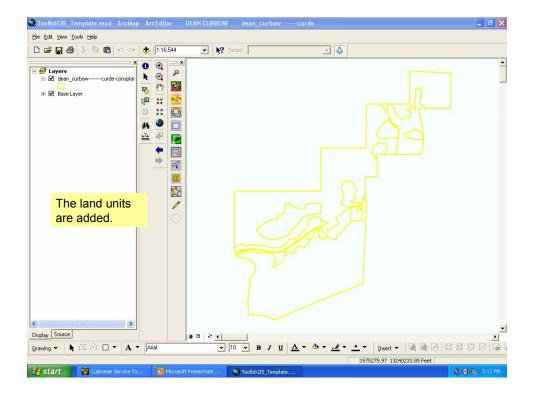


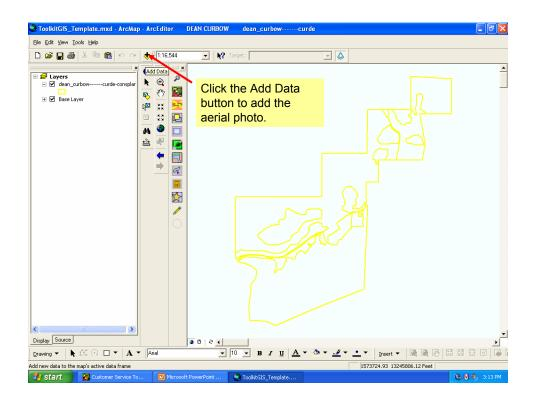


ToolkitGIS_Template.mxd - ArcMap - ArcEditor DEAN CURBOW dean_curbowcurde	_ # 🗙
Ele Edit View Tools Help	
🗅 🖆 🕁 🎒 🋍 🗠 🖓 🚸 🚺 🖍 🕅	
Import Legacy Shapefile Select Legacy Shapefile Import Legacy Shapefile Import Legacy Shapefile Custome: Vdear_cutowcurde Select Lutomer's Shapefile Locator ✓ All Planning Land Units All Matching Planning Land Units Show of type: S	ted It
should be in the customer's file under	.cu. n
Display Source Strong v N ≤ O v A v Aria v Inc. Aria	
1611158.41 13162765.19 Feet	
	🚯 💟 🧐 3:09 PM

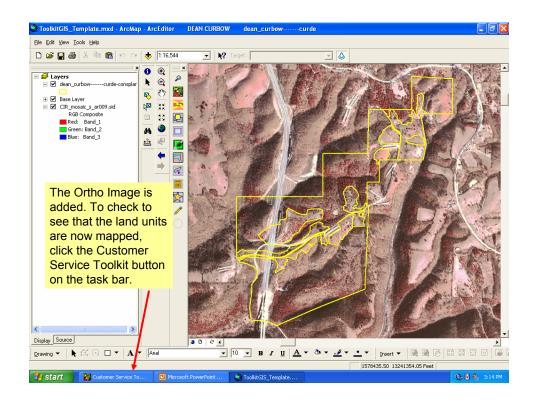


E Laye	ers Jean_curbowcurde-con Base Layer	× 0 0	×	▼ Target:					n		
		egacy Spatial napeFile Data	Import Repo	rt	Consp	lan Data					
		Tract Num	ber Land Unit N	u Match	•	Tract Numbe	r Land Unit Nu	Match			
	Import Legacy S	BACKE	1	V)	405	4	v			
	militarie collegation a	405	2	V		405	7	1			
	Customer:	405	3			405	9	<u>د</u>			
	\dean_curbow	405	4	 		405	3	V V			
		405	6	V V		405	3				
	Select Customer's	405	8	V		405	6	V			
	C:\Customer File:	405	0	- F		405	2	V			
	, – –	0		i i i		405	1	7			
	🔽 All Planning La	0		Ē							
	All Matching P	405	5	V							
		0									
		405	q		-						
					ок						
					[$\overline{\ }$	/	1			
	A window a	annear	e with a	ll the lan	d unite	on the	loft and	landu	nite tha	t will bo	
	linked on t	he riaht	Note:	land unit	ts witho	ut num	bers an	d withc	out a ma	atch in	
isplay So	the left win										•
rawing 👻		now ar	e nrona	iniv smai	II areas	such a	s silver	s and id	none in:	ar	





ToolkitGIS_Template.mxd - ArcMap - ArcEditor DEAN CURBOW dean_curbowcurde	_ # X
Ele Edit View Iools Help	
🗋 🖸 😂 🔒 🛍 🗠 🕫 🔸 🚺 1:16.544 🖃 📢 Target:	
Image: Several construction Image: Several construction <td>• • •</td>	• • •
Add new data to the map's active data frame 1573681.84 13240004.07 Feet	
7 Start 🛛 🐼 Customer Service To 🕲 Microsoft PowerPoint 🔍 TookitGIS_Template 😟 👀	🕘 3:13 PM



🚰 Customer Service Toolkit 🛛 DEAN C	URBOW \dean_curbow-	curde					- 7 🛛
Tools Reports Help							
ا 🖉 🔁 🌽							X
General Assistance Notes Land Units	Practice Schedule Custon	ner Files					
Plan							
	Mapped						
dean_curbowcurde-consplan 👻	Tract Number		Acres NRCS Land Use	Local Land Use	CRA	HEL	
	▶ 405		22.8 Pasture		116A.2		
Tract 405	405		10.8 Pasture		116A.2		
	405		3.5 Pasture		116A.2		
	405		7.5 Pasture 7.1 Pasture		116A.2 116A.2	<u> </u>	
	405		7.1 Pasture 3.3 Pasture		116A.2		
	405		3.2 Pasture		116A.2		
	405		5.1 Pasture		116A.2		
	405		24.7 Pasture		1164.2		
		10					
	Unmapped						
	Tract Number	Land Unit /	Acres NRCS Land Use	Local Land Use	CRA	HEL	
The Land Units	show as						
mannad							
mapped.							
T							
To return to the	map						
document, click	the						
ToolkitGIS_tem	plate mxd file						
on the task bar.							
		<u> </u>					
				Add Land U		Copy Land L	
				Add Land U	nic	Lopy Land L	Jnit
						Jahanan Chi	AUTUENTICATED
	_				_	Johnny Chism	AUTHENTICATED
Start Customer Service To	C Microsoft PowerPoint	😧 Tookita	GIS_Template				😨 🕅 🗐 3:12 PM

