



Native Prairie Restoration Study

Annual Report - 2001

North Dakota Game and Fish Department

and

USDA-NRCS Bismarck Plant Materials Center

The U.S. Department of Agriculture (USDA) prohibits discrimination in all its programs and activities on the basis of race, color, national origin, sex, religion, age, disability, political beliefs, sexual orientation, or marital or family status. (Not all prohibited bases apply to all programs.) Persons with disabilities who require alternative means for communication of program information (Braille, large print, audiotape, etc.) should contact USDA's TARGET Center at 202-720-2600 (voice and TDD).

To file a complaint of discrimination, write USDA, Director, Office of Civil Rights, Room 326W, Whitten Building, 14th and Independence Avenue, SW, Washington, DC 20250-9410 or call (202) 720-5964 (voice and TDD). USDA is an equal opportunity provider and employer.

TABLE OF CONTENTS

ntroduction	3
Russ Stuart Wildlife Management Area (WMA) Farmstead Site	4
Russ Stuart Wildlife Management Area (WMA) Plot A	10
Old Johns Lake Wildlife Management Area (WMA) Site A	16
Old Johns Lake Wildlife Management Area (WMA) Site B	20
Old Johns Lake Wildlife Management Area (WMA) Site C	23
Summary	27
Attachment 1	29
Attachment 2	34
Attachment 3	38



INTRODUCTION

This is a cumulative report of all activities that have occurred from 1998-2001 as part of the cooperative agreement between the North Dakota State Game and Fish Department and the USDA-NRCS Bismarck Plant Materials Center. The fourth year of the five-year cooperative prairie restoration study has been completed. Refer to each individual planting site for 2001 and past activities.



Russ Stuart Wildlife Management Area (WMA) Farmstead Site

Purpose:

The purpose of this planting is to compare seeding dates for native plantings using no-till seeding methods. A summer seeding and a fall dormant seeding will be compared. Introduced grass suppression, primarily smooth bromegrass, will also be measured on the two sites.

Site Description:

This site consists of 4 acres of Williams loam soils. Legal description is the SW1/4 of 3-144-78 Burleigh County.

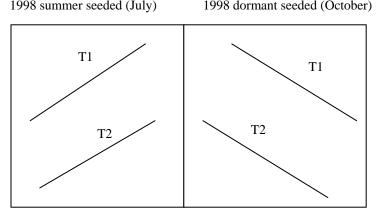


Russ Stuart WMA Farmstead site. Comparing a dormant no-till seeding on the left to a summer no-till seeding on the right.

Treatments:

This site has been split into two test sites. The west half was seeded in July 1998 and the east half was dormant seeded in October 1998. The same diverse mixture of native grasses and forbs were planted on both sites. See Table 1 for species used in the mix. Two permanent transects 200 feet long were placed in each treatment. Metal steel posts mark the boundaries of each transect. A steel tape was stretched between the posts as a reference line for plant counts. Figure 1 shows a layout of the transects. Frequency percent of plant species were recorded as a measure of stand establishment. See Attachment 1 for species frequency on the farmstead site. Table 2 compares average frequency of selected species for the two seeding dates. Table 3 shows the site preparation and maintenance activities for both sites.

Figure 1.Transect treatments on Russ Stuart WMA Farmstead Site.1998 summer seeded (July)1998 dormant seeded (October)



Ν

Table 1.			
Seed mix used at the Russ Stuart	Seed mix used at the Russ Stuart WMA Farmstead Site		
Species	Cultivar/Source	Seed Mix	
Switchgrass	Forestburg	20%	
Big bluestem	Bison	30%	
Indiangrass	Tomahawk	20%	
Prairie cordgrass	Red River	5%	
Green needlegrass	SD-93	20%	
Canada wildrye	Mandan	5%	
Slender wheatgrass	NA	Trace	
Purple prairieclover	PMC	22 PLS gm/ac	
Lewis wild flax	Appar	45 PLS gm/ac	
Canada milkvetch	PMC	45 PLS gm/ac	
Plains coreopsis	Purchased	11 PLS gm/ac	
Maximilian sunflower	PMC	11 PLS gm/ac	
2-grooved milkvetch	PMC	22 PLS gm/ac	
Leadplant	PMC	15 PLS gm/ac	
Narrow-leaved purple coneflower	PMC	9 PLS gm/ac	
Silky prairieclover	PMC	8 PLS gm/ac	
Stiff sunflower	PMC	22 PLS gm/ac	
Yellow coneflower	Purchased	22 PLS gm/ac	

Table 2.				
Average Frequency Compari	Average Frequency Comparisons for Selected Species – 1999 ¹ , Farmstead Site			
	July Seeding	October Seeding		
Seeded Species				
Big bluestem	60%	35%		
Switchgrass	88%	20%		
Canada wildrye	10%	33%		
Green needlegrass	8%	35%		
Invaders				
Bromegrass	15%	3%		
Bluegrass	35%	0%		
Crested wheatgrass	38%	13%		
Sweetclover	>50% ²	95% ³		

¹Frequency percent is the number of frames species was present in divided by total frames (120) collected. ²consisted of plants in their second year of growth ³high percentage of first year growth

Table 3.			
Site Preparation	and Maintenance of Su	mmer and Dormant Seeded Plots at the Farmstead Site	
Summer (July 19	Summer (July 1998) seeding		
Date	Activity	Remarks	
4/21/98	Controlled burn	Remove surface residue and initiate regrowth of introduced	
		species	
5/24/98	Spray	2 qts/ac glyphosate applied for burndown	
6/25/98	Spray	2 qts/ac of glyphosate applied for burndown of remaining	
		introduced species	
7/8/98	Seeded	Truax no-till drill	
10/1/98	Stand evaluation	Notes collected along the 2 transects	
5/27/99	Spray	2,4-D applied on sweetclover, first 40' on north	
7/21/99	Evaluation	Notes collected along transects	
7/22/99	Spot mowing	Spot mowing of wormwood and Canada thistle	
4/24/00	Controlled burn	Suppress introduced grasses and broadleaf weeds	
6/23/00	Mow	Weed control	
9/13/00	Evaluation	Notes collected along transects	
4/01	Controlled burn	Suppress introduced grasses and broadleaf weeds	
7/29/01	Mow	Weed control	
Dormant (Octob			
4/21/98	Controlled burn	Remove surface residue and initiate regrowth of introduced	
		species	
5/24/98	Spray	2 qts/ac glyphosate applied for burndown	
6/25/98	Spray	2 qts/ac of glyphosate applied for burndown of remaining	
		introduced species	
9/22/98	Spray	2,4-D and glyphosate applied for burndown of remaining	
		introduced species	
10/20/98	Seeded	Truax no-till drill	
5/27/99	Spray	2,4-D applied on sweetclover, and broadleaf weeds	
7/21/99	Evaluation	Notes collected along transects	
7/22/99	Spot mowing	Spot mowing of wormwood and Canada thistle	
4/24/00	Controlled burn	Suppress introduced grasses and broadleaf weeds	
6/23/00	Mow	Weed control	
9/13/00	Evaluation	Notes collected along transects	
4/01	Controlled burn	Suppress introduced grasses and broadleaf weeds	
7/29/01	Mow	Weed control	

Observations:

SUMMER SEEDING

- A very high density of sweetclover was present in the spring of 1999. An application of 2,4-D was completed on a portion of this field (area represented by transect 1) to reduce sweetclover competition.
- Areas where sweetclover was reduced by spraying had increased numbers of grass seedlings that were more vigorous compared to uncontrolled areas.
- Native forbs showed some tolerance to 2,4-D. This was especially evident for yellow coneflower and Lewis wild flax.
- A large seed bank of numerous weedy species, which is typical for an old farmstead situation, exists at this site.

- Absinth wormwood and Canada thistle were spot mowed.
- Cool-season introduced species had higher average frequencies on the spring seeding in comparison to the dormant seeding.
- Warm-season grass species were favored by a spring seeding.

2000 Observations

- On 6/23/00, the site was mowed using a rotary mower to suppress weeds and enhance native warm-season grasses and forbs.
- A good stand of the seeded native grasses and forbs was present on the site. There continues to be moderate weed pressure within the site that will need future management to maintain the native planting.
- Nine native species of grasses and forbs were found within the data frames after seeding. Additional native species were visually present but not found within frames in the transects.
- Warm-season grasses were the predominant species. Cool-season grasses were found in minimal numbers.
- Sweetclover appeared to be suppressed in 2000.

٠	See Table 4 for percent canopy cover composition for 2000.

Table 4.				
Species composition as	percent of stand	– 2000, Farmstead S	Site	
Species	es Percent of Stand - Percent of Stand - Summer Seeding Dormant Seeding			
	Transect 1	Transect 2	Transect 1	Transect 2
Switchgrass	32	19	-	Trace
Big bluestem	23	9	-	2
Indiangrass	4	Trace	-	Trace
Canada wildrye	3	2	9	5
Green needlegrass	-	-	2	3
Slender wheatgrass	-	-	Trace	-
Smooth bromegrass	3	12	-	Trace
Crested wheatgrass	9	2	Trace	-
Kentucky bluegrass	-	18	-	8
Purple prairieclover	Trace	Trace	-	-
Lewis wild flax	Trace	-	3	2
2-groved milkvetch	Trace	-	-	-
Yellow coneflower	Trace		2	-
Maximilian sunflower	-	-	6	Trace
Canada milkvetch	Trace	-	-	-
Weeds	7	10	38	58

- Native stand density continues to increase.
- Stand has a good diversity of grass and forb components.
- Big bluestem, sideoats grama, Indiangrass, and switchgrass are the major grass components.
- Lewis wild flax, Canada milkvetch, purple prairieclover, and Maximilian sunflower were the major forbs observed.

DORMANT SEEDING

1999 Observations

- A dense canopy from numerous weedy species resulted in severe competition.
- Seedling numbers were low for all planted grasses and forbs.
- The site was sprayed with 2,4-D in May to reduce broadleaf weed competition.
- Weed competition was reduced and the canopy opened up after the spray treatment.
- Cool-season species were more prevalent than later warm-season species. Coolseason species emerged before most weeds established. Monitoring will continue to see if warm-season species will establish in the future.
- Plant vigor and stand were poor during observations in September 1999.
- Cool-season grasses were favored by dormant seeding.
- Sweetclover showed a dramatic positive response to the dormant seeding.

2000 Observations

- Spring mowing opened up the canopy, but native warm-season grasses did not respond.
- Low warm-season grass densities are due in part to severe weed competition in 1999.
- The overall grass/forb stand is poor on the dormant seeding.
- Canada wildrye, a cool-season perennial, was the dominant species present.
- See Table 4 for percent composition for 2000.

2001 Observations

• The dormant seeding continues to struggle from the initial weed competition during seedling establishment.

- Canada wildrye and green needlegrass are the primary species observed.
- Seeded species are present at a low frequency.
- Fire did not appear to suppress wormwood.
- The seeded stand remained thin throughout the growing season.



Stand of Canada wildrye at Russ Stuart WMA Farmstead Site - dormant seeding



Second year of native seeding showing establishment. Note the dead Kentucky bluegrass sod shown at the center of this photo provided a very poor seedbed because of dense root mass.

Russ Stuart Wildlife Management Area (WMA) Plot A

Purpose:

The purpose of this planting is to compare spring and dormant seeding dates for establishing native grasses and forbs using a no-till system. Suppression of introduced species was also compared.



Russ Stuart WMA (Plot A) fourth growing season, showing a well established native stand (seeded July 1998)

Site Description:

This site consists of 32 acres Lehr loam soils. Legal description is section 3-144-78 Burleigh County.

Treatments:

This site is split into two parts. Part 1 is the west half (16 acres) which was seeded July 1998 and part 2 is the east half (16 acres) which was dormant seeded October 1998. Six permanent transects 200 feet in length were laid out in each of the two treatments. Metal fence posts mark each transect boundary. A metal tape was stretched between the posts as a reference line for plant counts. Figure 2 shows the layout of transects. See Attachment 2 for species frequency on the Russ Stuart Plot A site. See Table 5 for species seeded in the mixture. Table 6 compares average frequency of selected species for the two seeding dates. Table 7 shows the site preparation and maintenance activities for each of the summer seeded and dormant seeded parts of the site.

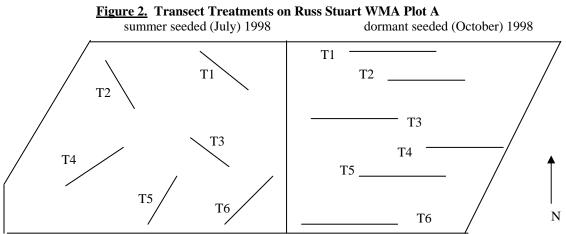


Table 5.		
Seed mix used at the Russ Stuart WMA Plot A		
Species	Cultivar/Source	Seed Mix
Switchgrass	Forestburg	20%
Switchgrass	Dacotah	Trace
Big bluestem	Bison	30%
Blue grama	Bad River	10%
Canada wildrye	Mandan	Trace
Prairie sandreed	ND-95	5%
Prairie sandreed	Goshen	Trace
Sideoats grama	Pierre	Trace
Sideoats grama	Killdeer	15%
Thickspike wheatgrass	Critana	Trace
Slender wheatgrass	Revenue	Trace
Green needlegrass	Lodorm	15%
Green needlegrass	SD-93	Trace
Western wheatgrass	Rosana	Trace
Little bluestem	Camper	Trace
Sand bluestem	Garden	Trace
Indiangrass	Tomahawk	Trace
Purple prairieclover	PMC	22 PLS gm/ac
Lewis wild flax	Appar	45 PLS gm/ac
Canada milkvetch	PMC	45 PLS gm/ac
Plains coreopsis	Purchased	11 PLS gm/ac
Maximilian sunflower	PMC	11 PLS gm/ac
2-grooved milkvetch	PMC	22 PLS gm/ac
Leadplant	PMC	15 PLS gm/ac
Narrow-leaved purple coneflower	PMC	9 PLS gm/ac
Silky prairieclover	PMC	8 PLS gm/ac
Stiff sunflower	PMC	22 PLS gm/ac
Yellow coneflower	Purchased	22 PLS gm/ac



Russ Stuart WMA Plot A. Seeding comparing two different seeding dates. A summer seeding (7/98) is pictured on the left (2^{nd} growing season). On the right, shows the 1^{st} growing season of a dormant seeding (10/98).

Table 6.		
Average Frequency Comparisons for Selected Species – 1999 Russ Stuart WMA Plot A		
	July Seeding	October Seeding
Seeded Species		
Big bluestem	88%	76%
Switchgrass	43%	89%
Blue grama	21%	10%
Sideoats grama	4%	36%
Canada wildrye	1%	12%
Green needlegrass	1%	11%
Canada milkvetch	2%	5%
Lewis wild flax	1%	22%
Maximilian sunflower	1%	9%
Yellow coneflower	11%	23%
Invaders		
Bromegrass	70%	51%
Bluegrass	13%	10%

Table 7.		
Site Preparation	and Maintenance of Su	mmer and Dormant Seeded Plots at Russ Stuart WMA Plot A
Summer (July 19	998) seeding	
Date	Activity	Remarks
4/21/98	Controlled burn	Remove surface residue and initiate regrowth of introduced
		species, conducted by ND Game & Fish Dept.
5/24/98	Spray	2 qts/ac glyphosate applied for burndown
6/25/98	Spray	2 qts/ac of glyphosate applied for burndown of remaining
		introduced species
7/8/98	Seeded	Truax no-till drill
10/1/98	Stand evaluation	Notes collected along the 6 transects
5/8/99	Spray	2 qts/ac glyphosate across north half
7/20/99	Evaluation	Notes collected on 6 transects
7/20/99	Mow	Spot mow Canada thistle
6/27/00	Spray	Spot spray Canada thistle
9/13/00	Evaluation	Notes collected on 6 transects
4/01	Burn	Conducted by ND Game & Fish Dept.
7/01	Evaluation	General observations of stand progress
Dormant (Octob	er 1998) seeding	
4/21/98	Controlled burn	Remove surface residue and initiate regrowth of introduced species, conducted by ND Game & Fish Dept.
5/24/98	Spray	2 qts/ac glyphosate applied for burndown
6/25/98	Spray	2 qts/ac of glyphosate applied for burndown of remaining
		introduced species
10/21/98	Seeded	Truax no-till drill
5/08/99	Spray	2 qts/ac glyphosate across north half
7/20/99	Evaluation	Notes collected on 6 transects
7/20/99	Mow	Spot mow Canada thistle
6/27/00	Spray	Spot spray Canada thistle
9/13/00	Evaluation	Notes collected on 6 transects
4/01	Burn	Conducted by ND Game & Fish Dept.
7/01	Evaluation	General observations of stand progress

Observations:

PART 1- WEST HALF - SUMMER (JULY) SEEDING

- Bromegrass regrowth was greater than 50 percent by late April 1999.
- Glyphosate was applied May 1999 to the north half of this field to control bromegrass. This resulted in greater than 75 percent control of smooth bromegrass by the end of June.
- The unsprayed half of the field (south half) had bromegrass 3-4 ft. tall and covered greater than 75 percent of the field by the end of June.
- Reducing bromegrass competition in May using glyphosate application appeared to increase warm-season species vigor, but also appeared to reduce the cool-season native component.
- Lewis wild flax and yellow coneflower appeared to tolerate glyphosate.
- Big bluestem, switchgrass, and sideoats grama were the predominant species on this site.

2000 Observations

- The native seeded species became well established by the end of 2000.
- Increasing competition from natives has suppressed smaller weeds.
- Taller, earlier weeds such as Canada thistle and perennial sowthistle continue to persist.
- Bromegrass cover continues to increase on the site that was not sprayed on May 1999 with glyphosate. The area that was sprayed has far less smooth bromegrass present.
- Canopy cover was taken in 2000 to record species present and to give an indication of what percent each of the species was contributing to the canopy cover of the total stand. See Attachment 3 for percent canopy cover composition for 2000.

2001 Observations

- The native seeding is well established.
- Weed pressure appears to be less in the spring seeding due to a better established native stand.
- Smooth bromegrass density is still noticeably less in areas that had the spring application of glyphosate in 1999.
- There was excellent seed production on the site. Big bluestem, switchgrass, sideoats grama, and Indiangrass made up the majority of seed.

PART 2 - EAST HALF - DORMANT (OCTOBER) SEEDING

1999 Observations

- Bromegrass regrowth was greater than 50 percent by late April 1999.
- Glyphosate was applied in May 1999 to the north half of the seeding to reduce bromegrass. Bromegrass was reduced to minimal amounts as a result of spraying.
- Seedlings could be rowed visually by late July 1999.
- Bromegrass was greater than 75 percent in south half of the dormant seeding that was not sprayed with glyphosate.
- The additional application of glyphosate early in the year reduced bromegrass competition resulting in a stronger and more vigorous stand. Cool-season components of the original mix were reduced, as were the forbs, but still were observed in the stands.
- Switchgrass and sideoats grama had substantially higher average frequencies on the dormant seeding.
- Cool-season seeded species were favored by the dormant seeding.
- Several of the forb/legume species had substantially higher average frequencies on the dormant seeding.
- Average frequencies of bromegrass and bluegrass were similar for both planting dates.

2000 Observations

• As with the spring seeding, the field portion not treated with glyphosate in May 1999 had very high densities of smooth bromegrass reestablishing.

• Percent canopy cover was recorded in 2000 to establish the average canopy cover individual species were comprising. See Attachment 3 for percent canopy cover.

- The dormant seeding has less stand density as compared to the summer seeding.
- Switchgrass appears to be the most dominant grass species present.
- More weeds are present on the dormant seeding.
- The May 1999 application of glyphosate continues to have a positive effect on the stand. Where the herbicide was applied, there are fewer broadleaf weeds and less bromegrass competition for the native species.

Old Johns Lake Wildlife Management Area (WMA), Site A

Purpose:

This seeding compares seeding methods for establishment of native grasses and forbs. The methods compared were a no-till seeding using a Truax no-till drill and a broadcast seeding using a Vicon spreader. Suppression of introduced species was also compared with the seeding techniques.

Site Description:

This site consists of approximately 60 acres. The major soil mapping units are Wabek and Arvilla sandy loams. Wabek consists of very shallow soils, and Arvilla consists of shallow to gravel. The location is section 28-145-77 Sheridan County. This site consists primarily of smooth bromegrass sod that is low in plant vigor.

Treatments:

The site was split into two major portions. The north half (30 acres) was prepared for a no-till drilled seeding and the south half (30 acres) was prepared for a no-till broadcast seeding. A Truax no-till drill was used for drilling and a Vicon spreader was used for broadcast seeding. Seedbed preparation consisted of chemical burndown and directly seeding into the residue. The drilled seeding was completed on 5/10/01, and the broadcast seeding was done on 4/2/01. The seeding mix was the same for both sites. See Table 8 for a list of species planted. See Table 9 for site preparation and maintenance activities.

Table 8.		
Native grass and forb/legume	species no-till and broadcast seeded, Old	Johns Lake WMA, Site A
Common Name	Scientific Name	Seed Mix
Little bluestem	Schizachyrium scoparium	20%
Sideoats grama	Bouteloua curtipendula	15%
Prairie sandreed	Calomovilfa longifolia	10%
Big bluestem	Angropogon gerardii	10%
Switchgrass	Panicum virgatum	10%
Canada wildrye	Elymus canadensis	10%
Western wheatgrass	Pascopyrum smithii	8%
Blue grama	Bouteloua gracilis	5%
Slender wheatgrass	Elymus trachycaulus	3%
Sand bluestem	Andropogon hallii	Trace
Green needlegrass	Nassella viridula	Trace
Needle and thread	Stipa comata	Trace
Indiangrass	Sorghastrum nutans	Trace
Prairie cordgrass	Spartina pectinata	Trace
Alkali sacaton	Sporobolus airoides	Trace
Streambank wheatgrass	Streambank wheatgrass	Trace
Native forbs/legumes		9%
Leadplant	Amorpha canescens	
Canada milkvetch	Astragalus canadensis	
Ground plum	Astragalus crassicarpus	
Downy paintbrush	Castilleja sessiliflora	
Pink flowering beeplant	Cleome serrulata	

Table 8 continued		
Common Name	Scientific Name	Seed Mix
Pale purple coneflower	Echinacea angustifolia	
Western wallflower	Erysimum asperum	
Blanketflower	Gaillardia aristata	
Maximilian sunflower	Helianthus maximiliani	
Stiff sunflower	Helianthus pauciflorus	
Blue flax	Linum lewisii	
Wild bergamot	Monarda fistulosa	
Big flowered penstemon	Pentemon grandiflorus	
White prairieclover	Dalea candida	
Purple prairieclover	Dalea purpurea	
Long-headed coneflower	Ratibida columnifera	
Black-eyed susan	Rudbeckia hirta	
Prairie groundsel	Senecio plattensis	
Stiff goldenrod	Solidago rigida	
Hoary vervain	Verbena stricta	
Fragrant giant hyssop	Agastache foeniculm	
Plains coreopsis	Coreopsis tinctoria	
Camas lily	Zigadenus elegans	
Golden alexander	Zizia aptera	

Table 9.		
Site Preparation and	l Maintenance of N	o-till and Broadcast Seeded Plots at Old Johns Lake, Site A
No-till seeding		
Date	Activity	Remarks
9/13/99	Mow	To initiate regrowth of bromegrass in preparation of glyphosate application
9/29/99		Killing frost prevented glyphosate application
06/03/00	Spray	Glyphosate applied at 1 qt/ac
06/28/00	Spray	Glyphosate applied at 1 qt/ac
5/10/01	Seeded	Truax no-till drill
Summer 2001	Picked rocks	
Broadcast seeding		
09/13/99	Mowed	To initiate regrowth of bromegrass in preparation of glyphosate application
09/29/99		Killing frost prevented glyphosate application
06/03/00	Spray	Glyphosate applied at 1 qt/ac
04/02/01	Seeded	Vicon broadcast spreader
04/23/01	Harrowed	To help place seed at soil surface
Summer 2001	Picked rocks	

Observations:

- Smooth bromegrass is the primary species existing on the site.
- Smooth bromegrass will need to be controlled prior to seeding. Residue should be removed prior to seeding using a controlled burn.
- The site will need to have rocks picked and piled to allow equipment access.
- Smooth bromegrass appears to be low in vigor on most of the site. Average height of smooth bromegrass was observed at less than 18 inches.

2000 Observations

- Glyphosate was applied at the rate of 2 qts/ac on the south half of the field and 1 qt/ac on the north half of the field on 6/3/00. Smooth bromegrass control resulting from this application was poor.
- Glyphosate was reapplied on 6/28/00 at the rate of 1 qt/ac on the entire field. A fair kill on the smooth bromegrass was achieved.
- The area will be seeded in the spring 2001 comparing a no-till seeding to a broadcast seeding. Heavy residues in areas may cause seeding problems.

- Thirty acres on the south half of this site were broadcast seeded on 04/2/01 using a Vicon spreader.
- ◆ 1500 lbs/acre of old plant residue was recorded on the site 4/19/01.
- Due to heavy residue the broadcast seeding was harrowed to help seed placement.
- Both seedings were done into heavy residue (1500 lbs/ac).
- Observations on 6/20/01 showed seedlings emerging on the no-till seeded site and no seedling emergence on the broadcast site.
- A heavy canopy cover of smooth bromegrass developed by mid summer.
- Seedlings were still evident on the no-tilled site by mid summer.
- No seedlings were observed in the broadcast site by mid summer.
- The site will be burned and have Plateau herbicide applied in the spring 2002 to reduce smooth bromegrass competition.
- Data will be collected on the site in 2002.



Old Johns Lake WMA Site A. Native seedlings were observed on the no-till drilled seeding (June 2001). Note the heavy residue seedlings are emerging through.



Old Johns Lake WMA Site A. Broadcast seeding being harrowed due to heavy surface residue (4/23/01).



Old Johns Lake WMA Site A. A diverse mix of native grasses and forbs were broadcast seeded on 30 acres using a Vicon spreader.

Old Johns Lake Wildlife Management Area (WMA), Site B

Purpose:

The purpose of this seeding was to determine the feasibility of interseeding native forbs into existing native stands to increase specie diversity.

Site Description:

This site is approximately 20 acres. Soils are Arvilla sandy loam (shallow to gravel site). It is located in the NE1/4 of Section 21-145-77 Sheridan County. This site is primarily made up of native species with introduced species (smooth brome) found in heavy patches within the site.

Treatments:

Glyphosate at the rate of 2 qts/ac were applied on selected sites (1.8 acres total) in stands of smooth bromegrass to kill introduced species. The chemically treated 1.8 acres and an additional 3.2 acres of existing native vegetation (18 feet around the fenceline of the entire site) were no-till seeded on 10/26/99. Ten native forb species at the rate of 1 lb/ac of forbs and 4 lbs/ac of native grass mixture were planted. The native forbs were planted through the legume box on a Truax no-till drill and the grasses were planted through the wheatgrass box (back box) on the Truax drill. Tables 10 and 11 list species used and percentages of the mix.

Table 10.		
Forbs No-till Seeded at Old Johns Lak	e Site B, 10/26/99	
Species	Bulk weight (g)	Seed Mix
Purple prairieclover	539	20%
Lewis wild flax	555	20%
Canada milkvetch	269	10%
Maximilian sunflower	770	10%
Leadplant	320	10%
Narrow-leaved purple coneflower	377	10%
Stiff sunflower	188	5%
Stiff goldenrod	227	5%
Big flowered penstemon	227	5%
Pink flowered beeplant	227	5%

Table 11.		
Native Grass Mix No-till S	Seeded at Old Johns Lake W	MA Site B, 10/26/99
Species	Cultivar/Source	Seed Mix
Switchgrass	Forestburg	20%
Switchgrass	Dacotah	Trace
Big bluestem	Bison	30%
Blue grama	Bad River	10%
Canada wildrye	Mandan	Trace
Prairie sandreed	ND-95	5%
Prairie sandreed	Goshen	Trace
Sideoats grama	Pierre	Trace
Sideoats grama	Killdeer	15%
Thickspike wheatgrass	Critana	Trace
Slender wheatgrass	Revenue	Trace
Green needlegrass	Lodorm	15%
Green needlegrass	SD-93	Trace
Western wheatgrass	Rosana	Trace
Little bluestem	Camper	Trace
Sand bluestem	Garden	Trace
Indiangrass	Tomahawk	Trace

Observations:

1999 Observations

- Chemical burndown was good on the introduced species. Existing sideoats grama was not seriously affected by the glyphosate application and remained in the site.
- Soils are low in productivity and plant density was low on the selected site.
- A good seed to soil contact was achieved in the forb seeding with a seed placement at approximately 1/4 inch deep.
- There was a heavy litter cover around the fenceline perimeter where 3.2 acres of native forbs were no-till seeded. Soil to seed contact was good and a depth of ¼ to ½ inch was achieved in the interseeding. The forbs were interseeded into cover consisting of sweetclover, sideoats grama, little bluestem, and some introduced grasses.
- Good moisture was present in the soil profile.

- Data collection from seventy 2.4 ft² frames on 9/20/00 showed a diverse mix of planted forbs.
- Direct seeding into dense existing native vegetation resulted in very few forbs being observed.
- The site consists of approximately 60 percent warm-season grasses, with sideoats grama being the predominant grass species.
- Lewis wild flax establishment was favorable when no-till seeded into a chemically prepared seedbed. Frequency of occurrence was 50 percent.
- See Table 12 for species frequency.

Table 12.			
Species frequency, Old Johns La	ke WMA Site B – 2	000	
		Number of	
		frames plant	
Species	Number of plants	observed in	*Frequency %
Purple prairieclover	8	7	10
Lewis wild flax	81	35	50
Canada milkvetch	0	0	0
Maximilian sunflower	19	17	24
Leadplant	1	1	1
Narrow-leaved purple coneflower	16	14	20
Stiff sunflower	5	4	6
Stiff goldenrod	4	4	6
Big flowered penstemon	25	17	24
Pink flowered beeplant	10	6	9

* frequency percent is figured as the number of frames each species was observed in divided by the total number of frames taken (70).

2001 Observations

- Data was collected 7/2/01 from one hundred 2.4 ft² frames.
- Native forb diversity is high on the site.
- A substantial amount of bare ground still exists on the site with the exception of the 3.2 acre perimeter seeding.
- Soils appear to be low in organic matter on the seeding site, little to no organic matter is present, and total overall production of the site is low.
- Native forbs that were recorded in higher numbers were Lewis blue flax, big flowered penstemon, Maximilian sunflower, and stiff goldenrod.
- See Table 13 for species frequency.

Table 13.			
Species frequency, Old Johns Lake	e WMA Site B – 200)1	
	Number of plants	Number of frames	
Species		plant observed in	*Frequency %
Purple prairieclover	13	12	12
Lewis wild flax	143	60	60
Canada milkvetch	3	3	3
Maximilian sunflower	23	14	14
Leadplant	3	3	3
Narrow-leaved purple coneflower	14	13	13
Stiff sunflower	15	14	14
Stiff goldenrod	13	9	9
Big flowered penstemon	52	37	37
Pink flowered beeplant	0	0	0

*frequency percent is figured as the number of frames each species was observed in divided by the total number of frames taken (100).

Old Johns Lake Wildlife Management Area (WMA), Site C

Purpose:

A no-till seeding of five native shrubs using a sculptured design is being tested at this site. The sculptured design places each species on the landscape where each would likely be found naturally. This planting will help evaluate direct seeding of woody species as another option for addition of a woody component into prairie restoration.

Site Location:

This site is approximately 15 acres. Soils are primarily Williams-Zahl loams. This site is located in SW1/4 of section 22-145-77 Sheridan County. A fall seeding was completed in October 1999 and a spring seeding was completed in May 2000.

Treatments:

Two qts/ac of glyphosate were applied on 5/27/99 for site preparation on 0.28 acres. This 0.28 acres was split among five sites within the 15 acres. Introduced species were primarily crested wheatgrass, Kentucky bluegrass, smooth bromegrass with some scattered native species. A good kill on all species was achieved except on Kentucky bluegrass. Sideoats grama was still present and showed some degree of tolerance to the glyphosate application. Surface residue was mowed and removed from sites in July 1999. One-half the area of each of the five sites was no-till seeded on 10/26/99 with one of the five shrub species and 5 lbs/ac of a native grass mix. Seedbed moisture was excellent. The Truax no-till drill did an excellent job of seed placement, proper seeding rate and good soil to seed contact. Table 9 and 10 lists species and seeding rates used.

Figure 3. Old Johns Lake WMA Site C plot layout

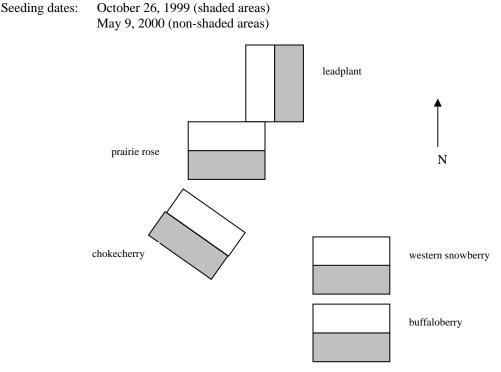


Table 14.	
Shrubs No-till Seeded at Old	Johns Lake Site C, 10/26/1999
Species	Seeding rates lbs/ac
Western Snowberry	4.0
Prairie Rose	4.5
Leadplant	1.3
Buffaloberry	4.2
Chokecherry	26.0

Table 15.		
Native Grass Mix No-till S	Seeded at Old Johns Lake Site (C, 10/26/1999
Species	Cultivar/Source	Seed Mix
Switchgrass	Forestburg	20%
Switchgrass	Dacotah	Trace
Big bluestem	Bison	30%
Blue grama	Bad River	10%
Canada wildrye	Mandan	Trace
Prairie sandreed	ND-95	5%
Prairie sandreed	Goshen	Trace
Sideoats grama	Pierre	Trace
Sideoats grama	Killdeer	15%
Thickspike wheatgrass	Critana	Trace
Slender wheatgrass	Revenue	Trace
Green needlegrass	Lodorm	15%
Green needlegrass	SD-93	Trace
Western wheatgrass	Rosana	Trace
Little bluestem	Camper	Trace
Sand bluestem	Garden	Trace
Indiangrass	Tomahawk	Trace

- A spring seeding was completed within each of the five plots adjacent to the October 1999 dormant seeding.
- Seeding rates and species seeded on 5/9/00 were the same as in Table 5.
- Shrubs were planted alone without any native warm season grasses on 5/9/00, because of the high amount of natives encroaching from the surrounding area.
- Shrub seed was planted into excellent moisture using a no-till drill.
- Smooth bromegrass and Kentucky bluegrass were observed as major components, especially in the leadplant and prairie rose plots.
- Dormant seeded buffaloberry and western snowberry were the most observed species.
- Future observations will be needed due to varying stratification requirements of the different species.
- Data was collected on 9/14/00. See Table 16 for specie counts and frequency.
- See Figure 3 for plot layout.

Table 16.												
Shrub Spec	cies Cour	nt from	Dorma	nt and S	pring N	o-till Se	eded Plo	ts, 2000	and 2001	, Old Joł	nns Lake	Site C
	Dor	mant Se	eeding 10)/26/99		S	pring See	ding 5/09	/00			
	North		*Numb		Normha	n of	*Numb		**⊡			
	Numbe Plants	er of	frames observe	1	**Frec	juency %	Numbe plants	er of	frames observe	-		quency %
Species	2000	2001	2000	2001	2000	2001	2000	2001	2000	2001	2000	2001
Prairie Rose	0	9	0	6	0	60	0	0	0	0	0	0
Leadplant	0	0	0	0	0	0	3	20	2	6	40	60
Chokecherry	0	0	0	0	0	0	0	11	0	7	0	70
Western snowberry	4	6	2	3	40	30	2	17	2	5	40	50
Buffaloberry	5	3	3	3	60	30	0	0	0	0	0	0

*2000 data collected from five 2.4 ft² frames; 2001 data collected from ten 2.4 ft² frames.

**Frequency percent is figured as the number of frames each species was observed in divided by the total number of frames taken.

- Data was collected on 7/2/01 using 2.4 ft² frames. All five native shrub species were observed June 2001 in either the dormant seeded or the spring seeded plots.
- Timing of seeding (dormant or spring) had an effect on seedling presence in the plots.
- All five plots were marked.
- Grass cover, both native and introduced, is becoming heavy inside the plots.
- A grass herbicide will be applied in 2002 to reduce grass competition to new shrubs.
- Data will be collected in 2002.
- See Table 16 above for specie counts and frequency for 2001.



Old Johns Lake WMA, Site C. Chokecherry seedlings from a May 2000 seeding.



Old Johns Lake WMA, Site C. Prairie rose was observed in the dormant seeded plots (June 2001).



Old Johns Lake WMA, Site C. Buffaloberry seedlings from the dormant seeding (June 2001).

SUMMARY

- It appears that initial chemical seedbed preparation with glyphosate relies on many climatic variables. It may require multiple applications over a two-year period to achieve the desired seedbed.
- Based on visual estimates, it appears that crested wheatgrass is the easiest to control followed by smooth bromegrass and Kentucky bluegrass being the most difficult. This may be due to the chemical application timing or other factors. These are the three main introduced species that we have encountered so far.
- Smooth bromegrass appears to present the most competition during establishment due to its aggressive rhizome system, increased height, and shading effects over Kentucky bluegrass and crested wheatgrass. Smooth bromegrass will probably also be the most competitive of the three species on the established native stand over the long-term.
- No-till warm-season grass establishment is possible as a fall dormant seeding (Table 6).
- No-till seeding methods appear to increase the window of seeding dates. Minimal soil disturbance appears to place seed in a more opportune microenvironment increasing the chances of establishment.
- Timely herbicide application and/or mowing after seeding can greatly improve stand establishment.
- Initial results indicate purple prairieclover, Lewis wild flax, Maximilian sunflower, narrow-leaved purple coneflower, big flowered penstemon, and pink flowered beeplant establish quite readily (Table 12).
- Seedlings were counted for all shrub species seeded. Western snowberry, buffaloberry, and leadplant had the highest frequency (Table 16).
- Management after establishment will be needed to keep introduced species under control. Fire, mowing, chemical alternatives, and grazing could be used alone or in combination to manage established stands to the desired species mix and composition.
- Management becomes more complex as the diversity of species increases. There may be times when selection of certain types of plants (warm vs. cool, grasses vs. forbs) is acceptable and more economical. Planting a diverse mix of native warm-season grasses give you an excellent option of controlling introduced cool-season grasses with glyphosate but you sacrifice species diversity.
- Introduced species tend to rapidly reestablish into renovated sites. Management decisions are critical to long-term success of restoration activities.

- Degree of control of introduced species will ultimately be a management decision. Important considerations include the amount of money the land manager is willing to spend for seedbed preparation and the percentage of introduced species the land manager is willing to accept in the final stand.
- Future monitoring of these sites is needed to gain further insight into prairie restoration techniques.
- 2001 showed possibilities of establishing small clumps of native shrubs by seed.
- Weed competition and presence decrease as native stands become established.
- Reducing weed competition on newly planted native seedlings appears to have a long-term effect to the final stand.
- Direct seeding of some native forbs establish quite easily into old stands providing competition is low and old residue is removed.
- Seeding directly into existing bromegrass stands using a broadcast methods doesn't appear to be successful, especially where heavy layers of plant residue are left on the soil surface.
- No-till seeding into heavy residue (1500 lbs/ac) appears to have adequate seed to soil contact for seedling emergence.
- All direct seeded native shrubs were observed during 2001. Frequency of individual species was dependent on seeding date.
- Grass competition during establishment will need to be suppressed to allow successful establishment of native shrubs.

Attachmer	nt 1.																							
Russ Stuar	t WMA (Plot A	()																						
32 acres Le	ehr Loam																							
2.4 ft ² quad	drats																							
Seeding	Collection	Tran-																					TO-	%
Date	Date	sect	Species	<u>10'</u> <u>20'</u>	<u>30'</u>	<u>40'</u>	<u>50'</u>	<u>60'</u>	<u>70'</u>	<u>80'</u>	<u>90'</u> 1	<u>00'</u> <u>1</u>	10' <u>1</u> 2	<u>20' 13</u>	<u>30'</u> <u>1</u>	140'	150'	<u>160'</u>	<u>170'</u>	180'	<u>190'</u>	200'	TAL	freq
07/08/98	07/20/99	1	big bluestem	5 3	6	6	10	11	13	5	8	2		1	6	4	2	6	3	6	2	2	101	95
07/08/98	07/20/99	2	big bluestem	4 5		8		3	4	2	2	3	3	3	3	8	4	7	6	4	6	1	76	90
07/08/98	07/20/99	3	big bluestem	3 6	2	5		8	5	4	13	1	4	2	4			1	3	6		2	69	80
07/08/98	07/20/99	4	big bluestem	7 4	3	1	1	2	7	4	3	4	8	1	6	7	9	5	8	3	4	5	92	100
07/08/98	07/20/99	5	big bluestem	1 2	3	1	2	4	4	6	4	1	4	4	5	7	4	1	7	8	2	6	76	100
07/08/98	07/20/99	6	big bluestem	1		1	1	1	2	6	4	6			5	2			2	3			34	60
10/21/98	07/20/99	1	big bluestem	5 1	2	2	3	2	2	1	5	2	2	1		3			1		2	3	37	80
10/21/98	07/20/99	2	big bluestem	1 5			1	7	5	2	1		1	1		3	2		2	4	3	4	42	75
10/21/98	07/20/99	3	big bluestem	2 2	1	2			1	2				1		1	2	2	1	1			18	60
10/21/98	07/20/99	4	big bluestem	3 2	3	4	4	7		1	6	2	4	3	6	6	5	2	5	5	12	2	82	95
10/21/98	07/20/99	5	big bluestem	6	6	4		1		1	9		2	2	4	5	4	5	5	1	3	2	60	80
10/21/98	07/20/99	6	big bluestem	6 5		4	2	3	7			8		1	1		1	2		1	3		44	65
07/08/98	07/20/99	2	blue grama	1					1											1			3	15
07/08/98	07/20/99	3	blue grama	2							2											1	5	15
07/08/98	07/20/99	4	blue grama										1						2				3	10
07/08/98	07/20/99	5	blue grama	2	2	2	1	1	1								1				2	1	13	45
07/08/98	07/20/99	6	blue grama	1 2	1	1			1			1			1					1			9	40
10/21/98	07/20/99	1	blue grama								1	2		1								1	5	20
10/21/98	07/20/99	2	blue grama									1											1	5
10/21/98	07/20/99	3	blue grama					1				2				3							6	15
10/21/98	07/20/99	4	blue grama																				0	0
10/21/98	07/20/99	5	blue grama	1											1								2	10
10/21/98	07/20/99	6	blue grama		1		1																2	10
07/08/98	07/20/99	2	bluegrass-old		1																		1	5
07/08/98	07/20/99	3	bluegrass-old	1			1																1	5
07/08/98	07/20/99	4	bluegrass-old			1						1			1								3	15
07/08/98	07/20/99	5	bluegrass-old					1	1	1	1												4	20
07/08/98	07/20/99	6	bluegrass-old	1	1			1	1							1			1				6	30
10/21/98	07/20/99	1	bluegrass-old						1														1	5
10/21/98	07/20/99	4	bluegrass-old			2	1	1			1		1										6	25

Seeding	Collection	Tran-																						TO-	%
Date	Date	sect	Species	<u>10'</u>	<u>20'</u>	<u>30'</u>	<u>40'</u>	<u>50'</u>	<u>60'</u>	<u>70'</u>	<u>80'</u>	<u>90'</u>	100'	110'	120'	130'	<u>140'</u>	<u>150'</u>	<u>160'</u>	170'	180'	<u>190'</u>	200'	TAL	freq
10/21/98	07/20/99	5	bluegrass-old				1		1		1						2							5	20
10/21/98	07/20/99	6	bluegrass-old				1	2																3	10
07/08/98	07/20/99	1	bromegrass-old	1	1 1		1	1	1						1	1								7	35
07/08/98	07/20/99	2	bromegrass-old			1			1			1	1	1		1	1	1	1	1	1	1	1	13	65
07/08/98	07/20/99	3	bromegrass-old	1	1	1		1	1	1		1	1	1	1	1	1		1	1	1	1	1	16	80
07/08/98	07/20/99	4	bromegrass-old	1	1 1	1	1	1	1		1	1	1	1	1	1	1		1		1		1	16	80
07/08/98	07/20/99	5	bromegrass-old	1	1	1	1	1	1	1	1		1	1	1	1	1	1			1	1		15	75
07/08/98	07/20/99	6	bromegrass-old			1	1	1	1	1		1	1	1	1	1	1	1	1	1	1	1	1	17	85
10/21/98	07/20/99	1	bromegrass-old		2	0.1		0.1					0.1	0.1			0.1								30
10/21/98	07/20/99	2	bromegrass-old				0.2	0.4		0.2			0.4	0.2		0.1	0.1			0.1			0		45
10/21/98	07/20/99	3	bromegrass-old						0					0.1		0.2	0.3	0.3	0.3	0.3	0.2	0.5			45
10/21/98	07/20/99	4	bromegrass-old			0.1	0.1		0.1			0.1	1	1	0.1		1		1						45
10/21/98	07/20/99	5	bromegrass-old		6		2	0.1	0.1	0.3					0.1		0.1	0.2	0.2		1	4			55
10/21/98	07/20/99	6	bromegrass-old	0.1	1 1	0.8		6	5	0.1	0.1	0.5	0.1	0.1	0.6	0.3	0.7	0.2	0.2			0.6	0.8		85
07/08/98	07/20/99	5	Canada wildrye			1																		1	5
10/21/98	07/20/99	1	Canada wildrye	1	1																			1	5
10/21/98	07/20/99	4	Canada wildrye			1											3		1	1	1			7	25
10/21/98	07/20/99	5	Canada wildrye				2	1		1	5			2										11	25
10/21/98	07/20/99	6	Canada wildrye					1	1				2					2						6	20
07/08/98	07/20/99	5	green needlegrass			1																		1	5
10/21/98	07/20/99	4	green needlegrass				1	1							1	1	3	1		1		1		10	40
10/21/98	07/20/99	5	green needlegrass													2								2	5
10/21/98	07/20/99	6	green needlegrass						1	1										3	1			6	20
07/08/98	07/20/99	4	Indiangrass																		1			1	5
10/21/98	07/20/99	2	Indiangrass								1													1	5
10/21/98	07/20/99	4	Indiangrass				1																	1	5
10/21/98	07/20/99	5	Indiangrass								1						1							2	10
07/08/98	07/20/99	4	little bluestem							1			1											2	10
10/21/98	07/20/99	1	little bluestem									1		1							1			3	15
10/21/98	07/20/99	2	little bluestem	1	1																			1	5
07/08/98	07/20/99	3	other	1	1																			1	5
07/08/98	07/20/99	6	other							1														1	5
07/08/98	07/20/99	6	other	1	1 6																			7	10
10/21/98	07/20/99	2	other	1	1		2		3	1	1	2						2	1	1	3	1	1	19	60
10/21/98	07/20/99	3	other					3	1		4	3				1	1		1		1			15	40

Seeding	Collection	Tran-																						TO-	%
Date	Date	sect	Species	<u>10'</u>	<u>20'</u>	<u>30'</u>	40'	<u>50'</u>	<u>60'</u>	<u>70'</u>	<u>80'</u>	<u>90'</u>	<u>100'</u>	<u>110'</u>	120'	130'	<u>140'</u>	<u>150'</u>	<u>160'</u>	<u>170'</u>	180'	<u>190'</u>	<u>200'</u>	TAL	freq
10/21/98	07/20/99	5	other					2	2 8	4	2													16	20
10/21/98	07/20/99	1	prairie sandreed												1									1	5
10/21/98	07/20/99	5	prairie sandreed																1				1	2	10
10/21/98	07/20/99	6	prairie sandreed	1						_										_	_			1	5
07/08/98	07/20/99	2	sideoats grama														2							2	5
07/08/98	07/20/99	4	sideoats grama				1																	1	5
07/08/98	07/20/99	5	sideoats grama	1			1																	2	10
07/08/98	07/20/99	6	sideoats grama					1					1											2	10
10/21/98	07/20/99	1	sideoats grama		1	6				_	1		2	1	2		1	2		_	1			17	45
10/21/98	07/20/99	2	sideoats grama			5				1	1	2		1	2		1							13	35
10/21/98	07/20/99	3	sideoats grama		2						1			1	1		1	1		1				8	35
10/21/98	07/20/99	4	sideoats grama				1	1	I				1	1	1	1	1	1			1			9	45
10/21/98	07/20/99	5	sideoats grama		6	1	1			3	2	1			3									17	35
10/21/98	07/20/99	6	sideoats grama		1				1	1			1							_	_			4	20
07/08/98	07/20/99	1	switchgrass				3	5	1	3	2	2			2				1		2	2 2	2	18	45
07/08/98	07/20/99	2	switchgrass		2		4	ŀ	5			1	3		2	1	1		1	1	1			22	55
07/08/98	07/20/99	3	switchgrass	2			2	! 1	1			1	1	1		1								10	40
07/08/98	07/20/99	4	switchgrass		1			1	2	2		2	1			1	1						1	10	40
07/08/98	07/20/99	5	switchgrass	1		1				2	! 1						1			1		3	3 2	12	40
07/08/98	07/20/99	6	switchgrass	1					1		2		1		1	1	1	1						9	40
10/21/98	07/20/99	1	switchgrass	8	1	2	5	5 2	2 4	7	4	11	3	4	6	5	5	5	i	12	3	2	2 8	97	95
10/21/98	07/20/99	2	switchgrass	6	5	4	3	1	7	3	8 4	12	3	3	9	2	1	4	2			2	2 7	78	90
10/21/98	07/20/99	3	switchgrass	3	5	3	7	1	6	1	4				7			1	6	4	2	! 1	1 2	52	70
10/21/98	07/20/99	4	switchgrass	2	1	3	3	5 4	ч з	7	1	7	7	3	1	2	2	4	5	9	6	i 2	4 3	77	100
10/21/98	07/20/99	5	switchgrass	12	2	5	4	4	4 5	6	8 8	6	3	4	8	7	5	6	1	5	2	2 5	5 1	99	100
10/21/98	07/20/99	6	switchgrass	4	5	1	4	5	5 2	5	3	1	5	1			1	2	1	3		3	3	46	80
07/08/98	07/20/99	4	unknown				1																	1	5
07/08/98	07/20/99	5	unknown	1																				1	5
10/21/98	07/20/99	1	unknown-new	1						_		1		1						_	1			4	20
10/21/98	07/20/99	2	unknown-new				1																	1	5
10/21/98	07/20/99	4	unknown-new	1	1		2	2 2	2		2	3	2		1	1	2	2	2	3	1	2	2	27	75
10/21/98	07/20/99	5	unknown-new										1			1								2	10
10/21/98	07/20/99	6	unknown-new	1																				1	5
07/08/98	07/20/99	3	wheatgrass															1		1	1	1		4	20
07/08/98	07/20/99	4	wheatgrass		1																			1	5

Seeding	Collection	Tran-																						TO-	%
Date	Date	sect	Species	<u>10'</u>	<u>20'</u>	<u>30'</u>	<u>40'</u>	<u>50'</u>	<u>60'</u>	<u>70'</u>	<u>80'</u>	<u>90'</u>	100'	<u>110'</u>	120'	130'	<u>140'</u>	<u>150'</u>	160'	<u>170'</u>	180'	<u>190'</u>	200'	TAL	freq
10/21/98	07/20/99	1	wheatgrass			2																		2	5
10/21/98	07/20/99	3	wheatgrass							1					3	1					1			6	20
10/21/98	07/20/99	4	wheatgrass	0.1	1			0.1		1	0.1												1		25
10/21/98	07/20/99	5	wheatgrass		1						1													2	10
10/21/98	07/20/99	6	wheatgrass		1				1		0.5									1					20
10/21/98	07/20/99	4	black samson																	1				1	5
10/21/98	07/20/99	5	black samson						1															1	5
10/21/98	07/20/99	6	black samson										1											1	5
07/08/98	07/20/99	4	Canada milkvetch														1							1	5
10/21/98	07/20/99	1	Canada milkvetch														1							1	5
10/21/98	07/20/99	5	Canada milkvetch	1	1																		1	2	10
10/21/98	07/20/99	6	Canada milkvetch				1	1										1						3	15
07/08/98	07/20/99	6	Canada milkvetch											1										1	5
07/08/98	07/20/99	6	Lewis wild flax			1																		1	5
10/21/98	07/20/99	4	Lewis wild flax				1	1				1		2	1	1	2	1		1	1	1		13	55
10/21/98	07/20/99	5	Lewis wild flax		1		2	!	5	1		1			3	1	2		2					18	45
10/21/98	07/20/99	6	Lewis wild flax	1	1			2		1		2	1					2						9	30
07/08/98	07/20/99	5	maximilian sunflower		1																			1	5
10/21/98	07/20/99	2	maximilian sunflower																				1	1	5
10/21/98	07/20/99	3	maximilian sunflower		1																			1	5
10/21/98	07/20/99	4	maximilian sunflower	1	1		2	!					1							2				6	20
10/21/98	07/20/99	5	maximilian sunflower			1				1									1					3	15
10/21/98	07/20/99	6	maximilian sunflower					1															1	2	10
10/21/98	07/20/99	1	other-clover				0.2	!																	5
10/21/98	07/20/99	5	other-sweetclover										0.8	0.2	0.1				0.1	0.3			0.3		30
10/21/98	07/20/99	1	plains coreopsis												1		2							3	10
10/21/98	07/20/99	3	plains coreopsis														1							1	5
10/21/98	07/20/99	4	plains coreopsis						1	3	1	1												6	20
10/21/98	07/20/99	5	plains coreopsis			1									1							1		3	15
10/21/98	07/20/99	6	plains coreopsis																		1			1	5
07/08/98	07/20/99	1	purple prairieclover								1													1	5
07/08/98	07/20/99	2	purple prairieclover																1					1	5
07/08/98	07/20/99	3	purple prairieclover						1															1	5
07/08/98	07/20/99	4	purple prairieclover														1							1	5
07/08/98	07/20/99	5	purple prairieclover										1											1	5

Seeding	Collection	Tran-																						TO-	%
Date	<u>Date</u>	sect	Species	<u>10'</u>	<u>20'</u>	<u>30'</u>	<u>40'</u>	<u>50'</u>	<u>60'</u>	<u>70'</u>	<u>80'</u>	<u>90'</u>	<u>100'</u>	<u>110'</u>	<u>120'</u>	<u>130'</u>	<u>140'</u>	150'	<u>160'</u>	<u>170'</u>	<u>180'</u>	<u>190'</u>	<u>200'</u>	TAL	freq
10/21/98	07/20/99	5	stiff sunflower					1																1	5
10/21/98	07/20/99	6	stiff sunflower					1															1	2	10
10/21/98	07/20/99	5	two-grooved milkvetch										1											1	5
07/08/98	07/20/99	2	yellow coneflower											2										2	5
07/08/98	07/20/99	3	yellow coneflower		1		1	1					1											4	20
07/08/98	07/20/99	4	yellow coneflower							1	1													2	10
07/08/98	07/20/99	5	yellow coneflower	1							1						1							3	15
07/08/98	07/20/99	6	yellow coneflower							1	I			1			1							3	15
10/21/98	07/20/99	1	yellow coneflower	_	1		1	1		_														3	15
10/21/98	07/20/99	2	yellow coneflower	1																				1	5
10/21/98	07/20/99	3	yellow coneflower						1	Ι									1					2	10
10/21/98	07/20/99	4	yellow coneflower		2	2	2	1		3	3 1	1			1		1				1			12	40
10/21/98	07/20/99	5	yellow coneflower	1					1	1	1			1				1	1			1		8	40
10/21/98	07/20/99	6	yellow coneflower	1				2	2				1						2			1		7	25

Attachment	2.																								
Farmstead																									
2 acres Willia	ams loam																								
2.4 ft2 quadr	ats																								
Seeding	Collection	Tran-																						TO-	%
Date	Date	sect	Species	<u>10'</u>	<u>20'</u>	<u>30'</u>	<u>40'</u>	<u>50'</u>	<u>60'</u>	<u>70'</u>	<u>80'</u>	<u>90'</u>	<u>100'</u>	<u>110'</u>	<u>120'</u>	<u>130'</u>	140'	<u>150'</u>	<u>160'</u>	<u>170'</u>	<u>180'</u>	<u>190'</u>	200'	TAL	freq
07/08/98	07/22/99	1	big bluestem			3	2		5		1	1	2	3	3	3	2		2	2	2		5	36	70
07/08/98	07/22/99	2	big bluestem	1	1					4	1			2	1			1	1			1	4	17	50
10/21/98	07/19/99	1	big bluestem					3	1			2			1		1	4	1		1	1	1	16	50
10/21/98	07/19/99	2	big bluestem	4	ł	2			2	3						2			1	4		1		19	40
07/08/98	07/22/99	1	bluegrass-old	2	2	1				1								1	1					6	25
07/08/98	07/22/99	2	bluegrass-old		2%	1	1		1							20%	5%	1	1	80%					45
10/21/98	07/19/99	1	bluegrass-old																					0	0
10/21/98	07/19/99	2	bluegrass-old																					0	0
07/08/98	07/22/99	1	bromegrass-old			1							1			1	40%					2			25
07/08/98	07/22/99	2	bromegrass-old																				1	1	5
10/21/98	07/19/99	1	bromegrass-old																					0	0
10/21/98	07/19/99	2	bromegrass-old				1																	1	5
07/08/98	07/22/99	1	Canada wildrye	1								1			1									3	15
07/08/98	07/22/99	2	Canada wildrye						1															1	5
10/21/98	07/19/99	1	Canada wildrye					4		1					3	1	1	2	1	3		2	1	19	50
10/21/98	07/19/99	2	Canada wildrye				1		1										1					3	15
07/08/98	07/22/99	1	green needlegrass			1		1	1															3	15
07/08/98	07/22/99	2	green needlegrass																					0	0
10/21/98	07/19/99	1	green needlegrass					1	2	1		1	1	1	1			1				1		10	45
10/21/98	07/19/99	2	green needlegrass	1	1					2									1			1		6	25
07/08/98	07/22/99	1	Indiangrass		1			1												1				3	15
07/08/98	07/22/99	2	Indiangrass								1													1	5
10/21/98	07/19/99	1	Indiangrass										1		3	2							1	7	20
10/21/98	07/19/99	2	Indiangrass		1			1																2	10
07/08/98	07/22/99	2	other-blue grama																					0	0
10/21/98	07/19/99	1	other-blue grama																					0	0
10/21/98	07/19/99	2	other-blue grama																					0	0
07/08/98	07/22/99	1	other-crested	1	1	1			1	4	2	2								1			3	16	45
07/08/98	07/22/99	2	other-crested	1	4	3							2	3	1									14	30
10/21/98	07/19/99	1	other-crested																					0	0

Seeding	Collection	Tran-																						TO-	%
Date	Date	sect	Species	<u>10'</u>	<u>20'</u>	<u> 30'</u>	40'	<u>50'</u>	<u>60'</u>	<u>70'</u>	80'	<u>90'</u>	100'	<u>110'</u>	120'	130'	140'	150'	160'	170'	180'	190'	200'	TAL	freq
10/21/98	07/19/99	2	other-crested				1									1	3		1		1			7	25
07/08/98	07/22/99	2	other-quack			2	3																	5	10
10/21/98	07/19/99	2	other-quack																					0	0
07/08/98	07/22/99	2	other-wheatgrass													25	10	15	3		6			59	25
10/21/98	07/19/99	2	other-wheatgrass																					0	0
07/08/98	07/22/99	1	prairie cordgrass																					0	0
07/08/98	07/22/99	2	prairie cordgrass																					0	0
10/21/98	07/19/99	1	prairie cordgrass																					0	0
10/21/98	07/19/99	2	prairie cordgrass	_						_														0	0
07/08/98	07/22/99	1	slender wheatgrass																					0	0
07/08/98	07/22/99	2	slender wheatgrass																					0	0
10/21/98	07/19/99	1	slender wheatgrass							2		1		1		1								5	20
10/21/98	07/19/99	2	slender wheatgrass																					0	0
07/08/98	07/22/99	1	switchgrass	1	3	3	10	2	6	3	1	1	3	2	3	4		3	1	1	2		2	51	90
07/08/98	07/22/99	2	switchgrass	1	9	12	1	10	6	3	3	2	5		3	3	2	1	4		1		4	70	85
10/21/98	07/19/99	1	switchgrass					1							2				2		2			7	20
10/21/98	07/19/99	2	switchgrass			2										1					3	2		8	20
07/08/98	07/22/99	1	Unknown new grass																					0	0
07/08/98	07/22/99	1	Unknown new grass																					0	0
07/08/98	07/22/99	1	Unknown new grass																					0	0
07/08/98	07/22/99	2	Unknown new grass							3														3	5
07/08/98	07/22/99	2	Unknown new grass																			1		1	5
10/21/98	07/19/99	1	Unknown new grass													2								2	5
10/21/98	07/19/99	1	Unknown new grass																					0	0
10/21/98	07/19/99	1	Unknown new grass																					0	0
10/21/98	07/19/99	2	Unknown new grass		1																			1	5
10/21/98	07/19/99	2	Unknown new grass						1						2									3	10
10/21/98	07/19/99	2	Unknown new grass										1			1	1		1	1	1	1	1	8	40
07/08/98	07/22/99	2	unknown-sideoats?						2															2	5
10/21/98	07/19/99	2	unknown-sideoats?																					0	0
07/08/98	07/22/99	1	other																					0	0
07/08/98	07/22/99	2	other																					0	0
10/21/98	07/19/99	1	other																					0	0
10/21/98	07/19/99	2	other																					0	0
07/08/98	07/22/99	1	sweetclover																					0	0

Seeding	Collection	Tran-																						TO-	%
Date	<u>Date</u>	sect	<u>Species</u>	<u>10'</u>	<u>20'</u>	<u>30'</u>	<u>40'</u>	<u>50'</u>	<u>60'</u>	<u>70'</u>	<u>80'</u>	<u>90'</u> 1	100'	110'	120'	130'	140'	150'	160' 1	70'	<u>180'</u>	<u>190'</u>	200'	<u>TAL</u>	freq
07/08/98	07/22/99	2	sweetclover																					0	0
10/21/98	07/19/99	1	sweetclover %	10	25	90	95	10	40	80	50	40	60	70	80	20	55	50	50	30	75	50	5		100
10/21/98	07/19/99	2	sweetclover %	20	70	50	60	50	5	0	0	0	5	3	0	0	0	0	10	0	10				90
07/08/98	07/22/99	1	2-grooved milkvetch																					0	0
07/08/98	07/22/99	2	2-grooved milkvetch																					0	0
10/21/98	07/19/99	1	2-grooved milkvetch																					0	0
10/21/98	07/19/99	2	2-grooved milkvetch																					0	0
07/08/98	07/22/99	1	black samson																					0	0
07/08/98	07/22/99	2	black samson																					0	0
10/21/98	07/19/99	1	black samson						1															1	5
10/21/98	07/19/99	2	black samson																1					1	5
07/08/98	07/22/99	1	Canada milkvetch				1																	1	5
07/08/98	07/22/99	2	Canada milkvetch																					0	0
10/21/98	07/19/99	1	Canada milkvetch																					0	0
10/21/98	07/19/99	2	Canada milkvetch																					0	0
07/08/98	07/22/99	1	leadplant																					0	0
07/08/98	07/22/99	2	leadplant																					0	0
10/21/98	07/19/99	1	leadplant																					0	0
10/21/98	07/19/99	2	leadplant																					0	0
07/08/98	07/22/99	1	Lewis wild flax		1		2												1	1			1	6	25
07/08/98	07/22/99	2	Lewis wild flax																					0	0
10/21/98	07/19/99	1	Lewis wild flax	2				2		2											1			7	20
10/21/98	07/19/99	2	Lewis wild flax							1													1	2	10
07/08/98	07/22/99	1	maximilian sunflower																					0	0
07/08/98	07/22/99	2	maximilian sunflower																					0	0
10/21/98	07/19/99	1	maximilian sunflower													1								1	5
10/21/98	07/19/99	2	maximilian sunflower																1		1			2	10
07/08/98	07/22/99	1	other																					0	0
10/21/98	07/19/99	1	other																					0	0
07/08/98	07/22/99	1	other-blue grama									1						1						2	10
07/08/98	07/22/99	2	other-sage	1											1									2	10
07/08/98	07/22/99	1	plains coreopsis																					0	0
07/08/98	07/22/99	2	plains coreopsis		1																			1	5
10/21/98	07/19/99	1	plains coreopsis					1																1	5
10/21/98	07/19/99	2	plains coreopsis																				1	1	5

Seeding	Collection	Tran-																						TO-	%
Date	Date	sect	Species	<u>10'</u>	<u>20'</u>	<u>30'</u>	<u>40'</u>	<u>50'</u>	<u>60'</u>	<u>70'</u>	<u>80'</u>	<u>90'</u>	100'	<u>110'</u>	<u>120'</u>	<u>130'</u>	<u>140'</u>	<u>150'</u>	<u>160'</u>	<u>170'</u>	<u>180'</u>	<u>190'</u>	<u>200'</u>	TAL	freq
07/08/98	07/22/99	1	purple prairieclover								1					1								2	10
07/08/98	07/22/99	2	purple prairieclover																					0	0
10/21/98	07/19/99	1	purple prairieclover																					0	0
10/21/98	07/19/99	2	purple prairieclover											_										0	0
07/08/98	07/22/99	1	silky prairieclover																					0	0
07/08/98	07/22/99	2	silky prairieclover																					0	0
10/21/98	07/19/99	1	silky prairieclover																					0	0
10/21/98	07/19/99	2	silky prairieclover																					0	0
07/08/98	07/22/99	1	stiff sunflower																					0	0
07/08/98	07/22/99	2	stiff sunflower																					0	0
10/21/98	07/19/99	1	stiff sunflower																					0	0
10/21/98	07/19/99	2	stiff sunflower																					0	0
07/08/98	07/22/99	1	yellow coneflower									1										1		2	10
07/08/98	07/22/99	2	yellow coneflower					1	1 1	I	1													3	15
10/21/98	07/19/99	1	yellow coneflower																					0	0
10/21/98	07/19/99	2	yellow coneflower						1	I														1	5

Attachment	3.													
Russ Stuart	WMA (Plot A)													
32 acres Leh	. ,													
2.4 ft ² quadra	ats													
Seeding	Collection	Tran-												Average %
Date	Date	sect	Species	<u>10'</u>	<u>30'</u>	50'	70'	90'	110'	130'	150'	170'	190'	canopy cover
07/08/98	09/14/00	1	big bluestem	10	15	25	25	50	45	55	40	40	15	32
07/08/98	09/14/00	2	big bluestem	60	65	10	60	85	40	30	30	20	5	40.5
07/08/98	09/14/00	3	big bluestem	40	40	10	60	15	25	30	5	0	15	24
07/08/98	09/14/00	4	big bluestem	65	65	60	80	20	30	85	15	35	80	53.5
07/08/98	09/14/00	5	big bluestem	0	10	0	10	5	10	35	25	50	60	20.5
07/08/98	09/14/00	6	big bluestem	0	0	10	15	15	30	10	25	0	5	11
10/21/98	09/14/00	1	big bluestem	10	5	10	5	5	5	5	10	2	5	6.2
10/21/98	09/14/00	2	big bluestem	10	20	25	2	10	0	10	15	20	5	11.7
10/21/98	09/14/00	3	big bluestem	15	10	10	30	10	10	5	10	10	15	12.5
10/21/98	09/14/00	4	big bluestem	15	2	0	2	10	2	0	2	0	0	3.3
10/21/98	09/14/00	5	big bluestem	2	0	2	0	0	10	2	0	0	0	1.6
10/21/98	09/14/00	6	big bluestem	5	0	0	0	0	0	0	0	0	0	0.5
07/08/98	09/14/00	2	blue grama	0	0	0	0	0	0	0	0	0	0	0
07/08/98	09/14/00	3	blue grama	0	0	0		0	0	0	5	5	2	1.4
07/08/98	09/14/00	4	blue grama	0	0	2	5	2	0	0	0	0	2	1.1
07/08/98	09/14/00	5	blue grama	0	0	5	0	0	0	5	5	0	0	1.5
07/08/98	09/14/00	6	blue grama	0	0	2	0	0	0	0	0	0	0	0.2
10/21/98	09/14/00	1	blue grama	0	0	0	0	0	0	0	0	0	0	0
10/21/98	09/14/00	2	blue grama	0	0	0		0	0	0	0	0	0	0
10/21/98	09/14/00	3	blue grama	0	0	0	0	0	0	0	0	0	0	0
10/21/98	09/14/00	4	blue grama	2	0	0	0	0	2	0	2	2	10	1.8
10/21/98	09/14/00	5	blue grama	0	5	5	0	0	0	0	0	0	0	1
10/21/98	09/14/00	6	blue grama	0	0	0	2	0	0	0	0	0	0	0.2
10/21/98	09/14/00	1	bluegrass-old	0	0	0	0	2	0	0	0	0	0	0.2
07/08/98	09/14/00	2	bluegrass-old	0	2	0	0	0	0	0	0	0	0	0.2
07/08/98	09/14/00	3	bluegrass-old	10	2	0		2	15	0	0	0	0	2.9
07/08/98	09/14/00	4	bluegrass-old	0	0	2	5	2	5	0	0	0	0	1.4
07/08/98	09/14/00	5	bluegrass-old	5	0	5	0	60	0	0	0	0	0	7
07/08/98	09/14/00	6	bluegrass-old	0	30	5	5	0		0	0	0	0	4
10/21/98	09/14/00	1	bluegrass-old	0	0	0		2	0	0	0	0	0	0.2
10/21/98	09/14/00	4	bluegrass-old	0	0	0	0	0	0	15	0	0	0	1.5
10/21/98	09/14/00	5	bluegrass-old	5	0	0	0	0	0	0	2	0	10	1.7
10/21/98	09/14/00	6	bluegrass-old	5	0	5	0	0	10	10	5	0	0	3.5
07/08/98	09/14/00	1	bromegrass-old	0	0	10	20	0	0	2	5	0	5	4.2
07/08/98	09/14/00	2	bromegrass-old	0	2	25		2	10	35	0	60	70	20.4
07/08/98	09/14/00	3	bromegrass-old	40	20	80		20	30	30	75	80	70	44.5
07/08/98	09/14/00	4	bromegrass-old	20	10	5		60	20	5	25	60	0	21
07/08/98	09/14/00	5	bromegrass-old	10	5	30	25	15	50	5	10	0	0	15
07/08/98	09/14/00	6	bromegrass-old	60	25	25	5	2	10	25	10	60	50	27.2
10/21/98	09/14/00	1	bromegrass-old	0	0	0		40	40	5	0	40	0	14
10/21/98	09/14/00	2	bromegrass-old	0	15	5		2	0	10	25	0	5	6.7
10/21/98	09/14/00	3	bromegrass-old	0	0	0	0	0	15	25	10	5	10	6.5
10/21/98	09/14/00	4	bromegrass-old	40	50	60	-	80	80	15	40	80	45	57
10/21/98	09/14/00	5	bromegrass-old	0	2	10	5	5	2	20	30	10	25	10.9

Seeding	Collection	Tran-												Average %
Date	Date	sect	Species	<u>10'</u>	<u>30'</u>	<u>50'</u>	70'	90'	110'	130'	150'	170'	190'	canopy cover
10/21/98	09/14/00	6	bromegrass-old	15	15	20	45	10	10	45	25	40	10	23.5
07/08/98	09/14/00	3	Canada wildrye	0	0	0	0	0	0	0	0	5	0	0.5
07/08/98	09/14/00	4	Canada wildrye	0	0	0	0	2	5	0	0	2	0	0.9
07/08/98	09/14/00	5	Canada wildrye	0	0	0	0	0	0	0	0	0	0	0
10/21/98	09/14/00	1	Canada wildrye	0	0	0	0	0	0	0	0	0	0	0
10/21/98	09/14/00	2	Canada wildrye	5	0	0	0	2	0	2	0	0	0	0.9
10/21/98	09/14/00	4	Canada wildrye	5	0	2	0	0	0	0	2	2	0	1.1
10/21/98	09/14/00	5	Canada wildrye	0	0	2	2	0	0	0	0	0	0	0.4
10/21/98	09/14/00	6	Canada wildrye	20	5	10	5	2	10	0	2	10	2	6.6
07/08/98	09/14/00	3	green needlegrass	0	0	0	0	0	0	0	0	2	0	0.2
07/08/98	09/14/00	5	green needlegrass	0	0	0	0	0	0	0	0	0	0	0
10/21/98	09/14/00	4	green needlegrass	0	0	0	0	0	0	0	0	0	0	0
10/21/98	09/14/00	5	green needlegrass	0	0	0	5	0	0	0	0	0	0	0.5
10/21/98	09/14/00	6	green needlegrass	0	10	0	0	0	2	5	0	0	10	2.7
07/08/98	09/14/00	5	Indiangrass	2	0	0	0	2	5	0	0	0	0	0.9
07/08/98	09/14/00	6	Indiangrass	0	0	2	0	0	0	0	0	0	0	0.2
10/21/98	09/14/00	1	Indiangrass	0	0	0	0	0	0	2	0	0	0	0.2
10/21/98	09/14/00	2	Indiangrass	5	0	5	0	0	0	0	2	0	0	1.2
10/21/98	09/14/00	3	Indiangrass	0	5	0	0	0	0	0	0	0	0	0.5
10/21/98	09/14/00	5	Indiangrass	0	0	0	0	0	0	2	0	0	0	0.2
10/21/98	09/14/00	6	Indiangrass	2	5	2	0	0	15	0	0	0	0	2.4
07/08/98	09/14/00	6	little bluestem	0	0	0	0	0	0	0	0	0	5	0.5
10/21/98	09/14/00	4	little bluestem	0	2	0	0	0	0	0	0	0	0	0.2
10/21/98	09/14/00	6	little bluestem	0	2	0	0	0	0	0	0	0	0	0.2
07/08/98	09/14/00	3	other grasses	0	0	0	0	0	0	0	0	0	0	0.2
07/08/98	09/14/00	6	other grasses	0	0	0	0	0	0	0	0	0	0	0
07/08/98	09/14/00	6	other grasses	0	0	0	0	0	0	0	0	0	0	0
10/21/98	09/14/00	2	other grasses	0	0	0	0	0	0	0	0	0	0	0
10/21/98	09/14/00	3	other grasses	0	0	0	0	0	0	0	0	0	0	0
10/21/98	09/14/00	5	other grasses	0	0	0	0	0	0	0	0	0	0	0
10/21/98	09/14/00	1	prairie sandreed	0	0	0	0	0	0	0	0	5	0	0.5
10/21/98	09/14/00	2	prairie sandreed	2	0	0	0	0	0	0	0	0	0	0.2
10/21/98	09/14/00	4	prairie sandreed	0	0	0	0	0	0	2	0	0	0	0.2
10/21/98	09/14/00	6	prairie sandreed	0	0	0	0	0	0	0	0	0	0	0.2
07/08/98	09/14/00	1	sideoats grama	0	0	0	0	0	0	0	5	2	0	0.7
07/08/98	09/14/00	2	sideoats grama	0	0	0	0	0	0	0	10	0	0	1
07/08/98	09/14/00	4	sideoats grama	0	5	0	0	0	0	0	0	0	0	0.5
07/08/98	09/14/00	5	sideoats grama	0	2	0	5	0	0	0	0	0	0	0.7
07/08/98	09/14/00	6	sideoats grama	0	0	0	0	0	0	0	0	0	0	0.7
10/21/98	09/14/00	1	sideoats grama	0	0	0	0	2	0	0	0	0	0	0.2
10/21/98	09/14/00	2	sideoats grama	0	2	0	0	2	0	0	0	0	2	0.2
10/21/98	09/14/00	3	sideoats grama	0	0	0	0	2	0	0	0	0	0	0.0
10/21/98	09/14/00	4	sideoats grama	0	0	2	0	0	0	0	0	0	0	0.2
10/21/98	09/14/00	5	sideoats grama	0	0	2	0	0	0	2	0	0	0	0.2
10/21/98	09/14/00	6	sideoats grama	0	0	0	0	0	5	2	0	0	0	0.2
07/08/98	09/14/00	1	switchgrass	5	10	5	0	0	5 0	0	0	0	0	0.5
			, v		-	5 15	0	-	0 25		0 30		-	
07/08/98	09/14/00	2	switchgrass	15	0 20			10		15		0	15	12
07/08/98	09/14/00	3	switchgrass	5		0	20	10	0	25	5	0	5	9
07/08/98	09/14/00	4	switchgrass	10	0	15	0	0	30	5	35	0	0	9.5

Seeding	Collection	Tran-												Average %
Date	Date	sect	<u>Species</u>	10'	30'	50'	70'	90'	110'	130'	150'	170'	190'	canopy cover
07/08/98	09/14/00	5	switchgrass	0	5	0	5	15	5	0	10	0	0	4
07/08/98	09/14/00	6	switchgrass	0	0	0	15	40	15	5	0	0	0	7.5
10/21/98	09/14/00	1	switchgrass	15	5	0	5	0	2	0	5	5	15	5.2
10/21/98	09/14/00	2	switchgrass	0	5	5	0		20	2	5	0	2	4.9
10/21/98	09/14/00	3	switchgrass	15	10	5	0	5	15	5	5	10	5	7.5
10/21/98	09/14/00	4	switchgrass	5	2	0	0	0	5	0	0	0	0	1.2
10/21/98	09/14/00	5	switchgrass	5	2	0	0	2	5	2	0	0	0	1.6
10/21/98	09/14/00	6	switchgrass	2	0	0	0	0	0	0	5	0	10	1.7
07/08/98	09/14/00	4	unknown	0	0	0	0	0	0	0	0	0	0	0
07/08/98	09/14/00	5	unknown	0	0	0	0	0	0	0	0	0	0	0
10/21/98	09/14/00	1	unknown-new	0	0	0	0	0	0	0	0	0	0	0
10/21/98	09/14/00	2	unknown-new	0	0	0	0	0	0	0	0	0	0	0
10/21/98	09/14/00	4	unknown-new	0	0	0	0	0	0	0	0	0	2	0.2
10/21/98	09/14/00	5	unknown-new	0	0	0	0		0	0	0	0	0	0.2
10/21/98	09/14/00	6	unknown-new	0	0	0	0	0	0	0	0		0	0.5
07/08/98	09/14/00	3	wheatgrass	0	0	0	0	0	0	0	0	0	0	0
07/08/98	09/14/00	4	wheatgrass	0	0	0	0	0	0	0	0	0	2	0.2
07/08/98	09/14/00	5	č	25	0	0	0	0	0	0	0	0	0	2.5
10/21/98	09/14/00	2	wheatgrass	25	2	0	0	_	0	0	0	0	0	0.2
			wheatgrass			-	0		0					
10/21/98	09/14/00	3	wheatgrass	0	0	0	-	0	-	0	0	0	0	0
	09/14/00	4	wheatgrass	5	0	0	0	0	0	5	0	0	0	1
10/21/98	09/14/00	5	wheatgrass	0	0	0	0	0	0	0	0	0	0	0
10/21/98	09/14/00	6	wheatgrass	0	0	0	0	0	0	0	0	2	0	0.2
10/21/98	09/14/00	4	black samson	0	0	0	0	0	0	0	0	0	0	0
10/21/98	09/14/00	5	black samson	0	0	0	0	0	0	0	0	0	0	0
10/21/98	09/14/00	6	black samson	0	0	0	0	0	0	0	0	0	0	0
10/21/98	09/14/00	3	Canada milkvetch	0	0	0	2	0	5	2	0	0	0	0.9
07/08/98	09/14/00	4	Canada milkvetch	0	0	0	0	0	0	0	0	0	2	0.2
07/08/98	09/14/00	6	Canada milkvetch	0	0	0	0	0	0	10	0	0	0	1
10/21/98	09/14/00	1	Canada milkvetch	0	0	0	0	0	0	2	0	0	0	0.2
10/21/98	09/14/00	2	Canada milkvetch	0	0	0	0	2	0	0	5	2	2	1.1
10/21/98	09/14/00	4	Canada milkvetch	0	15	0	0	2	0	2	2	0	0	2.1
10/21/98	09/14/00	5	Canada milkvetch	0	0	0	5	0	0	0	5	0	0	1
10/21/98	09/14/00	6	Canada milkvetch	0	0	0	0		0	2	2	0	0	0.4
07/08/98	09/14/00	6	Lewis wild flax	2	0	0	0	0	0	0	0	0	0	0.2
10/21/98	09/14/00	4	Lewis wild flax	0	2	2	2	0	0	0	2	5	5	1.8
10/21/98	09/14/00	5	Lewis wild flax	0	0	5	5		5	0	5	2	10	3.7
10/21/98	09/14/00	6	Lewis wild flax	0	20	2	0		0	0	2	0	0	2.4
07/08/98	09/14/00	3	maximilian sunflower	0	0	0	0	-	2	0	0	0	2	0.4
07/08/98	09/14/00	4	maximilian sunflower	0	0	0	0	0	0	0	2	0	0	0.2
07/08/98	09/14/00	5	maximilian sunflower	0	0	0	0	0	0	0	5	0	0	0.5
10/21/98	09/14/00	1	maximilian sunflower	0	0	0	0		2	0	0	0	0	0.4
10/21/98	09/14/00	3	maximilian sunflower	0	0	2	0		0	0	0	0	0	0.2
10/21/98	09/14/00	4	maximilian sunflower	0	5	0	0	0	0	20	2	2	0	2.9
10/21/98	09/14/00	5	maximilian sunflower	5	0	5	15	5	0	0	0	0	0	3
10/21/98	09/14/00	6	maximilian sunflower	0	0	2	0	10	0	15	30	0	0	5.7
07/08/98	09/14/00	5	leadplant	0	0	0	0	0	0	0	0	0	2	0.2
10/21/98	09/14/00	3	leadplant	5	10	0	0	0	0	0	2	0	0	1.7
07/08/98	09/14/00	1	purple prairieclover	0	0	0	0	0	0	0	0	0	0	0

Seeding	Collection	Tran-												Average %
Date	Date	sect	<u>Species</u>	<u>10'</u>	<u>30'</u>	50'	<u>70'</u>	<u>90'</u>	<u>110'</u>	130'	150'	<u>170'</u>	190'	canopy cover
07/08/98	09/14/00	2	purple prairieclover	0	0	0	0	0	0	0	0	0	0	0
07/08/98	09/14/00	3	purple prairieclover	0	0	0	0	0	0	0	0	0	0	0
07/08/98	09/14/00	4	purple prairieclover	0	0	0	0	0	0	0	0	0	2	0.2
07/08/98	09/14/00	5	purple prairieclover	0	0	0	0	0	0	0	5	0	0	0.5
07/08/98	09/14/00	6	purple prairieclover	0	0	2	0	0	0	0	0	0	0	0.2
10/21/98	09/14/00	1	purple prairieclover	0	0	0	0	2	0	0	0	0	0	0.2
10/21/98	09/14/00	4	purple prairieclover	0	4	2	0	0	0	2	0	0	0	0.8
10/21/98	09/14/00	4	stiff sunflower	0	0	0	0	0	0	0	0	2	0	0.2
10/21/98	09/14/00	6	stiff sunflower	0	2	0	0	0	0	2	0	2	2	0.8
07/08/98	09/14/00	1	yellow coneflower	0	0	2	2	0	0	0	0	2	0	0.6
07/08/98	09/14/00	2	yellow coneflower	0	0	0	0	0	5	0	0	0	2	0.7
07/08/98	09/14/00	3	yellow coneflower	0	0	0	2	0	0	0	0	0	0	0.2
07/08/98	09/14/00	4	yellow coneflower	0	0	0	0	2	2	0	2	0	0	0.6
07/08/98	09/14/00	6	yellow coneflower	0	0	0	0	2	5	0	0	0	0	0.7
10/21/98	09/14/00	1	yellow coneflower	0	5	0	2	10	5	0	5	0	0	2.7
10/21/98	09/14/00	2	yellow coneflower	0	0	0	0	5	0	0	0	5	2	1.2
10/21/98	09/14/00	3	yellow coneflower	0	0	5	0	0	0	0	0	0	0	0.5
10/21/98	09/14/00	4	yellow coneflower	2	0	0	0	0	0	2	2	0	0	0.6
10/21/98	09/14/00	5	yellow coneflower	5	5	0	0	0	0	0	0	2	0	1.2
10/21/98	09/14/00	6	yellow coneflower	2	0	0	0	0	0	2	2	2	0	0.8
07/08/98	09/14/00	1	weeds	5	5	2	5	10	10	5	5	5	10	6.2
07/08/98	09/14/00	2	weeds	5	0	40	20	0	0	5	10	15	0	9.5
07/08/98	09/14/00	3	weeds	0	2	0	0	15	20	5	2	0	0	4.4
07/08/98	09/14/00	4	weeds	0	0	10	0	0	0		2	0	0	1.2
07/08/98	09/14/00	5	weeds	5	25	2	0	0	0	0	2	0	0	3.4
07/08/98	09/14/00	6	weeds	10	2	5	2	2	0	0	2	2	2	2.7
10/21/98	09/14/00	1	weeds	30	25	10	10	0	5	20	40	10	10	16
10/21/98	09/14/00	2	weeds	25	5	10	50	2	30	20	0	20	10	17.2
10/21/98	09/14/00	3	weeds	10	15	30	10	10	15	20	10	5	15	14
10/21/98	09/14/00	4	weeds	5	0	5	10	5	2	10	10	0	40	8.7
10/21/98	09/14/00	5	weeds	0	25	2	5	20	10	20	2	40	10	13.4
10/21/98	09/14/00	6	weeds	20	10	55	40	15	20	5	5	30	20	22