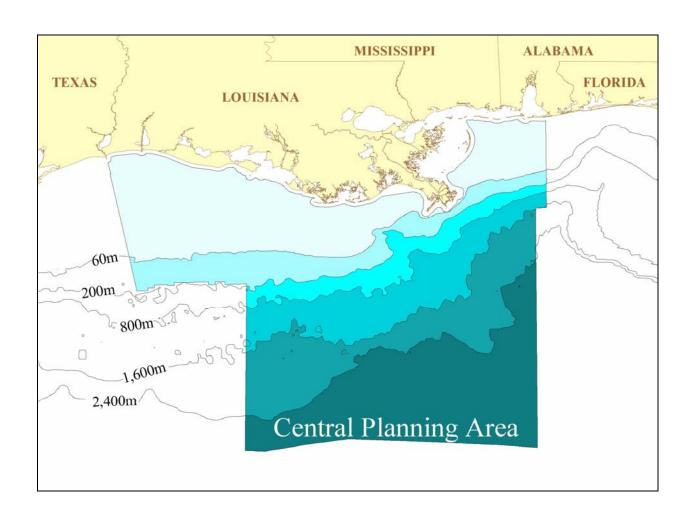


## **Environmental Assessment**

# **Proposed OCS Lease Sale 198, Central Gulf of Mexico**



### **Environmental Assessment**

## Proposed OCS Lease Sale 198, Central Gulf of Mexico

Author

Minerals Management Service Gulf of Mexico OCS Region

## FINDING OF NO NEW SIGNIFICANT IMPACT (FONNSI)

The U.S. Department of the Interior, Minerals Management Service (MMS) has prepared an environmental assessment (EA) for proposed Lease Sale 198 in the Central Planning Area (CPA) of the Gulf of Mexico (GOM) Outer Continental Shelf (OCS) to determine whether MMS can make a Finding of No New Significant Impact (FONNSI) or should prepare a supplemental environmental impact statement (EIS).

In November 2002, MMS filed with the U.S. Environmental Protection Agency a Final EIS covering CPA Lease Sales 185, 190, 194, 198, and 201; and Western Planning Area Lease Sales 187, 192, 196, and 200 in the GOM (multisale EIS). Because the multisale EIS examined the environmental impacts of a sale similar in size, nature, and potential level of development as Lease Sale 198, the EA tiers off the multisale EIS and incorporates much of the material by reference. It also re-examines the potential environmental effects of the proposed action and alternatives based on any new information regarding

potential impacts or issues that were not available at the time the multisale EIS was prepared.

The purpose of the EA is to analyze whether new information indicates that there are likely to be significant new impacts that were not addressed in the multisale EIS. As part of the scoping process for the EA, MMS reviewed new information to determine if any resources should be re-evaluated or if the new information would alter conclusions of the multisale EIS. It was determined that five resources (marine mammals, sea turtles, snowy plover, Gulf sturgeon, and archaeological resources) should be re-evaluated because of new information. The new information for these five resources (mitigation measures for protected species, a revised oil-spill probability for the snowy plover, designation of critical habitat for the Gulf sturgeon, and revision of the potential location of historic shipwrecks in deepwater) is analyzed in the EA.

The EA also presents a study of the impacts of Hurricanes Lili and Ivan, updates of MMS's preparation of National Environmental Policy Act documents for seismic surveys and structure removal operations, more exact estimates of the abundance of cetaceans in the northern GOM, new Notices to Lessees and Operators, and additional scoping opportunities since the multisale EIS. This new information further supports or elaborates on analyses or information presented in the multisale EIS, but it does not change any of the analyses in the multisale EIS.

Based on the analyses in the EA, no new significant impacts were identified for proposed Lease Sale 198 that were not already assessed in the multisale EIS, nor is it necessary to change the conclusions of the kinds, levels, or locations of impacts described in that document. Therefore, MMS has determined that a supplemental EIS is not required and is issuing this FONNSI.

#### **Supporting Documents**

Proposed OCS Lease Sale 198, Central Gulf of Mexico—Environmental Assessment (USDOI, MMS, 2005) (attached).

Gulf of Mexico OCS Oil and Gas Lease Sales: 2003-2007; Central Planning Area Sales 185, 190, 194, 198, and 201; Western Planning Area Sales 187, 192, 196, and 200—Final Environmental Impact Statement; Volumes I and II (USDOI, MMS, 2002b) (available upon request).

John Briton NOV 10 2005
Date

### **TABLE OF CONTENTS**

				Page
FI	GURES	J		v
TA	BLES			v
ΑF	BBREV	IATION	S AND ACRONYMS	vii
1	ODJE		OF THE ENVIRONMENTAL ACCESS TENT	
1.	OBJE	CIIVES	OF THE ENVIRONMENTAL ASSESSMENT	1
2.	PURP	OSE OF	AND NEED FOR THE PROPOSED ACTION	1
3.	ALTE	RNATIV	/ES INCLUDING THE PROPOSED ACTION	2
	3.1.	Alterna	tive A—Proposed Action	2
	3.2.	Alterna	tives to the Proposed Action	2
	3.3.	Mitigat	ion Measures	3
		3.3.1.	Protected Species Stipulation	4
		3.3.2.	Notices to Lessees and Operators	5
4.	IMPA		LYSIS	
	4.1.	_	of Projections of Potential Activity from the Proposed Action	
		4.1.1.	Resource Estimates and Timetables	
		4.1.2.	Hurricanes Lili and Ivan	
		4.1.3.	Louisiana's Artificial Reef Program	
		4.1.4.	Geological and Geophysical Activities	
		4.1.5.	Structure Removal Operations	
	4.2.		of Information on the Affected Environment	
		4.2.1.	Marine Mammals	
		4.2.2.	Sea Turtles	
		4.2.3.	Snowy Plover	
		4.2.4.	Gulf Sturgeon Critical Habitat Designation	
		4.2.5.	Archaeological Resources	
	4.3.	•	of Potential Cumulative Activities	
		4.3.1.	Liquefied Natural Gas Projects	
		4.3.2.	Sand Dredging Projects	
	4.4.	•	s from Alternative A—The Proposed Action	
		4.4.1.	Summary of Analysis Incorporated by Reference from the Multisale EIS	
			4.4.1.1. Impacts on Coastal Resources	
			4.4.1.2. Impacts on Offshore Environments	
		4.4.2.	Updated Impact Analysis for the Proposed Action	
			4.4.2.1. Marine Mammals	
			4.4.2.2. Sea Turtles	
			4.4.2.3. Snowy Plover	
			4.4.2.4. Gulf Sturgeon Critical Habitat Designation	
			4.4.2.5. Archaeological Resources	24

	4.5.		ive B—The Proposed Action Excluding the Blocks Near Biologically e Topographic Features	25
	4.6.		ive C—The Proposed Action Excluding the Unleased Blocks Within 15 Miles	23
	4.0.		aldwin County, Alabama, Coast	25
	4.7.		ive D—No Action	
	4.8.		tive Analysis	
	7.0.	4.8.1.	Marine Mammals	
		4.8.2.	Sea Turtles	
		4.8.3.	Snowy Plover	
		4.8.4.	Gulf Sturgeon Critical Habitat Designation	
		4.8.5.	Archaeological Resources	
		4.8.6.	Liquefied Natural Gas Projects	
		4.8.7.	Sand Dredging Projects	
		4.0.7.	Said Diedging Hojeets	27
5	CONS	ШТАТІ	ON AND COORDINATION	30
٥.	5.1.		for the Environmental Assessment for the Central Planning Area's Proposed	50
	5.1.		ale 198	30
	5.2.		ation and Coordination Calendar	
	5.2.	Consult	and Coordination Calcillati	Эт
6.	REFEI	RENCES		35
ΑF	PENDI		PROPOSED LEASE STIPULATIONS	
	Stipula	ation No.	1—Topographic Features	38
			2—Live Bottoms	
	Stipula	ation No.	3—Military Areas	39
			4—Blocks South of Baldwin County, Alabama	
			5—Law of the Sea Convention Royalty Payment	
			6—Protected Species	
			7—Limitation on Use of Seabed and Water Column in the Vicinity of the Approved Port Pelican Offshore Liquefied Natural Gas (LNG) Deepwater	
			Port Receiving Terminal, Vermillion Area, Blocks 139 and 140	
			8—Below Seabed Operations on Mississippi Canyon Block 920	
	Stipula	ation No.	9—Limitation on Use of Seabed and Water Column in the Vicinity of the Appro	
			Research Facility for Gas Hydrates, Mississippi Canyon, Block 118	46
ΑF	PENDI	XB.	NOTICES TO LESSEES AND OPERATORS (NOVEMBER 2002—	
			PRESENT)	47
ΛГ	PENDI	Y C	PUBLICATIONS OF THE ENVIRONMENTAL STUDIES PROGRAM,	
ДΓ	LENDI	AC.	GULF OF MEXICO OCS REGION (NOVEMBER 2002—PRESENT)	50

## **FIGURES**

		Page
Figure 1.	GOM OCS Planning Areas and Proposed CPA Lease Sale Area including CPA Offshore Subareas.	2
Figure 2.	Snowy Plover Habitat.	14
Figure 3.	Satellite Image of Coastal Louisiana Shoreline Showing (1) the Location of the Isles Dernieres Barrier Island Arc, (2) the Whiskey Island/New Cut Tidal Channel Locations for Beach Restoration Projects, and (3) the Proposed OCS Sand Borrow Polygons	17
Figure 4.	Probability of Oil Spills (≥1,000 bbl) Occurring and Contacting Within 10 Days Known Locations of Gulf Sturgeon as a Result of the Proposed Action	24
TABLES		Page
Table 1: Hu	rricane Ivan Preliminary Spill Estimates in Barrels of March 24, 2005	11
Table 2: Est	imated Abundance of Cetaceans in the Northern GOM Oceanic Waters	13
Table 3: LN	G Applications in the GOM	15

## **ABBREVIATIONS AND ACRONYMS**

5-Year Program	Outer Continental Shelf Oil and Gas Leasing Program	ft FWS	feet U.S. Fish and Wildlife
	2002-2007		Service
ac	acres	FY	Fiscal Year
ADCP	Acoustic Doppler Current	G&G	geological and geophysical
A DD	Profile	GBS	gravity-based structure
APD	Application for Permit to Drill	GOADS	Gulf-wide Offshore Activity Data System
bbl	barrel	GOM	Gulf of Mexico
BBO	billion barrels of oil	GOMR	Gulf of Mexico Region
BML	below mud line	ha	hecta acres
BO	Biological Opinion	$H_2S$	hydrogen sulfide
Btu	British thermal unit	ITS	Incidental Take Statement
Call	Call for Information and	kt	knots
CD	Nominations	LARI	Louisiana Artificial Reef
CD	Consistency Determination	T C A	Initiative
CEQ	Council on Environmental	LCA	Louisiana Coastal Area
CED	Quality	LDWF	Louisiana Department of
CFR	Code of Federal Regulations	TNG	Wildlife and Fisheries
CMRET	Center for Marine Resources	LNG	liquefied natural gas
	and Environmental	MARAD	Maritime Administration
COF	Technology	mi .2	miles
COE	United States Department of	$mi^2$	square miles
	the Army, Corps of	m NO CDA	meters
	Engineers (also known as USACE)	MMPA	Marine Mammal Protection Act of 1972
CPA	Central Planning Area	MMS	Minerals Management
CWPPRA	Coastal Wetlands Planning,		Service
	Protection, and Restoration	MODU	mobile offshore drilling unit
	Act	Multisale EIS	Gulf of Mexico OCS Oil and
CZM	Coastal Zone Management		Gas Lease Sales: 2003-
CZMA	Coastal Zone Management Act		2007; Central Planning Area Sales 185, 190, 194,
CZMP	Coastal Zone Management		198, and 201; Western
	Plan		Planning Area Sales 187,
DMS	Document Management		192, 196, and 200; Final
	System		Environmental Impact
DOCD	Development Operations		Statement; Volumes I and
	Coordination Document		II
DWPA	Deepwater Ports Act	NDBC	National Data Buoy Center
EA	Environmental Assessment	NEPA	National Environmental
EFH	essential fish habitat		Policy Act
EIS	Environmental Impact	NHPA	National Historic Preservation Act
EPA	Statement Fostern Planning Area	NMFS	National Marine Fisheries
ESA	Eastern Planning Area	IMMLS	
	Endangered Species Act of 1973		(also known as NOAA Fisheries)
EZZ	Exclusive Economic Zone	NOAA	National Oceanic and
FONSI	Finding of No Significant Impact		Atmospheric Administration
FONNSI	Finding of No New		<sup>1</sup> Millimstration
TOMINI	Significant Impact		

NOAA Fisheries	Department of Commerce agency also known as	SARS SBF	Special Artificial Reef Sites synthetic-based drilling fluids
	NMFS	Secretary	Secretary of the Interior
NOI	Notice of Intent to Prepare an	$SO_x$	sulphur oxide
	EIS	SWAMP	Sperm Whale Acoustic
$NO_x$	nitrogen oxide		Monitoring Program
NPDES	National Pollution Discharge	SWSS	Sperm Whale Seismic Survey
	Elimination System	TAOS	Technical Assessment and
NTL	Notice to Lessees and		Operation Support
	Operators	Tcf	trillion cubic feet
OCD	Offshore and Coastal	USACE, NOD	United States Department of
	Dispersion		the Army, Corps of
OCRM	Ocean and Coastal Resource		Engineers (also known as
	Management		COE), New Orleans
OCS	Outer Continental Shelf		District
OSRA	Oil-Spill Risk Analysis	USCG	United States Coast Guard
PEA	Programmatic Environmental Assessment	USDOC	United States Department of Commerce
PEIS	Programmatic EIS	USDOI	United States Department of
$PM_{2.5}$	particulate matter smaller		the Interior
	than 2.5 microns	USDOT	United States Department of
$PM_{10}$	particulate matter smaller		Transportation
	than 10 microns	USEPA	United States Environmental
PNOS	Proposed Notice of Sale		Protection Agency
PSD	Prevention of Significant	WPA	Western Planning Area
	Deterioration	$yd^3$	cubic yards
ROV	remotely operated vehicle		

#### 1. OBJECTIVES OF THE ENVIRONMENTAL ASSESSMENT

This environmental assessment (EA) addresses one proposed Federal action: oil and gas Lease Sale 198 in the proposed lease sale area of the Central Planning Area (CPA) of the Gulf of Mexico (GOM) Outer Continental Shelf (OCS) as scheduled in the *Outer Continental Shelf Oil and Gas Leasing Program* 2002-2007 (5-Year Program) (USDOI, MMS, 2002a). This EA incorporates by reference all of the relevant material in the multisale environmental impact statement (EIS) from which it tiers (*Gulf of Mexico OCS Oil and Gas Lease Sales: 2003-2007; Central Planning Area Sales 185, 190, 194, 198, and 201; Western Planning Area Sales 187, 192, 196, and 200; Final Environmental Impact Statement; Volumes I and II (multisale EIS) (USDOI, MMS, 2002b)). The EA has been prepared to aid in the determination of whether or not new available information indicates that the proposed lease sale would result in new significant impacts not addressed in the multisale EIS.* 

In preparation for this EA, the U.S. Department of the Interior (USDOI) Minerals Management Service (MMS) re-examined the potential environmental effects of the proposed action and the alternatives based on any new information regarding potential impacts and issues not available at the time MMS prepared the multisale EIS in November 2002. New information was reviewed to determine if any resources should be re-evaluated or if the new information would alter conclusions of the multisale EIS. It was determined that five resources (marine mammals, sea turtles, snowy plover, Gulf sturgeon, and archaeological resources) should be re-evaluated because of new information. The new information for these five resources is the mitigation measures for protected species, a revised oil-spill probability for the snowy plover, the designation of critical habitat for the Gulf sturgeon, and revision of the potential location of historic shipwrecks in deepwater. The potential impacts of Hurricanes Katrina, in August 2005, and Rita, in September 2005, are not addressed in this EA; they will be analyzed and incorporated into subsequent lease sale EA's as information and data permit.

Federal regulations allow for an agency to analyze related or similar proposals in one EIS (40 CFR 1502.4). Since CPA Lease Sales 185, 190, 194, 198, and 201 and their projected activities are very similar, if not almost identical, MMS prepared a single EIS for the five lease sales. The multisale approach focuses the National Environmental Policy Act (NEPA) EIS process on the differences between the proposed lease sales and new information and issues. Although the multisale EIS addressed five proposed CPA lease sale actions, the Secretary of the Interior (Secretary) makes a separate decision for each lease sale.

The multisale EIS can be obtained from the Minerals Management Service, Minerals Management Service, Headquarters Office, Attention: Environmental Division, Environmental Assessment Branch (MS 4042), Parkway Atrium Building, 381 Elden Street, Herndon, Virginia 20170-4817 or viewed on the MMS website at <a href="http://www.gomr.mms.gov">http://www.gomr.mms.gov</a>. A list of libraries that have copies of the multisale EIS and their locations is also available on the MMS Internet website.

#### 2. PURPOSE OF AND NEED FOR THE PROPOSED ACTION

#### **Purpose of the Proposed Action**

The purpose of this proposed action (CPA Lease Sale 198) is to offer for lease all unleased blocks in the proposed lease sale area (**Figure 1**) that may contain economically recoverable oil and natural gas resources. The proposed lease sale would provide qualified bidders the opportunity to bid upon and lease acreage in the proposed lease sale area in order to explore, develop, and produce oil and natural gas.

#### **Need for the Proposed Action**

The GOM constitutes one of the world's major oil- and gas-producing areas and has proved to be a steady and reliable source of crude oil and natural gas for more than 50 years. Oil from the GOM would help reduce the Nation's need for oil imports and reduce the environmental risks associated with oil tankering. Natural gas is generally considered to be an environmentally preferable alternative to oil in terms of both production and consumption.

#### 3. ALTERNATIVES INCLUDING THE PROPOSED ACTION

#### 3.1. ALTERNATIVE A—PROPOSED ACTION

Alternative A—The Proposed Action: Under proposed CPA Lease Sale 198, MMS would offer for lease all unleased blocks within the CPA for oil and natural gas operations, with the following exceptions: Lund South (Area NG16-07) Blocks 172, 173, 213-217, 252-261, 296-305, and 349; Amery Terrace (Area NG15-09) Blocks 280, 281, 318-320, and 355-359; and portions of Amery Terrace (Area NG15-09) Blocks 235-238, 273-279, and 309-359, which are deferred from the proposed action under the "Treaty Between the Government of the United States of America and the Government of the United Mexican States on the Delimitation Of The Continental Shelf in the Western Gulf of Mexico Beyond 200 Nautical Miles."

In the multisale EIS, a proposed action is presented as a set of ranges for resource estimates, projected exploration and development activities, and impact-producing factors. All of the proposed CPA lease sales analyzed in the multisale EIS are expected to be within the scenario ranges presented for a typical CPA lease sale; therefore, a proposed action is representative of each proposed lease sale. The CPA encompasses about 47.8 million acres (ac) in water depths ranging from 4 to 3,400 meters (m) (**Figure 1**). The estimated amount of resources projected to be developed as a result of proposed CPA Lease Sale 198 is 0.276-0.654 billion barrels of oil (BBO) and 1.590-3.300 trillion cubic feet (Tcf) of natural gas.

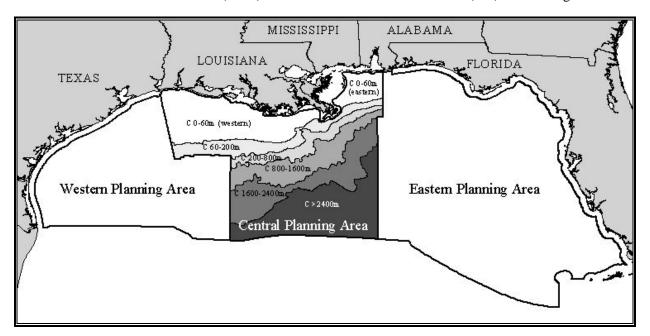


Figure 1. GOM OCS Planning Areas and Proposed CPA Lease Sale Area including CPA Offshore Subareas.

#### 3.2. ALTERNATIVES TO THE PROPOSED ACTION

Alternative B—The Proposed Action Excluding the Unleased Blocks Near Biologically Sensitive Topographic Features: This alternative would offer for lease all unleased blocks in the CPA, as described for the proposed action, with the exception of any unleased blocks within the 167 blocks subject to the Topographic Features Stipulation.

Alternative C—The Proposed Action Excluding the Unleased Blocks Within 15 Miles of the Baldwin County, Alabama, Coast: This alternative would offer for lease all unleased blocks in the CPA, as described for the proposed action, with the exception of any unleased blocks within 15 miles (mi) of the Baldwin County, Alabama, coast.

Alternative D—No Action: This alternative is equivalent to the cancellation of proposed CPA Lease Sale 198. The opportunity for development of the estimated 0.276-0.654 BBO oil and 1.590-3.300 Tcf of

natural gas resources that could have resulted from the proposed action would be precluded or postponed. Any potential environmental impacts resulting from the proposed action would not occur or would be postponed.

#### 3.3. MITIGATION MEASURES

The proposed action and all subsequent activities resulting from it are subject to the existing regulations and proposed lease stipulations designed to reduce environmental risks. Lease stipulations are legally binding restrictions and operating requirements that, if adopted, become part of lease contracts. Nine stipulations are proposed to be applied to leases resulting from CPA Lease Sale 198:

Stipulation No. 1 - Topographic Features

Stipulation No. 2 - Live Bottoms

Stipulation No. 3 - Military Areas

Stipulation No. 4 - Blocks South of Baldwin County, Alabama

Stipulation No. 5 - Law of the Sea Convention Royalty Payment

Stipulation No. 6 - Protected Species

Stipulation No. 7 - Limitation on Use of Seabed and Water Column in the Vicinity of the Approved Port Pelican Offshore Liquefied Natural Gas (LNG) Deepwater Port Receiving Terminal, Vermilion Area, Blocks 139 and 140

Stipulation No. 8 - Below Seabed Operations on Mississippi Canyon Block 920

Stipulation No. 9 - Limitation on Use of Seabed and Water Column in the Vicinity of the Approved Research Facility for Gas Hydrates, Mississippi Canyon, Block 118

Five of the stipulations (Topographic Features; Live Bottoms; Military Areas; Blocks South of Baldwin County, Alabama; and Law of the Sea Convention Royalty Payment) are included in the multisale EIS. **Chapter 2.3.1.3.** of the multisale EIS discusses the effectiveness of these stipulations.

Following the completion of the multisale EIS, the Protected Species Stipulation was developed in consultation with the National Oceanic and Atmospheric Administration (NOAA) and the U.S. Fish and Wildlife Service (FWS). Its requirements, which are described in **Chapter 3.3.1.**, were adopted for CPA Lease Sales 185, 190, and 194 and are proposed for CPA Lease Sale 198. Each of the nine lease stipulations proposed for CPA Lease Sale 198 are presented in **Appendix A**.

The MMS has also issued 46 Notices to Lessees and Operators (NTL) since the completion of the multisale EIS in order to

- clarify, describe, or interpret regulation or OCS standards;
- provide guidelines on the implementation of a special lease stipulation or regional requirement;
- provide a better understanding of the scope and meaning of a regulation by explaining MMS interpretation of a requirement; or
- transmit administrative information.

A list of the current new NTL's can be found in **Appendix B**, while the actual NTL's are on the MMS Internet website at <a href="www.gomr.mms.gov/homepg/regulate/regs/ntls/ntl\_lst.html">www.gomr.mms.gov/homepg/regulate/regs/ntls/ntl\_lst.html</a>. The requirements addressed in these NTL's apply to all existing and future oil and natural gas operations on the GOM OCS. Twelve of the new NTL's are discussed in **Chapter 3.3.2**.:

- Vessel Strike Avoidance and Injured/Dead Protected Species Reporting (NTL 2003-G10);
- Marine Trash and Debris Awareness and Elimination (NTL 2003-G11);
- Implementation of Seismic Survey Mitigation Measures and Protected Species Observer Program (NTL 2004-G01);

- Biologically Sensitive Areas of the Gulf of Mexico (NTL 2004-G05);
- Structure-Removal Operations (NTL 2004-G06);
- Production Activities Information Collection and Reporting for Calculations of Air Emissions in the Western Gulf of Mexico (NTL 2004-G17);
- Damage Caused by Hurricane Ivan (Parts 1-3) NTL 2004-G18, G19, and G20);
- Deepwater Ocean Current Monitoring on Floating Facilities (NTL 2005-G05);
- Archaeology Resource and Survey Reports (NTL 2005-G07); and
- Revisions to the List of OCS Lease Blocks Requiring Archaeological Resource Surveys and Reports (NTL 2005-G10).

#### 3.3.1. Protected Species Stipulation

The Protected Species Stipulation is designed to minimize or avoid potential adverse impacts to federally protected species (e.g., sea turtles, marine mammals, and other listed species). To reduce the potential taking of federally protected species

- (1) The MMS conditions all permits issued to lessees and their operators to require them to collect and remove flotsam resulting from activities related to exploration, development, and production of this lease.
- (2) The MMS conditions all permits issued to lessees and their operators to require them to post signs in prominent places on all vessels and platforms used as a result of activities related to exploration, development, and production of this lease detailing the reasons (legal and ecological) why the release of debris must be eliminated.
- (3) The MMS requires that vessel operators and crews watch for marine mammals and sea turtles, reduce vessel speed to 10 knots (kt) or less when assemblages of cetaceans are observed, and maintain a distance of 90 m or greater from whales and a distance of 45 m or greater from small cetaceans and sea turtles.
- (4) The MMS requires that all seismic surveys employ mandatory mitigation measures including the use of a 500-m "exclusion zone" based upon the appropriate water depth, ramp-up and shut-down procedures, visual monitoring, and reporting. Seismic operations must immediately cease when whales are detected within the 500-m exclusion zone. Ramp-up procedures and seismic surveys may be initiated only during daylight unless alternate monitoring methods approved by MMS are used.
- (5) The MMS requires lessees and operators to instruct offshore personnel to immediately report all sightings and locations of injured or dead protected species (marine mammals and sea turtles) to the appropriate stranding network. If oil and gas industry activity is responsible for the injured or dead animals (e.g., because of a vessel strike), the responsible parties should remain available to assist the stranding network. If the injury or death is caused by a vessel collision, the responsible party must notify MMS within 24 hours of the strike.
- (6) The MMS requires oil-spill contingency planning to identify important habitats, including designated critical habitat, used by listed species (e.g., sea turtle nesting beaches, and piping plover critical habitat) and will require the strategic placement of spill cleanup equipment to be used only by personnel trained in less intrusive cleanup techniques on beach and bay shores.

The analyses of potential proposed action impacts to marine mammals, sea turtles, snowy plover, Gulf sturgeon, and archaeological resources are presented in **Chapter 4.4.2.** of this EA.

#### 3.3.2. Notices to Lessees and Operators

#### Vessel Strike Avoidance and Injured/Dead Protected Species Reporting (NTL 2003-G10)

The Vessel Strike Avoidance and Injured/Dead Protected Species Reporting NTL (NTL 2003-G10) provides the following guidelines to minimize the risk of vessel strikes to protected species and report observations of injured or dead protected species.

#### **Protected Species Identification Training**

Vessel crews are to use a GOM reference guide to identify marine mammals and sea turtles.

#### Vessel Strike Avoidance

The following guidelines are included:

- (1) Vessel operators and crews should maintain a vigilant watch for marine mammals and sea turtles and slow down or stop their vessels to avoid striking protected species.
- (2) When a whale is sighted, a distance of 90 m or greater from the whale should be maintained.
- (3) When sea turtles or small cetaceans are sighted, there should be an attempt to maintain a distance of 45 m or greater whenever possible.
- (4) When cetaceans are sighted while a vessel is underway, there should be an attempt to remain parallel to the animals' course. Excessive speed or abrupt changes in direction until the cetaceans have left the area should be avoided.
- (5) Vessel speed should be reduced to 10 kt or less when pods or large assemblages of cetaceans are observed near an underway vessel. Cetaceans at the surface may indicate the presence of submerged animals near the vessel.
- (6) Whales may surface in unpredictable locations or approach slowly moving vessels. When animals are sighted in the vessel's path or in close proximity to a moving vessel, speed should be reduced and the engine shifted to neutral. Engines should not be engaged until the animals are clear of the area.

#### Injured/Dead Protected Species Reporting

Vessel crews must report sightings of any injured or dead protected species (marine mammals and sea turtles) immediately to the Marine Mammal and Sea Turtle Stranding Hotline or the Marine Mammal Stranding Network. If oil and gas industry activity is responsible for the injury or death of a protected species, MMS must be notified within 24 hours and the responsible parties should remain available to assist the respective salvage and stranding network as needed.

#### Marine Trash and Debris Awareness and Elimination (NTL 2003-G11)

The Marine Trash and Debris Awareness and Elimination NTL (NTL 2003-G11) provides guidance to reduce the accidental introduction of marine trash and debris into the GOM. This NTL requires the placement of marine debris elimination placards, with specified language, in prominent places on all fixed and floating production facilities that have sleeping or food preparation capabilities, and on all mobile drilling units engaged in oil and gas operations in the GOM OCS. This NTL also requires annual marine debris awareness training for all offshore employees and contractors actively engaged in offshore operations. This training includes viewing a training video or slide show and receiving an explanation from the company's management that emphasizes their commitment to achieve the objectives of the trash and debris containment requirement. This NTL describes certification guidelines including the preparation of an annual report to MMS from a company official that describes the marine trash and debris awareness training process and certifies that the training process has been followed for the previous calendar year.

# Implementation of Seismic Survey Mitigation Measures and Protected Species Observer Program (NTL 2004-G01)

The MMS superseded NTL 2003-G08, Implementation of Seismic Survey Mitigation Measures and Protected Species Observer Program, with NTL 2004-G01. The new NTL, which expands application of the seismic survey mitigation measures to include additional marine mammal species, became effective March 1, 2004.

The Implementation of Seismic Survey Mitigation Measures and Protected Species Observer Program NTL (NTL 2004-G01) details information on ramp-up procedures, observation methods, and reporting requirements to be followed by the seismic industry during certain geological and geophysical (G&G) survey operations. The conditions prescribed under this NTL aid in reducing the chance of harassment to nearby marine mammals and sea turtles. The report data received from the companies will be used to monitor the effectiveness of current mitigation measures.

For all seismic operations in water depths >200 m in the CPA and Western Planning Area (WPA), and all water-depths in the Eastern Planning Area (EPA), this NTL requires the use of soft start or rampup and visual observers as required in the previous NTL's. This NTL includes requirements for

- (1) seismic vessels to have at least two visual observers on watch during all daylight hours when geophysical operations are being conducted;
- (2) visual observers to have completed a training course;
- (3) no additional duties to be assigned to visual observers during their watch;
- (4) limiting watch and duty hours for observers;
- (5) elements that must be included in the training course;
- (6) methods to be employed for visual observations;
- (7) "all clear" prior to ramp-up;
- (8) shutdown of seismic airguns when whales are within 500 m of the center of the airgun array;
- (9) re-start of survey after shutdown; and
- (10) reporting required information, including types of reports and submission of reports to MMS.

This NTL also contains special provisions for borehole, or vertical seismic profiling, operations and a special mitigation exception for seismic vessels that employ experimental passive acoustic monitoring.

#### Biologically Sensitive Areas of the Gulf of Mexico (NTL 2004-G05)

The Live Bottom (Pinnacle Trend) Stipulation and Topographic Features Stipulation are now embodied in the more comprehensive NTL 2004-G05, Biologically Sensitive Areas of the Gulf of Mexico. In addition to existing stipulated areas for biological features, a new category of protected area has been established under NTL 2004-G05 termed "Potentially Sensitive Biological Features." These are hard-bottom features not protected by a biological lease stipulation that are of moderate to high relief (about 8 ft or higher), provide surface area for the growth of sessile invertebrates, and can attract large numbers of fish. These features would be located outside any "No Activity Zone" of any of the named topographic features (banks) or the 70 live-bottom (pinnacle trend) stipulated blocks.

#### **Structure-Removal Operations (NTL 2004-G06)**

The Structure Removal Operations NTL (NTL 2004-G06) provides lessees with updated information on Endangered Species Act (ESA) consultations and the monitoring and reporting requirements to be followed by the operators and severance subcontractors during decommissioning operations. This NTL also addresses MMS's position on decommissionings using explosive-severance tools in light of the recent expiration of Marine Mammal Protection Act (MMPA) take-regulations (50 CFR 216.141-147).

As detailed in the NTL, MMS currently permits decommissioning operations conditional on two Biological Opinions (BO) from NOAA Fisheries subsequent to consultations conducted under Section 7

of the ESA. Issued in July 1988, the "generic" consultation BO and its Incidental Take Statement (ITS) identifies the terms and conditions of operation for explosive-severing activities using charges that range from >5 to 50 lb (<a href="http://www.gomr.mms.gov/homepg/regulate/environ/generic-consultation.pdf">http://www.gomr.mms.gov/homepg/regulate/environ/generic-consultation.pdf</a>). In October 2003, NOAA Fisheries issued a second BO, the "de minimus" BO, that lists minimization measures that apply to explosive-severing charges <0-5 lb (<a href="http://www.gomr.mms.gov/homepg/regulate/environ/de-minimus-consultation.pdf">http://www.gomr.mms.gov/homepg/regulate/environ/de-minimus-consultation.pdf</a>). Both BO's define specific operational criteria that explosive-severing activities must follow. These criteria include

- (1) the use of high-velocity explosives (i.e., detonation rates >7,600 m per second);
- (2) a maximum of eight individual blasts per group of detonations;
- (3) blast staggering at an interval of 0.9 seconds (900 milliseconds);
- (4) charge placement no less than 15 ft below the mudline (BML); and
- (5) maximum charge sizes of either 5 lb (for the "de minimus" consultation) or 50 lb (for the "generic" consultation).

This NTL contains special provisions to lessees applying for permits on decommissioning operations suggesting activities that do not fall within the above-listed criteria. Discussion is also made on the specific penalties prescribed under the ESA and MMPA when an unauthorized take (i.e., harassment, harm, injury, or mortality) of a marine mammal or sea turtle occurs. Ultimately, the conditions described under and referenced within this NTL aid in reducing the chance of harassment or injury to marine mammals and sea turtles in the vicinity of removal activities.

## Production Activities Information Collection and Reporting for Calculations of Air Emissions in the Western Gulf of Mexico (NTL 2004-G17)

The United States Environmental Protection Agency (USEPA) has promulgated more stringent National Ambient Air Quality Standards for ozone and particulate matter (PM<sub>2.5</sub>). The USEPA has also proposed new regional haze regulations to improve visibility. All these regulations require state agencies to perform ozone and regional haze modeling for use in their State Implementation Plans. Emission inventories must be generated in order to conduct this air quality modeling. Under NTL 2004-G17, MMS will be able to provide States with operator activity data for their emission inventories. The MMS has directed lessees and operators of each affected OCS lease in the GOM to collect and report facility, equipment, fuel usage, and other activity information during the period January 1, 2005, to December 31, 2005. Affected leases include all leases in the WPA and CPA, and those in the EPA west of 87.5 degrees longitude. The information generated will be used to evaluate cumulative air quality impacts. While this NTL does not cover leases from proposed Lease Sale 198, inventories will be repeated for specific future years, which may include facilities arising from proposed Lease Sale 198.

# Damage Caused by Hurricane Ivan (NTL 2004-G18); Damage Caused by Hurricane Ivan (Part 2) (NTL 2004-G19); and Damage Caused by Hurricane Ivan (Part 3) (NTL 2004-G20)

The MMS works to reduce potential hurricane associated risks to workers, structures, and the environment. When a hurricane threatens offshore activities, NTL 2004-G14 (Hurricane and Tropical Storm Evacuation and Production Curtailment Statistics), and its earlier versions, require operators to notify MMS of employee evacuations, production curtailment, and resumption. This information is shared with the United States Coast Guard (USCG) who would respond to any rescue calls or oil spills. In advance of Hurricane Ivan (September 16, 2004), operators reported to MMS that 575 platforms (75 percent of manned platforms in the GOM) and 69 operating rigs (59 percent% of operating rigs in the GOM) had been evacuated prior to the arrival of the hurricane. The storm track of Hurricane Ivan passed through many MMS leases before making landfall at Gulf Shores, Alabama. Three NTL's were issued to ensure that structures and pipelines remained safe and retained integrity and that pollution was minimized following the hurricane; NTL's 2004-G19 and G-20 expired in April 2005, while NTL 2004-G18 expired in June 2005.

The NTL 2004-G18 specified three levels of inspection for platforms and structures. Operators must perform a Level I survey (above-water visual inspection) on those platforms that were exposed to hurricane force winds (74 mph or greater). A Level II survey (general underwater visual inspection by divers or a remotely operated vehicle (ROV)) must be performed if the platform is located within 35 mi of the hurricane's eye center storm track or when the Level I survey indicates that underwater damage may have occurred. When a Level II survey detected significant structural damage, a Level III survey (underwater visual inspection of areas of known or suspected damage) must be performed. For those platforms where the inspection indicated damage, restrictions on activities were listed. This same NTL also specified inspections of above-water risers and underwater tie-ins, risers, catenary risers, and a plan of corrective action for OCS pipelines. The NTL included maps to illustrate the required level of inspection by location relative to the hurricane track.

Because of the extensive pipeline damage discovered, MMS prepared a second NTL (2004-G20) to further detail the necessary pipeline inspections according to water depth. The third NTL (2004-G19) described how inspections and findings should be reported to MMS.

#### **Deepwater Ocean Current Monitoring on Floating Facilities (NTL 2005-G05)**

Recently a limited number of high-speed, ocean water current events, at times approaching 2 kt, were observed at depths exceeding 1,500 m in the northern GOM (Hamilton et al., 2003; USDOI, MMS 2002c and 2003a). Similar high-speed current events have been identified in ongoing MMS current measurement studies in the north-central GOM. In addition, high-speed current events do not appear to be an isolated or exceptionally unusual occurrence in the northern GOM. Mega-furrows on the seafloor have been discovered in the northern GOM, apparently because of the erosional effects of high-speed currents. Further, several deepwater oil and gas operators also have observed very high-speed midwater jets exceeding 150 cm per second over the upper continental slope. Causes of these jet events remain uncertain until further data is collected (Dimarco et al., 2004).

Ocean current speeds used by industry in the design, operation, and function of mobile offshore drilling units (MODU's), floating production platforms, and their ancillary equipment (i.e., drilling and production risers, tendons, and mooring systems) may be underestimated. At some locations in the GOM, 10-year Loop Current events have been exceeded and, in certain instances, deeper ocean currents were not empirically measured or underestimated current speeds were considered in designs. Recent incidents have demonstrated to the MMS GOM Region a need for more site-specific data for use in hindcasting and forecasting ocean currents that may affect structural design, fatigue criteria, or daily operations.

The MMS has issued a new NTL, Deepwater Ocean Current Monitoring on Floating Facilities, relevant to these concerns; it became effective April 30, 2005. The new NTL establishes and implements the following program to monitor ocean currents and share the data for all floating MODU's and production facilities operating or installed in waters depths >400 m (1,312 ft). While the core of this program follows, the NTL should be consulted for further details on data collection, processing, recording, and reporting.

#### Floating MODU's

- (1) Floating MODU's will continuously monitor and gather ocean current data on a real-time basis from near the ocean surface (~30 m (100 ft)) to ~1,000 m (3,280 ft) using an Acoustic Doppler Current Profile (ADCP) current monitoring system or comparable equipment, mounted as near to the ocean surface as practicable.
- (2) In water depths >1,100 m (3,608 ft), an additional current meter, preferably an upward looking ADCP, must be installed near the ocean bottom (~100 m (328 ft) from the seafloor).
- (3) During drilling operations, if currents are measured with speeds >0.75 kt at the maximum range of the ADCP (or comparable equipment) for more than 24 hours, all current data below the maximum range of the ADCP will be monitored and gathered while normal ROV operations or inspections are conducted.
- (4) During rig moves or non-stationary operations such as drifting, data will not be reported and NOAA's National Data Buoy Center (NDBC) will be notified.

Data collected by floating MODU's under this program must be recorded and reported to the publicly available NDBC Internet website. Details of requirements for data collection, recording, processing, and reporting are available in the NTL.

#### Planned Floating Production Facilities

Prior to installing a floating production facility, at least one year of site-specific current data at the planned floating production facility location must be collected. A full water-column mooring may be deployed to collect current data from near the ocean surface (~30 m (100 ft)) to near the ocean bottom (~100 m (328 ft) from the seafloor). The moorings should include point current meters spaced no more than 500 m (1,640 ft) apart, an ADCP array, or some combination of point current meters and ADCP's. The NTL describes details of requirements for data collection, processing, recording, and reporting to the publicly available NDBC Internet website. Data collected during the drilling phase may be used as part of the one year of site-specific current data. A full year of data is not required prior to initiating design; see the NTL for further information. The MMS Gulf of Mexico Region (GOMR) does not generally intend that current monitoring impede the installation of new facilities.

#### **Existing Floating Production Facilities**

- (1) An ADCP current monitoring system or comparable equipment must be used to continuously monitor and gather ocean current data on a real-time basis from near the surface (~30 m (100 ft)) to ~1,000 m (3,280 ft) for existing floating production facilities. The ADCP (or comparable equipment) must be mounted as near to the ocean surface as possible. Details of requirements for data collection, processing, recording, and reporting to the publicly available NDBC Internet website are discussed in the NTL.
- (2) For floating production facilities located in water depths >1,100 m (3,608 ft) install an additional current meter, preferably an upward looking ADCP, to continuously monitor and record speed and direction of the near-bottom current (~100 m (328 ft) from the seafloor). Once every 6 months and whenever a near-bottom current event >1 kt is presumed to have occurred, the data must be retrieved and examined. Whenever average currents >1 kt are measured for more than 24 hours by any component, the MMS GOM Region Technical Assessment and Operation Support (TAOS) Section must be immediately notified and a full water-column mooring must be installed that contains point current meters spaced no more than 500 m (1,640 ft) apart, an ADCP array, or some combination of point current meters and ADCP's. Details of requirements for data collection, processing, recording, and reporting to the publicly available NDBC Internet website are discussed in the NTL.

Suggested methods for data time averaging and the reporting of additional data that is not required are specified in the NTL. The NTL also lists exclusions from the above requirements, operational and general concerns, discussion of the Application for Permit to Drill (APD), and other details related to data collection, processing, recording, and reporting.

#### **Archaeological Resource Surveys and Reports (NTL 2005-G07)**

Section 106 of the National Historic Preservation Act of 1966 (NHPA) (16 U.S.C. 470(f)) requires that MMS take into account the effect of a proposed project on any historic property (i.e., archaeological resource) and affords the Advisory Council on Historic Preservation an opportunity to comment. Based on data from a recently completed study to revise and refine the predictive model for historic shipwrecks in the GOM and because recent discoveries of significant historic shipwrecks in the deepwater portion of the GOM along the approach to the Mississippi River, the guidelines for conducting archaeological surveys and preparing assessments of data collected during these surveys were recently revised.

This revised NTL provides guidance on MMS regulations regarding archaeological surveys, assessments, and discoveries. It clarifies when discoveries must be reported to MMS, reminds operators of their responsibility for conducting discovery investigations and assessments, and identifies penalties

that could be assessed for non-compliance. It also announces changes to deepwater survey requirements by increasing the number of archaeologically sensitive OCS blocks in the deepwater approach to the Mississippi River.

## Revisions to the List of OCS Lease Blocks Requiring Archaeological Resource Surveys and Reports (NTL 2005-G10)

The NTL 2005-G10 lists additional OCS blocks that require archaeological resource surveys and reports for submittal to MMS and the required survey line-spacing for each block. These new requirements are based on a recent MMS study (Pearson et al., 2003) and industry-related activity. Pearson et al. (2003) estimate that there are more than 2,100 historic shipwrecks in the Federal part of the GOM. Further, the approach to the Port of New Orleans, Louisiana, is among the areas with a high concentration of reported shipwrecks. Twelve historic wrecks have been located within the deepwater approaches to the Mississippi River, including the Mississippi Canyon, Viosca Knoll, Ewing Bank, and Green Canyon areas, as a result of industry-related activity, primarily pipeline surveys. The discovery of these historic wrecks indicates that these areas have a high probability for occurrence of historic shipwrecks.

The full list of OCS blocks requiring archaeological resource surveys and reports, including the blocks identified in NTL 2005-G10, is published on the MMS web site.

#### 4. IMPACT ANALYSIS

# 4.1. UPDATE OF PROJECTIONS OF POTENTIAL ACTIVITY FROM THE PROPOSED ACTION

#### 4.1.1. Resource Estimates and Timetables

The multisale EIS discusses projections for activities associated with a typical proposed CPA lease sale. The estimated amounts of resources projected to be leased, discovered, developed, and produced as a result of proposed CPA Lease Sale 198 are 0.276-0.654 BBO and 1.590-3.300 Tcf of natural gas. The oil and gas resource projections and associated activities used in the multisale EIS are based on the 2000 Assessment of Conventionally Recoverable Hydrocarbon Resources of the Gulf of Mexico and Atlantic Outer Continental Shelf as of January 1, 1999 (Lore et al., 2001). The MMS is currently in the process of updating the 2000 National Resource Assessment and has recently revised the deep gas resource estimate on the shelf. This revision is based on knowledge gained from recent deep drilling activity in this area, prompting the addition of a new "Deep Shelf Mesozoic" play to the assessment. Although MMS anticipates a significant increase in total undiscovered conventionally recoverable deep gas resources on the shelf as reported, a significant portion of these newly assessed deep gas resources are either currently under lease or are uneconomic at this time. The MMS GOM Region's Office of Resource Evaluation reviewed the oil and natural gas resource projections and associated activities for CPA Lease Sale 198 and confirmed that they are still valid; they are therefore incorporated by reference.

#### 4.1.2. Hurricanes Lili and Ivan

As discussed in **Chapter 1.5.** of the multisale EIS, criteria, models, and procedures for shutdown operations and the orderly evacuation of personnel prior to a pending hurricane have been in place on the GOM OCS for more than 30 years. Operating experience from extensive drilling activities and the presence of more than 4,000 platforms during the 30-plus years of the GOM OCS Program has proven the effectiveness and safety of securing wells and evacuating a facility in advance of severe weather conditions. This was evident in early October 2002 when Hurricane Lili, a Category 4 hurricane, passed near 800 OCS structures in the GOM. Of 800 structures, 6 were seriously damaged. All six were more than 20 years old. Of the 99 drilling rigs in the GOM at that time, 4 sustained substantial damage. About 25,000 offshore workers were safely evacuated (USDOI, MMS, 2002c).

Nine pollution events occurred as a result of Hurricane Lili. The only significant incident was a 350-barrel (bbl) oil spill at Ship Shoal Block 119. The other eight pollution events ranged from 0.14 gal to 3 bbl. In August 2003, MMS published a report that recorded the transport and fate of oil spilled at Ship

Shoal Block 119 during Hurricane Lili (USDOI, MMS, 2003a). The report states that the lessee mounted an appropriate response and the response was complicated by hurricane-related onshore conditions. Approximately 145 bbl of oil were recovered and 205 bbl of oil dissipated. No shoreline or wildlife impacts were reported. No birds were fouled. The unrecovered oil was removed from the surface of the water by natural weathering processes including evaporation, dissolution in the water, adsorption to particulate material, and biodegradation. The lessee, Murphy Exploration and Production Company, the U.S. Coast Guard, the Louisiana Oil Spill Coordinator's Office, oil-spill-response organizations, and MMS have discussed the response (Bedell, 2004).

During September 15-16, 2004, Hurricane Ivan traveled across the Shelf and through the waters of the Mississippi River Delta as a Category 4 hurricane prior to landfall in Gulf Shores, Alabama. This area is the most susceptible to underwater mudslides in the GOM. The MMS estimates that 150 platforms and 10,000 mi of pipeline were in the direct path of Hurricane Ivan. Seven platforms were destroyed and 24 others had major damage. More than 10 percent of GOM production was interrupted for at least four months due to pipeline and platform damages.

The MMS and other agencies continue to collect and analyze data to determine the impacts of Hurricane Ivan. The MMS website (<a href="http://www.mms.gov/incidents/SigPoll2004.htm">http://www.mms.gov/incidents/SigPoll2004.htm</a>) provides a summary of the OCS incidents in which greater than 50 bbl of crude oil, refined oil, and chemicals were released. On the OCS, 11 incidents in which greater than 50 bbl of crude oil was lost as a result of Hurricane Ivan are reported. Several losses also occurred onshore and in the territorial waters. The preliminary estimated total volume of oil released as a result of Hurricane Ivan is presented in **Table 1**; oil remains trapped in a buried pipeline that is scheduled to be recovered during the Summer of 2005.

Location	Crude	Condensate	Diesel	Other Petroleum	Total Petroleum	Chemicals	Total Spillage	Total	Platform	Pipeline
OCS	4,178	50	306	108	4,642	199	4,841	9,682	1,272.00	3,569.00
State Waters	10,965				10,965		10,965	21,930		10,965.00
Total	15,143	50	306	108	15,607	199	15,806	31,612	1,272.00	14,534.00

Table 1: Hurricane Ivan Preliminary Spill Estimates in Barrels of March 24, 2005

Notes: The information presented is based on the best available information at this time. Some large spills are estimated based on worst case estimates for pipeline segments buried in mud. Operators may revise estimates downward after the pipeline repairs are performed.

The MMS has awarded six studies to analyze and assess the damage to structures and pipelines from Hurricane Ivan and to determine the effectives of current design standards and pollution-prevention systems. These studies include the assessment of essential fastenings and moorings for structures and the mapping of mudslide susceptibility. An interagency agreement between MMS and the Naval Research Laboratory to examine a water current dataset obtained in the northeastern GOM during Hurricane Ivan has also been established.

#### 4.1.3. Louisiana's Artificial Reef Program

Louisiana passed legislation in 2002 requiring that the Louisiana Artificial Reef Program be reviewed and recommendations be made to improve and revise the program where necessary. Public hearings were held in March and April 2003 for offshore shrimpers to identify areas where artificial reefs would not interfere with shrimping. The 2003 public hearings, held across the state by the Louisiana Department of Wildlife and Fisheries (LDWF), were reported to be poorly attended.

In response to the State legislation, the LDWF reconvened a Louisiana Artificial Reef Initiative (LARI) committee to review, discuss, and provide recommendations to the Louisiana Artificial Reef Council in an effort to update the LDWF Artificial Reef Program. Four recommendations to the Council were made by the LARI committee:

- (1) establish deepwater (>400 ft) artificial reef sites;
- (2) reconfigure the existing nine artificial reef planning areas;
- (3) establish a committee to evaluate the Special Artificial Reef Sites (SARS) Amendment 2; and
- (4) establish an inshore (shore to 100 ft) artificial reef working group.

The Artificial Reef Council approved deepwater reef sites and an inshore reef working group. The Council deferred the LARI committee's recommendation to reconfigure the existing reef planning areas to create smaller planning areas, which would target areas of higher density of platforms. No action was taken by the Council on the LARI committee's recommendation to establish a committee comprised of representatives of the shrimping industry, oil and gas industry, MMS, biologists, and various other user groups for evaluation of the permitting of SARS.

#### 4.1.4. Geological and Geophysical Activities

Geological and geophysical activities are performed to obtain information on surface and near-surface geology and on subsurface geologic formations. The MMS has completed a programmatic EA (PEA) on G&G activities in the GOM (USDOI, MMS, 2004a). The activities analyzed in the PEA include seismic surveys, deep-tow side-scan surveys, electromagnetic surveys, geological and geochemical sampling, and remote-sensing surveys. The impact-producing factors considered in the PEA include seismic survey noise, vessel and aircraft noise, seafloor disturbance, and space-use conflicts with seismic arrays. The notice of availability of the PEA was published in the *Federal Register* on July 30, 2004. The results of the analyses in the PEA are that G&G activities are not expected to result in significant adverse impacts to any of the potentially affected resources. The EA resulted in a Finding of No Significant Impact (FONSI).

#### 4.1.5. Structure Removal Operations

The MMS has prepared a PEA (USDOI, MMS, 2005a) that assesses the potential impacts of decommissioning activities related to the severing and removal of seafloor obstructions and facilities (e.g., wellheads, caissons, casing strings, platforms, mooring devices, etc.) and subsequent salvage operations on the GOM. The PEA and its associated FONSI were published in March 2005; MMS received seven comments. The PEA is an important step in the decision process for future permitting for the removal of offshore structures and for further consultation and coordination with other Federal agencies. Information from the PEA was used to prepare a petition/request for rulemaking by the National Marine Fisheries Service (NMFS) for incidental take regulations under Subpart I of the MMPA. The MMS has also requested initiation of a new formal consultation for explosive-severance activities under Section 7 of the ESA using information from the PEA. Topics of primary concern addressed in the PEA include pre-severance operations, severance technologies, industry needs related to water depth and location, and the potential impacts of decommissioning operations on the marine environment.

#### 4.2. UPDATE OF INFORMATION ON THE AFFECTED ENVIRONMENT

Chapter 3 and Appendix 9 of the multisale EIS provide a complete description as of 2002 of the affected environment for proposed CPA Lease Sale 198 and are incorporated by reference (USDOI, MMS, 2002b). The MMS has determined that five resources (marine mammals, sea turtles, snowy plover, Gulf sturgeon, and archaeological resources) should be re-evaluated because of new information that was unavailable during the preparation of the multisale EIS. The new information for these five resources includes information on mitigation measures for protected species, a revised oil-spill probability for the snowy plover, designation of critical habitat for the Gulf sturgeon, and revision of the potential location of historic shipwrecks in deepwater.

#### 4.2.1. Marine Mammals

Chapter 3.2.4. of the multisale EIS discusses non-endangered/non-threathened and endangered/ threatened species of marine mammals known to occur in the GOM. Five mysticete (or baleen) whales (the northern right, blue, fin, sei, and humpback), one odontocete (or toothed) whale (the sperm whale), and one sirenian (the West Indian manatee) are listed as endangered. Sperm whales are common in the oceanic waters of the northern GOM. Sightings in all seasons and recent tag results indicate that there may be a resident population in the GOM in addition to migratory visitors. Baleen whales are not common. All five of the endangered baleen whales that occur in the GOM are considered rare or extralimital (Würsig et al., 2000). The most frequently observed baleen whale in the GOM is the nonendangered Bryde's whale; it is considered uncommon in GOM waters. The West Indian manatee (*Trichechus manatus*) inhabits only coastal marine, brackish, and freshwater areas.

For over a decade, MMS has funded and participated in research on marine mammals in the GOM. This research has included the GulfCet I and GulfCet II studies conducted in 1992-1999, the Sperm Whale Acoustic Monitoring Program (SWAMP) in 2000-2001, and the ongoing Sperm Whale Seismic Survey (SWSS) study initiated in 2002. Through these studies, the diverse cetacean community of the GOM has been documented, including the year-round sperm whale population. Many of these cruises included tissue sampling of numerous GOM cetacean species for genetic analysis.

Updated information from NOAA Fisheries concerning estimated population numbers for cetaceans in the northern GOM is presented in **Table 2** (USDOC, NOAA Fisheries, 2004). Although these data are more specific than the relative occurrence estimates provided in the multisale EIS, the new estimates are in agreement with the relative occurrence estimates presented in the multisale EIS and therefore no new analysis is required as a result of the new estimates. **Chapter 4.4.2.1.** of this EA re-evaluates the proposed action's potential impact on marine mammals with the Protected Species Stipulation and NTL's described in **Chapter 3.3**.

Table 2: Estimated Abundance of Cetaceans in the Northern GOM Oceanic Waters

Species	Common Name	Estimated Number of Individuals	
Balaenoptera edeni	Bryde's whale	40	
Physeter macrocephalus	Sperm whale	1,349	
Kogia spp.	Dwarf or pygmy sperm whale	742	
Ziphius cavirostris	Cuvier's beaked whale	95	
Unidentified ziphiid	Unidentified beaked whales	146	
Feresa attenuata	Pygmy killer whale	408	
Pseudorca crassidens	False killer whale	1,038	
Orcinus orca	Killer whale	133	
Globicephala sp.	Pilot whale	2,388	
Peponocephala electra	Melonheaded whale	3,451	
Grampus griseus	Risso's dolphin	2,169	
Tursiops truncatus	Bottlenose dolphin	27,559	
Steno bredanensis	Rough-toothed dolphin	2,223	
Lagenodelphis hosei	Fraser's dolphin	726	
Stenella frontalis	Atlantic spotted dolphin	30,947	
Stenella longirostris	Spinner dolphin	11,971	
Stenella attenuate	Pantropical spotted dolphin	91,321	
Stenella clymene	Clymene dolphin	17,355	
Stenella coeruleoalba	Striped dolphin	6,505	

Source: USDOC, NOAA Fisheries, 2004.

#### 4.2.2. Sea Turtles

Five species of sea turtles are known to inhabit the waters of the GOM: the green, the loggerhead, the hawksbill, the Kemp's ridley, and the leatherback (Pritchard, 1997). All sea turtle species inhabiting the GOM are listed as either endangered or threatened under the ESA of 1973 (Pritchard, 1997). **Chapter 3.2.5.** of the multisale EIS presents information on the distribution, habitat, feeding, and nesting of sea turtles. **Chapter 4.4.2.2.** of this EA re-evaluates the proposed action's potential impact on sea turtles with the Protected Species Stipulation and NTL's described in **Chapter 3.3**.

#### 4.2.3. Snowy Plover

Coastal and marine birds are discussed in **Chapter 3.2.7.** of the multisale EIS. The snowy plover inhabits the areas identified in **Figure 2**. When commenting on the Draft EIS for EPA Lease Sales 189 and 197, published after the multisale EIS, FWS stated that snowy plover are present year round (USDOI, MMS, 2003b) as opposed to the period (February to August) that was used for the multisale EIS and the EPA Draft EIS. **Chapter 4.4.2.3.** of this EA re-evaluates the proposed action's potential impact on snowy plover given this new information.

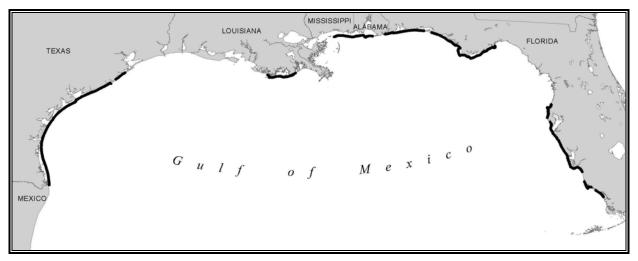


Figure 2. Snowy Plover Habitat.

#### 4.2.4. Gulf Sturgeon Critical Habitat Designation

In 1991, the Gulf sturgeon (*Acipenser oxyrinchus desotoi*) was listed as threatened. A recovery plan was developed to ensure the preservation and protection of Gulf sturgeon spawning habitat (USDOI, FWS, and Gulf States Marine Fisheries Commission, 1995). On April 18, 2003, critical habitat for the Gulf sturgeon was designated in Louisiana, Mississippi, Alabama, and Florida. The designation was published in the *Federal Register* on March 19, 2003. Critical habitat identifies specific areas that are essential to the conservation of Gulf sturgeon and that may require special management considerations or protections. Fourteen geographic areas among the GOM rivers and tributaries were designated critical habitat. These areas encompass approximately 2,783 river km (1,730 river mi) and 6,042 km² (2,333 mi²) of estuarine and marine habitat. The estuarine and marine critical habitat units extend from Lake Borgne in Louisiana to Suwannee Sound in Florida. Major shipping channels have been excluded in the Lake Borgne and Pensacola Bay critical habitat units. Gulf sturgeon are discussed in **Chapter 3.2.8.** of the multisale EIS. **Chapter 4.4.2.4.** of this EA evaluates the proposed action's potential impact on Gulf sturgeon critical habitat and re-evaluates the potential impact with the Protected Species Stipulation and NTL's described in **Chapter 3.3**.

#### 4.2.5. Archaeological Resources

The NHPA (as amended) and Executive Order 11593 requires MMS to consider the effect of its actions on properties listed to or potentially eligible for the National Register of Historic Places. Since 1977, MMS has contracted three studies aimed at modeling areas in the GOM where historic shipwrecks are most likely to exist. The purpose of these models is to limit the requirement for detailed, high-resolution acoustic and magnetic survey of the seabed to those areas most likely to yield positive results.

The first two studies, Gagliano (1977) and Garrison et al., (1989), relied almost exclusively on primary and secondary historical sources, some of which were later revealed as inaccurate. Consequently, some lease areas in deepwater were designated erroneously as having a high probability for shipwrecks, while most deepwater blocks had no archaeological survey requirements whatsoever. Since these two studies, advancements in high-resolution sonar surveys in lease blocks and along pipeline routes have succeeded in locating historic ships not known to exist in these areas from the historic record. These shipwrecks range in age from an eighteenth-century armed sailing ship to a World War II German U-boat and are in water depths of up to 6,500 ft. Taking these discoveries into account, the Pearson et al., (2003) study recommended including some deepwater areas, primarily on the approach to the Mississippi River, among those lease areas requiring archaeological investigation. These recommendations have been incorporated, along with revisions to archaeological survey and reporting requirements, in NTL 2005-G07

Archaeological resources are discussed in **Chapter 3.3.2.** of the multisale EIS. **Chapter 4.4.2.5.** of this EA re-evaluates the proposed action's potential impact on archaeological resources given NTL's 2005-G07 and G10 (**Chapter 3.3.2.**).

#### 4.3. UPDATE OF POTENTIAL CUMULATIVE ACTIVITIES

#### 4.3.1. Liquefied Natural Gas Projects

**Chapter 4.1.1.3.8.6.**, Alternative Transportation Methods of Natural Gas, of the multisale EIS discusses LNG. In late 2002, the Deepwater Ports Act (DWPA) was modified to include the establishment of natural gas ports on the OCS (the Maritime Transportation Security Act of 2002, Public Law 107-295, November 2002). The DWPA requires an applicant to file a deepwater port license application with the Secretary of the U.S. Department of Transportation (USDOT). The USDOT Secretary has delegated the authority to process an application to the USCG and to the Maritime Administration (MARAD). To date, these agencies have received seven applications for LNG ports in the GOM. Six of the seven proposed receiving terminals are located within the CPA; Beacon Port is proposed for the WPA. **Table 3** provides a brief description of each of the proposed projects.

Project Name	Affiliations	Preferred Location (Area and Block)	Projected Start- Up Date	USDOT Docket Number
Port Pelican	ChevronTexaco	Vermilion 140	2Q 2006	14134
Gulf Gateway (formerly Energy Bridge)	Excelerate Energy	West Cameron 603	1Q 2005	14294
Gulf Landing	Shell US Gas & Power	West Cameron 213	Jan 2009	16860
Compass Port	ConocoPhillips	Mobile Pass 910	Early 2009	17659
Main Pass Energy Hub	Freeport McMoRan Energy	Main Pass 299	Dec 2007	17696
Pearl Crossing	ExxonMobil	West Cameron 220	4Q 2008	18474
Beacon Port	ConocoPhillips	High Island A27	2010	21232

Table 3: LNG Applications in the GOM

Specific information about each application can be obtained from the USDOT Internet website (<a href="http://www.dms.dot.gov">http://www.dms.dot.gov</a>) by using the USDOT Docket Number provided in **Table 3** or by using the project name in a "simple search." Five of the seven proposed LNG receiving terminals plan to use a gravity-based structure (GBS) to store LNG and to support re-gasification equipment. The Gulf Gateway project, formerly the Energy Bridge, uses a floating (buoy) system. The Main Pass Energy Hub will reuse some existing OCS structures (sulfur) and add some new structures for its facilities.

Elevated concerns over impingement and entrainment of ichthyoplankton have led to development of monitoring requirements for intake and discharge of seawater at LNG ports in the GOM. These requirements include the collection of baseline data and the use of adaptive management practices. The USCG, working with NOAA and USEPA, formulated monitoring requirements that were included in the February 16, 2005, Record of Decision for the Gulf Landing LNG port. Subsequent GOM LNG port applications are required to follow similar monitoring requirements.

#### 4.3.2. Sand Dredging Projects

The MMS has evaluated the use of sand resources from Ship Shoal Blocks 87, 88, 89, 94, and 95, and South Pelto Blocks 12, 13, 14, 18, and 19 for levee and barrier island restoration projects. As a result, MMS may enter into non-competitive, negotiated sand and gravel leases with a third party on these blocks. In CPA Lease Sale 190, held in March 2004, MMS leased Ship Shoal Blocks 87, 88, and 89 with a stipulation to mitigate possible conflicts between sand dredging and oil and gas activities. The stipulation requires lessees to notify MMS in writing and to consult with the Chief, MMS Leasing Division, prior to construction or placement of any structure for exploration and development in areas leased for sand dredging. These activities include, but are not limited to, anchoring, well drilling, and pipeline and platform emplacement.

The MMS will determine whether the planned activities conflict with ongoing or planned sand dredging operations. If MMS determines that a lessee's planned activities conflict with sand dredging, MMS will require the lessee to conduct its operations in a manner to avoid such conflicts. The MMS will coordinate the activities of dredge and service vessels in order to minimize conflicts. The other blocks listed above (Ship Shoal Blocks 94 and 95 and South Pelto Blocks 12, 13, 14, 18, and 19) are also currently under lease. Should they become available for oil and gas leasing in the future, MMS would consider adoption of this stipulation for those blocks.

In addition to the above listed Ship Shoal and South Pelto blocks, West Delta Blocks 27 and 49; Eugene Island Blocks 10, 18-35, 37-69, and 71-93; and South Marsh Island, North Addition Blocks 207-222, 226-232, and 241-246 have been identified as potential sand dredging blocks. These blocks would be subjected to the same stipulation mentioned above, which would mitigate possible conflicts between sand dredging and oil and gas activities.

#### **Ship Shoal Multi-Project EA**

On July 6, 2004, MMS announced in the *Federal Register* the availability of an EA examining three separate sand dredging projects in the CPA (USDOI, MMS, 2004b). The EA resulted in a FONSI. The EA analyzed three proposed actions to dredge approximately 15.5 million cubic yards (yd³) of OCS sand from Ship Shoal, an ancient and submerged barrier island. Since that time, two of the proposed projects are no longer being considered by MMS having rescinded their request to use sand from Ship Shoal. Two potential borrow areas are located approximately 10 mi (16 km) south of Isle Dernieres and the central coast of Louisiana (**Figure 3**). Each borrow polygon is approximately 10 square miles (mi²).

The remaining proposed lease is intended for the Louisiana Department of Natural Resources or Terrebonne Parish, Louisiana, for 4 million yd<sup>3</sup> of sand for the beach nourishment projects at Whiskey Island in the Isles Dernieres barrier arc (**Figure 3**). These restoration projects are expected to benefit a maximum total of 1,341 ac (543 ha) of beach and adjacent tidal marsh and wetlands. The expected commencement dates for this project is May of 2006. Mitigations for the Whiskey Island project are discussed in **Chapter 4.8.7.** below.

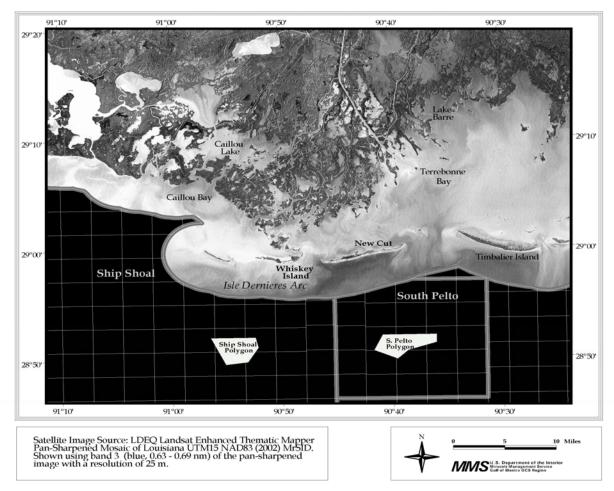


Figure 3. Satellite Image of Coastal Louisiana Shoreline Showing (1) the Location of the Isles Dernieres Barrier Island Arc, (2) the Whiskey Island Beach Restoration Project, and (3) the Proposed OCS Sand Borrow Polygons.

#### Pelican Island and Pass La Mer to Chaland Pass EA

The MMS participated as a cooperating agency in the preparation of an EA by NOAA Fisheries for a barrier island restoration project in western Plaquemines Parish, Louisiana (USDOC, NMFS, 2003). The project (Pelican Island and Pass La Mer to Chaland Pass) proposes to use approximately 3.1 million yd<sup>3</sup> of sand for beach nourishment and wetland reconstruction as part of the Barataria Barrier Island Complex Project under the 1990 Coastal Wetlands Planning, Protection, and Restoration Act (CWPPRA). It is expected to benefit a total of 868 ac (351 ha). Sand borrow locations would be located in West Delta Blocks 25 and 49. The MMS anticipates entering into non-competitive, negotiated leases with the State of Louisiana to use OCS sand resources for this CWPPRA project. The project is scheduled to begin in Winter 2005 or Spring 2006.

#### Louisiana Coastal Area Ecosystem Restoration Study EIS

The MMS participated as a cooperating agency with the COE in the preparation of the Louisiana Coastal Area Ecosystem Restoration Study (LCA) EIS (USACE, NOD, 2004a and b). The goal of the study was to develop alternative plans that achieve and sustain a coastal ecosystem that can support and protect the environment, economy, and culture of southern Louisiana and, thus, contribute to the economy and well being of the nation. The COE identified three offshore sand borrow sites - Ship, Tiger, and Trinity Shoals - as possible sand sources to address Louisiana's coastal landloss problem. Approximately

61 million yd<sup>3</sup> of OCS sand could be required for barrier shoreline, headlands, and island restoration actions. Use of these resources would require coordination with MMS for appropriate permits.

#### **Completed and Ongoing Studies**

In 2004, MMS completed a study that evaluated the potential impacts of sand dredging on existing oil and gas infrastructure, primarily pipelines. The report, *Preliminary Infrastructure Stability Study, Offshore Louisiana* (USDOI, MMS 2004c), focuses on the proposed dredging of South Pelto (New Cut) and Sandy Point Borrow areas and recommends a 300-m buffer width on either side of existing pipelines. The MMS currently has several outstanding studies that are examining other environmental sand dredging issues:

- Environmental Investigation of the Long-Term Use of Ship Shoal Sand Resources for Large-Scale Beach and Coastal Restoration in Louisiana;
- Ship Shoal, Louisiana: Sand, Shrimp, and Seatrout Investigation;
- New Met Buoys on Ship Shoal and in Barataria Basin; and
- Utilization of Benthic Communities by Fish Populations on Ship Shoal.
- Examination of the Physical and Biological Implications of Using Buried Channel Deposits and Other Non-Topographic Offshore Features as Beach Nourishment Material
- Study to Address the Issue of Seafloor Stability and the Impact of Sand Dredging Activities on Oil and Gas Infrastructure in the Gulf of Mexico

Additionally, a study that would investigate the biological surveys and physical modeling of newly identified borrow areas offshore Louisiana is planned for 2006.

#### 4.4. IMPACTS FROM ALTERNATIVE A—THE PROPOSED ACTION

#### 4.4.1. Summary of Analysis Incorporated by Reference from the Multisale EIS

The multisale EIS analyzed the effects of a typical CPA lease sale by presenting a set of ranges for resource estimates, projected exploration and development activities, and impact-producing factors for any of the proposed CPA lease sales held over the 5-year period. This EA tiers off the multisale EIS and incorporates that document by reference. All unleased blocks in the CPA will be available for lease under the proposed action (as described in **Chapter 3.1.**). The MMS expects only a small percentage of blocks would be leased, and an even smaller percentage would actually produce oil and gas. The following is a summary of impacts to resources taken from the multisale EIS (**Chapters 4.2. and 4.4.3.**).

#### 4.4.1.1. Impacts on Coastal Resources

No significant impacts to the physical shape and structure of barrier beaches and associated dunes are expected to occur as a result of the proposed action. Should a spill contact a barrier beach, sand removal during cleanup activities is expected to be minimal.

Adverse initial impacts and more importantly secondary impacts of pipeline and navigation canals are considered the most significant proposed-action-related impacts to wetlands. Although initial impacts are considered locally significant and are largely limited to where OCS-related canals and channels pass through wetlands, secondary impacts may have substantial, progressive, and cumulative adverse impacts to the hydrologic basin or subbasin in which they are found. Offshore oil spills resulting from the proposed action are not expected to significantly damage inland wetlands. The greatest threat to wetland habitat is from an inland spill from a vessel accident or pipeline rupture. While a resulting slick may cause minor impacts to wetland habitat, equipment and personnel used to clean up a slick over the impacted area may generate the greatest direct impacts to the area.

Normal OCS activities are expected to have little adverse impact on seagrass communities. Impacts from pipeline installation activities are expected to be very small and short-term. Inshore spills from vessel collisions or pipeline ruptures pose the greatest potential threat to seagrass communities.

No significant impacts to listed beach mice are expected to occur as a result of the proposed action. Adverse impacts to Alabama, Choctawhatchee, St. Andrew, and Perdido Key beach mice are unlikely. Impacts may result from consumption of beach trash and debris. No direct impacts from oil spills are expected. Protective measures required under the ESA should prevent any oil-spill-response and cleanup activities from having significant impact to the beach mice and their habitat.

Adverse impacts on endangered/threatened and non-endangered/non-threatened coastal and marine birds are expected to be sublethal. These effects include behavior changes, eating OCS-related contaminants or discarded debris, and displacement of localized groups from optimal habitats. Chronic sublethal stress, however, is often undetectable in birds. As a result of stress, individuals may weaken and be prone to infection or disease, have reduced reproductive success, or have disturbed migration patterns. Oil spills pose the greatest potential direct and indirect impacts to coastal and marine birds. If physical oiling of individuals or local groups of birds occurs, some degree of both acute and chronic physiological stress associated with direct and secondary uptake of oil would be expected. Low levels of oil could stress birds by interfering with food detection, feeding impulses, predator avoidance, territory definition, homing of migratory species, susceptibility to physiological disorders, disease resistance, growth rates, reproduction, and respiration. Reproductive success can be affected by the toxins in oil. Indirect effects occur by fouling of nesting habitat, and displacement of individuals, breeding pairs, or populations to less favorable habitats. Dispersants used in spill cleanup activity can have toxic effects similar to oil on the reproductive success of coastal and marine birds. The air, vehicle, and foot traffic that takes place during shoreline cleanup activity can disturb nesting populations and degrade or destroy habitat.

Impacts to coastal water quality from the proposed action are expected to be minimal. The primary impacting sources to water quality in coastal waters are point-source and non-point-source discharges from OCS support facilities and support-vessel discharges.

Emissions of pollutants into the atmosphere from the activities associated with the proposed action are not projected to have significant impacts on onshore air quality. Emissions from OCS activity are not expected to have concentrations that would change onshore air-quality classifications and would not significantly affect ozone concentrations in the ozone non-attainment areas. The Offshore and Coastal Dispersion (OCD) modeling results show that increases in onshore annual average concentrations of  $NO_x$ ,  $SO_x$ , and  $PM_{10}$  are estimated to be less than the maximum increases allowed in the Prevention of Significant Deterioration (PSD) Class I or II areas.

The impact from the proposed action on Gulf Coast recreational beaches is expected to be minimal. The proposed action may result in an incremental increase in noise from helicopter and vessel traffic, nearshore operations that may adversely affect the enjoyment of some Gulf Coast beach uses, and some increases in beached debris; these impacts are expected to have little effect on the number of beach users. Impacts from oil spills are expected to be short-term and localized; a large volume of oil contacting a recreational beach could close the area to recreational use for up to 30 days.

Routine activities associated with the proposed action are not expected to impact coastal historic archaeological resources. It is very unlikely that an oil spill would occur and contact coastal historic archaeological sites from accidental events associated with the proposed action. The major effect from an oil spill impact would be visual contamination of a historic coastal site, such as a historic fort or lighthouse. As historic archaeological sites are protected under law, it is expected that any spill cleanup operations would be conducted in such a way as to cause little or no impacts to historic archaeological resources. These impacts would be temporary and reversible.

The proposed action is not expected to result in impacts to coastal prehistoric archaeological sites; however, should such an impact occur, unique or significant archaeological information could be lost. It is very unlikely that an oil spill would occur and contact coastal, barrier island prehistoric sites as a result of the proposed action. Should a spill contact a prehistoric archaeological site, unique or significant archaeological information could be irreversibly damaged or lost; damage might include loss of radiocarbon-dating potential, direct impact from oil-spill cleanup equipment, and/or looting. Previously unrecorded sites could be impacted by oil-spill cleanup operations on beaches.

Some economic indicators in the GOM Region have changed since the multisale EIS. Both oil and natural gas prices have more than doubled. As of June 1, 2005, Henry Hub Natural Gas closed at \$6.37 per million British thermal unit (Btu) and West Texas Intermediate at \$54.61 per barrel (Oilnergy, 2005). While activity in the ultra-deep waters of the GOM (>5,000 ft) has remained fairly strong, the number of

rigs operating in the region and the number of wells drilled have continued a downward trend. The rig market is still strong, however, with rigs already working in the area commanding extremely high day rates. Offshore service-vessel day rates, another indicator of the industry's activity, are lagging behind those being received by drilling contractors. Anchor-handling tug/supply vessels average day rates for over 6,000-hp vessels have seen the greatest change, increasing from \$12,500 in July 2001 to \$24,850 in April 2005 (Greenberg, 2005).

Activities resulting from the proposed action are expected to minimally affect the analysis area's land use, infrastructure, or demographic characteristics of the Gulf coastal communities. The proposed action is expected to generate less than a 1 percent increase in employment in the Texas, Louisiana, Mississippi, and Alabama subareas. Nowhere would these impacts be significant because demand will be met primarily with the existing population and available labor force. Accidental events such as oil or chemical spills, blowouts, and vessel collisions would have no effects on land use or demographics. Coastal or nearshore spills could have short-term adverse effects on coastal infrastructure requiring cleanup of any oil or chemicals spilled. The opportunity costs associated with oil-spill cleanup activities are expected to be temporary and of short duration.

Environmental Justice policy, based on Executive Order 12898, requires Federal agencies to determine whether their proposed actions will result in disproportionately high and adverse environmental effects on minority and low income populations. Minority populations as designated by the Council on Environmental Quality (CEQ) include the following: American Indian or Alaskan Native; Asian or Pacific Islander; Black, not of Hispanic origin; or Hispanic (CEQ, 1997). Low-income populations for this analysis were determined based on the U.S. Bureau of the Census 1999 poverty thresholds (U.S. Census Bureau, 1999). Because of the presence of an existing extensive and widespread support system for the OCS-related industry and associated labor force, the effects of the proposed action are expected to be widely distributed and little felt. In general, who will be hired and where new infrastructure might be located is impossible to predict. Impacts related to a proposed action are expected to be economic and have a limited but positive effect on low-income and minority populations.

New MMS research indicates that minority populations throughout Lafourche Parish, Louisiana could sustain disproportionate effects should a major accident involving onshore activities occur (Hemmerling and Colten, 2003). Five different classes of relevant OCS activities exist in the region including: transportation corridors, oil and natural gas pipelines, petroleum bulk storage facilities, shipyards, and a natural gas processing plant. The majority of OCS-related infrastructure is located in south Lafourche Parish where the Houma Indian population is clustered. According to Hemmerling and Colten (2003), south Lafourche Parish still provides valuable habitat land for traditional subsistence activities such as hunting, fishing, and trapping practiced by the Houma and other groups in the area. Minority populations in this area could sustain disproportionate effects should an accident occur. However, proposed CPA Lease Sale 198 would not significantly alter this preexisting situation in which onshore cumulative effects already exist. Therefore, the proposed action is not expected to have disproportionate high/adverse environmental or health effects on minority or low-income people.

#### 4.4.1.2. Impacts on Offshore Environments

No adverse impacts are expected to affect Live Bottom (Pinnacle Trend) communities because of routine activities resulting from the proposed action. The Live Bottom Stipulation requires avoidance of these features and provides buffer zones. Adverse impacts from accidental seafloor oil releases or blowouts are expected to be rare since drilling and pipeline operations are not permitted in the vicinity of pinnacles. Any oil released is expected to rise to the sea surface without impacting these communities. The Pinnacle Trend is located in water depths of 74-120 m (243-394 ft) and would be unaffected by the wave mixing of hydrocarbons with water that can occur at the sea surface.

Adverse impacts to topographic features from routine activities resulting from the proposed action are not expected because the Topographic Features Stipulations establishes requirements for setbacks from these features. Adverse impacts from accidental seafloor oil releases or blowouts are expected to be rare because drilling and pipeline operations are not permitted in the vicinity of topographic features, which are small in size and dispersed within the areas that they occur. As a result, no community-wide impacts are expected. If contact were to occur between diluted oil and adult sessile biota, including coral colonies in the case of the Flower Garden Banks, the effects would be primarily sublethal and there would be limited incidents of mortality.

No adverse impacts to the ecological function or biological productivity of the widespread, low-density chemosynthetic communities or to the widespread, typical, deep-sea benthic communities are expected to occur as a result of routine activities or accidental events resulting from the proposed action. The potential for adverse impacts to the rarer, widely scattered, high-density, Bush Hill-type chemosynthetic communities are expected to be greatly reduced by the requirement for OCS activities to avoid potential chemosynthetic communities by a minimum of 1,500 ft (NTL 2000-G20). High-density chemosynthetic communities could experience minor impacts from drilling discharges or resuspended sediments located at more than 1,500 ft away.

Impacts to marine water quality occur from discharges of drilling fluids and cuttings during exploration and produced water during production. Impacts to marine water quality are expected to be minimal as long as all regulatory requirements are met. Spills <1,000 bbl are not expected to significantly impact marine water quality. Larger spills, however, could impact marine water quality. Chemical spills, the accidental release of synthetic-based drilling fluids (SBF), and blowouts are expected to have temporary localized impacts on marine water quality. The USEPA National Pollution Discharge Elimination System (NPDES) general permit for Region 6, which covers the WPA and most of the CPA, expired November 3, 2003. The reissued permit became effective on November 6, 2004 (Federal Register, 2004). Sampling and analysis will be conducted during the 3-year permit term to learn more about concentrations of conventional pollutants in produced water and their potential impacts on increased produced-water discharge to the hypoxic zone, located off Louisiana, if volumes should increase. The USEPA NPDES permit for Region 4, which covers the rest of the CPA and all of the EPA, became final January 1, 2005.

Based on air quality impact analysis of the proposed action, emissions from offshore facilities are not expected to significantly impact offshore air quality. Accidents involving high concentrations of hydrogen sulfide  $(H_2S)$  could result in deaths as well as environmental damage. To minimize risks and protect workers, operators on platforms where  $H_2S$  is present work under an  $H_2S$  Contingency Plan. Other emissions of pollutants into the atmosphere from accidental events as a result of the proposed action are not projected to have significant impacts.

The routine activities related to the proposed action are not expected to have long-term adverse effects on the size and productivity of any marine mammal species or population stock endemic to the northern GOM. Routine OCS activities are expected to have impacts that are sublethal. A small number of marine mammals could be harmed or killed by chance collisions with service vessels or by eating indigestible trash and debris from proposed-action-related activities. Lethal "takes" as a result of explosive removal of OCS platform or production facilities are not expected because of established mitigation measures. While no adverse impacts of seismic operations have been documented in the GOM, MMS and NOAA Fisheries have established mitigation measures as a precaution to reduce the potential for injury to protected species. Populations of marine mammals in the northern Gulf are expected to be exposed to residuals of oils spilled as a result of the proposed action during their lifetimes. Chronic or acute exposure may result in the harassment, harm, or mortality to marine mammals occurring in the northern Gulf. In most foreseeable cases, exposure to hydrocarbons persisting in the sea following the dispersal of an oil slick will result in sublethal impacts to marine mammals.

The routine activities resulting from the proposed action are unlikely to have significant adverse effects on the size and recovery of any sea turtle species or population in the GOM. Routine activities are expected to have sublethal impacts. Adverse impacts are localized degradation of water quality from operational discharges near platforms; noise from helicopters, service vessels, platform, and drillship operations; and hatchling disorientation caused by brightly-lit platforms. Sea turtles could be harmed or killed from chance collisions with service vessels and from eating floating debris from proposed-action-related activities. Lethal "takes" because of explosive removals of OCS facilities are expected to be rare because of established mitigation measures (e.g., NOAA Fisheries Observer Program). Accidental blowouts, oil spills, and spill-response activities resulting from the proposed action have the potential to impact small to large numbers of sea turtles in the GOM. Populations of sea turtles in the northern Gulf will be exposed to residuals of oils spilled as a result of the proposed action during their lifetimes. Chronic or acute exposure may result in the harassment, harm, or mortality to sea turtles occurring in the northern Gulf. In most foreseeable cases, exposure to hydrocarbons persisting in the sea following the dispersal of an oil slick will result in sublethal impacts to sea turtles. Death would likely occur to sea turtle hatchlings exposed to, becoming fouled by, or consuming tarballs.

A less than 1-percent decrease in fish resources and/or standing stocks or in essential fish habitat (EFH) would be expected as a result of the proposed action. Coastal and marine environmental degradation resulting from the proposed action is expected to have little effect on fish resources or EFH. Recovery of fish resources and EFH can occur from more than 99 percent, but not all, of the expected coastal and marine environmental degradation. Fish populations, if left undisturbed, would regenerate in one generation, but any loss of wetlands as EFH would be permanent. Impacts are expected to result in less than a 1-percent change in commercial fishing "pounds landed" or in the value of landings. Oil spills estimated to result from the proposed action would cause less than a 1-percent decrease in standing stocks of any population, commercial fishing efforts, landings, or value of those landings. The resultant impact on fish populations and commercial fishing activities within the CPA would be negligible and indistinguishable from variations due to natural causes. Any affected commercial fishing activity would recover within six months.

Routine activities associated with the proposed action are not expected to impact offshore historic or prehistoric archaeological resources. The greatest potential impact to an offshore historic archaeological resource would result from direct contact between an offshore activity and an historic shipwreck. Offshore oil and gas activities resulting from the proposed action could contact a shipwreck because of incomplete knowledge on the location of shipwrecks in the Gulf. Although this occurrence is not probable, such an event could result in the disturbance or destruction of important historic archaeological information. Should an offshore prehistoric archaeological site be contacted by proposed-action-related activities, unique or significant archaeological information could be lost. In the event that an archaeological site is located during operations, the operator must take steps to ensure that the site is not disturbed in any way and contact the Regional Supervisor of Leasing and Environment within 48 hours of its discovery. All operations within 1,000 ft of the site must cease until the Regional Supervisor of Leasing and Environment instructs the operator on what steps they must take to assess the site's potential historic significance and what steps they must take to protect it. Under Section 110(g) of the NHPA (16 U.S.C. 470h-2[g]), MMS may charge Federal permittees for costs related to historic preservation activities as a condition of the issuance of their permit.

#### 4.4.2. Updated Impact Analysis for the Proposed Action

The following chapters describe the potential impacts as a result of the proposed action for those resources (marine mammals, sea turtles, snowy plover, Gulf Sturgeon, and archaeological resources) where new information became available after MMS prepared the multisale EIS. The analyses for these resources have been re-evaluated taking into consideration the new information.

#### 4.4.2.1. Marine Mammals

The Protected Species Stipulation and the three related NTL's (Chapters 3.3.1-3.3.2.) were not analyzed in the multisale EIS because they were not in place at the time the EIS was completed. The purpose of the Protected Species Stipulation is to reduce the potential taking of federally protected species, while the three NTL's serve to provide detailed guidance relative to the requirements of the Protected Species Stipulation. These mitigation measures are precautionary and intended to further reduce the potential for any impacts related to the proposed action to occur. The environmental impacts of the proposed action on marine mammals given the Protected Species Stipulation and NTL's remain the same as presented in the multisale EIS. The more exact abundance estimates for cetaceans in the northern GOM (Chapter 4.2.1.) are in agreement with the relative occurrence estimates presented in the multisale EIS, therefore the environmental impacts of the proposed action on marine mammals given the new estimates remain the same as presented in the multisale EIS.

The multisale EIS stated that small numbers of marine mammals could potentially be killed or injured by chance collision with service vessels and by eating indigestible debris, particularly plastic items, lost from service vessels, drilling rigs, and fixed and floating platforms. Deaths as a result of structure removals are not expected because of existing mitigation measures or those being developed for structures placed in oceanic waters. There is no conclusive evidence whether anthropogenic noise has or has not caused long-term displacements of, or reductions in, marine mammal populations. Contaminants in waste discharges and drilling muds might indirectly affect marine mammals through food-chain biomagnification, although the scope of effects and their magnitude are not known. The routine activities

of the proposed action are not expected to have long-term adverse effects on the size and productivity of any marine mammal species or population stock endemic to the northern GOM.

Accidental blowouts, oil spills, and spill-response activities resulting from the proposed action have the potential to impact marine mammals in the GOM. Characteristics of impacts (i.e., acute vs. chronic impacts) depend on the magnitude, frequency, location, and date of accidents; characteristics of spilled oil; spill-response capabilities and timing; and various meteorological and hydrological factors. Populations of marine mammals in the northern GOM will be exposed to residuals of oils spilled as a result of the proposed action during their lifetimes. Chronic or acute exposure may result in the harassment, harm, or mortality to marine mammals occurring in the northern GOM. In most foreseeable cases, exposure to hydrocarbons persisting in the sea following the dispersal of an oil slick will result in sublethal impacts (e.g., decreased health, reproductive fitness, and longevity; and increased vulnerability to disease) to marine mammals.

#### 4.4.2.2. Sea Turtles

The Protected Species Stipulation and the three related NTL's (**Chapters 3.3.1-3.3.2.**) were not analyzed in the multisale EIS because they were not in place at the time the EIS was completed. The purpose of the Protected Species Stipulation is to reduce the potential taking of federally protected species, while the three NTL's serve to provide detailed guidance relative to the requirements of the Protected Species Stipulation. These mitigation measures are precautionary and intended to further reduce the potential for any impacts related to the proposed action to occur. The environmental impacts of the proposed action on sea turtles given the Protected Species Stipulation and NTL's remain the same as presented in the multisale EIS.

The multisale EIS stated that routine activities resulting from the proposed action have the potential to harm individual sea turtles. These animals could be impacted by the degradation of water quality resulting from operational discharges; noise generated by helicopter and vessel traffic, platforms, and drillships; brightly-lit platforms; explosive removals of offshore structures; vessel collisions; and jetsam and flotsam generated by service vessels and OCS facilities. Lethal effects are most likely to be from chance collisions with OCS service vessels and ingestion of plastic materials. "Takes" as a result of explosive removals are expected to be rare because of mitigation measures already established (e.g., NOAA Fisheries Observer Program) and in development. Most OCS activities are expected to have sublethal effects. Contaminants in waste discharges and drilling muds might indirectly affect sea turtles through food-chain biomagnification, although there is uncertainty concerning the possible effects. Chronic sublethal effects (e.g., stress) resulting in persistent physiological or behavioral changes and/or avoidance of impacted areas could cause declines in survival or fecundity, and population; however, such declines are not expected. The routine activities of the proposed action are unlikely to have significant adverse effects on the size and recovery of any sea turtle species or population in the GOM.

#### 4.4.2.3. Snowy Plover

According to FWS, the snowy plover is present at its identified habitats year round as opposed to only February through August. Therefore, the oil-spill probability for the snowy plover was recalculated for this EA. The recalculated probability of an oil spill  $\geq 1,000$  bbl occurring and contacting snowy plover habitat within 10 days as a result of the proposed action is 2-5 percent. While this is an increase from the February through August probability (2-4 percent) as shown on **Figure 4-21** of the multisale EIS, the environmental impacts of the proposed action remain the same as presented in the multisale EIS.

The multisale EIS stated that oil spills from the proposed action pose the greatest potential direct and indirect impacts to snowy plover. Birds that are heavily oiled usually die. If physical oiling of individuals or local groups of birds occurs, some degree of both acute and chronic physiological stress associated with direct and secondary uptake of oil would be expected. Small coastal spills, pipeline spills, and spills from accidents in navigated waterways can contact and affect the snowy plover. Lightly oiled birds can sustain tissue and organ damage from oil ingested during feeding and grooming or from oil that is inhaled. Stress and shock enhance the effects of exposure and poisoning. Low levels of oil could stress snowy plover by interfering with food detection, feeding impulses, predator avoidance, territory definition, susceptibility to physiological disorders, disease resistance, growth rates, reproduction, and respiration. Reproductive success can be affected by the toxins in oil. Indirect effects occur by fouling of

nesting habitat, and displacement of individuals, breeding pairs, or populations to less favorable habitats. Dispersants used in spill cleanup activity can have toxic effects similar to oil on the reproductive success of snowy plover. The air, vehicle, and foot traffic that takes place during shoreline cleanup activity can disturb nesting populations and degrade or destroy habitat.

#### 4.4.2.4. Gulf Sturgeon Critical Habitat Designation

The Protected Species Stipulation and the three related NTL's (Chapters 3.3.1-3.3.2.) were not analyzed in the multisale EIS because they were not in place at the time the EIS was completed. The purpose of the Protected Species Stipulation is to reduce the potential taking of federally protected species, while the three NTL's serve to provide detailed guidance relative to the requirements of the Protected Species Stipulation. These mitigation measures are precautionary and intended to further reduce the potential for any impacts related to the proposed action to occur. The environmental impacts of the proposed action on Gulf sturgeon and critical habitat given the Protected Species Stipulation and NTL's remain the same as presented in the multisale EIS.

The multisale EIS stated that Gulf sturgeon critical habitat in the GOM has been designated in Louisiana, Mississippi, Alabama, and Florida. The estuarine and marine critical habitat units extend from Lake Borgne in Louisiana to Suwannee Sound in Florida. The coastal area analyzed in the multisale EIS comprises the known locations of Gulf sturgeon (**Figure 4**). This area is slightly larger and encompasses the Gulf sturgeon critical habitat. The probability of an oil spill ≥1,000 bbl occurring and contacting known locations of the Gulf sturgeon within 10 days as a result of the proposed action is 2-5 percent. Contact with spilled oil could cause irritation of gill epithelium and production of metabolites toxic to the liver in Gulf sturgeon. Other potential impacts on Gulf sturgeon and critical habitat may occur from resuspended sediments (channel dredging and coastal pipeline installation) and OCS-related discharges, as well from non-point runoff from estuarine OCS-related facilities. Should a spill occur and contact the Gulf sturgeon habitat, it is expected to minimally impact the Gulf sturgeon because of the low toxicity of this pollution and almost absent overlap between individual Gulf sturgeon and occurrence of contamination. Routine activities resulting from the proposed action are expected to have little potential effect on Gulf sturgeon and critical habitat.

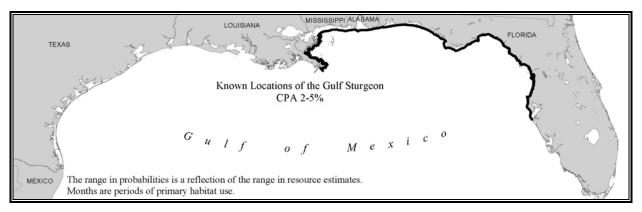


Figure 4. Probability of Oil Spills (≥1,000 bbl) Occurring and Contacting Within 10 Days Known Locations of Gulf Sturgeon as a Result of the Proposed Action.

#### 4.4.2.5. Archaeological Resources

Potential impacts on archaeological resources as a result of the proposed action were analyzed in the multisale EIS (**Chapters 4.2.1.13. and 4.4.3.13.**) However, based on recent analysis and recent discoveries of historic shipwrecks in the deepwater approach to the Mississippi River, NTL 2005-G10 identifies several new lease blocks that have been added to the list of blocks requiring an archaeological assessment. In addition to modifying the list of archaeological blocks, NTL 2005-G07 (**Chapter 3.3.2.**) also clarifies when discoveries must be reported to MMS, reminds operators of their responsibility for conducting discovery investigations and assessments, and identifies penalties that could be assessed for non-compliance. The purpose of NTL's 2005-G07 and G-10 is to reduce the potential impact to offshore

archaeological resources. These measures are precautionary and are intended to further reduce the potential for any impacts related to the proposed action to occur. The environmental impacts of the proposed action on archaeological resources given NTL's 2005-G07 and G-10 remain the same as presented in the multisale EIS.

Routine activities associated with the proposed action are not expected to impact offshore historic or prehistoric archaeological resources. The greatest potential impact to an offshore historic archaeological resource would result from direct contact between an offshore activity and a historic shipwreck. Offshore oil and gas activities resulting from the proposed action could contact a shipwreck because of incomplete knowledge on the location of shipwrecks in the Gulf. Although this occurrence is not expected, such an event could result in the disturbance or destruction of important historic archaeological information. Should an offshore prehistoric archaeological site be contacted by proposed-action-related activities, unique or significant archaeological information could be lost. In the event that an archaeological site is located during operations, the operator must take steps to ensure that the site is not disturbed in any way and contact the Regional Supervisor of Leasing and Environment within 48 hours of its discovery. All operations within 1,000 ft of the site must cease until the Regional Supervisor of Leasing and Environment instructs the operator on what steps they must take to assess the site's potential historic significance and what steps they must take to protect it. Under Section 110(g) of the NHPA (16 U.S.C. 470h-2[g]), MMS may charge Federal permittees for costs related to historic preservation activities as a condition of the issuance of their permit.

# 4.5. ALTERNATIVE B—THE PROPOSED ACTION EXCLUDING THE BLOCKS NEAR BIOLOGICALLY SENSITIVE TOPOGRAPHIC FEATURES

Alternative B would offer for lease all unleased blocks in the CPA, as described for the proposed action, with the exception of any unleased blocks within the 167 blocks in the CPA that are subject to the Topographic Features Stipulation. All the assumptions including the potential mitigating measures and resource estimates remain the same as in the proposed action. The environmental impacts of this alternative remain the same as presented in the multisale EIS (Chapter 4.2.2.).

# 4.6. ALTERNATIVE C—THE PROPOSED ACTION EXCLUDING THE UNLEASED BLOCKS WITHIN 15 MILES OF THE BALDWIN COUNTY, ALABAMA, COAST

Alternative C would offer for lease all unleased blocks in the CPA, as described for the proposed action, with the exception of any unleased blocks within 15 mi of the coast of Baldwin County, Alabama. Although the blocks to be excluded contain oil and/or natural gas resources, this alternative would not change the resource estimate and activity ranges for the overall proposed actions. The environmental impacts of this alternative remain the same as presented in the multisale EIS (**Chapter 4.2.3.**).

#### 4.7. ALTERNATIVE D—No ACTION

Alternative D is equivalent to cancellation of proposed CPA Lease Sale 198. The opportunity for development of the estimated of 0.276-0.654 BBO and 1.590-3.300 Tcf of natural gas that could have resulted from the proposed action would be precluded or postponed, and any potential environmental impacts resulting from the proposed action would not occur or would be postponed.

Canceling the proposed lease sale would eliminate the effects described for Alternative A (the proposed action). However, other sources of energy would substitute for the lost production. Principal substitutes would be additional imports, conservation, additional domestic production, and switching to other fuels. These alternatives, except conservation, would have substantial negative environmental impacts of their own. These substitutes and the effects are discussed in the multisale EIS and *Energy Alternatives and the Environment* (USDOI, MMS, 2001), and are incorporated by reference. The environmental impacts of this alternative remain the same as presented in the multisale EIS (**Chapter 4.2.4.**).

#### 4.8. CUMULATIVE ANALYSIS

The cumulative analysis considers the effects of impact-producing factors related to the proposed action, prior and future OCS sales, State oil and gas activities, other governmental and private projects and activities, and pertinent natural processes and events that may occur and adversely affect environmental and socioeconomic resources. Descriptions of these activities and the analysis of the cumulative effects are included in the multisale EIS (Chapters 4.1. and 4.5.).

#### 4.8.1. Marine Mammals

The cumulative conclusions for marine mammals remain unchanged from the multisale EIS. Activities considered under the cumulative scenario could affect protected cetaceans and sirenians. These marine mammals could be impacted by the degradation of water quality resulting from operational discharges; vessel traffic; noise generated by platforms, drillships, helicopters, and vessels; seismic surveys; explosive—severance tools used during structure removals; oil spills; oil-spill-response activities; loss of debris from service vessels and OCS structures; commercial fishing; capture and removal; and pathogens. The cumulative impact on marine mammals is expected to result in a number of chronic and sporadic sublethal effects (behavioral effects and non-fatal exposure to or intake of OCS-related contaminants or discarded debris) that may stress and/or weaken individuals of a local group or population and predispose them to infection from natural or anthropogenic sources. Few deaths are expected from oil spills, chance collisions with OCS service vessels, ingestion of plastic material, commercial fishing, and pathogens. Oil spills of any size are estimated to be recurring events that would periodically contact marine mammals. Deaths as a result of explosive-severance activities are not expected to occur because of mitigation measures (e.g., NOAA Fisheries Observer Program). Disturbance (noise from vessel traffic and drilling operations, etc.) and/or exposure to sublethal levels of toxins and anthropogenic contaminants may stress animals, weaken their immune systems, and make them more vulnerable to parasites and diseases that normally would not be fatal. The net result of any disturbance would be dependent upon the size and percentage of the population likely to be affected, ecological importance of the disturbed area, environmental and biological parameters that influence an animal's sensitivity to disturbance and stress, or the accommodation time in response to prolonged disturbance (Geraci and St. Aubin, 1980). Collisions between cetaceans and ships, though expected to be rare events, could cause serious injury or mortality.

The incremental contribution of impacts stemming from the proposed action is expected to be primarily sublethal (behavioral effects and non-fatal exposure to or intake of OCS-related contaminants or discarded debris). Effects of the incremental contribution of the proposed action combined with non-OCS activities may be deleterious, as stated in the multisale EIS, to cetaceans occurring in the GOM. Biological significance of any mortality would depend, in part, on the size and reproductive rates of the affected stocks, as well as the number, age, and size of animals affected.

#### 4.8.2. Sea Turtles

The cumulative conclusions for sea turtles remain unchanged from the multisale EIS. Activities considered under the cumulative scenario may harm sea turtles and their habitats. Those activities include structure installation, dredging, water quality and habitat degradation, OCS-related trash and flotsam, vessel traffic, seismic surveys, explosive-severance and site-clearance trawling activities conducted during structure removals, oil spills, oil-spill-response activities, natural catastrophes, pollution, dredge operations, vessel collisions, commercial and recreational fishing, human consumption, beach lighting, and power plant entrainment. Sea turtles could be killed or injured by chance collision with service vessels or eating marine debris, particularly plastic items, lost from OCS structures and service vessels. It is expected that deaths as a result of explosive-severance and site—clearance trawling activities would rarely occur because of mitigation measures (e.g., NOAA Fisheries Observer Program). The presence of, and noise produced by, service vessels and by the construction, operation, and removal of drill rigs may cause physiological stress and make animals more susceptible to disease or predation, as well as disrupt normal activities. Contaminants in waste discharges and drilling muds might indirectly affect sea turtles through food-chain biomagnification, although there is uncertainty concerning the possible effect. Oil spills and oil-spill-response activities are potential threats that may be expected to cause turtle deaths.

Contact with, and consumption of, oil and oil-contaminated prey may seriously impact turtles. Sea turtles have been seriously harmed by oil spills in the past. The majority of OCS activities are estimated to be sublethal (behavioral effects and non-fatal exposure to intake of OCS-related contaminants or debris). Chronic sublethal effects (e.g., stress) resulting in persistent physiological or behavioral changes and/or avoidance of impacted areas could cause declines in survival or productivity, resulting in either acute or gradual population declines. The expected incremental contribution of the proposed action to cumulative impacts on sea turtles is negligible.

#### 4.8.3. Snowy Plover

The cumulative conclusions for the snowy plover remain unchanged from the multisale EIS. It is expected that cumulative effects would be detrimental to the snowy plover; however, the majority of effects from the major impact-producing factors on the snowy plover are sublethal (behavioral effects and non-fatal exposure to or intake of OCS-related contaminants or discarded debris) and would usually cause temporary disturbances and displacement of localized groups inshore. The net effect of habitat loss from oil spills, new construction, and maintenance and use of pipeline corridors and navigation waterways would reduce the overall carrying capacity of disturbed area(s) in general. The incremental contribution of the proposed action to the cumulative impact is negligible because the effects of the most probable impacts, such as lease sale-related operational discharges and helicopters and service-vessel noise and traffic, are estimated to be sublethal with some displacement of local individuals or groups. It is expected that there would be little interaction between OCS-related oil spills and the snowy plover. The cumulative effect on snowy plover is expected to result in declines in the numbers of birds that form localized groups.

#### 4.8.4. Gulf Sturgeon Critical Habitat Designation

The Gulf sturgeon cumulative analysis includes analysis of the critical habitat, which was designated after the multisale EIS was published. However, since Gulf sturgeon critical habitat is within the area analyzed by the multisale EIS, the Gulf sturgeon conclusion, including the impact contribution by the proposed action, has not changed (**Chapters 4.2.1.9.** and **4.4.3.9.** of the multisale EIS). The Gulf sturgeon can be impacted by activities considered under the cumulative scenario such as oil spills, alteration and destruction of habitat, and commercial fishing. The effects from contact with spilled oil will be sublethal and last for less than one month. Substantial damage to Gulf sturgeon critical habitat is expected from inshore alteration activities and natural catastrophes. The FWS (50 CFR 17) identified the following activities that may destroy or adversely modify Gulf sturgeon critical habitat:

- (1) Actions that would appreciably reduce the abundance of riverine prey for larval and juvenile sturgeon, or of estuarine and marine prey for juvenile and adult Gulf sturgeon, within a designated critical habitat unit. Such actions include dredging, dredged material disposal, channelization, in-stream mining, and land uses that cause excessive turbidity or sedimentation.
- (2) Actions that would appreciably reduce the suitability of Gulf sturgeon spawning sites for egg deposition and development within a designated critical habitat unit. Such actions include impoundment, hard-bottom removal for navigation channel deepening, dredged material disposal, in-stream mining, and land uses that cause excessive sedimentation.
- (3) Actions that would appreciably reduce the suitability of Gulf sturgeon riverine aggregation areas, also referred to as resting, holding, and staging areas, used by adult, subadult, and/or juveniles, believed necessary for minimizing energy expenditures and possibly for osmoregulatory functions. Such actions include dredged material disposal upstream or directly within such areas and other land uses that cause excessive sedimentation.
- (4) Actions that would alter the flow regime (the magnitude, frequency, duration, seasonality, and rate-of-change fresh water discharge over time) of riverine critical habitat unit such that appreciably impaired for the purposes Gulf sturgeon migration,

- resting, staging, breeding site selection, courtship, egg fertilization, egg deposition, and egg development. Such actions include impoundment, water diversion, and dam operations.
- (5) Actions that would alter water quality within a designated critical habitat unit, including temperature, salinity, pH, hardness, turbidity, oxygen content, and other chemical characteristics, such that it is appreciably impaired for normal Gulf sturgeon behavior, reproduction, growth, or viability. Such actions include dredging; dredged material disposal; channelization; impoundment; in-stream mining; water diversion; dam operations; land uses that cause excessive turbidity; and release of chemicals, biological pollutants, or heated effluents into surface water or connected groundwater via point sources or dispersed non-point sources.
- (6) Actions that would alter sediment quality within a designated critical habitat unit such that it is appreciably impaired for normal Gulf sturgeon behavior, reproduction, growth, or viability. Such actions include dredged material disposal, channelization, impoundment, in-stream mining, land uses that cause excessive sedimentation, and release of chemical or biological pollutants that accumulate in sediments.
- (7) Actions that would obstruct migratory pathways within and between adjacent riverine, estuarine, and marine critical habitat units. Such actions include dam construction, dredging, point-source-pollutant discharges, and other physical or chemical alterations of channels and passes that restrict Gulf sturgeon movement.

If any of the above were to occur and result in damage to Gulf sturgeon critical habitat, it is expected that the Gulf sturgeon will experience a decline in population sizes and a displacement from their current distribution that will last more than one generation. Deaths of adult sturgeon are expected to occur from commercial fishing. The incremental contribution of the proposed action to the cumulative impact is negligible because the effect of contact between sale-specific oil spills and Gulf sturgeon is expected to be sublethal and last less than one month.

#### 4.8.5. Archaeological Resources

The cumulative conclusions for archaeological resources remain unchanged from the multisale EIS (Chapter 4.5.13.). Routine activities associated with the proposed action are not expected to impact offshore historic or prehistoric archaeological resources. The greatest potential impact to an offshore historic archaeological resource would result from direct contact between an offshore activity and a historic shipwreck. Offshore oil and gas activities resulting from the proposed action could contact a shipwreck because of incomplete knowledge on the location of shipwrecks in the Gulf. Although this occurrence is not expected, such an event could result in the disturbance or destruction of important historic archaeological information. Should an offshore prehistoric archaeological site be contacted by proposed-action-related activities, unique or significant archaeological information could be lost. In the event that an archaeological site is located during operations, the operator must take steps to ensure that the site is not disturbed in any way and contact the Regional Supervisor of Leasing and Environment within 48 hours of its discovery. All operations within 1,000 ft of the site must cease until the Regional Supervisor of Leasing and Environment instructs the operator on what steps they must take to assess the site's potential historic significance and what steps they must take to protect it. Under Section 110(g) of the NHPA (16 U.S.C. 470h-2[g]), MMS may charge Federal permittees for costs related to historic preservation activities as a condition of the issuance of their permit.

#### 4.8.6. Liquefied Natural Gas Projects

An EIS was prepared (or is currently being prepared) for all but one of the proposed LNG terminals located in the GOM; an EA was prepared for the Gulf Gateway project, formerly the Energy Bridge. All of the proposals with a GBS component have similar impact-producing factors and potential effects on GOM resources. The Gulf Gateway floating (buoy) system decreases the possibility of adverse effects to the benthic communities. The Main Pass Energy Hub will reuse some of the existing sulfur production structures with the addition of several new platforms for their LNG terminal. The following information

examines the common factors of the proposals and briefly describes a combination of adverse and beneficial effects of varying duration that may occur as a result of licensing a proposed project.

Long-term, minor impacts on air quality would be expected; emissions though would not exceed annual USEPA-permitted emissions levels and not adversely affect the air quality of onshore non-attainment areas. Short- and long-term minor adverse effects from noise would be expected. However, any such effects are expected to be minimal and temporary. A combination of long-term and short-term, minor adverse impacts on water quality would be expected. Discharge from vessels and onshore facilities would be the primary sources of effects on water quality in coastal waters.

Short- and long-term, minor adverse effects on biological resources would be expected; none of the expected impacts would be significant. Ichthyoplankton would suffer long-term, minor impacts from impingement and entrainment from warming water intakes and from the discharge of the cooled process waters. Long-term, minor, beneficial impacts would result from the artificial reef effect of the offshore structures and pipelines. These LNG projects are not expected to appreciably displace recreational fishing in the vicinity of the deepwater ports. Potential long-term, minor effects would also occur with respect to commercial fisheries. No impacts on shore-related recreational activities would be anticipated.

No effects on archaeological resources would be expected. Geotechnical surveys have been conducted on the preferred locations for the proposed terminal areas and pipeline routes. Local short-term minor and long-term negligible adverse effects to geological resources would be expected. Deepwater port applicants have tried to choose terminal locations where the potential for hydrocarbon accumulations were considered to be low.

Short- and long-term, minor adverse effects and short-term, minor beneficial effects would be expected on socioeconomic conditions. The proposals would not cause adverse environmental impacts or disproportionate human health effects on minority and/or low-income communities.

Long-term, minor adverse impacts on transportation would be expected because of increased vessel and helicopter traffic. No effects would be expected in connection with reliability and safety issues. Applicants use hazard identification and management techniques to minimize the potential for unanticipated events.

#### 4.8.7. Sand Dredging Projects

Multiple sand dredging projects using approximately 61 million yd³ of OCS sand have been proposed for Ship Shoal (USDOI, MMS, 2004b). Ship Shoal has an estimated 216 mi² of crest area with sand thickness >1 m. Estimates of the amount of sea bottom disturbed to remove the sand ranges from <900 ac (1.4 mi²) to >6,400 ac (10 mi²) for the three projects. Neither the sand volume nor the estimated area disturbed are significant. Modeling indicates that very large volumes of sand could be removed from Ship Shoal with no adverse effects on sensitive coastal resources.

The potential impacts from the proposed Whiskey Island Beach Nourishment and Morganza Levee Projects focus on (1) sea turtles, (2) disturbance to prehistoric and historical archaeological resources that may be present in the shallow waters of Ship Shoal, and (3) space-use conflicts on the OCS because of 25 mi of existing oil and gas pipelines that cross or border the designated sand borrow polygons. All other physical, biological, and socioeconomic resources are expected to experience minimal to no impacts from these proposed projects.

As discussed in the EA, potential impacts would be addressed by the following mitigation measures:

- (1) requiring stipulations to protect sea turtles when it is determined that there is a likelihood of sea turtle presence within the area during the dredging operation and a trailing suction hopper dredge is used;
- (2) avoiding potential historic archaeological site locations identified in both the Ship Shoal and South Pelto areas through a remote-sensing survey conducted previously;
- (3) sampling and monitoring dredge material from borrow sites to identify and protect possible prehistoric resources;
- (4) establishing a minimum "no dredge" setback distance of 1,000 ft (305 m) from existing pipelines; and
- (5) requiring the use of an electronic positioning system on the dredge vessels and transmittal of location and production information to MMS.

The potential impacts from the proposed Pelican Island and Pass La Mer to Chaland Pass dredging and the beach restoration project are expected to be similar to those for the Ship Shoal dredging projects. General mitigations were identified in the EA (USDOC, NMFS, 2003; Table 13), but specific quantitative setbacks from OCS infrastructure, such as pipelines and platforms, are expected to be part of the negotiated lease agreement and a FONSI announcement. The MMS has undertaken studies to examine the appropriateness of various setback distances that can be used for dredging operations in proximity to OCS infrastructure. The 1,000-ft (305-m) setback to be used for the Ship Shoal projects is a conservative limitation made in the absence of a specific examination of the issue.

#### 5. CONSULTATION AND COORDINATION

### 5.1. SCOPING FOR THE ENVIRONMENTAL ASSESSMENT FOR THE CENTRAL PLANNING AREA'S PROPOSED LEASE SALE 198

The MMS performs ongoing external and internal scoping in order to determine the breadth and depth necessary for environmental analysis.

External Scoping: The scoping process for this EA was formally initiated on June 3, 2005, with the Federal Register notice announcing the preparation of an EA. In the notice, MMS requested that interested parties submit comments regarding any new information or issues that should be addressed in the EA. The comment period closed on July 5, 2005. Responses were received from B. Sachau; Center for Regulatory Effectiveness; NMFS; Governor of Alabama; and State of Louisiana, Department of Environmental Quality. These comments were considered in the preparation of this EA.

Scoping and coordination efforts continue throughout the lease sale process and have been conducted since the publication of the multisale EIS:

- On January 8 and 9, 2003, public hearings were held on the Draft EIS for EPA Lease Sales 189 and 197 (USDOI, MMS, 2003b) in New Orleans, Louisiana, and Mobile, Alabama.
- The MMS held the GOM Region's annual Information Transfer Meeting fromin January 14-16, 2003. Sessions pertained to MMS's GOM OCS oil and gas program, as well as regional environmental, social, and economic concerns, and current OCS industry activities and technologies.
- The MMS co-hosted the International Offshore Pipeline Workshop on February 26-28, 2003, which brought together worldwide experience in operating and regulating offshore oil and gas activities in order to identify/disseminate pipeline issues and knowledge for continued safe and pollution-free operations.
- On June 1-3, 2003, MMS participated in the Oceanology International Americas conference in New Orleans, Louisiana. The conference incorporated the following disciplines: marine science, technology, operational oceanography, policy, and education.
- On June 4, 2003, MMS published a Notice of Preparation of an EA on proposed CPA
  Lease Sale 190. In the notice, MMS requested interested parties to submit comments
  regarding any new information or issues that should be addressed in the EA. No
  comments were received.
- In June 2003, MMS requested the Gulf States' review MMS's GOM Region Studies Development Plan for FY 2004-2006. On July 16, 2003, comments were received from the Louisiana Department of Natural Resources.
- On August 16, 2003, MMS published a Notice of Preparation of a PEA on Structure-Removal Operation in the GOM in the *Federal Register* and eight State papers. In the notice, MMS requested interested parties to submit comments regarding any new information or issues that should be addressed in the EA. Three comments were received.

- To ensure conformance with State Coastal Zone Management (CZM) program policies and local land-use plans, MMS prepares a Consistency Determination (CD) document for each affected State for each proposed OCS lease sale. On September 4, 9, and 10, 2003, MMS met with Louisiana's, Mississippi's, and Alabama's CZM groups, respectively, to discuss tiering the CD's for CPA Lease Sale 190 to the previous set of CD's prepared for CPA Lease Sale 185. Agreements as to processing and formatting followed.
- In October 2003, MMS published the EA for CPA Lease Sale 190 (USDOI, MMS, 2003c). No comments were received of the EA.
- On October 28, 2003, MMS sent the tiered CD's for CPA Lease Sale 190 to the Governors of Louisiana, Mississippi, and Alabama, and to the head of each State's CZM group. The States confirmed MMS's Consistency Statement for CPA Lease Sale 190.
- On November 18-20, 2003, MMS participated in the Thirteenth Annual Clean Gulf Conference along with consultants, responders, and Federal and State agencies. The MMS made the following presentations: "The Oil Spill Response Equipment," "Oil Spill Exercises and Drills," "Updates of the MMS Worst Case Discharge for Blowouts and Pipelines," and "Ongoing Exploration Along the US/Mexican International Boundary."
- On November 19, 2003, MMS published a Notice of Preparation of an EA on proposed WPA Lease Sale 192. In the notice, MMS requested interested parties to submit comments regarding any new information or issues that should be addressed in the EA. No comments were received.
- A workshop on social and economic topics related to the oil and gas industry was hosted by the MMS GOM Region on February 3-5, 2004, in New Orleans, Louisiana. Discussions were structured around the following topics: Industry Trends and Dynamics; Community-Level Impacts of Oil and Gas in the Gulf of Mexico Region; and Cultural Impacts of Oil and Gas Activity in the Gulf of Mexico. Information derived from the workshop will be used to shape future research projects. The proceedings will be published on the MMS Internet website in the near future.
- In March 2004, MMS published the EA for WPA Lease Sale 192 (USDOI, MMS, 2004d). No comments were received on the EA.
- In March 2004, MMS sent the tiered CD's for WPA Lease Sale 192 to the Governors of Louisiana and Texas, and to the head of each State's CZM group. The States confirmed MMS's Consistency Statement for CPA Lease Sale 192.
- On March 3, 2004, the Louisiana Sand Management Working Group, composed of Federal, State, and local authorities, academia, and industry, met to provide advice to MMS relative to the long-term use of Federal sand offshore Louisiana. Louisiana's coastal landloss problem continues at a rate of more than 25-30 mi² per year, severely affecting the storm buffering capacity and the protection that nearshore barrier islands provide to human populations, oil and gas infrastructure, inland bays, estuaries, and wetlands. A major concern expressed by Louisiana is the potential conflict created by emplacement of oil and gas infrastructure in areas of rich sand deposits. The MMS is currently evaluating the issue. The MMS evaluates each proposal for space-use conflicts, recommends mitigations for affected resources and to alleviate conflicts with existing OCS infrastructure such as pipelines and platforms. Chapter 4.1.3.2.2. of the multisale EIS discusses MMS's Sand Resources Programs.
- In May 2004, MMS held an Explosive-Severance Mitigation Workshop in New Orleans, Louisiana, with subject matter experts from MMS, NMFS, explosive contractors, and industry representatives to discuss mitigation that could be employed during decommissioning operations using explosive-cutting tools.

- On June 4, 2004, MMS published a Notice of Preparation of an EA on proposed CPA Lease Sale 194. In the notice, MMS requested interested parties to submit comments regarding any new information or issues that should be addressed in the EA. No comments were received.
- On June 4, 2004, MMS published a Notice of Preparation of an EA on proposed EPA
  Lease Sale 197. In the notice, MMS requested interested parties to submit comments
  regarding any new information or issues that should be addressed in the EA. No
  comments were received.
- On July 9, 2004, the COE released a Draft Programmatic EIS (PEIS) for the LCA with a 45-day comment period. The LCA Plan is designed to be a coordinated approach to alleviate and arrest the chronic and severe loss of wetlands along the Louisiana coastal area. The Draft PEIS envisions a range of "restoration opportunities" over the next 10 years that fall into two categories: those that divert Mississippi River water and sediment to naturally replenish threatened areas and habitats, and those that reconstruct or enhance geomorphic barriers that dampen storm waves and tidal surge, such as barrier islands and levee systems. The COE's preferred alternative, or Tentatively Selected Plan, is an ambitious synergistic combination of projects undertaking both river diversions and geomorphic restorations estimated to cost \$1.9 billion over 10 years. The DOI provided an integrated comment package on the Draft LCA Plan to the COE on August 23, 2004. The MMS provided comments on the Plan as a supplemental package in a letter dated August 26, 2004.
- On July 26, 2004, MMS met with the Florida Department of Environmental Protection in Tallahassee, Florida, to discuss the EA for EPA Lease Sale 197 and tiering the CD for the EPA Lease Sale 197 CD to the previous EPA Lease Sale 189 CD.
- On October 13, 2004, MMS held the Gulf-wide Offshore Activity Data System (GOADS) 2005 Workshop at the GOM Region. The workshop discussed and explained air emissions information collection and reporting procedures that are required from all lessees and operators in the Western GOM. The agenda included explaining the equipment activity data the operators must collect and report for calendar year 2005, the schedule for submittal of this information, the information reporting software (GOADS-2005), and a hands-on computer session to ask specific questions about this software. Under NTL 2004-G17, the activity data collected by lessees and operators will be sent to a MMS contractor for calculation of a 2005 gulf-wide emissions inventory. This inventory will be used for input into air pollution dispersion models for assessments of air quality.
- In October 2004, MMS sent the tiered CD's for CPA Lease Sale 194 to the Governors of Louisiana, Mississippi, and Alabama, and to the head of each State's CZM group. The States confirmed MMS's Consistency Statement for CPA Lease Sale 194.
- In October 2004, MMS sent the tiered CD's for EPA Lease Sale 197 to the Governors of Louisiana, Florida, Mississippi, and Alabama, and to the head of each State's CZM group. The States confirmed MMS's Consistency Statement for CPA Lease Sale 197.
- On December 1, 2004, MMS participated in the Gulf Coastal Zone Management Act (CZMA) Federal Consistency Workshop in New Orleans, Louisiana. Organized by NOAA's Office of Ocean and Coastal Resource Management (OCRM), the workshop centered on the Federal consistency reviews and requirements relating to each of the Gulf States' (i.e., Alabama, Florida, Louisiana, Mississippi, and Texas) coastal zone management plans (CZMP's) and significant Federal and State agency issues.

- The MMS held the GOM Region's semi-annual Information Transfer Meeting on January 11-13, 2005. Sessions pertained to MMS's GOM OCS oil and gas program, as well as regional environmental, social, and economic concerns, and current OCS industry activities and technologies.
- On January 19, 2004, MMS published a Notice of Preparation of an EA on proposed WPA Lease Sale 196. In the notice, MMS requested interested parties to submit comments regarding any new information or issues that should be addressed in the EA. Two comments were received.
- In March 2005, MMS published a PEA and FONSI for Structure-Removal Operations on the GOM OCS (USDOI, MMS, 2005a). Seven comments were received on the FONSI/PEA.
- In March 2005, MMS published the EA for WPA Lease Sale 196 (USDOI, MMS, 2005b). One comment was received on the EA.
- In March 2005, MMS sent the tiered CD's for WPA Lease Sale 196 to the Governors of Louisiana and Texas, and to the head of each State's CZM group. The States confirmed MMS's Consistency Statement for CPA Lease Sale 196.
- On June 28, 2005, MMS held a workshop in Houston, Texas to discuss the new guidelines for submitting archaeological surveys and reports under NTL's 2005-G07 and G10. The MMS archaeologists addressed questions and comments from industry representatives in order to clarify the new archaeological survey and report submittal requirements.

Internal Scoping: Internal scoping is an ongoing activity for all environmental projects and NEPA documents. Part of internal scoping involves reviewing resource estimates and oil-spill modeling results used in the preparation of the multisale EIS to determine if they are still valid. The MMS GOM Region's Office of Resource Evaluation reviewed the oil and gas resource projections and associated activities for CPA Lease Sale 198 and confirmed that they remain within the range of those projected by MMS for a "typical CPA lease sale." The MMS Headquarters' Oil-Spill Risk Analysis (OSRA) group confirmed that results from the OSRA model summarized in the multisale EIS and presented in a separate MMS report (USDOI, MMS, 2002d) are still valid for the proposed lease sale.

Internal scoping also requires MMS subject matter experts/analysts and NEPA coordinators to continuously update their knowledge base and incorporate three primary informational components into their analyses:

- (1) recent studies/reports;
- (2) monitoring results; and
- (3) related cumulative-impact data.

The MMS's analysts and coordinators take an active role in the preparation, execution, and peer review of studies and reports developed under MMS's Environmental Studies Program. In addition, some analysts provide expertise and are involved in additional studies and analyses conducted by other Federal/State agencies and universities concerning GOM issues and interests. The information obtained from these studies, as well as other relevant, non-MMS research, was considered by each subject matter expert in their assessment for this EA. **Appendix C** of the multisale EIS lists the GOM Region studies published from 1999-2002, while **Appendix C** of this EA lists those GOM studies published since the completion of the multisale EIS. Technical summaries for these studies are available on the MMS Internet website (<a href="http://www.gomr.mms.gov/homepg/regulate/environ/techsumm/rec\_pubs.html">http://www.gomr.mms.gov/homepg/regulate/environ/techsumm/rec\_pubs.html</a>).

In addition to hindcasting projections and estimates, MMS compliance monitoring tracks the status of mitigation and other conditions applied to approved OCS activities. The monitoring information received from field inspections, office auditing, and/or mandatory reporting is reviewed by MMS analysts. Knowledge gained through environmental compliance monitoring forms a basis for mitigation revision and future mitigation development, and was ultimately incorporated by analysts into this EA.

Cumulative analyses are prepared by MMS subject matter experts that consider activities that could occur and may adversely affect GOM resources, including proposed CPA Lease Sale 198, prior and future OCS lease sales, State oil and gas activities, and other governmental and private projects and activities. The MMS analysts are often responsible for reviewing GOM activities not associated with oil and gas operations. All information gained from cumulative analyses was considered by MMS analysts in their assessments for this EA.

#### 5.2. Consultation and Coordination Calendar

A complete description of all consultation and coordination activities and meetings is included in **Chapter 5** of the multisale EIS. A brief summary of these events follows:

#### **Multisale EIS Process**

September 12, 2001

The Call for Information/Notice of Intent (Call/NOI) for the proposed 2003-2007 CPA and WPA lease sales was published in the *Federal Register*. The required 30-day comment period closed on October 12, 2001. Additional public notices were distributed via newspaper notices, mailed notices, and the Internet. The MMS received four comment letters in response to the Call. Ten written scoping letters were received in response to the NOI.

October 25-22, 2001

The MMS held scoping meetings in Galveston and Houston, Texas; New Orleans, Louisiana; and Mobile, Alabama, to receive comments on the Draft EIS for the proposed 2003-2007 CPA and WPA lease sales. A summary of comments presented at the scoping meetings is provided in **Chapter 5.3.** of the multisale EIS.

April 15, 2002 and April 17, 2002 The MMS, by memorandum to FWS (April 15, 2002) and NOAA Fisheries (April 17, 2002), requested formal Section 7 consultation for CPA Lease Sales 185, 190, 194, 198, and 201, and WPA Lease Sales 187, 192, 196, and 200. The consultation included all aspects of oil and gas exploration, development, production, and abandonment activities. The FWS concluded that the proposed actions are not likely to jeopardize the continued existence of listed species under FWS jurisdiction (whooping crane, Gulf sturgeon, brown pelican, Alabama beach mouse, Perdido Key beach mouse, loggerhead sea turtle, piping plover, and Kemp's ridley sea turtle) and are not likely to destroy or adversely modify their designated critical habitat, if any. For each species with designated critical habitat, the adverse effects that may occur to critical habitat would be temporary in nature and of low probability. The NOAA Fisheries concluded that implementation of the proposed actions will adversely affect, but not likely jeopardize, the continued existence of the sperm whale; leatherback, green, hawksbill, Kemp's ridley, and loggerhead sea turtles; and the Gulf sturgeon.

April 30—May 2, 2002

The MMS held public hearings in Houston, Texas; New Orleans, Louisiana; and Mobile, Alabama, to receive comments on the multisale EIS for CPA Lease Sales 185, 190, 194, 198, and 201, and WPA Lease Sales 187, 192, 196, and 200. One person attended the Houston hearing, but no comments were presented. Seven people attended the New Orleans hearing. Three individuals presented comments, which are summarized in **Chapter 5.5.** of the multisale EIS. There were no attendees at the Mobile hearing.

November 2002

The MMS completed and filed the Final EIS for CPA Lease Sales 185, 190, 194, 198, and 201, and WPA Lease Sales 187, 192, 196, and 200 (multisale EIS) with USEPA. The MMS revised the document using information presented at the hearings and as a result of comments received on the Draft EIS (See **Chapter 5.7.** of the multisale EIS for a complete discussion of comments and responses.).

#### **CPA Lease Sale 198 EA Process**

June 3, 2005

The MMS published a Notice of Preparation of an EA on proposed CPA Lease Sale 198. In the notice, MMS requested interested parties to submit comments regarding any new information or issues that should be addressed in the EA. Five comments were received.

#### 6. REFERENCES

- Bedell, C. 2004. Post-storm spill response mobilization in Louisiana. In: Proceedings, Twenty-second Information Transfer Meeting, January 2003. U.S. Dept of the Interior, Minerals Management Service, Gulf of Mexico OCS Region, New Orleans, LA. OCS Study MMS 2003-073. 98 pp.
- Council on Environmental Quality (Executive Office of the President) 1997. Environmental justice: Guidance under the National Environmental Policy Act. Washington DC: Old Executive Office Building, Room 360. P. 25. [http://www.whitehourse.gov/CEQ/].
- Dimarco, S.F., M.K. Howard, W.D. Nowlin, Jr., and R.O. Reid. 2004. Subsurface, high-speed current jets in the deepwater region of the Gulf of Mexico. U.S. Dept. of the Interior, Minerals Management Service, Gulf of Mexico OCS Region, New Orleans, LA. OCS Study MMS 2004-022. 98 pp.
- Federal Register. 2004. Notice of Final NPDES General Permit for New and Existing Sources and New Dischargers in the Offshore Subcategory of the Oil and Gas Extraction Category for the Western Portion of the Outer Continental Shelf of the Gulf of Mexico (GMG290000). 69 FR 194, pp. 60, 150-60, 151
- Gagliano, S.M. 1977. Cultural resources evaluation of the northern Gulf of Mexico; Volumes 1-3. Prepared for the Bureau of Land Management (now MMS) and Office of Archaeology and Historic Preservation, National Park Service.
- Garrison, E.G., C.P. Giammona, F.J. Kelly, A.R. Tripp, and G.A. Wolf. 1989. Historic shipwrecks and magnetic anomalies of the northern Gulf of Mexico: Reevaluation of Archaeological Resources Management Zone 1. Volume I: Executive summary; Volume II: Technical narrative; Volume III: Appendices. OCS Study MMS 89-0023, 89-0024, and 89-0025.
- Geraci, J.R. and D.J. St. Aubin. 1980. Offshore petroleum resource development and marine mammals: A review and research recommendations. Marine Fisheries Review 42:1-12.
- Greenberg, J. 2005. OSV day rates. Workboat 62(6):14, June.
- Hamilton, P., J.J. Singer, E. Waddell, and K. Donahue. 2003. Deepwater observations in the northern Gulf of Mexico from in-situ current meters and PIES: Final report. Volume II: Technical report. U.S. Dept. of the Interior, Minerals Management Service, Gulf of Mexico OCS Region, New Orleans, LA. OCS Study MMS 2003-049. 95 pp.
- Hemmerling, S.A. and C.E. Colten. 2003. Environmental justice considerations in Lafourche Parish, Louisiana. U.S. Dept. of the Interior, Minerals Management Service, Gulf of Mexico OCS Region, New Orleans, LA. OCS Study MMS 2003-038.
- Lore G.L., D.A. Marin, E.C. Batchelder, W.C. Courtwright, R.P. Desselles, and R.J. Klazynski. 2001. 2000 assessment of conventionally recoverable hydrocarbon resources of the Gulf of Mexico and

- Atlantic Outer Continental Shelf as of January 1, 1999. U.S. Dept. of the Interior, Minerals Management Service, Gulf of Mexico OCS Region, New Orleans, LA. OCS Report MMS 2001-087.
- Oilnergy. 2005. Internet website: <a href="http://www.oilnergy.com">http://www.oilnergy.com</a>. June 3, 2005.
- Pearson, C.E., S.R. James, Jr., M.C. Krivor, S.D. El Darragi, and L. Cunningham. 2003. Refining and revising the Gulf of Mexico Outer Continental Shelf Region high-probability model for historic shipwrecks: Final report. Volume I: Executive summary; Volume II: Technical narrative; Volume III: Appendices. OCS Study MMS 2003-060, 2003-061, and 2003-062.
- Pritchard, P.C.H. 1997. Evolution, phylogeny, and current status. In: Lutz, P.L. and Musivk, J. A. eds. The biology of sea turtles. Boca Raton, FL: CRC Press. Pp. 1-28.
- U.S. Dept. of the Army, Corps of Engineers, New Orleans District. 2004a. Louisiana Coastal Area, Louisiana; Ecosystem Restoration Study. Main Report. Volume I.
- U.S. Dept. of the Army, Corps of Engineers, New Orleans District. 2004b. Louisiana Coastal Area, Louisiana; Ecosystem Restoration Study. Programmatic EIS. Volume II.
- U.S. Dept. of Commerce. National Marine Fisheries Service. 2003. Barataria Plaquemines Barrier Island Complex Project, Coastal Wetlands Planning, Protection, and Restoration Act (CWPPRA) Project Fed. No./BA-38, Pass La Mer to Chaland Pass and Pelican Island Environmental Assessment.
   U.S. Dept. of Commerce, National Oceanic and Atmospheric Administration, National Marine Fisheries Service, prepared by Tetra Tech EM Inc. Baton Rouge, Louisiana, December, 2003. 89 pp. + apps.
- U.S. Census Bureau, 1999. Poverty 1999. Internet website: <a href="http://www.census.gov/hhes/poverty/threshld/thresh99.html">http://www.census.gov/hhes/poverty/threshld/thresh99.html</a>.
- U.S. Dept. of Commerce. National Oceanic and Atmospheric Administration, National Marine Fisheries Service. 2004. U.S. Atlantic and Gulf of Mexico marine mammal stock assessments -- 2003. Internet website: <a href="http://www.nefsc.noaa.gov/nefsc/publications/tm/tm182/">http://www.nefsc.noaa.gov/nefsc/publications/tm/tm182/</a>.
- U.S. Dept. of the Interior, Fish and Wildlife Service, and Gulf States Marine Fisheries Commission. 1995. Gulf sturgeon (*Acipenser oxyrinchus desotoi*) recovery/management plan. Prepared by the Gulf Sturgeon Recovery/Management Task Team for the U.S. Dept. of the Interior, Fish and Wildlife Service, Southeast Region, Atlanta, GA; the Gulf States Marine Fisheries Commission, Ocean Springs, MS; and the U.S. Dept. of Commerce, National Marine Fisheries Service, Washington, DC.
- U.S. Dept. of the Interior. Minerals Management Service. 2001. Energy alternatives and the environment. U.S. Dept. of the Interior, Minerals Management Service, Herndon, VA. OCS Report MMS 2001-096.
- U.S. Dept. of the Interior. Minerals Management Service. 2002a. Outer Continental Shelf oil and gas leasing program: 2002-2007—final environmental impact statement; Volumes I and II. U.S. Dept. of the Interior, Minerals Management Service, Washington, DC. OCS EIS/EA MMS 2002-006.
- U.S. Dept. of the Interior. Minerals Management Service. 2002b. Gulf of Mexico OCS oil and gas lease sales: 2003-2007; Central Planning Area Sales 185, 190, 194, 198, and 201; Western Planning Area Sales 187, 192, 196, and 200—final environmental impact statement; Volumes I and II. U.S. Dept. of the Interior, Minerals Management Service, Gulf of Mexico OCS Region, New Orleans, LA. OCS EIS/EA MMS 2002-052.
- U.S. Dept. of the Interior. Minerals Management Service. 2002c. News Release: MMS preliminary report finds most facilities withstood Hurricane Lili; 6 platforms out of 800 with severe damage; MMS buoy provides important data. U.S. Dept. of the Interior, Minerals Management Service, Gulf of Mexico OCS Region, New Orleans, LA. October 16, 2002.
- U.S. Dept. of the Interior. Minerals Management Service. 2002d. Oil-spill risk analysis: Gulf of Mexico Outer Continental Shelf (OCS) lease sales, Central Planning Area and Western Planning Area, 2003-2007 and Gulfwide OCS Program, 2003-2042. U.S. Dept. of the Interior, Minerals Management Service, Washington, DC. OCS Report MMS 2002-032.

- U.S. Dept. of the Interior. Minerals Management Service. 2003a. Outer Continental Shelf oil spill during Hurricane Lili, Ship Shoal Block 119: Responses, fate, and effects. U.S. Dept. of the Interior, Minerals Management Service, Gulf of Mexico OCS Region, New Orleans, LA. OCS Report MMS 2003-039.
- U.S. Dept. of the Interior. Minerals Management Service. 2003b. Gulf of Mexico OCS oil and gas lease sales: 2003 and 2005; Eastern Planning Area Sales 189 and 197—final environmental impact statement. U.S. Dept. of the Interior, Minerals Management Service, Gulf of Mexico OCS Region, New Orleans, LA. OCS EIS/EA MMS 2003-020.
- U.S. Dept. of the Interior. Minerals Management Service. 2003c. Proposed OCS Lease Sale 190, Central Gulf of Mexico—environmental assessment. U.S. Dept. of the Interior, Minerals Management Service, Gulf of Mexico OCS Region, New Orleans, LA. OCS EIS/EA MMS 2003-066.
- U.S. Dept. of the Interior. Minerals Management Service. 2004a. Geological and geophysical exploration for mineral resources on the Gulf of Mexico Outer Continental Shelf; final programmatic environmental assessment. Prepared by Continental Shelf Associates, Inc. for the U.S. Dept. of the Interior, Minerals Management Service, Gulf of Mexico OCS Region, New Orleans, LA. OCS EIS/EA MMS 2004-054.
- U.S. Dept. of the Interior. Minerals Management Service. 2004b. Issuance of non-competitive leases for the use of Outer Continental Shelf sand resources from Ship Shoal, offshore central Louisiana for coastal and barrier island nourishment and hurricane levee construction—environmental assessment. U.S. Dept. of the Interior, Minerals Management Service, Herndon, VA. OCS EIS/EA MMS 2004-059.
- U.S. Dept. of the Interior. Minerals Management Service. 2004c. Preliminary infrastructure stability study, offshore Louisiana. Prepared by Baird & Associates and Research Planning, Inc for the U.S. Dept. of the Interior, Minerals Management Service, Marine Minerals Branch, Herndon, VA. OCS Report MMS 2004-019.
- U.S. Dept. of the Interior. Minerals Management Service. 2004d. Proposed OCS Lease Sale 194, Central Gulf of Mexico—environmental assessment. U.S. Dept. of the Interior, Minerals Management Service, Gulf of Mexico OCS Region, New Orleans, LA. OCS EIS/EA MMS 2004-068.
- U.S. Dept. of the Interior. Minerals Management Service. 2005a. Structure-removal operations on the Gulf of Mexico Outer Continental Shelf—programmatic environmental assessment. U.S. Dept. of the Interior, Minerals Management Service, Gulf of Mexico OCS Region, New Orleans, LA. OCS EIS/EA MMS 2005-013.
- U.S. Dept. of the Interior. Minerals Management Service. 2005b Proposed OCS Lease Sale 196, Western Gulf of Mexico—environmental assessment. U.S. Dept. of the Interior, Minerals Management Service, Gulf of Mexico OCS Region, New Orleans, LA. OCS EIS/EA MMS 2005-010.
- Würsig, B., T. Jefferson, and D. Schmidly. 2000. The marine mammals of the Gulf of Mexico. College Station, TX: Texas A&M University Press.

#### PROPOSED LEASE STIPULATIONS APPENDIX A.

One or more of nine lease stipulations will be applied to leases resulting from this lease sale on blocks shown on the map "Stipulations and Deferred Blocks, Lease Sale 198, Proposed" included in the Proposed Notice of Sale 198 Package (PNOS 198 Package). These lease stipulations are as follows:

Stipulation No. 1— Topographic Features Stipulation No. 2 — Live Bottoms Stipulation No. 3 — Military Areas Stipulation No. 4 — Blocks South of Baldwin County, Alabama Stipulation No. 5 — Law of the Sea Convention Royalty Payment Stipulation No. 6 — Protected Species Stipulation No. 7 — Limitation on Use of Seabed and Water Column in the Vicinity of the Approved Port Pelican Offshore Liquefied Natural Gas (LNG) Deepwater Port Receiving Terminal, Vermilion Area, Blocks 139 and 140 Stipulation No. 8 — Below Seabed Operations on Mississippi Canyon Block 920

Stipulation No. 9 — Limitation on Use of Seabed and Water Column in the Vicinity of the Approved Research Facility for Gas Hydrates, Mississippi Canyon, Block 118

#### STIPULATION NO. 1—TOPOGRAPHIC FEATURES

This stipulation will be included only in leases resulting from this lease sale on blocks within the areas so indicated in the Biological Stipulation Map Package for the Central Gulf of Mexico, which is available from the MMS Gulf of Mexico OCS Regional Office's Public Information Office. Please see the PNOS 198 Package for the address and telephone numbers.

The banks that cause this stipulation to be applied to blocks of the Central Gulf are:

	No Activity Zone
Bank Name	Defined by Isobath (meters)
McGrail Bank	85
Bouma Bank	85
Rezak Bank	85
Sidner Bank	85
Rankin Bank	85
Sackett Bank[2]	85
Ewing Bank	85
Diaphus Bank[2]	85
Parker Bank	85
Jakkula Bank	85
Sweet Bank[1]	85
Bright Bank	85
Geyer Bank[3]	85
MacNeil Bank[3]	82
Alderdice Bank	80
Fishnet Bank[2]	76
29 Fathom Bank	64
Sonnier Bank	55

- Only paragraph (a) of the stipulation applies. [1]
- [2] Only paragraphs (a) and b() apply.

- [3] Western Gulf of Mexico Bank with a portion of its "3-Mile Zone" in the Central Gulf of Mexico.
- (a) No activity including structures, drilling rigs, pipelines, or anchoring will be allowed within the listed isobath ("No Activity Zone" as shown in the aforementioned Biological Stipulation Map Package) of the banks as listed above.
- (b) Operations within the area shown as "1,000-Meter Zone" in the aforementioned Biological Stipulation Map Package shall be restricted by shunting all drill cuttings and drilling fluids to the bottom through a downpipe that terminates an appropriate distance, but no more than 10 meters, from the bottom.
- (c) Operations within the area shown as "1-Mile Zone" in the aforementioned Biological Stipulation Map Package shall be restricted by shunting all drill cuttings and drilling fluids to the bottom through a downpipe that terminates an appropriate distance, but no more than 10 meters, from the bottom. (Where there is a "1-Mile Zone" designated, the "1,000-Meter Zone" in paragraph (b) is not designated.)
- (d) Operations within the area shown as "3-Mile Zone" in the aforementioned Biological Stipulation Map Package shall be restricted by shunting all drill cuttings and drilling fluids from development operations to the bottom through a downpipe that terminates an appropriate distance, but no more than 10 meters, from the bottom.

#### STIPULATION No. 2—LIVE BOTTOMS

This stipulation will be included only in leases resulting from this lease sale as shown on the map "Stipulations and Deferred Blocks, Lease Sale 198" included in the PNOS 198 Package.

For the purpose of this stipulation, "live bottom areas" are defined as seagrass communities; or those areas which contain biological assemblages consisting of such sessile invertebrates as sea fans, sea whips, hydroids, anemones, ascidians, sponges, bryozoans, or corals living upon and attached to naturally occurring hard or rocky formations with rough, broken, or smooth topography; or areas whose lithotope favors the accumulation of turtles, fishes, and other fauna.

Prior to any drilling activities or the construction or placement of any structure for exploration or development on this lease, including, but not limited to, anchoring, well drilling, and pipeline and platform placement, the lessee will submit to the Regional Director (RD) a live-bottom survey report containing a bathymetry map prepared utilizing remote-sensing techniques. The bathymetry map shall be prepared for the purpose of determining the presence or absence of live bottoms that could be impacted by the proposed activity. This map shall encompass such an area of the seafloor where surface disturbing activities, including anchoring, may occur.

If it is determined that the live bottoms might be adversely impacted by the proposed activity, the RD will require the lessee to undertake any measure deemed economically, environmentally, and technically feasible to protect the pinnacle area. These measures may include, but are not limited to, the following:

- (a) the relocation of operations; and
- (b) the monitoring to assess the impact of the activity on the live bottoms.

#### STIPULATION No. 3—MILITARY AREAS

This stipulation will be included only in leases resulting from this lease sale located within the Warning Areas and Eglin Water Test Areas 1 and 3, as shown on the map "Stipulations and Deferred Blocks, Lease Sale 198" included in the PNOS 198 Package.

(a) Hold and Save Harmless

Whether compensation for such damage or injury might be due under a theory of strict or absolute liability or otherwise, the lessee assumes all risks of damage or injury to persons

or property, which occur in, on, or above the Outer Continental Shelf (OCS), to any persons or to any property of any person or persons who are agents, employees, or invitees of the lessee, its agents, independent contractors, or subcontractors doing business with the lessee in connection with any activities being performed by the lessee in, on, or above the OCS, if such injury or damage to such person or property occurs by reason of the activities of any agency of the United States Government, its contractors or subcontractors, or any of its officers, agents or employees, being conducted as a part of, or in connection with, the programs and activities of the command headquarters listed in the following table.

Notwithstanding any limitation of the lessee's liability in section 14 of the lease, the lessee assumes this risk whether such injury or damage is caused in whole or in part by any act or omission, regardless of negligence or fault, of the United States, its contractors or subcontractors, or any of its officers, agents, or employees. The lessee further agrees to indemnify and save harmless the United States against all claims for loss, damage, or injury sustained by the lessee, or to indemnify and save harmless the United States against all claims for loss, damage, or injury sustained by the agents, employees, or invitees of the lessee, its agents, or any independent contractors or subcontractors doing business with the lessee in connection with the programs and activities of the aforementioned military installation, whether the same be caused in whole or in part by the negligence or fault of the United States, its contractors, or subcontractors, or any of its officers, agents, or employees and whether such claims might be sustained under a theory of strict or absolute liability or otherwise.

#### (b) Electromagnetic Emissions

The lessee agrees to control its own electromagnetic emissions and those of its agents, employees, invitees, independent contractors or subcontractors emanating from individual designated defense warning areas in accordance with requirements specified by the commander of the command headquarters listed in the following table to the degree necessary to prevent damage to, or unacceptable interference with, Department of Defense flight, testing, or operational activities, conducted within individual designated warning areas. Necessary monitoring control, and coordination with the lessee, its agents, employees, invitees, independent contractors or subcontractors, will be effected by the commander of the appropriate onshore military installation conducting operations in the particular warning area; provided, however, that control of such electromagnetic emissions shall in no instance prohibit all manner of electromagnetic communication during any period of time between a lessee, its agents, employees, invitees, independent contractors or subcontractors and onshore facilities.

#### (c) Operational

The lessee, when operating or causing to be operated on its behalf, boat, ship, or aircraft traffic into the individual designated warning areas shall enter into an agreement with the commander of the individual command headquarters listed in the following list, upon utilizing an individual designated warning area prior to commencing such traffic. Such an agreement will provide for positive control of boats, ships, and aircraft operating into the warning areas at all times.

#### **Warning and Water Test Areas**

#### **Command Headquarters**

W-59

Naval Air Station JRB 159 Fighter Wing 400 Russell Avenue, Box 27 Building 285 New Orleans, Louisiana 70143-0027

Telephone: (504) 391-8696

W-92 **Naval Air Station** 

> Air Operations Department Air Traffic Division/Code 52 400 Russell Avenue, Building 1 New Orleans, Louisiana 70143-0027

Telephone: (504) 678-3101

147 OG/DOV W-147

14657 Sneider Street

Houston, Texas 77034-5586 Telephone (281) 929-2142

Eglin Water Test Areas 1 and 3 Air Armament Center

> Attention: Mr. Robert J. Arnold **Encroachment Committee Chairman** 101 West "D" Avenue, Suite 222 Eglin AFB, Florida 32542-5492 Telephone: (850) 882-5362

W-155 Chief, Naval Air Training (For Agreement and for Filing Plans)

Attention: Code N332

(ATC and Air Space Management)

Naval Air Station

Corpus Christi, Texas 78419-5100

Telephone: (361) 961-2503

W-155 Fleet Area Control & Surveillance (Current Operational Control) Attention: Facility (FACSFAC)

**Operations Department** 

NAS Pensacola

1860 Perimeter Road, Building 3963

NASP 32508-5217

Telephone: (850) 452-4671

W-453 Air National Guard—CRTC

> 4715 Hews Avenue, Building 1 Gulfport, Mississippi 39507-4324

Telephone: (228) 214-6026

#### STIPULATION No. 4—BLOCKS SOUTH OF BALDWIN COUNTY, ALABAMA

This stipulation will be included only in leases resulting from this lease sale on blocks south of and within 15 miles of Baldwin County, Alabama, as shown on the map "Stipulations and Deferred Blocks, Lease Sale 198" included in the PNOS 198 Package.

In order to minimize visual impacts from development operations on this block, you will contact lessees and operators of leases in the vicinity prior to submitting a Development Operations Coordination Document (DOCD) to determine if existing or planned surface production structures can be shared. If feasible, your DOCD should reflect the results of any resulting sharing agreement, propose the use of subsea technologies, or propose another development scenario that does not involve new surface structures.

If you cannot formulate a feasible development scenario that does not call for new surface structure(s), your DOCD should ensure that they are the minimum necessary for the proper development of the block and that they will be constructed and placed, using orientation, camouflage, or other design measures, to limit their visibility from shore.

The MMS will review and make decisions on your DOCD in accordance with applicable Federal regulations and MMS policies, and in consultation with the State of Alabama (Geological Survey/Oil and Gas Board).

#### STIPULATION No. 5—LAW OF THE SEA CONVENTION ROYALTY PAYMENT

This stipulation will be included only in leases resulting from this lease sale beyond the United States (U.S.) Exclusive Economic Zone (EEZ) in the area formerly known as the Western Gap, as shown on the map "Stipulations and Deferred Blocks, Lease Sale 198" included in the PNOS 198 Package.

If the U.S. becomes a party to the 1982 Law of the Sea Convention (Convention) prior to or during the life of a lease issued by the U.S. on a block or portion of a block located beyond the U.S. EEZ and subject to such conditions that the Senate may impose through its constitutional role of advise and consent, then the following royalty payment lease provisions will apply to the lease so issued, consistent with Article 82 of the Convention:

- (1) The Convention requires payments annually by coastal States party to the Convention with respect to all production at a site after the first five years of production at that site. Any such payments will be made by the U.S. Government and not the lessee.
- (2) For the purpose of this stipulation regarding payments by the lessee to the U.S., a site is defined as an individual lease whether or not the lease is located in a unit.
- (3) For the purpose of this stipulation, the first production year begins on the first day of commercial production (excluding test production). Once a production year begins it shall run for a period of 365 days whether or not the lease produces continuously in commercial quantities. Subsequent production years shall begin on the anniversary date of first production.
- (4) If total lease production during the first five years following first production exceeds the total royalty suspension volume(s) provided in the lease terms, or through application and approval of relief from royalties, the following provisions of this stipulation will not apply. If after the first five years of production but prior to termination of this lease, production exceeds the total royalty suspension volume(s) provided in the lease terms, or through application and approval of relief from royalties, the following provisions of this stipulation will no longer apply effective the day after the suspension volumes have been produced.
- (5) If, in any production year after the first five years of lease production, due to lease royalty suspension provisions or through application and approval of relief from royalties, no lease production royalty is due or payable by the lessee to the U.S., then the lessee will be required to pay, as stipulated in paragraph 9 below, Convention-related royalty in the following amount so that the required Convention payments may be made by the U.S. Government as provided under the Convention:
  - (a) In the sixth year of production, one percent of the value of the sixth year's lease production saved, removed, or sold from the leased area;
  - (b) After the sixth year of production, the Convention-related royalty payment rate shall increase by one percent for each subsequent year until the twelfth year and shall remain at seven percent thereafter until lease termination.
- (6) If the U.S. becomes a party to the Convention after the fifth year of production from the lease, and a lessee is required, as provided herein, to pay Convention-related royalty, the amount of the royalty due will be based on the above payment schedule as determined from first production. For example, U.S. accession to the Convention in the tenth year of lease production would result in a Convention-

- related royalty payment of five percent of the value of the tenth year's lease production, saved, removed, or sold from the lease. The following year, a payment of six percent would be due, and so forth as stated above, up to a maximum of seven percent per year.
- (7) If, in any production year after the first five years of lease production, due to lease royalty suspension provisions or through application and approval of relief from royalties, lease production royalty is paid but is less than the payment provided for by the Convention, then the lessee will be required to pay to the U.S. government the Convention-related royalty in the amount of the shortfall.
- (8) In determining the value of production from the lease if a payment of Convention-related royalty is to be made, the provisions of the lease and applicable regulations shall apply.
- (9) The Convention-related royalty payment(s) required under paragraphs 5 through 7 of this stipulation, if any, shall not be paid monthly but shall be due and payable to MMS on or before 30 days after the expiration of the relevant production lease year.
- (10) The lessee will receive royalty credit in the amount of the Convention-related royalty payment required under paragraphs 5 through 7 of this stipulation, which will apply to royalties due under the lease for which the Convention-related royalty accrued in subsequent periods as non-Convention related royalty payments become due.
- (11) Any lease production for which the lessee pays no royalty other than a Convention-related requirement, due to lease royalty suspension provisions or through application and approval of relief from royalties, will count against the lease's applicable royalty suspension or relief volume.
- (12) The lessee will not be allowed to apply or recoup any unused Convention-related credit(s) associated with a lease that has been relinquished or terminated.

#### STIPULATION No. 6—PROTECTED SPECIES

This stipulation will be included in all leases resulting from this lease sale.

To reduce the potential taking of Federally protected species (e.g., sea turtles, marine mammals, Gulf sturgeon, and other listed species):

- (a) The MMS will condition all permits issued to lessees and their operators to require them to collect and remove flotsam resulting from activities related to exploration, development, and production of this lease.
- (b) The MMS will condition all permits issued to lessees and their operators to require them to post signs in prominent places on all vessels and platforms used as a result of activities related to exploration, development, and production of this lease detailing the reasons (legal and ecological) why release of debris must be eliminated.
- (c) The MMS will require that vessel operators and crews watch for marine mammals and sea turtles, reduce vessel speed to 10 knots or less when assemblages of cetaceans are observed and maintain a distance of 90 meters or greater from whales, and a distance of 45 meters or greater from small cetaceans and sea turtles.
- (d) The MMS will require that all seismic surveys employ mandatory mitigation measures including the use of a 500-meter "exclusion zone" based upon the appropriate water depth, ramp-up and shut-down procedures, visual monitoring and reporting. Seismic operations must immediately cease when certain marine mammals are detected within the 500-meter exclusion zone. Ramp-up procedures

- and seismic surveys may be initiated only during daylight unless alternate monitoring methods approved by MMS are used.
- (e) The MMS will require lessees and operators to instruct offshore personnel to immediately report all sightings and locations of injured or dead protected species (marine mammals and sea turtles) to the appropriate stranding network. If oil and gas industry activity is responsible for the injured or dead animals (e.g. because of a vessel strike), the responsible parties should remain available to assist the stranding network. If the injury or death was caused by a collision with your vessel, you must notify MMS within 24 hours of the strike.
- (f) The MMS will require oil spill contingency planning to identify important habitats, including designated critical habitat, used by listed species (e.g. sea turtle nesting beaches, piping plover critical habitat), and require the strategic placement of spill cleanup equipment to be used only by personnel trained in less-intrusive cleanup techniques on beach and bay shores.

Lessees and operators will be instructed how to implement these mitigation measures in Notices to Lessees and Operators.

# STIPULATION NO. 7—LIMITATION ON USE OF SEABED AND WATER COLUMN IN THE VICINITY OF THE APPROVED PORT PELICAN OFFSHORE LIQUEFIED NATURAL GAS (LNG) DEEPWATER PORT RECEIVING TERMINAL, VERMILION AREA, BLOCKS 139 AND 140

This stipulation will be included in any lease resulting from this lease sale on Vermilion Area, Blocks 139 and/or 140.

- (a) In accordance with Federal deepwater port regulations at 33 CFR Subchapter NN, the U.S. Department of Transportation's Maritime Administration has approved the application for the licensing of the Port Pelican deepwater port project, which is planned to include a liquefied natural gas (LNG) receiving facility located wholly within Vermilion Area, Block 140. The U.S. Coast Guard may establish an enforceable safety zone around a deepwater port that would extend 500 meters from the outermost points of the proposed LNG receiving facility. Lessee(s) agrees that all oil and gas exploration and development activities on or above the seabed, as well as other non-LNG related activities, are not allowed within the safety zone after facility construction has commenced.
- Since the exact location and footprint of the proposed LNG receiving facility will not have been determined at the time this oil and gas lease is issued, the lease is subject to an 800-meter oil and gas exclusion area for the seabed and water column surrounding the center point of the proposed Port Pelican facility, i.e., within a circle extending 800 meters from the point at latitude north 29 degrees, 01.3 minutes; longitude west 92 degrees, 32.0 minutes (see attached map). Prior to commencement of LNG port construction activities, MMS may permit, in consultation with the U.S. Coast Guard, oil- and gas-related activities within the 800-meter zone as long as the activities (exploration drilling, seismic surveys, or subsea completions that don't/won't interfere with the LNG port facility) are commenced and completed before construction of the Port Pelican LNG facility begins. However, after commencement of facility construction, exploration and development drilling must take place from outside the 800-meter zone using directional drilling or other techniques. This 800-meter restriction area includes portions of Vermilion Area Blocks 139 and 140, and this restriction will apply therein until final emplacement of the Port Pelican LNG facility, or until withdrawal/cancellation of the project. After emplacement, consistent with Coast

Guard authority, the final restriction area will be reduced to 500 meters surrounding the outermost points of the emplaced facility and restrictions will apply as previously noted in paragraph (a) herein.

(c) For additional information and coordination, contact

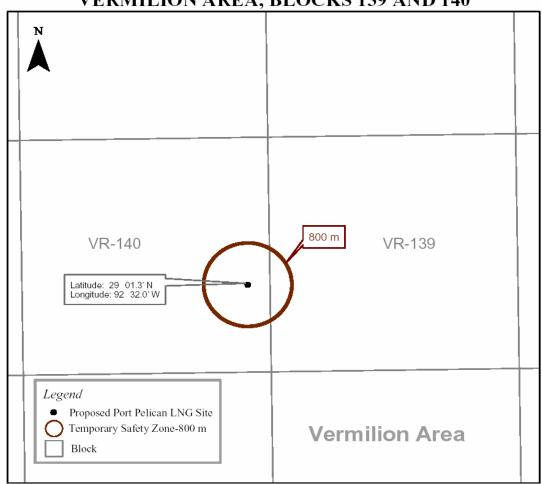
Commandant, U.S. Coast Guard (G-MSO-5) 2100 Second Street, SW Washington, DC 20593-0001

(d) For information regarding the Port Pelican application and its supporting information, use the United States Department of Transportation's (USDOT) Docket Management System (DMS) found at http://dms.dot.gov. The DMS number for the Port Pelican project is USCG-2002-14134.

## UNITED STATES DEPARTMENT OF INTERIOR MINERALS MANAGEMENT SERVICE GULF OF MEXICO OCS REGION

Blocks with LNG Stipulation

#### **VERMILION AREA, BLOCKS 139 AND 140**



### STIPULATION No. 8—BELOW SEABED OPERATIONS ON MISSISSIPPI CANYON BLOCK 920

This stipulation will be included only in a lease resulting from this sale on Mississippi Canyon Block 920.

The lessee agrees that no activity including, but not limited to, construction and use of structures, operation of drilling rigs, laying of pipelines, and/or anchoring will occur or be located on the seabed or in the water column above or within any portion of this lease. All activities on the seabed surface or within the water column that are part of exploration, development, and production activities or operations for Mississippi Canyon Block 920 must take place from outside the lease by the use of directional drilling or other techniques.

## STIPULATION No. 9—LIMITATION ON USE OF SEABED AND WATER COLUMN IN THE VICINITY OF THE APPROVED RESEARCH FACILITY FOR GAS HYDRATES, MISSISSIPPI CANYON, BLOCK 118

(This stipulation will be included in any lease awarded for Mississippi Canyon Block 118 resulting from this lease sale.)

Congress authorized the establishment of marine mineral research centers, including the Center for Marine Resources and Environmental Technology (CMRET) at the University of Mississippi to conduct applied research on marine mineral resources under the Marine Mineral Resources Research Act of 1996. Oversight of the CMRET was given to MMS in 1998 because of the agency's responsibility for mineral leasing on the OCS.

The CMRET has established a semi-permanent gas hydrate monitoring station (observatory) in Mississippi Canyon Block 118 adjacent to known gas hydrate deposits and active gas vents. The observatory, installed in the summer and fall of 2005, may be fully operational in 2006. The area containing the instruments for the observatory is bounded on the south by the southern boundary of MC Block 118 (28° 50.667'), the north by 28° 52.667', the east by 88° 28.333' and the west by 88° 30.167.' It will include a number of sensors placed beneath the seafloor, on the seafloor, and suspended in the water column up to 660 feet above the seafloor. These sensors may include, but may not be limited to: (1) a borehole up to 500 feet beneath the seafloor with seismic instruments, (2) a borehole up to 660 feet beneath the seafloor with pore fluid circulation instruments, (3) a set of four horizontal arrays of seismic instruments extending 1,300 feet east, west, north, and south from the borehole in (1), (4) a seismic instrument array extending 660 feet into the water column from the seafloor, (5) an oceanographic instrument array extending 660 feet into the water column from the seafloor, (6) a data collection buoy mooring system extending up the water column to within 660 feet of the sea surface, and (7) batteries and various data collection instruments on the seafloor. Data-collecting activities lasting one day will occur several times a year on the water over the block. This involves a ship that raises a submerged data buoy in the south-central part of the block and downloads data from the monitoring station.

Lessee(s) agrees that all oil and gas exploration and development activities on or above the seabed are not allowed within the area of the observatory as described in this stipulation and depicted in the attached map until after completion of the gas hydrates monitoring study and removal of the observatory facilities.

For additional information and coordination, contact: Dr. J. Robert Woolsey, Director Center for Marine Resources and Environmental Technology 220 Old Chemistry Building University of Mississippi University, MS 38677 (662) 915-7320

### APPENDIX B. NOTICES TO LESSEES AND OPERATORS (NOVEMBER 2002—PRESENT)

NTL Number	Effective Date	Title  Revised North American Datum 83 Implementation Plan for the Gulf of Mexico	
2002-G12	November 4, 2002		
2002-N13	November 1, 2002	Drilling and Well Permit and Reporting Forms	
2002-G15	December 20, 2002	Coastal Zone Management Program Requirements for OCS ROW Pipeline Applications	
2003-G03	January 23, 2003	Remotely Operated Vehicle Surveys in Deepwater	
2003-G05	February 15, 2003	Procedures for Submission, Inspection and Selection of Geophysical Data and Information Collected Under a Permit and Processed or Reprocessed by a Permittee or a Third Party	
2003-G02	March 3, 2003	Ultimate Recovery Abandonment and Bypassing of Zones	
2003-N03	March 7, 2003	Performance Measures for OCS Operators and Form MMS-131	
2003-N04	May 9, 2003	Extension of Lease Terms by Production in Paying Quantities	
2003-N06	June 17, 2003	Supplemental Bond Procedures	
2003-G10	June 19, 2003	Vessel Strike Avoidance and Injured/Dead Protected Species Reporting	
2003-G11	June 19, 2003	Marine Trash and Debris Awareness and Elimination	
2003-G16	August 15, 2003	Assessment of Existing OCS Platforms	
2003-G17	August 27, 2003	Guidance for Submitting Exploration Plans and Development Operations Coordination Documents	
2003-G20	January 1, 2004	Gas Volume Statement Requirements	
2004-N01	January 12, 2004	Revised Assessment Matrix	
2004-G02	January 27, 2004	Military Warning and Water Test Areas	
2004-G03	February 6, 2004	Notification and Confirmation of Deep Gas Royalty Relief	
2004-G01	March 1, 2004	Implementation of Seismic Survey Mitigation Measures and Protected Species Observer Program	

NTL Number	Effective Date	Title	
2004-G04	March 7, 2004	Standard Reporting Period for the Well Activity Report	
2004-G05	April 1, 2004	Biologically Sensitive Areas of the Gulf of Mexico	
2004-G06	April 5, 2004	Structure Removal Operations	
2004-G07	April 20, 2004	Well Records Submittal	
2004-G08	April 21, 2004	Flaring and Venting Approval Guidelines	
2004-G11	May 3, 2004	Clarification of Deep Gas Royalty Relief Regulation Regarding Natural Gas Liquids and Pipeline (Retrograde) Condensate	
2004-G09	May 17, 2004	Policies for Shutting-In Producible Wells During Rig Moves	
2004-G10	June 1, 2004	Implementation of the eWell Permitting and Reporting System	
2004-G07 Addendum 1	June 1, 2004	Change of MMS Contractor Receiving Digital Well Log Drilling Records and Additional Well Log Curves to Submit	
2004-N03	July 26, 2004	Directional and Inclination Survey Data Submission Requirements	
2004-G12	June 21, 2004	Clarification of Deep Gas Royalty Suspension Provision in Lease Instrument Relating to Sidetrack Completions	
2004-G13	June 22, 2004	Replacing Deep Gas Royalty Relief Provisions in Lease Instrument With Regulatory Deep Gas Royalty Relief Provisions	
2004-N04	June 25, 2004	Data and Information to be Made Available to the Public	
2004-G15	August 10, 2004	Application of the Deep Gas Royalty Relief Rule to Leases Issued from 2001 through 2003	
2004-G16	August 19, 2004	Suspensions of Operations (SOO's) for Drilling Ultra-Deep Wells Under Salt Sheets	
2004-G17	September 10, 2004	Production Activities Information Collection and Reporting for Calculations of Air Emissions in the Western Gulf of Mexico	
2004-G18	October 4, 2004	Damage Caused by Hurricane Ivan	
2004-G22	December 1, 2004	Drilling Windows, Eastern Gulf of Mexico	
2005-G01	January 6, 2005	Monitoring Bypassed Safety Devices	

NTL Number	Effective Date	Title	
2005-G03	January 25, 2005	Lease Extension Because of Hurricane Ivan	
2005-G04	March 1, 2005	Flaring and Venting Regulations	
2005-N02	March 2, 2005	Performance Measures for OCS Operators and Form MMS-131	
2005-G05	April 30, 2005	Deepwater Ocean Current Monitoring on Floating Facilities	
2005-G06	May 26, 2005	Hurricane and Tropical Storm Evacuation and Production Curtailment Statistics	
2005-G08	May 31, 2005	Contact with District Offices and the Pipeline Section Outside Regular Work Hours	
2005-G09	June 1, 2005	Static Casing Pressures Less Than 100 psig	
2005-G07	July 1, 2005	Archaeological Resource Surveys and Reports	
2005-G10	July 1, 2005	Revisions to the List of OCS Lease Blocks Requiring Archaeological Resource Surveys and Reports	

## APPENDIX C. PUBLICATIONS OF THE ENVIRONMENTAL STUDIES PROGRAM, GULF OF MEXICO OCS REGION (NOVEMBER 2002—PRESENT)

Study Number	Title		
2002-055	Northeastern Gulf of Mexico Chemical Oceanography and Hydrography Study, Synt Report		
2002-063	Deepwater Program: Northern Gulf of Mexico Continental Slope Habitats and Benthi Ecology; Year 2: Interim Report		
2002-064	Lagrangian Study of Circulation, Transport, and Vertical Exchange in the Gulf of Mexico		
2002-072	Effect of the Oil and Gas Industry on Commuting and Migration Patterns in Louisiana: 1960-1990		
2002-073	Emissions Inventories of OCS Production and Development Activities in the Gulf of Mexico, Final Report		
2002-077	Offshore Petroleum Platforms: Functional Significance for Larval Fish Across Longitudinal and Latitudinal Gradients		
2002-078	Deepwater Program: Bluewater Fishing and OCS Activity, Interactions Between the Fishing and Petroleum Industries in Deepwaters of the Gulf of Mexico, Final Report		
2003-004	Dynamics of the Oil and Gas Industry in the Gulf of Mexico: 1980-2000, Final Report		
2003-005	Proceedings: Twenty-first Annual Gulf of Mexico Information Transfer Meeting, January 2002		
2003-009	Rigs and Reefs: A Comparison of the Fish Communities at Two Artificial Reefs, a Production Platform, and a Natural Reef in the Northern Gulf of Mexico; Final Report		
2003-018	Modeling the Economic Impacts of Offshore Oil and Gas Activities in the Gulf of Mexico: Methods and Applications		
2003-022	Labor Demand in the Offshore Oil and Gas Industry in the 1990's: The Louisiana Case		
2003-029	Importance of Zooplankton in the Diets of Blue Runner (Caranx crysos) Near Offshor Petroleum Platforms in the Northern Gulf of Mexico		
2003-030	Workshop on Deepwater Environmental Studies Strategy: A Five-Year Follow-Up and Planning for the Future; May 29-31, 2002		
2003-031	Long-Term Monitoring at the East and West Flower Garden Banks National Marine Sanctuary, 1998-2001; Final Report		

Study Number	Title			
2003-038	B Environmental Justice Considerations in Lafourche Parish, Louisiana			
2003-040	Marine and Coastal Fishes Subject to Impingement by Cooling-Water Intake Systems in the Northern Gulf of Mexico: An Annotated Bibliography			
2003-041	Changing Patterns of Ownership and Control in the Petroleum Industry: Implications on the Market for Oil and Gas Leases in the Gulf of Mexico OCS Region, 1983-1999			
2003-048 2003-049	Deepwater Observations in the Northern Gulf of Mexico from In-situ Current Meters and PIES Volume I: Executive Summary Volume II: Technical Report			
2003-060 2003-061 2003-062	Refining and Revising the Gulf of Mexico Outer Continental Shelf Region High-Probabile Model for Historic Shipwrecks, Final Report Volume I: Executive Summary Volume II: Technical Narrative Volume III: Appendices			
2003-063	Historical Reconstruction of the Contaminant Loading and Biological Responses in the Centri Gulf of Mexico Shelf Sediments			
2003-065	Preparation of an Interactive Key for Northern Gulf of Mexico Polychaete Taxonomy Employi the DELTA/INTKEY System, FiInal Report			
2003-069	Sperm Whale Seismic Study in the Gulf of Mexico, Annual Report: Year 1			
2003-70	Explosive Removal of Offshore Structures – Information Synthesis Report			
2003-072	Selected Aspects of the Ecology of the Continental Slope Fauna of the Gulf of Mexico: A Synopsis of the Northern Gulf of Mexico Continental Slope Study, 1983-1988			
2003-073	Proceedings: Twenty-Second Annual Gulf of Mexico Information Transfer Meeting, January 2003			
2003-074	Modeling and Data Analyses of Circulation Processes in the Gulf of Mexico, Final Report			
2004-009	Long-Term Oil and Gas Structure Installation and Removal Forecasting in the Gulf of Mexico A Decision- and Resource-Based Approach			
2004-013	Intermediate Depth Circulation in the Gulf of Mexico: PALACE Float Results for the Gulf of Mexico Between April 1998 and March 2002			
2004-015	Minerals Management Service Environmental Studies Program: A History of Biological Investigations in the Gulf of Mexico, 1973-2000			
2004-016	Fiscal System Analysis: Concessionary and Contractual Systems Used in Offshore Petroleum Arrangements			

Study Number	Title			
2004-017	Cross-Shelf Exchange Processes and the Deepwater Circulation of the Gulf of Me Dynamical Effects of Submarine Canyons and Interactions of Loop Current Eddies Topography, Final Report			
2004-022	Subsurface, High-Speed Current Jets in the Deepwater Region of the Gulf of Mexico, Fina Report			
2004-027	Deepwater Program: OCS-Related Infrastructure in the Gulf of Mexico Fact Book			
2004-036	Observational and Predictive Study of Inner Shelf Currents over the Louisiana-Texas Shelf			
2004-040	Strong Mid-Depth Currents and a Deep Cyclonic Gyre in the Gulf of Mexico			
2004-041	Economic Impact in the U.S. of Deepwater Projects: A Survey of Five Projects			
2004-047	Supply Network for Deepwater Oil and Gas Development in the Gulf of Mexico: An Empirical Analysis of Demand for Port Services, Final Report			
2004-049 2004-050	History of the Offshore Oil and Gas Industry in Southern Louisiana: Interim Report Volume I: Papers on the Evolving Offshore Industry Volume II: Bayou Lafourche—An Oral History of the Development of the Oil and Gas			
2004-051	Industry Volume III: Samples of Interviews and Ethnographic Preferences			
2004-052	Effects of Changes in Oil and Gas Prices and State Offshore Petroleum Production on the Louisiana Economy, 1969-1999			
2004-057	Labor Migration and the Deepwater Oil Industry			
2004-060	Boundary Layer Study in the Western and Central Gulf of Mexico			
2004-063	High-Resolution Integrated Hydrology-Hydrodynamic Model: Development and Application to Barataria Basin, Louisiana			
2004-067	Sperm Whale Seismic Study in the Gulf of Mexico, Annual Report: Year 2			
2004-070	User's Guide for the 2005 Gulfwide Offshore Activities Data System (GOADS-2005): Final Report			
2004-071	Data Quality Control and Emissions Inventories of OCS Oil and Gas Production Activities in the Breton Area of the Gulf of Mexico			
2004-072	Gulfwide Emission Inventory for the Regional Haze and Ozone Modeling Effort			
2005-008	Visibility and Atmospheric Dispersion Capability over the Northern Gulf of Mexico: Estimates and Observations of Boundary Layer Parameters			

Study Number	Title			
2005-009	Interactions Between Migrating Birds and Offshore Oil and Gas Platforms in the Northern Gulf of Mexico: Final Report			
2005-012	Potential Spatial and Temporal Vulnerability of Pelagic Fish Assemblages in the Gulf of Mexico to Surface Oil Spills Associated with Deepwater Petroleum Development			
2005-16	Workshop on Socioeconomic Research Issues for the Gulf of Mexico OCS Region, February 2004			
2005-019	Effects of Oil and Gas Development: A Current Awareness Bibliography 2000-2004			
2005-029	Modeling Structure Removal Processes in the Gulf of Mexico			
2005-031	Climatology of Ocean Features in the Gulf of Mexico			
2005-032	Understanding the Processes that Maintain the Oxygen Levels in the Deep Gulf of Mexic Synthesis Report			
2005-038	Characterization of Algal-Invertebrate Mats at Offshore Platforms and the Assessment of Methods for Artificial Substrate Studies			
2005-039	Aspects of the Louisiana Coastal Current			
2005-044	Relative Contribution of Produced Water Discharge Oxygen Demand in the Development of Hypoxia			



#### The Department of the Interior Mission

As the Nation's principal conservation agency, the Department of the Interior has responsibility for most of our nationally owned public lands and natural resources. This includes fostering sound use of our land and water resources; protecting our fish, wildlife, and biological diversity; preserving the environmental and cultural values of our national parks and historical places; and providing for the enjoyment of life through outdoor recreation. The Department assesses our energy and mineral resources and works to ensure that their development is in the best interests of all our people by encouraging stewardship and citizen participation in their care. The Department also has a major responsibility for American Indian reservation communities and for people who live in island territories under U.S. administration.



#### **The Minerals Management Service Mission**

As a bureau of the Department of the Interior, the Minerals Management Service's (MMS) primary responsibilities are to manage the mineral resources located on the Nation's Outer Continental Shelf (OCS), collect revenue from the Federal OCS and onshore Federal and Indian lands, and distribute those revenues.

Moreover, in working to meet its responsibilities, the **Offshore Minerals Management Program** administers the OCS competitive leasing program and oversees the safe and environmentally sound exploration and production of our Nation's offshore natural gas, oil and other mineral resources. The MMS **Minerals Revenue Management** meets its responsibilities by ensuring the efficient, timely and accurate collection and disbursement of revenue from mineral leasing and production due to Indian tribes and allottees, States and the U.S. Treasury.

The MMS strives to fulfill its responsibilities through the general guiding principles of: (1) being responsive to the public's concerns and interests by maintaining a dialogue with all potentially affected parties and (2) carrying out its programs with an emphasis on working to enhance the quality of life for all Americans by lending MMS assistance and expertise to economic development and environmental protection.

