#### U.S. Fish and Wildlife Service Notification Clause

Equal opportunity to participate in, and benefit from programs and activities of the U.S. Fish and Wildlife Service is available to all individuals regardless of physical or mental disability. For information please contact the U.S. Department of the Interior, Office for Equal Opportunity, 1849 C Street, N.W., Washington, D.C. 20240.

#### U.S. Fish and Wildlife Service Notice

Comprehensive conservation plans provide long-term guidance for management decisions; set forth goals, objectives, and strategies needed to accomplish refuge purposes; and, identify the Fish and Wildlife Service's best estimate of future needs. These plans detail program planning levels that are sometimes substantially above current budget allocations and, as such, are primarily for Service strategic planning and program prioritization purposes. The plans do not constitute a commitment for staffing increases, operational and maintenance increases, or funding for future land acquisition."

## CAMERON PRAIRIE NATIONAL WILDLIFE REFUGE

#### **COMPREHENSIVE CONSERVATION PLAN**





#### FISH AND WILDLIFE SERVICE SOUTHEAST REGION MARCH 2006

SUBMITTED BY:	//S// Glenn Harris GLENN HARRIS, REFUGE MANAGER	DATE:	12/21/05
CONCUR:	//S// Donald J. Voros  DONALD J. VOROS, COMPLEX REFUGE MANAGER	DATE:	12/21/05
CONCUR:	//S// Lou Hinds LOULHINDS, REFUGE SUPERVISOR	DATE:	2/23/06
concur:	//S// Bud Oliveira	DATE:	2/23/06
APPROVED BY:	//S// Cynthia Dohner	DATE:	3/2/00



_	OMPREHENSIVE CONSERVATION PLAN	1
	BACKGROUND	
	United States Fish and Wildlife Service	
	The National Wildlife Refuge System	1
	National Wildlife Refuge System Improvement Act of 1997	
	Cameron Prairie National Wildlife Refuge Comprehensive Conservation Plan	
	Purpose and Need for Plan	
	Legal Policy Context	3
	Relationship to State Wildlife Agency	4
	Ecosystem Context	4
	Overview	4
	Lower Mississippi River Ecosystem Priorities	6
	Texas Gulf Coast Ecosystem Priorities	6
	Ecological Threats and Problems	7
	Conservation Priorities and Initiatives	8
	Partners In Flight Bird Conservation Plan	8
	North American Waterfowl Management Plan	8
	Gulf Coast Joint Venture (Chenier Plain Initiative)	8
	North American Waterbird Conservation Plan	9
	United States Shorebird Conservation Plan	9
	Coastal Wetlands Planning, Protection and Restoration Act (CWPPRA)	9
	Coast 2050: Towards a Sustainable Coastal Louisiana	9
	Louisiana Coastal Area Ecosystem Restoration Plan	. 10
	Fisheries Vision for the Future	. 10
II.	REFUGE DESCRIPTION	. 11
	Introduction	.11
	Purpose	.13
	Refuge Environment and Other Related Information	. 13
	Fish, Wildlife, and Plant Populations	. 13
	Threatened and Endangered Species and Species of Management Concern	. 15
	Waterfowl	. 17



wading Birds (water and warsh Birds)	19
Sandhill Cranes	20
Shorebirds, Gulls, Terns, and Allied Species	20
Raptors	21
Other Migratory Birds	21
Mammals	21
Amphibians and Reptiles	22
Aquatic Species	22
Invasive Plant Species	22
Invasive Animal Species	23
Habitats	23
Wetlands (Marshes and Moist Soil Areas)	25
Forests	27
Prairie	27
Visitor Services	27
Hunting	29
Fishing	30
Wildlife Observation and Photography	31
Environmental Education and Interpretation	31
Refuge Administration	32
Refuge Staff	32
Coordination and Cooperative Programs	32
Facilities and Equipment	33
Equipment	33
Roads	33
Research Natural Areas	34
Wilderness Review	34
Archaeological and Historical Resources	34
Socio-economic Profile	36
Land Protection and Conservation	38
Detailed Unit History	40
Unit 1	40
Unit 2A	41



Unit 2B	41
Unit 2C	41
Unit 3A & 3B	41
Unit 4	41
Unit 5	42
Unit 6	42
Unit 7	42
Unit 8	42
Unit 9	43
Unit 10	43
Unit 11A & B	43
Unit 12A & B	43
Unit 13A & B	44
Unit 14A & B	44
Refuge Related Problems	44
Introduction	44
Undesirable or Invasive Species	44
Oil and Gas Activities	45
General Information	45
Mitigation	46
Contamination	46
Transmission Pipeline Right-of-Ways	46
Future Management	47
Cattle	48
Adjacent Property Access	48
Refuge Conservation Priorities	48
Top Biological Recommendations	49
III. PLAN DEVELOPMENT	51
Overview	51
Scoping Issues	51
Habitat	52
Wildlife	52
People	52



	Public Comment	. 53
IV.	MANAGEMENT DIRECTION	55
	Introduction	. 55
	Vision	. 55
	Goals, Objectives, and Strategies	. 56
	GOAL A: HABITAT	. 56
	Objective A—1: Moist Soil Units	. 56
	Objective A—2: Impoundments	. 57
	Objective A—3: Unimpounded Marsh	. 58
	Objective A—4: Native Prairie	. 58
	Objective A—5: Levees	. 58
	Objective A—6: Undesirable Plants and Animals	. 59
	Objective A—7: Fire Management	. 60
	Objective A—8: Habitat Management Plan	. 60
	GOAL B: WILDLIFE	. 61
	Objective B—1: Waterfowl	. 61
	Objective B—2: Mottled Ducks	. 61
	Objective B—3: Geese	. 62
	Objective B—4: Shorebirds	. 62
	Objective B—5: Colonial Waterbirds	. 63
	Objective B—6: Non-game Migratory Landbirds	. 63
	Objective B—7: Grassland Birds	. 64
	Objective B—8: Alligators	. 65
	Objective B—9: Fisheries	. 65
	Objective B—10: Inventory	. 66
	GOAL C: PEOPLE	. 67
	Objective C—1: Public Use Management	. 67
	Objective C—2: Hunting	. 69
	Objective C—3: Fishing	. 70
	Objective C—4: Wildlife Observation and Photography	. 71
	Objective C—5: Environmental Education	. 72
	Objective C—6: Interpretation	. 73
	Objective C—7: Volunteers	. 73



	GOAL D: CULTURAL RESOURCES	.74
	Objective D—1: Survey	.74
	Objective D—2: Education	.75
	Objective D—3: Cultural Resources Management Plan	.75
	GOAL E: REFUGE COMPLEX OPERATIONS	.75
	Objective E-1: Complex Staffing	.75
	Objective E-2: Complex Support	.76
٧.	PLAN IMPLEMENTATION	. 77
	Introduction	.77
	List of Projects	.77
	Habitat	.77
	Project 1 — Expand and Enhance Moist Soil Management	.77
	Project 2 — Restore and Monitor Freshwater Wetland Impoundments	.80
	Project 3 — Improve Habitat Quality in Natural Freshwater Marsh and Prairie Habitat	
	Project 4 — Control Undesirable Plant and Animal Species	.84
	Project 5 — Meet and Fulfill Heavy Equipment Needs	.85
	Wildlife	.85
	Project 6 — Inventory and Monitor Wildlife Populations and Responses to Management Actions	.85
	People	.87
	Project 7 — Improve Visitor Services	.87
	Project 8 — Improve and Enhance Fishing Opportunities	.90
	Current and Proposed Staffing	.91
	Step-down Plans	.95
	Partnership Opportunities	.95
	Monitoring and Adaptive Management	.96
	Plan Performance	.96
VI	. LIST OF PREPARERS	97
	Planning Team	.97
	Contributors:	.98
SI	ECTION B. APPENDICES	99
Δr	onendix A – Glossary	101



Appendix B – References and Literature Citations	109
Appendix C – Legal Mandates	113
Appendix D – Biota	121
Appendix E - Scoping	133
Appendix F– Compatibility Determinations	147
Appendix G– Refuge Operating Needs and Service Asset Maintenance Manager System Needs	
Appendix H- Section 7 Consultation	195
Appendix I – Public Comment and Response	199
Appendix J - Finding of No Significant Impact	209
Alternative A. No Action Alternative	210
Alternative B. Maximize Quality and Quantity of Habitat for Wintering Wate (Preferred Alternative)	
Alternative C. Degrade All Levees and Hold Refuge in Custodial Form	211
Selection Rationale	212
Wildlife Disturbance	214
User Group Conflicts	215
Effects on Adjacent Landowners	215
Land Ownership and Site Development	215



#### **LIST OF FIGURES**


Figure 1.	U.S. Fish and Wildlife Service Region 4 Ecosystems	5
Figure 2.	Aerial view of Cameron Prairie	.11
Figure 3.	Location of refuges within Southwest Louisiana National Wildlife Refuge Complex.	. 12
Figure 4.	Marsh types in Cameron Parish	. 14
Figure 5.	Mallards along Pintail Drive	. 17
Figure 6.	Cameron Prairie Management Units and acreages	.18
Figure 7.	Mottled duck nest	. 19
Figure 8.	Ibis nesting colony	. 19
Figure 9.	Water buffalo	. 20
Figure 10.	Eastern hog-nosed snake	. 22
Figure 11.	Water hyacinth chokes Unit 1 canal	. 23
Figure 12.	Cameron Prairie habitat management types	.24
Figure 13.	Mechanically created hemi-marsh	.25
Figure 14.	Unit 14A levee construction	.26
Figure 15.	Existing visitor facilities at Cameron Prairie National Wildlife Refuge	.28
Figure 16.	Annual Visitation for Cameron Prairie National Wildlife Refuge	.29
Figure 17.	Cameron Prairie hunt area map	. 30
Figure 18.	Refurbished photo blind	.31
Figure 19.	State Highway 27	. 33
Figure 20.	Cameron Prairie Management Units	.38
Figure 21.	Native Walter's millet	.39
Figure 22.	Oil and gas test well	.45
Figure 23.	Proposed visitor facilities on Cameron Prairie	.68
Figure 24	Current and proposed staffing for Cameron Prairie	Q:



#### **LIST OF TABLES**

Table 1. Birds of management concern to the Refuge	16
Table 2. Peak waterfowl numbers from annual aerial surveys	17
Table 3. Results of the 2001 Aerial Nesting Wading Birds Survey	20
able 4. Land cover and habitat types on Cameron Prairie	23
Table 5. Occupations of employed civilian population 16 years and older (2000)	36
Table 6. Employment of civilian population 16 years and older by industry (2000)	37
Fable 7. Cameron Prairie National Wildlife Refuge Management Units	39
Fable 8. Costs to Expand and Enhance Moist Soil Management Units	78
Table 9. Costs to Restore and Monitor Freshwater Wetland Impoundments	82
Table 10. Costs to Improve Habitat Quality in Natural Freshwater Marsh and Prairie.	84
Table 11. Costs to Control Undesirable Plants and Animals	84
Table 12. Costs to Meet and Fulfill Heavy Equipment Needs	85
Table 13. Costs to Inventory and Monitor Wildlife Populations and Responses to Adaptive Management Techniques	87
Table 14. Costs to Improve Visitor Services	89
Table 15. Costs to Provide Enhanced Fishing Opportunities	90
Table 16. Cost of existing and proposed positions	92
Table 17. Summary of Costs for 2005 – 2019	94
Table 18 Sten-down Plans	95

# SECTION A. CAMERON PRAIRIE NATIONAL WILDLIFE REFUGE COMPREHENSIVE CONSERVATION PLAN





## I. Background

#### UNITED STATES FISH AND WILDLIFE SERVICE

The mission of the Service is working with others to "conserve, protect, and enhance fish, wildlife, and plants and their habitats for the continuing benefit of the American people."



The United States Fish and Wildlife Service (Service) is the primary Federal agency responsible for conserving, protecting, and enhancing the Nation's fish and wildlife resources and their habitats. Responsibilities are shared with other Federal, state, tribal, and

local entities; however, the Service has specific responsibilities for endangered species, migratory birds, inter-jurisdictional fish, and certain marine mammals, as well as for lands and waters administered by the Service for the management and protection of these resources. It also operates national fish hatcheries, fishery resource offices and ecological services field stations. The agency enforces Federal wildlife laws, administers the Endangered Species Act, manages migratory bird populations, restores nationally significant fisheries, conserves and restores wildlife habitat such as wetlands, and helps foreign governments with their conservation efforts. It also oversees the Federal Aid program that distributes hundreds of millions of dollars from excise taxes on fishing and hunting equipment to state fish and wildlife agencies.

#### THE NATIONAL WILDLIFE REFUGE SYSTEM

The Service manages the 95-million acre National Wildlife
Refuge System, which
encompasses 545 national wildlife
refuges, thousands of small
wetlands and other special
management areas. The majority of
these lands, 77 million acres, are in
Alaska, with the remaining acres
spread across the other 49 states
and several territories.

The mission of the National Wildlife
Refuge System is "...to
administer a national network of
lands and waters for the
conservation, management,
and where appropriate, restoration
of the fish, wildlife and plant resources
and their habitats within the United States
for the benefit of present and future generations of
Americans."

Approximately 82 million acres in the System were reserved from the public domain. The remainder has been acquired through purchase, from other Federal agencies, as gifts, or through easement and lease agreements.

#### NATIONAL WILDLIFE REFUGE SYSTEM IMPROVEMENT ACT OF 1997

An important milestone occurred in 1997 with the passage of the National Wildlife Refuge System Improvement Act (Act), which has been called the "Organic Act" of the Refuge System. The Act established, for the first time, a clear legislative mission of wildlife conservation for the National Wildlife Refuge System.



The Act also recognized the outstanding recreational opportunities on refuges. The Refuge System has long provided some of the nation's best hunting and fishing, and our refuges continue to support these deeply rooted American traditions. The law established compatible wildlife-dependent recreation such as hunting, fishing, wildlife observation, photography, environmental education, and interpretation as priority public uses of the Refuge System.

Among other things, this far-reaching law required comprehensive conservation planning for each refuge, and set standards to assure that all uses of refuges were compatible with their purposes and the System's wildlife conservation mission. It also required the Service to conserve the biological integrity, diversity, and environmental health of refuges, and consider the conservation of the ecosystems of the United States in planning the growth of the Refuge System.

The Service's planning process is premised on strong partnerships with State fish and wildlife agencies. It provides an opportunity to use science in managing refuges, assuring an ecological perspective as to how refuges fit into the greater surrounding landscapes. The planning process also provides citizens with a meaningful role in helping to shape future management of individual refuges and recognizes the important roles they play in the lives of nearby communities.

The Act states that each refuge shall be managed to:

- Fulfill the mission of the National Wildlife Refuge System.
- > Fulfill the individual purpose of each refuge.
- Consider the needs of wildlife first.
- Fulfill requirements of comprehensive conservation plans that are prepared for each unit of the Refuge System.
- Maintain the biological integrity, diversity, and environmental health of the Refuge System.
- Recognize that wildlife-dependent recreation activities including hunting, fishing, wildlife observation, wildlife photography; environmental education and interpretation are legitimate and priority public uses.
- Allow refuge managers authority to determine compatible public uses.

## CAMERON PRAIRIE NATIONAL WILDLIFE REFUGE COMPREHENSIVE CONSERVATION PLAN

This Comprehensive Conservation Plan (CCP) for Cameron Prairie National Wildlife Refuge (Refuge), the 447th refuge in the National Wildlife Refuge System, is being prepared as mandated by the Act to guide management actions

The mission of Cameron Prairie National Wildlife Refuge is to manage, protect, and perpetuate coastal marshes to provide high-quality food and habitat for wintering migratory waterfowl, and other migratory birds and native wildlife.





and direction for the Refuge for the next 15 years. Fish and wildlife conservation will receive first priority in refuge management; wildlife-dependent recreation will be allowed and encouraged as long as it is compatible with, and does not detract from, the mission of the Refuge or the purposes for which it was established.

#### **PURPOSE AND NEED FOR PLAN**

The purpose of the CCP is to ensure that each refuge in the System contributes to the System's mission to provide a network of lands and waters for the conservation, management and, where appropriate, restoration of the fish, wildlife and plant resources and their habitats within the United States for the benefit of present and future generations of Americans.

Specifically, the CCP is needed to:

- Provide a clear statement of refuge management direction.
- Provide refuge neighbors, visitors, and government officials with an understanding of Service management actions on and around the refuge.
- Ensure that Service management actions, including land protection and recreation and education programs, are consistent with the mandates of the National Wildlife Refuge System.
- Ensure that refuge management is consistent with the purpose for which the Refuge was established.
- Ensure that refuge management is consistent with Federal, state, and local plans and contributes to the mission of the ecosystem it is located in.
- Provide a basis for the development of budget requests for operations, maintenance, and capital improvement needs.

#### LEGAL POLICY CONTEXT

Administration of national wildlife refuges is guided by the mission and goals of the National Wildlife Refuge System, Congressional legislation, Presidential Executive Orders, and international treaties. Policies for management options of refuges are further refined by administrative guidelines established by the Secretary of the Interior and by policy guidelines established by the Director of the Fish and Wildlife Service. Refer to Appendix C for a complete listing of relevant legal mandates.

Lands within the National Wildlife Refuge System are closed to public use unless specifically and legally opened. All programs and uses must be evaluated based on mandates set forth in the National Wildlife Refuge System Improvement Act.

Those mandates are to:

Contribute to ecosystem goals, as well as refuge purposes and goals.



- Conserve, manage, and restore fish, wildlife, and plant resources and their habitats.
- Monitor the trends of fish, wildlife, and plants.
- Manage and ensure appropriate visitor uses (hunting, fishing, wildlife observation, wildlife photography, environmental education, and interpretation) as those uses benefit the conservation of fish and wildlife resources and contribute to the enjoyment of the public.
- Ensure that visitor activities are compatible with refuge purposes.

#### RELATIONSHIP TO STATE WILDLIFE AGENCY

A provision of the Act, and subsequent agency policy, is that the Service shall ensure timely and effective cooperation and collaboration with other Federal agencies and state fish and wildlife agencies during the course of acquiring and managing refuges. State wildlife management areas and national wildlife refuges provide the foundation for protection of species, and contribute to the overall health and diversity of fish and wildlife species in the State of Louisiana.

The Louisiana Department of Wildlife and Fisheries (LDWF) is a state-partnering agency with the Service, charged with enforcement responsibilities relating to migratory birds and endangered species, as well as managing state natural resources and approximately 1.4 million acres of coastal marshes and wildlife management areas. LDWF coordinates the state wildlife conservation program and provides public recreation opportunities on state wildlife management areas. The state's participation and contribution throughout this comprehensive conservation planning process provides for ongoing opportunities and open dialogue to improve the ecological health and diversity of fish and wildlife. A vital part of the comprehensive conservation planning process is integrating common mission objectives where appropriate.

#### **ECOSYSTEM CONTEXT**

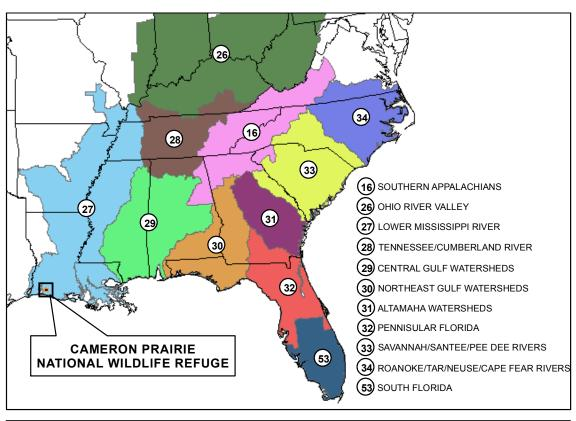
#### **OVERVIEW**

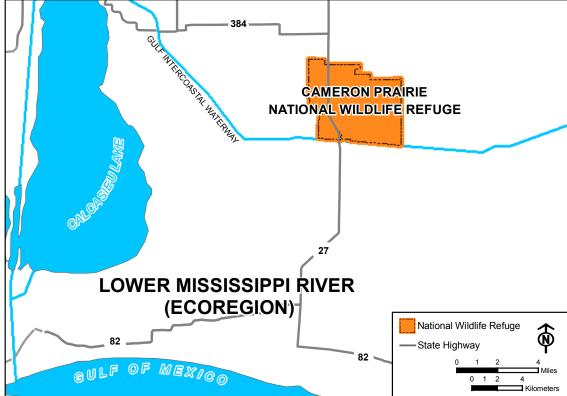
The Service is increasing its efforts to adopt collaborative resource partnerships with private landowners and local communities as well as state and Federal governments within ecosystems to reduce the declining trend of fish and wildlife populations and biological diversity, establish conservation priorities, clarify goals, and solve common threats and problems associated with fish and wildlife resources. The synergy of all Federal, state, tribal, and private organizations working together will ensure that the Service not only protects the more important areas, but also reduces redundancy and overlap.

Cameron Prairie is a member and active participant of the Service's Lower Mississippi River Ecosystem (LMRE) Team (Figure 1). The ecosystem serves as the primary wintering habitat for mid-continent waterfowl populations, as well as breeding and migration habitat for migratory songbirds returning from Central and South America, and numerous resident wildlife species.



Figure 1. U.S. Fish and Wildlife Service Region 4 Ecosystems







Geographically, the Refuge lies on the extreme southwestern boundary of the ecosystem and has few opportunities to contribute to many of the goals and objectives of the LMRE. There are some common targets that are applicable to the Refuge and to which they contribute, but the Refuge would more appropriately contribute to the objectives of the Service's Texas Gulf Coast Ecosystem (TGCE). The TGCE lies between the Sabine River and the mouth of the Rio Grande and inland to include the historical coastal prairie. It is considered by many to be part of a larger ecological Gulf Coast system that also includes portions of coastal Louisiana and Mexico. The TGCE team has requested Region 4 refuges in nearby Louisiana to participate in their ecosystem team meetings.

#### LOWER MISSISSIPPI RIVER ECOSYSTEM PRIORITIES

Priorities identified by the LMRE to which the Refuge can contribute include:

- Continue to work with the Louisiana Coastal Wetlands Task Force, private landowners, and other entities to protect and restore coastal wetlands, consistent with the Coast 2050 Plan and associated project planning, evaluation and implementation activities.
- Consider all grant opportunities available to the LMRE Team and partners and work to improve internal coordination of these programs to assure that the contributions to these programs are of maximum benefit to the resource.
- Support environmental education efforts underway by Service offices to enhance and expand knowledge, awareness and appreciation of trust resources.
- > Restore native prairie.
- Control invasive and exotic species.
- Build regional and national support for the Service's Fisheries program.

#### TEXAS GULF COAST ECOSYSTEM PRIORITIES

Priorities identified by the TGCE to which the Refuge can contribute include:

- Restore, conserve, enhance and maintain approximately 500,000 acres of the historic Gulf Coast prairies in Louisiana, Texas, and Mexico to ensure the continued existence of native flora and fauna.
- Maintain, restore, enhance and create wetlands and associated habitats to achieve a net gain in wetland quality, quantity (based on National Wetland Inventory data), and natural productivity.
- Increase ecological monitoring and research efforts and improve information management capabilities in the Texas Gulf Coast Ecosystem.
- Encourage Region 4 field stations with similar coastal resource objectives to participate in Ecosystem Team meetings.



Develop partnerships with other Service Regions, Mexico, natural resource agencies, universities, and non-governmental organizations to plan and implement outreach programs.

#### ECOLOGICAL THREATS AND PROBLEMS

National wildlife refuges in the Lower Mississippi Valley serve as part of the last safety net to support biological diversity—the greatest challenge facing the Service. According to the LMRE Team, the greatest threats to biological diversity within the Lower Mississippi Valley include:

- The loss of sustainable communities, including the loss of 20 million acres of bottomland hardwood forests.
- The loss of connectivity between bottomland hardwood forest sites, e.g., forest fragmentation.
- The effects of agricultural and timber harvesting practices.
- The simplification of the remaining wildlife habitats within the ecosystem and gene pools.
- The effects of constructing navigation and water diversion projects.
- The cumulative habitat effects of land and water resource development activities.

Specific threats applicable to Cameron Prairie National Wildlife Refuge include:

- Colonization of invasive plant and animal species which displace natural vegetation and deteriorate those habitats on which native animal species depend.
- Prolonged flooding within Refuge units which interferes with management strategies developed for ideal habitat conditions.
- Problems associated with the adjacent Gulf Intracoastal Waterway including soil erosion caused by wave action and contamination resulting from barge accidents.
- Most of Cameron Prairie Refuge is in the Mermentau Basin (that portion east of Highway 27), but the entire refuge is functionally located within the Mermentau Lakes subbasin. A very real threat to marshes in this Basin is marsh loss due to subsidence and high water levels caused by the Corps of Engineers Locks and Gates in the Mermentau Lakes subbasin. Marsh loss in the Mermentau Basin is projected to be over 1,000 acres per year (0.23% per year) or a total of 62,000 acres by 2050 (Coast 2050: Toward a Sustainable Coastal Louisiana 1998).



#### **CONSERVATION PRIORITIES AND INITIATIVES**

Conservation priorities for national wildlife refuges in the Lower Mississippi Valley focus on threatened and endangered species, trust species, and species of local concern. Goals and objectives in this CCP are stepped down from the following plans: Partners in Flight Bird Conservation Plan, North American Waterfowl Management Plan (Gulf Coast Joint Venture, Chenier Plain Initiative), North American Waterbird Conservation Plan, the United States Shorebird Conservation Plan, Coastal Wetlands Planning Protection and Restoration Act, Coast 2050 – Towards a Sustainable Coastal Louisiana, Louisiana Coastal Area Ecosystem Restoration Plan, and the Fisheries Vision for the Future.

#### PARTNERS IN FLIGHT BIRD CONSERVATION PLAN

The National Fish and Wildlife Foundation led efforts in the 1990's to form the Partners in Flight program to combine resources and knowledge of many people to jointly protect the natural diversity of our continent. Many partners have made the program successful by participating in Working Groups to develop Regional Bird Conservation Plans. Cameron Prairie is located within the Coastal Prairie Physiographic Area 6 and can contribute to the plan's actions for marsh restoration projects to benefit migrant landbirds.

#### NORTH AMERICAN WATERFOWL MANAGEMENT PLAN

The North American Waterfowl Management Plan (NAWMP) was signed by the United States and Canadian governments in 1986 and undertook an intensive effort to protect and restore North America's waterfowl populations and their habitats. With its update in 1994, Mexico became a signatory to the Plan. Restoration of wetlands and associated ecosystems is the main premise of the plan in order to restore waterfowl populations to levels observed in the 1970's.

#### GULF COAST JOINT VENTURE (CHENIER PLAIN INITIATIVE)

Regional partnerships or joint ventures composed of individuals, sportsmen's groups, conservation organizations, and local, state, provincial, and Federal governments were formed under the NAWMP. One such partnership—the Gulf Coast Joint Venture (GCJV)—formed to conserve priority waterfowl habitat range along the Western United States Gulf Coast, one of the most important waterfowl areas in North America. The Gulf Coast is the terminus of the Central and Mississippi Flyways which provides both wintering and migration habitat for significant numbers of the continental goose and duck populations. The Gulf Coast Joint Venture's greatest contribution to the North American Waterfowl Management Plan is to provide wintering grounds for waterfowl. A great diversity of birds, mammals, fish, shellfish, reptiles and amphibians also rely on the wetlands of the Gulf Coast for part of their life cycles.

The GCJV is divided geographically into six initiative areas, one of which is the Chenier Plain Initiative area of southwest Louisiana and southeast Texas. The goal of the Chenier Plain Initiative is to provide wintering and migration habitat for significant numbers of dabbling ducks, diving ducks and geese (especially lesser snow (*Chen caerulescens*) and greater white-fronted (*Anser albifrons*)), as well as year-round habitat for mottled ducks (*Anas fulvigula*).



The Refuge contributes to the objectives of this Initiative by increasing moist soil management capabilities on 1,391 acres through cooperative efforts with Ducks Unlimited, providing resting and breeding habitat for mottled ducks, banding approximately 200 mottled ducks per year in cooperation with the Louisiana Department of Wildlife and Fisheries, and managing fields and creating grit sites to promote use by geese. In addition, Refuge personnel have been instrumental in improving wintering waterfowl habitat through cooperative efforts with the multi-agency Cameron Creole Watershed Project. Through partnerships, 55,000 feet of terraces were constructed on the East Cove Unit of Sabine National Wildlife Refuge, which is managed and administered by Cameron Prairie National Wildlife Refuge.

#### NORTH AMERICAN WATERBIRD CONSERVATION PLAN

The North American Waterbird Conservation Plan was developed under a partnership, the Waterbird Conservation for the Americas, which is a group of individuals and organizations having interest and responsibility for conservation of waterbirds and their habitats in the Americas. Cameron Prairie is located in the Southeast U.S. Regional Waterbird Conservation Planning Area. The Refuge can contribute to a key objective of this region, which is to standardize data collection efforts and analysis procedures to allow better tracking of regional movements and the association of these movements with environmental or land use changes.

#### UNITED STATES SHOREBIRD CONSERVATION PLAN

The United States Shorebird Conservation Plan is a partnership involving organizations throughout the United States committed to the conservation of shorebirds. Cameron Prairie National Wildlife Refuge is located within the Lower Mississippi, Western Gulf Coast Shorebird Planning Region. On a regional scale, the Refuge can help ensure that adequate quantity and quality of habitat is identified and maintained to support the different shorebirds that breed in, winter in, and migrate through the area.

#### COASTAL WETLANDS PLANNING, PROTECTION AND RESTORATION ACT (CWPPRA)

In 1990, Congress passed the Coastal Wetlands Planning, Protection and Restoration Act that generates \$50 to \$60 M annually for Louisiana coastal wetland projects via a 85/15 Federal-State cost share, and which provided for the development of the 1993 comprehensive Louisiana Coastal Wetlands Restoration Plan. Funding of proposed restoration projects is determined by the Louisiana Coastal Wetlands and Conservation and Restoration Task Force, which is composed of five Federal agencies and the State of Louisiana. As mandated by CWPPRA, the task force developed a detailed Coastal Wetlands Restoration Plan in 1993 that describes what restoration actions and projects should be implemented to address Louisiana's coastal land loss crisis. A Priority Project List is developed and approved by the task force each year, outlining which projects will receive CWPPRA funding.

#### COAST 2050: TOWARDS A SUSTAINABLE COASTAL LOUISIANA

Coast 2050 is a comprehensive, ecosystem-based plan developed to address coastal wetland loss throughout southern Louisiana by private citizens, local, state and Federal agencies, and the scientific community. This plan, which is recognized by the state of Louisiana, five Federal agencies, and local coastal parish governments, serves as the



joint coastal restoration plan for CWPPRA. The goals of the plan are to assure vertical accumulation (soil, vegetation and other organic material) to achieve sustainability, maintain estuarine gradient to achieve diversity, and to maintain exchange and interface to achieve system linkages. Cameron Prairie National Wildlife Refuge is included in Region 4 of this plan.

#### LOUISIANA COASTAL AREA ECOSYSTEM RESTORATION PLAN

The Louisiana Coastal Area Ecosystem Restoration Plan (LCA) evolved from the Coast 2050 Plan with the overarching goal of reversing the current trend of degradation of the coastal ecosystem. This plan formed the basis for the Louisiana Coastal Area Ecosystem Restoration Study, designed to identify critical ecological needs, identify restoration efforts, establish restoration priorities, and identify scientific uncertainties to present a strategy for addressing long-term needs of coastal Louisiana restoration.

Cameron Prairie National Wildlife Refuge is located within Sub-province 4 for LCA. The restoration plans identified in LCA relate directly and indirectly to the Refuge through long-term efforts to explore large scale restoration projects that will influence the entire coastal zone of Louisiana.

#### FISHERIES VISION FOR THE FUTURE

In 2001, the U.S. Fish and Wildlife Service worked with partners to refocus its Fisheries Program and develop a vision. This vision of the Service and its Fisheries Program, "is working with partners to restore and maintain fish and other aquatic resources at self-sustaining levels and to support Federal mitigation programs for the benefit of the American public". To achieve the vision, the Fisheries program works with its partners to:

- Protect the health of aquatic habitats.
- Restore fish and other aquatic resources.
- Provide opportunities to enjoy the benefits of healthy aquatic resources.

Together, the group developed a series of goals, objectives, and implementation actions to focus on key needs. Cameron Prairie can contribute to the program's recreational fishing goal to provide quality opportunities for responsible fishing and other related recreational enjoyment of aquatic resources on Service lands.



## II. Refuge Description

#### INTRODUCTION

Created in 1988, Cameron Prairie National Wildlife Refuge was the 447<sup>th</sup> refuge established within the National Wildlife Refuge System and the first created under the goals of the North American Waterfowl Management Plan, a continental conservation effort among Canada, Mexico, and the United States. Land was purchased on December 28, 1988, with funding provided by the Migratory Bird Stamp Act (USFWS 2003; 1998). The Refuge administers two units, the 9,621-acre Gibbstown Unit (Figure 2) and the 14,927-acre East Cove Unit, originally established under nearby Sabine National Wildlife Refuge but managed by Cameron Prairie.

This CCP will not address the East Cove Unit; although East Cove was administratively transferred to Cameron Prairie in 1992, the Service has not finalized the transfer. An administrative decision to exclude the East Cove Unit from the scope of this CCP and include it under the Sabine CCP was made in 2002.

The Refuge was administratively combined with nearby Sabine National Wildlife Refuge in 2000, and is now part of the Southwest Louisiana National Wildlife Refuge Complex (USFWS 2001). Lacassine National Wildlife Refuge joined the Complex in April of 2004. Cameron Prairie serves as the Headquarters for the Complex.

Cameron Prairie National Wildlife Refuge Figure 2. Aerial view of Cameron Prairie

is located about 25 miles southeast of Lake Charles, Louisiana, in north central Cameron Parish (county) (Figure 3). The 9,621-acre Refuge and the 64,000-acre multi-agency Cameron Creole Watershed Project, managed by Cameron Prairie, contains freshwater marsh, coastal prairie, and moist soil units and is managed to preserve and protect wintering waterfowl and their habitat. It is located four miles west of the western boundary of Lacassine National Wildlife Refuge, and is bordered on the north and west by



private land. The Gulf-Intracoastal Waterway forms the southern boundary of the unit, while North Canal forms the eastern boundary (USFWS 2003).

Resource management programs on Cameron Prairie are directed at preserving, protecting, and improving wildlife habitat. Historically, approximately 4,969 acres within the Refuge were farmed for rice. This land is now managed for annual plants that provide food for wildlife. Prairie lands within the Refuge are being restored by periodic burning, discing, and mowing, while earthen levees and water control structures have been repaired or installed to maximize water management in the marshes. Certain marshes are drained or burned periodically to promote the growth of natural waterfowl and shorebird foods

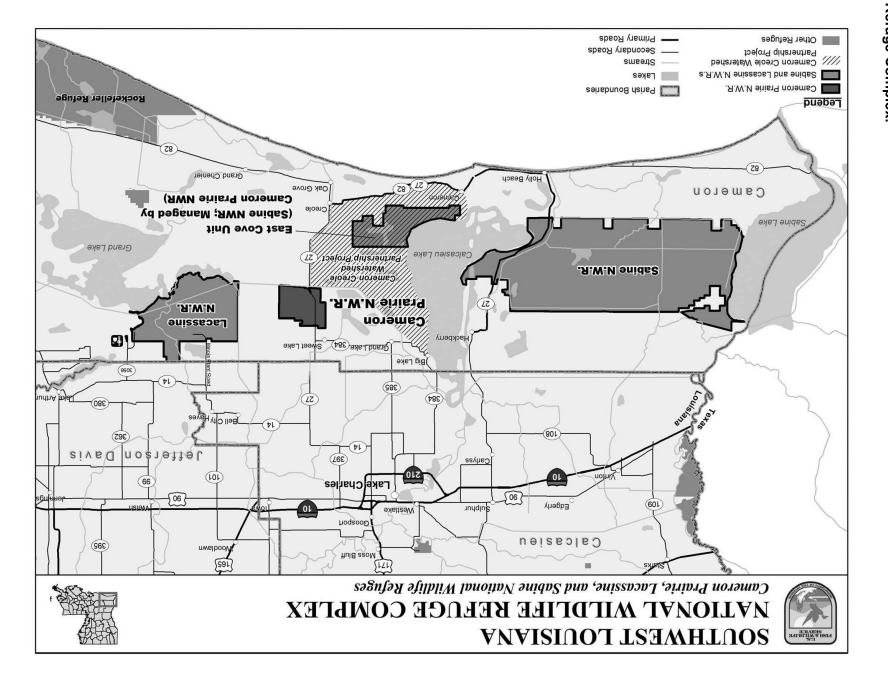


Figure 3. Location Refuge Complex. Location of refuges within Southwest Louisiana National Wildlife



#### **PURPOSE**

Cameron Prairie National Wildlife Refuge was established "... for use as an inviolate sanctuary, or for any other management purpose, for migratory birds" (16 U.S.C. 715d (Migratory Bird Conservation Act)).

During acquisition planning, justification for the Refuge included the following: 1) provide additional sanctuary to wintering waterfowl that would offer additional management opportunities, particularly for geese; 2) assure long-term preservation of important wintering habitat for waterfowl as the Louisiana coastline continues to move further inland; 3) provide additional sanctuary for wintering waterfowl in the leading harvest parish in North America; 4) provide additional relief or another alternative resting location to the high concentrations of waterfowl found at Lacassine National Wildlife Refuge; and 5) provide a variety of quality recreational opportunities such as hunting, fishing, wildlife observation, photography, and other compatible wildlife-dependent activities.

Since establishment, management goals for Cameron Prairie are to:

Provide the highest quality wintering waterfowl habitat possible.

- Allow compatible public uses, such as hunting, fishing, environmental education, wildlife observation, and photography.
- > Promote research on marsh and aquatic wildlife (USFWS 2002c).
- Provide for the needs of any endangered plants and animals.

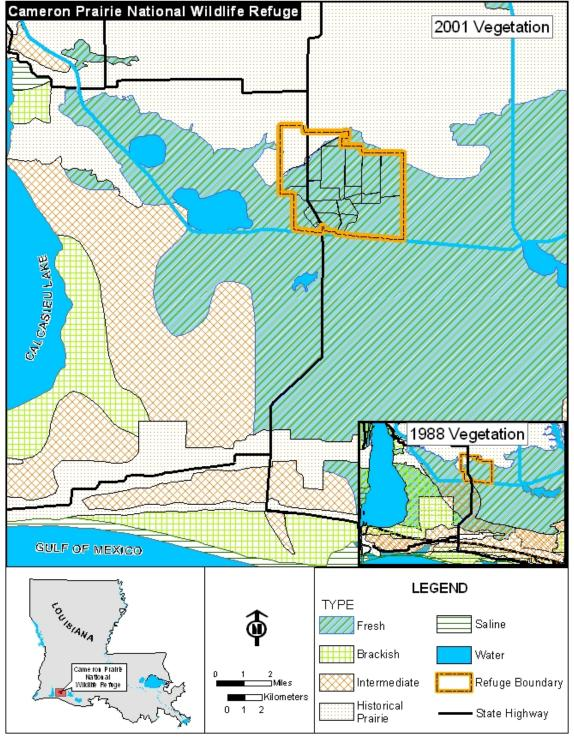
#### REFUGE ENVIRONMENT AND OTHER RELATED INFORMATION

#### FISH, WILDLIFE, AND PLANT POPULATIONS

Cameron Prairie is located in the transition zone between higher agricultural land (historic tallgrass prairie) and the coastal marshes, and contains species from both habitat types. The Refuge is predominantly freshwater marsh (Figure 4) and has a high plant and animal species diversity due to its many different elevations and water depths. Cameron Prairie's marshes provide valuable habitat for resident and migratory populations of ducks, geese, shorebirds and wading birds. Alligators (*Alligator mississippiensis*) are often seen sunning along the wildlife drive and in the canals adjacent to Louisiana State Highway 27. Its moist prairies are home to songbirds, Northern bobwhite quail (*Colinus virginianus*), mourning doves (*Zenaida macroura*), and white-tailed deer (*Odocoileus virginianus*). Every winter, the Refuge welcomes thousands of waterfowl escaping frozen northern breeding grounds.



Figure 4. Marsh types in Cameron Parish





Snow geese are the most abundant goose species while green-winged teal (*Anas crecca*) and ring-necked ducks (*Aythya collaris*) are the most numerous ducks. In the spring, just as neotropical migratory songbirds are arriving, these waterfowl depart for their northern nesting grounds. Other ducks remain at Cameron Prairie and breed here, of which the mottled and fulvous whistling (*Dendrocygna bicolor*) ducks are the most abundant. The Refuge's wading birds, such as white (*Eudocimus albus*) and white-faced (*Plegadis chihi*) ibis, egrets:snowy (*Egretta thulon*), great (*Ardea alba*) and cattle (*Bubulcus ibis*), purple gallinules (*Porphyrio martinica*), common moorhens (*Gallinula chloropus*), roseate spoonbills (*Platalea ajaia*), and several species of herons, are a showy and sometimes spectacular attraction.

There have been more than 200 bird species recorded on Cameron Prairie (USFWS 2002c). The Refuge's bird checklist is presented in Appendix D.

#### Threatened and Endangered Species and Species of Management Concern

Cameron Prairie currently has no threatened and endangered species (USFWS 2002a), but some species of management concern are expected to occur on the Refuge. Those species are the alligator snapping turtle (*Macroclemys temminckii*), black rail (*Laterallus jamaicensis*), buff-breasted sandpiper (*Tryngites subruficollis*), and loggerhead shrike (*Lanius Iudovicianus*) (USFWS 2004).

A 1988 amendment (Public Law 100-653, Title VIII) to the Fish and Wildlife Conservation Act of 1980 mandated the Service to "identify species, subspecies, and populations of all migratory non-game birds, that without additional conservation actions, are likely to become candidates for listing under the Endangered Species Act of 1973 (ESA)." *Birds of Conservation Concern 2002* (BCC 2002) is the most recent effort to carry out this mandate. The report strives to accurately identify migratory and non-migratory bird species (beyond those already designated as Federally-threatened or endangered) that represent the Service's highest conservation priorities to draw attention to species in need of conservation action. BCC 2002 lists birds of conservation concern at three geographic scales – North American Bird Conservation Initiative Bird Conservation Regions, U.S. Fish and Wildlife Service Regions, and National – to maximize the utility of the lists for partners, agencies, and organizations.

In addition, three National Plans were used to place birds on the lists: Partners In Flight, United States Shorebird Conservation Plan, and the North American Waterbird Conservation Plan. Current conservation assessment scores for each species were taken from the three plans which were based on several factors, including population trends, threats, distribution, abundance, and area importance.

While all the bird species included in BCC 2002 are priorities for conservation action, the lists make no finding with regard to whether they warrant consideration for ESA listing. The Service's goal is to prevent or remove the need for additional ESA bird listings by implementing proactive management and conservation actions.

Table 1 lists birds known or expected to occur on Cameron Prairie National Wildlife Refuge that are of management concern. Refer to Appendix D for scientific names.



Table 1. Birds of management concern to the Refuge

	Bird Conservation	USFWS	National	
Common Name	Region 37 List	Region 4 List	List	
American Bittern	X	Region 4 List	LIST	
Little Blue Heron	Α	X	Х	
Reddish Egret	X	X	X	
White ibis	X	Λ	Λ	
Northern Harrier	X		Х	
Peregrine Falcon	X	X	X	
Yellow Rail	X	X	X	
Black Rail	X	X	X	
American Golden-Plover	X		X	
Wilson's Plover	X	X	Λ	
Upland Sandpiper			Х	
Whimbrel	Χ	X	X	
Long-billed Curlew	X	X	X	
Marbled Godwit	X	X	X	
Red Knot	X	X	X	
Stilt Sandpiper	X		X	
Short-billed Dowitcher	X		X	
Buff-breasted Sandpiper	X	X	X	
Gull-billed Tern	X	X	Х	
Common Tern			Х	
Least Tern	X	X	Х	
Black Tern	X			
Black Skimmer	Х	X	Х	
Black-billed Cuckoo			Х	
Burrowing Owl		X	Χ	
Short-eared Owl	Х	X	Χ	
Chuck-will's Widow		Х	Χ	
Whip-poor-will			Х	
Red-headed Woodpecker	X	Х	X	
Olive-sided Flycatcher		X	Х	
Scissor-tailed Flycatcher			Х	
Sedge Wren	X		Χ	
Wood Thrush			Χ	
Golden-winged Warbler		X	Χ	
Prairie Warbler		X	Χ	
Cerulean Warbler		X	Χ	
Prothonotary Warbler	X	X		
Worm-eating Warbler		X	Χ	
Louisiana Waterthrush			Χ	
Kentucky Warbler	X		X	
Canada Warbler			X	
LeConte's Sparrow	X	X	Χ	
Nelson's Sharp-tailed Sparrow		X	Χ	



#### Waterfowl

The Refuge provides habitat for wintering waterfowl (Figure 5) and other water birds and provides a winter home to about 24,000 ducks and 8,000 geese, and a spring and summer home to numerous migrating songbirds (USFWS 1998; USFWS 2002c). During migration the Refuge is a critical stopover point for songbirds. Refuge management units are shown in Figure 6.

Figure 5. Mallards along Pintail Drive



107 075

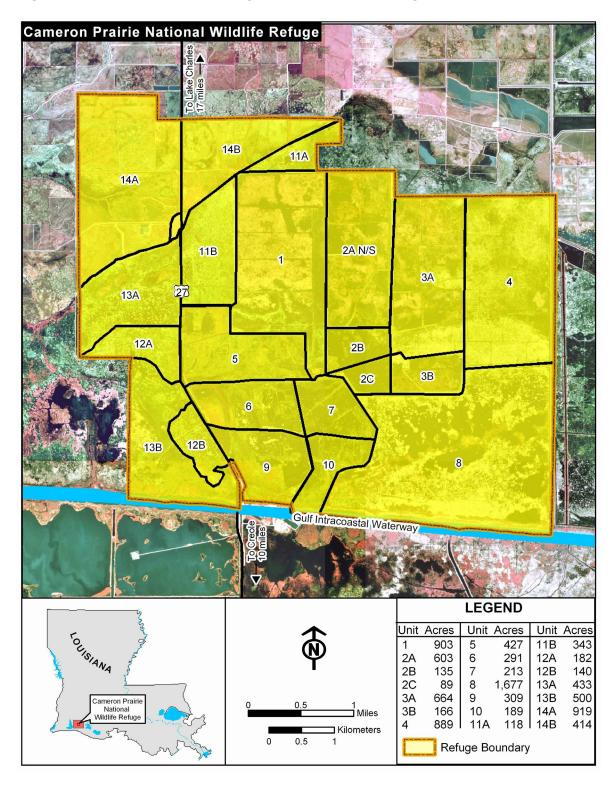
Aerial waterfowl surveys are periodically conducted to estimate the number of birds using the Refuge. Fluctuations in waterfowl numbers are often attributed to environmental conditions beyond the Refuge's control, i.e. temperature, rainfall, etc. Approximately 3,230 acres (34 percent) of the Refuge are surveyed, and an expansion multiplier of 2.94 is used to estimate the total number of waterfowl across the entire Refuge (USFWS 2001). Data and trends for peak populations of ducks and geese on the Refuge are presented in Table 2.

Table 2. Peak waterfowl numbers from annual aerial surveys

Year	Approximate Number Of Ducks Observed	Approximate Number Of Geese Observed			
1990	25,500	22,000			
1991	23,500	3,000			
1992	23,000	5,000			
1993	31,000	3,000			
1994	20,000	2,500			
1995	34,500	4,000			
1996	21,500	11,000			
1997	45,500	3,500			
1998	18,000	12,000			
1999	6,500	2,500			
2000	24,000	8,250			
2001	16,500	20,000			
2002	17,500	10,000			
2003	20,924	17,858			
Sources: USFWS 2001; 2002a; 2003					



Figure 6. Cameron Prairie Management Units and acreages





The most abundant duck on the Refuge during the spring and summer is the mottled duck. This species is a year-round resident and frequently nests (Figure 7) on the Refuge each spring. By May and June, young mottled duck broods can be observed using a variety of the Refuge's habitat types (USFWS 2001). In 2000, 26 mottled duck pairs with fairly well established territories were frequently observed using the Refuge. The total estimated number of nesting mottled ducks was 37 pairs (USFWS 2002a).

In 1993, a grit site was placed on the Refuge; two more sites were added in 1995. Two of these sites (one in Unit 6 and one in Unit 14b) have experienced excellent daily use by geese during winter. The third grit site, located behind the Visitor Center in Unit 14a, had increased goose use toward the end of the 2000 wintering period (USFWS 2001).

#### Wading Birds (Water and Marsh Birds)

Cameron Prairie boasts high wading bird diversity and abundance with a peak of 15,000 or more wading birds roosting on the Refuge. Common nesting and visiting

water birds on the Refuge include: white, white-faced, and glossy (*Plegadis falcinellus*) ibis; green, great blue, tri-colored, and little blue herons (*Egretta caerulea*); yellow-crowned (*Nycticorax violacea*) and black-crowned (*Nycticorax nycticorax*) night herons; American and least bitterns (*Ixobrychus exilis*); snowy, great, and cattle egrets; and roseate spoonbills (USFWS 2002a; 2001; 1998).

Unit 1 on the Refuge typically has the highest populations of roosting and nesting birds (Figure 8) on the Refuge, as shown in Table 3 (USFWS 2002a). Nesting and roosting habitat for wading birds on Cameron Prairie is provided by levees and old oil locations grown over by shrubs and trees, such as willow, Chinese tallow (Sapium sebiferum), and Macartney rose (Rosa bracteata). Stands of California bulrush (Schoenoplectus californicus) provide good nesting habitat for the white, white-faced, and glossy ibis, as well as black-crowned night herons. The largest rookery for roseate spoonbills and snowy, great, and cattle



for roseate spoonbills and snowy, great, and cattle egrets is located at an old oil operation in Unit 2. The preferred nesting area for green herons consists of shrubs in Unit 1(USFWS 2002a; 2001).

Figure 7. Mottled duck nest

Mike Hoff



Table 3. Results of the 2001 Aerial Nesting Wading Birds Survey

Species	Number of Birds Observed						
	Unit 1 North	Unit 1 Central	Unit 1 South	Unit 1 Location	Bank Fishing Road		
Cattle egret		485		50			
Snowy egret		195					
Great egret		275		20			
Cormorant		120		20			
Anhinga		5		2			
Roseate spoonbill		80		5			
White faced ibis	300	450	500				
White ibis	500		5				
Little blue heron		35		2	20		
Tri-colored heron		15					
Great blue heron		50					
Black-crowned		20					
night heron							
Green heron		30					
Source: USFWS 2002a							

#### **Sandhill Cranes**

Sandhill cranes (*Grus canadensis*) have been observed using the Holmwood area, approximately eight miles north of Cameron Prairie. Yearly surveys to determine the wintering population in the area have been conducted since 1989, when only 12 individuals were recorded. This number increased to approximately 670 sandhill cranes by 1999. During the winters of 2001 and 2002, approximately 550 and 650 sandhill cranes were estimated in the Holmwood area respectively (USFWS 2003).

#### Shorebirds, Gulls, Terns, and Allied Species

The three most widespread birds of this group found on the

Refuge are the killdeer (*Charadrius vociferus*), blacknecked stilt (*Himantopus mexicanus*), and Forster's tern (*Sterna forsteri*). Common snipe (*Gallinago gallinago*) are also prevalent on the Refuge during the winter. Yellowlegs and dowitchers are found on the Refuge's shallow water areas during the fall and winter. In addition, four woodcock were repeatedly observed on the Refuge in early 2000 (USFWS 2001).

Shorebird management is likely to increase in the future, as more areas are restored to allow better water management, including early flooding, timely

Figure 9. Water buffalo



USFWS

dewatering, and water buffaloing (use of mechanized farm equipment in combination with land rolling equipment to improve seed-soil contact) (Figure 9) of moist soil units to create muddy areas (USFWS 2001).



#### Raptors

Cameron Prairie's raptors include red-tailed hawks (*Buteo jamaicensis*), sharpshinned hawks (*Accipter striatus*), merlins (*Falco columbarius*), kestrels, Cooper's hawks (*Accipter cooperi*), northern harriers (*Circus cyaneus*), and occasionally peregrine falcons (*Falco peregrinus*) and ospreys (*Pandion haliaetus*) (USFWS 2001). Few hawks winter on the Refuge.

The American kestrel (*Falco sparverius*), northern harrier, and red-tailed hawk are the most common raptors on the Refuge. Peregrine falcons have also been observed. During the winter of 1999-2000, one peregrine falcon was repeatedly seen in Unit 6 near the observation blind. In the fall of 2000, two peregrine falcons were observed on the Refuge: one in Unit 6 and one near the Visitor Center (USFWS 2001). Again, in 2001, wintering peregrine falcons were commonly reported on the Refuge. On two occasions, a peregrine was seen taking a drake northern shoveler (*Anas clypeata*) in mid-flight (USFWS 2002a).

The Refuge recorded a new raptor species, the Northern caracara (*Caracara cheriway*), in March 2000. During rehabilitation of moist soil units in Unit 14b, a single caracara was observed on the newly created bare earth areas (USFWS 2001).

#### Other Migratory Birds

One major attraction of Cameron Prairie Refuge is the considerable number of neotropical migratory birds that rest here each spring after their trans-Gulf flight. While the Refuge does not have many trees or shrubs for these species to use, those that are available are extremely important to the migrants. Mourning doves are commonly seen along fencerows, levees, roads, and disced fields at the Refuge. Blackbirds, including red-winged (*Agelias phoeniceus*) and grackles (*Quiscalus quiscula*), are also common (USFWS 2001).

#### Mammals

An abundant mammal on the Refuge is the non-native but naturalized nutria (*Myocastor coipus*), introduced to the United States from South America in 1899 (Willner et.al 1979). Nutria were released, either intentionally, or accidentally, in the Louisiana marshes in the 1930's. Although the nutria can be destructive to levees and vegetation, the species is beneficial in that it is available as a food source for the Refuges alligator population. The Refuge also has an abundant coyote (*Canis latrans*) population, which feed on rabbits and other rodents that are plentiful. Other mammals commonly seen around Cameron Prairie include raccoons (*Procyron lotor*), otters (*Lutra canadensis*), opossum (*Didelphis marsupialis*), and mink (*Mustela vison*) (USFWS 2001).

Three species of game mammals are found on the Refuge, all with productive populations: the white-tailed deer, swamp rabbit (*Sylvilagus aquaticus*), and cottontail rabbit (*Sylvilagus floridanus*).



#### **Amphibians and Reptiles**

Except for the American alligator, little information is currently available about reptile and amphibian populations on the Refuge. A reptile and amphibian survey was conducted by Kansas State University on the Refuge in 2001, which resulted in the identification of 11 species (USFWS 2002a). Species identified were: American alligator, eastern narrowmouthed toad (*Gastrophryne carolinensis*), Gulf Coast toad (*Bufo valliceps valliceps*), Northern cricket frogs (*Acris crepitans crepitans*), eastern hog-nosed snake (*Heterodon platirhinos*) (Figure 10), western ribbon snake (*Thamnophis poximus proximus*), common kingsnake (*Lampropeltis getulus*), slider (*Trachemys scripta*), green anole

Figure 10. Eastern hog-nosed snake



Raymond Matlack Kansas State University

(Anolis carolinensis), ground skink (Scinella lateralus), and five-lined skink (Eumeces fasciatus). Personal observations by staff include: pig frog (Rana grylio), bullfrog (Rana catesbeiana), mud snake (Farancia abacura), cottonmouth (Agkinstodon piscivorous), and stinkpot turtle (Sternotherus odoratus).

A 2002 survey discovered 18 alligator nests in Unit 8 of the Refuge. Alligators are harvested annually on the Refuge by two permittees chosen by random selection. Harvest quotas for Cameron Prairie are determined annually, approximating limits set by the Louisiana Department of Wildlife and Fisheries. These quotas are based on annual aerial alligator nesting surveys (USFWS 2002a).

#### **Aquatic Species**

Fish species present include gar, catfish, bowfin (*Amia calva*), bluegill (*Lepomis macrochirus*), largemouth bass (*Micropterus salmoides*), and crappie (USFWS 2002b; 2001).

#### **Invasive Plant Species**

Several invasive plant species pose problems at Cameron Prairie, as they do at many national wildlife refuges. In general, invasive plant species are problematic because they outcompete native vegetation on which native animal species have come to depend over many millennia of adaptation and co-evolution. At Cameron Prairie, invasive plant species include the Chinese tallow tree (*Sapium sebiferum*), water hyacinth (*Eichhornia crassipes*), hydrilla (*Hydrilla verticillata*), Eurasian milfoil (*Myriophyllum spicatum* L.), frogbit (*Limnobium spongia*), cattail (*Typa spp.*), maidencane (*Panicum hemitomon*), cutgrass (*Zizaniopsis miliacea*), California bulrush (*Scirpus californicus*) and common salvinia (*Salvinia minima*) (USFWS 2003).

The Chinese tallow tree, a non-native small to medium-sized tree, has been reduced in occurrence on the Refuge through moist soil management, but remains a problem on several levees around moist soil units (USFWS 2002a). The tallow tree typically grows on elevated and undisturbed ground along fencerows and levees (USFWS 2001). The best control methods for this species on the Refuge have been herbicides on the levees



and manipulation of the fields (USFWS 2002a). However, the tallow tree is a very resilient species, and tends to resprout shortly after the herbicide is no longer available (USFWS 2001).

Water hyacinth (Figure 11) and common salvinia have clogged the majority of Refuge canals, delaying water movement to the point that pumping operations have become more expensive to operate (USFWS 2003). The Refuge currently uses herbicides to try to control water hyacinth (USFWS 2001). Hydrilla and Eurasian milfoil exclude native and more

chokes Unit 1 canal

Figure 11. Water hyacinth

**Jike Hot** 

beneficial species from establishing where they occur (USFWS 2003).

# **Invasive Animal Species**

One exotic species, the nutria, is the most abundant mammal on the Refuge. Although the nutria can be destructive to levees and vegetation, the species is beneficial as a food source for the Refuges alligator population (USFWS 2001). Control of other invasive species will be managed if need arises.

#### **HABITATS**

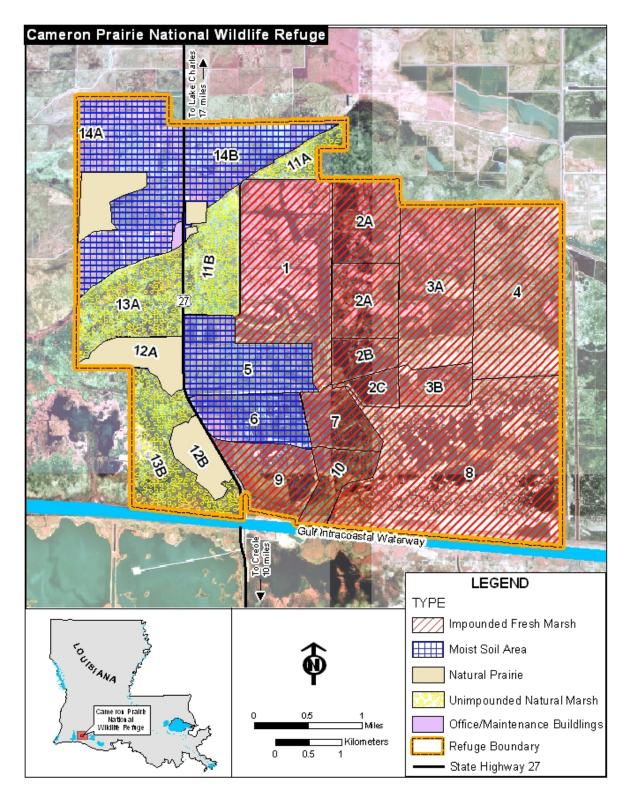
The Refuge consists of 9,621 acres of freshwater marsh, coastal prairie, and former agriculture (rice) fields converted to moist soil habitat (Figure 12). Table 4 shows a breakdown of land cover and habitat types on the Refuge.

Table 4. Land cover and habitat types on Cameron Prairie

Habitat/Cover	Acres
Agricultural Land (Fallow Pasture; Reverted to Marsh)	1,093
Natural Freshwater Marsh	1,402
Impounded Freshwater Marsh	4,796
Moist Soil Areas	1,493
Prairie	315
Canals, Roads, Levees, Spoil Banks, Etc.	522
Total	9,621
Sources: USFWS, 2003; 2002a, 2001	



Figure 12. Cameron Prairie habitat management types





# Wetlands (Marshes and Moist Soil Areas)

Cameron Prairie is located at the point of transition between prairie habitat and that of coastal marsh habitat. The 9,621-acre Refuge contains these habitat types along with habitats created through purposeful human manipulations of the land. Prior to the establishment of the Refuge, these manipulations were for commercial production of rice. Current manipulations are for the creation of early successional wetlands. These

wetlands are now managed for the production of annual plants that produce both vegetation and seeds for use by geese, ducks and other wetland bird species. Early successional wetlands are commonly known as moist soil habitats. The name, moist soil, refers to the way water is used to create the desired plant community. As was done with rice farming, moist soil habitats are manually disturbed using mechanical equipment, tractors and disks. Following this artificial disturbance, native plant seeds already existing

Figure 13. Mechanically created hemi-marsh

Wike Hoff

within the soil are allowed to germinate and then the soil is flooded to a shallow depth. Once plants reach maturity, fields are once again disturbed using tractors and water buffalos to create interspersed open water areas; it is the target to produce a 50:50 ratio of open water to standing vegetation in a design that produces maximum amounts of edge habitat between the two. Once accomplished, these broken vegetation styles are referred to as a "hemi-marsh" (Figure 13). The hemi-marsh areas of mixed open water and emergent vegetation at a ratio of one part open water to one part vegetation are preferred by many species of wildlife and provide nesting areas and cover.

Marsh and moist soil habitat account for 8,784 acres on the Refuge. Water level management in the marshes is conducted with the use of earthen levees and other water control structures. Some of the marshes are occasionally drained or treated with prescribed fire to promote native vegetation and reduce undesired species. These areas are flooded in early winter to benefit waterfowl (USFWS 1998).

Marsh management has been difficult on the Refuge due to insufficient pumping capabilities, changes to natural hydrology, and increases in populations of invasive species. In particular, management by pumping water off of Units 1 and 2, which are large impounded freshwater systems, has been largely ineffective (USFWS 2002a).

In 2002, water level management was made somewhat easier with the addition of new stoplog structures. These structures allow the Refuge to hold the desired water level in the marsh, while allowing excess rainwater to leave the impoundments by gravity drainage. The structures were effective for much of the year, with the exception of September through December, during which time rainfall was well above average and water levels outside of the impoundment backed water into the impoundment (USFWS 2003).

In the late 1990's and early 2000's, the Refuge's flooded freshwater marshes suffered from below normal precipitation. As a result, the substrate in several units was exposed,



allowing invasive species to become established. The most common of these species crowding the open water region are frogbit, cattail, maidencane, cutgrass, and California bulrush (USFWS 2001).

Moist soil management occurs on the upland areas of Units 5, 6, 7, 9, 14A and 14B of the Refuge. Historic levees constructed during the rice farming days have complicated the Refuge's ability to move water as efficiently as new moist soil management techniques require. The Refuge has redesigned its moist soil units to maximize acreages and improve water movement ability (USFWS 2002a).

The public use area behind the Visitor Center is managed for moist soil plants. This field is water buffaloed each fall to increase bird usage and provide quality viewing for the public (USFWS 2002a).

In the past, many of the Refuge's moist soil areas did not allow for water level management across the units. Due to drier than normal conditions in early 2000, Cameron Prairie staff were able to remedy this by constructing or rehabilitating approximately 16,000 feet of levee in Unit 14b and installing 18 new water control structures. This project provided nearly 158 acres of moist soil units that are capable of optimal water level management. In fall 2000, after a wet summer, dry conditions returned to the Refuge allowing a second moist soil project. The area had been dominated by an undesirable species, Vasey grass (*Paspalum urvillei*). Construction of a new levee in the unit will allow the Refuge to better manage water levels in the field and provide better habitat for moist soil species as well as minimize Vasey grass. Due to heavy rains in November 2000, this project was not able to be completed as scheduled (USFWS 2001). Heavy precipitation also prevented total completion of the project in 2002 (USFWS 2003).

In 2003, Refuge staff renovated some fields in Unit 14A (Figure 14). New levees were constructed to create subunits for improved water management capability. The new fields were disced and leveled. Vegetation in these fields responded well as did wintering waterfowl in the area. On several occasions 2,000 geese and 1,000 ducks used the area. Preparing moist soil fields for wintering waterfowl usually requires either mowing or rolling to provide an open area for birds to land in. In 2003, instead of opening up entire fields. Refuge staff used the hemi-marsh concept and tried to create a more natural marsh appearance. Waterfowl responded very well to the created marsh conditions, especially ducks and feeding geese. Since snow geese seem to prefer fields that are more open, a combination of opening an entire field surrounded by the hemi-marsh pattern may provide the best situation for all wintering waterfowl.

Figure 14. Unit 14A levee construction and moist soil rehabilitation project





#### **Forests**

Trees on the Refuge are limited to those along levees and spoil banks. The most common trees include black willow (*Salix nigra*), hackberry (*Celtis laevigata*), Chinese tallow, and toothache tree (*Zanthoxylum clava-herculis*). Woody shrubs include waxmyrtle (*Morella cerifera*) and baccharis (*Baccharis halimifolia*). There are also a few pine and cypress trees, which are important to perching birds (USFWS 2001).

#### **Prairie**

There are approximately 315 acres of high marsh habitat classified as "prairie" on the Refuge. This prairie habitat is interspersed with "pimple mounds," geologic formations about 20 to 40 feet in diameter that are 1 to 1.5 feet above the elevation of the surrounding terrain. One species of interest occurring in prairie habitat on the Refuge is gamma grass (*Tripsacum dactyloides*), which has been identified as a native plant to coastal prairies (USFWS 2001). The Cameron Prairie staff are restoring and maintaining prairie habitat on the Refuge by periodic prescribed burning, mowing, and discing (USFWS 2001; 1998). In October 2001, Unit 14A, Field A, 121 acres, was prescribed burned and subsequently disced. This was the first prescribed burn that occurred on the Refuge since 1998 (USFWS 2002a).

#### **VISITOR SERVICES**

The six priority general public uses on National Wildlife Refuges are hunting, fishing, wildlife observation, wildlife photography, environmental education, and interpretation. These wildlife-dependent uses are the Service's primary focus for the development of visitor use programs to increase awareness and appreciation of fish and wildlife resources on the National Wildlife Refuge System. All of these uses are available on Cameron Prairie National Wildlife Refuge as described below.

There are no designated hiking trails on Cameron Prairie, but visitors are permitted to walk along levees and dikes. The Refuge Visitor Center (Figure 15) is located on State Highway 27, and is open year-round, Monday through Saturday. A 10-minute, site-specific audio-visual program designed for welcoming and orienting is shown to visitors. There are currently no fees charged to visitors to the Refuge. Other programs and materials offered at the Center are discussed below (USFWS 2002c).

Figure 16 shows annual visitation to the Refuge for the past decade. These numbers include all hunters, fishermen, wildlife drive users, and Visitor Center visitors. The Refuge typically receives visitors from nearly all states and about 20 countries annually (USFWS 2003; 2002a, 2001).



Figure 15. Existing visitor facilities at Cameron Prairie National Wildlife Refuge

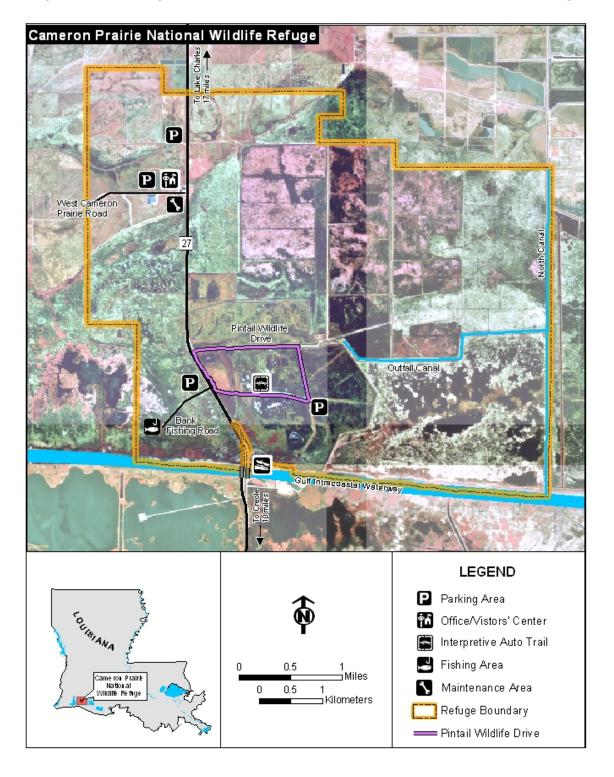




Figure 16. Annual Visitation for Cameron Prairie National Wildlife Refuge

#### Number of Visitors Year

# CAMERON PRAIRIE NWR PUBLIC USE

# **Hunting**

Hunting is allowed in designated areas (see Figure 17) of the Refuge during certain times of the year. Seasons and bag limits are within the guidelines established by the Louisiana Wildlife and Fisheries Commission but are generally more conservative to assure compatibility with other refuge objectives. The Refuge's hunting program is reviewed annually, and consists of the following:

- Big Game: Archery hunt for white-tailed deer, open October only in all other areas other than those listed as closed to all hunting.
- Waterfowl (ducks, geese, gallinules): Youth hunts including five blinds with decoys (two dozen duck and one dozen white-fronted geese). Participants are chosen by lottery for all Saturdays and select holidays during the State waterfowl season.
- Other migratory birds (initiated in 2002): Hunting for snipe is permitted during the remaining portion of the State-designated season following the closure of the State waterfowl season. Hunting for dove is permitted during the first split of the State-designated season. All state regulations are applicable for these two hunts.



**Cameron Prairie** B4 **O** O B3 National Wildlife Refuge B B Outfall Canal Pintail Wildlife Driv Bank Fishing Refuge Office Parking Archery, deer hunting refugewide, except closed areas Intracoastal Waterway Refuge Boundary Canals Paved Road Marsh Snipe and dove open areas Youth waterfowl hunt blinds - Unpaved Road Water

Figure 17. Cameron Prairie hunt area map

# **Fishing**

Closed

Fishing on the Refuge is permitted from March 15<sup>th</sup> through October 15<sup>th</sup>, and is limited to the canals adjacent to Bank Fishing Road, the State Highway 27 ditch (the most frequently used fishing area on the Refuge), and the Outfall Canal (accessible only via boat) (USFWS 1998; 2002b). However, fishing has been minimal at best in recent years due to increases in undesirable aquatic vegetation (USFWS 2002b). There are no boat ramps available on the Refuge, but boats can be launched from a public boat launch off State Highway 27. Motorized boat use is permitted only in Outfall Canal; the bank fishing area is restricted to non-motorized boat use (USFWS 1998; 2002b).



# Wildlife Observation and Photography

Pintail Wildlife Drive, a three-mile graveled auto tour route, is located two miles south of the Visitor Center.

The drive provides excellent wildlife observation and photography opportunities. There are five interpretive signs along the route describing wildlife species and marsh and plant ecology. Visitors can see wading birds, waterfowl, and alligators. The Service also maintains a photoblind (Figure 18) along Pintail Wildlife Drive which is available by reservation only and is typically used two to three times per year.

In addition, State Highway 27, which bisects the Refuge, is part of the Creole Nature Trail, a National Scenic Byway and an All American Road (USFWS 2002c; 1998). Visitors pass through several marsh habitats along the Creole Nature

Figure 18. Refurbished photo blind



Trail and can pull into nine access areas for wildlife viewing and photography.

The Visitor Center has an orientation video, species check lists, interpretive signs, wildlife displays, exhibits, dioramas, and a calendar of natural events to promote wildlife observation and appreciation. In addition, brochures listing optimum wildlife viewing times, access point information, and regulations are available at the Center (USFWS 2002c). Visitors are encouraged to use the Refuge viewing platform located a short walk from the rear of the Visitor Center. From the platform, visitors can observe an example of moist soil management and birds that seek the annual plant seeds produced by this management technique.

# **Environmental Education and Interpretation**

The primary themes interpreted at Cameron Prairie include the area's ecology, native fauna and flora, the Service's mission, and why the Service manages for fish, wildlife, plants, and habitats. The majority of interpretation at the Refuge occurs in the Visitor Center.

Environmental education and interpretive programs at the Refuge are coordinated and managed by the Southwest Louisiana Refuges Complex Outreach Coordinator. The Coordinator is stationed at Sabine National Wildlife Refuge and provides guidance and oversight to the Refuge. Currently, Cameron Prairie staff conducts two to three on-site programs and four to five off-site programs annually. In addition, each year seven to eight school groups visit the Refuge (USFWS 2002c).

Refuge staff occasionally participates in radio and television interviews and distributes news releases off-Refuge to inform the public of special events, openings, Refuge conditions, and wildlife viewing opportunities. Staff also host interpretive programs and talks at schools, clubs, the Southwest Louisiana Convention and Visitor Bureau, etc. (USFWS 2002c). Topics range from basic plant and wildlife identification for elementary school students to refuge management seminars at the local university (USFWS 2001).



#### REFUGE ADMINISTRATION

Refuge administration refers to the operation and maintenance of Refuge programs and facilities and includes new construction.

# Refuge Staff

The Refuge was administratively combined with nearby Sabine National Wildlife Refuge in 2000. Lacassine National Wildlife Refuge joined the Complex in April of 2004. The three Refuges now comprise the Southwest Louisiana National Wildlife Refuge Complex with Cameron Prairie serving as Complex Headquarters and management of the Cameron Creole Watershed Project. Various positions throughout the Complex have or will be targeted as positions with Complex-wide responsibilities. The Complex staff will support, direct, and manage the needs, resources, and staff of Cameron Prairie, Sabine, and Lacassine National Wildlife Refuges. Future plans to house the majority of the Complex staff at Cameron Prairie will only be accomplished with a building addition and additional support resources (equipment, vehicles, etc.).

At establishment, Cameron Prairie had eight full-time positions. The Refuge staff now consists of 5.5 permanent, full-time employees, with an occasional volunteer worker. Full-time positions include one Refuge Manager, one Assistant Refuge Manager, two Equipment Operators, one Electrical Equipment Repairer and one part-time Office Automation Clerk. In the fall of 2003, the vacant Refuge Biologist was converted to a Complex Biologist with responsibilities for all three refuges. There is also one additional employee who began working in 2002 under the Student Temporary Employment Program (STEP) (USFWS 2003).

Three of the 5.5 staff members presently are responsible for management and biological activities on the East Cove Unit, formerly a part of Sabine National Wildlife Refuge. The 14,927-acre East Cove Unit is part of the larger multi-agency Cameron Creole Watershed Project (64,000 acres), a marsh restoration effort for which the Service has management responsibility, as described in an Operations and Maintenance Agreement, dated December 18, 1981. The Refuge Manager spends 50 percent of his time on biological and management duties for the East Cove Cameron Creole Watershed Project while the Maintenance Worker spends 100 percent of his time on the Project. The Refuge Manager also serves as the Deputy for the Complex. The Complex Biologist is heavily involved in overseeing many of the responsibilities of managing the 64,000-acre watershed.

#### COORDINATION AND COOPERATIVE PROGRAMS

Refuge staff coordinates and cooperates extensively with state agencies, tribes, landowners, the public, conservation groups, oil and gas companies, and local agencies and organizations.



# FACILITIES AND EQUIPMENT

# **Equipment**

Cameron Prairie has earth-moving, vegetation control, and water management machinery and equipment that are vital to pursuing its purpose. The following equipment is kept at the maintenance compound south of the Visitor Center:

Airboat, 1997, 14" Kline Airboat, 2001, 14' Kline ATV, Honda Fourtrax 450, 4x4 - 2)Boat, Mud, Aluminum 16' Dozer, International TD-20 Dozer. John Deere 650 Excavator, Caterpillar 325L Forklift, Clark Grader, Caterpillar 3304G-45 Implement, Bush Hog, Land Pride 14' Implement, Bush Hog, 20' Implement, Disc, John Deere 24' Implement, Disc, Rome 17'

Implement, Disc, 12' Implement, Ditching Machine, Land Pride Implement, Land Leveler, Rayne Plane Implement, Water Buffalo, 20' Mower, John Deere 855 with 8' bush hoa Mower, Lawn Grasshopper Zero Mower, Lawn Kubota 72" Zero Turn Power Unit, Cummings 205 HP Power Unit, Cummings 174 HP Power Unit, Deutz Drive Power Unit, Deutz Drive, Mobile Pump, Gator 12" (2) Pump, Gator, 16"

Pump, 10" natural gas, Lo-Lift Moline Pump, Lo-Lift, 20" Pump, Lo-Lift, 24" (3) Pump, Lo-Lift, 30" Tractor, Case Tractor, Ford Tractor, John Deere 4960 Tractor, John Deere 7600 Tractor, John Deere 6410/Boom Mower Tractor, Kubota 90 HP 4x4 Trailer, Texas Brag, 18-foot Truck, Tractor Trailer, Low Boy

#### Roads

The most prominent road on Cameron Prairie is Louisiana State Highway 27 (Figure 19), which bisects the Refuge and accesses the Visitor Center. About 20 percent of the Refuge is to the west of State Highway 27, and 80 percent to the east. This road is the only paved road on the Refuge, and is maintained by the Louisiana Department of Transportation. While the Service has no regulatory authority on State Highway 27, which is designated as a Hurricane Evacuation Route, the Refuge cooperates with local law enforcement authorities during emergency situations (USFWS 2002c). During mandatory hurricane evacuation, law enforcement officials maintain an Emergency Command Post on the Visitor Center parking lot, stopping all traffic going south.

Figure 19. State Highway 27 bisects the Refuge



Leon Kolankiewicz

Three gravel roads provide the remaining public access on the Refuge. Bank Fishing Road is an old oil access road on the southern portion of the Refuge that provides



access to the fishing area. West Cameron Prairie Road, which starts at the Visitor Center parking area, is used by hunters during Refuge hunts and by private land owners to access their properties to the west of the Refuge. East Cameron Prairie Road, also known as Pintail Wildlife Drive, provides wildlife observation and photography opportunities.

O'Blanc Road is open to Refuge personnel only to access the northeastern portion of moist soil Unit 14B.

Visitor parking is available at four lots on the Refuge, two adjacent to State Highway 27, one at the walk-in hunting area, and one at the Visitor Center (USFWS 2002c).

#### RESEARCH NATURAL AREAS

Research Natural Areas are designated by Federal land management agencies to preserve plant and animal communities in a natural state for research purposes. They protect vanishing native habitats that exhibit outstanding ecological value by preventing unnatural encroachments and activities that might modify ecological processes. At this time Cameron Prairie has no designated Research Natural Areas.

#### WILDERNESS REVIEW

As part of the CCP process, lands within the legislative boundaries of Cameron Prairie National Wildlife Refuge were reviewed for wilderness suitability. No lands were found suitable for designation as wilderness as defined by the Wilderness Act of 1964.

Cameron Prairie does not contain a roadless area of 5,000 or more acres, nor does the Refuge have any units of sufficient size to make their preservation practicable as wilderness. The lands of the Refuge have been substantially affected by humans, particularly through agriculture, water manipulation, and through seismic exploration. As a result of both extensive modification of natural habitats and ongoing manipulation of natural processes, adopting a "hands-off" approach to management at the Refuge *per se* will not facilitate the restoration of a pristine or pre-settlement condition which is the goal of wilderness designation.

# ARCHAEOLOGICAL AND HISTORICAL RESOURCES

In addition to the natural habitat and wildlife that Cameron Prairie National Wildlife Refuge encompasses, it also holds resources of archaeological and cultural value. The Refuge is located in a region with a rich human history and pre-history. While cultural resources or properties have yet to be discovered at Cameron Prairie, it should be emphasized that they may well be present.

Prior to the arrival of Euro-Americans (pre-contact), it was inhabited by the Atakapa Indians. The Atakapa occupied the coastal and bayou areas of southwestern Louisiana and southeastern Texas until the early 1800s (Couser 2002). Archaeological evidence suggests that settlements have been present in this area since before American Indians learned to make pottery, approximately two thousand years ago. While "Atakapa" means



"eaters of men" in the language of the neighboring Choctaw, it is unknown whether the Atakapas' supposed cannibalism was for subsistence or ritual. Pre-contact Atakapans were hunters, gatherers, and fishers. Their society consisted of loose bands that moved on a regular basis from place to place within a given territory, gathering, hunting, and fishing. The alligator was very important to them, because it provided meat, oil, hides, and even insect repellent (oil). The Atakapan language has fascinated linguists and is among the better-recorded Native American languages. At one time it was believed to be associated with other languages of the Lower Mississippi River, but later this theory was abandoned and it is now classified as an isolated language.

Most of what is known about the appearance and culture of the Atakapa comes from eighteenth and nineteenth century European descriptions and drawings. The Atakapan people were said to have been short, dark, and stout. Their clothing included breechclouts and buffalo hides. They did not practice polygamy or incest. Their customs included the use of wet bark for baby carriers and Spanish moss for diapers. According to another custom, a father would rename himself at the birth of his first son or if the son became famous. In the creation myth of the Atakapa, humans were said to have been cast up from the sea in an oyster shell. The Atakapas also believed that men who died from snakebite and those who had been eaten by other men were denied life after death, a belief that may have lent support to the notion that they practiced ritual cannibalism.

The various bands of the Atakapas were reported to have traded not only with other Indians but with early French and Spanish explorers and traders as well. After the appearance of these Europeans, the Atakapa dwindled rapidly. An estimated 3,500 still survived in 1698; by 1805, only 175 remained in Louisiana. Just nine known descendants were recorded in 1909. Their downfall was brought about primarily by the invasion of and devastation of European diseases rather than through any direct confrontation with European settlers.

The next major phase of the area's human habitation occurred after the Treaty of Paris in 1763 concluded the French and Indian Wars (Feldman 1998). The British had already expelled French-speaking settlers—the Acadians—from Nova Scotia (in what is now one of the Maritime Provinces of Canada), in 1755. Their exile occurred as a result of the widespread turmoil and upheaval sweeping through French and British colonies in North America as England gained the upper hand in its struggle with France for the control of North America. The Acadians first arrived in "New Acadia." now Louisiana, then a colony of Spain, in 1764, and this migration continued for the next two decades (Hebert 2003). Even after all their wanderings following their expulsion from Acadia, the adjustment from Maritime Canada, with its sub-arctic climate and rocky, hilly terrain, to the Mississippi Delta, with its nearly subtropical climate and bayous, must have been difficult for the Acadians. Yet over time, the Acadians, later referred to as Cajuns, flourished and developed their own subsistence culture based on hunting, fishing, trapping, and some agriculture, that produced a unique cuisine and music, among other things. One of the most vivid exhibits at Cameron Prairie's Visitor Center consists of a talking mannequin of a woman, Taunt Marie, in a boat with her fishing rod describing the intimate relationship of the Cajuns to the land, the bayou, and its wildlife and fish.

Southern Louisiana is also known for its Creole culture and cuisine, although these are more noted in urban areas like New Orleans. While the Cajuns were specifically French in origin, the Creoles trace their heritage to Spanish, African, Italian, as well as French



influences, indeed, to any other peoples who chose to live in New Orleans (Royal Café no date). The roots of Creole culture date to the early 1700s, with the French settlement of La Nouvelle Orleans under its founder Jean Baptiste Le Moyne, Sieur de Bienville, governor of the Louisiana Territory. In 1763 the Louisiana Territory was traded to Spain, and Spanish influence increased. German and Italian immigrants and African slaves also contributed heavily to Creole culture, cuisine and music.

As stated above, no archaeological or historical sites have been documented at Cameron Prairie, but this does not mean they do not exist. The generally wet or even inundated condition of soils in the area, within marshes, bayous, and former rice fields, is not conductive to conducting archaeological surveys.

The Refuge at present does not have a Cultural Resources Management Plan (CRMP). The CRMP, when completed eventually, will specify what measures need to be taken at Cameron Prairie to identify, protect, and interpret the area's rich cultural history.

#### SOCIO-ECONOMIC PROFILE

Cameron Prairie Refuge is located in 1,313 square-mile Cameron Parish, Louisiana, one of the largest parishes (i.e., county equivalents) in the state. Cameron Parish is situated in the extreme southwestern corner of Louisiana, abutting the Gulf of Mexico to the south and Texas to the west. In 2003, the population of the parish was estimated at 9,708, a slight decline (3%) from the 2000 Census (USCB 2004). The median household income of the parish in 1999 was \$34,232, compared to \$32,566 for Louisiana as a whole. The same relative prosperity is reflected in a poverty rate below the state average. Approximately 12% of Cameron Parish residents lived below the poverty line in 1999, compared to almost 20% for all of Louisiana. Educational attainment is below the state average however, with only 8% of the population aged 25 or higher having a Bachelor's degree or higher, as opposed to the statewide average of 19%.

In 2003 transportation and warehousing was the largest of 20 major economic and employment sectors in the parish (STATS Indiana 2004). The Census Bureau classified occupations in Cameron Parish as shown in Table 5.

Table 5. Occupations of employed civilian population 16 years and older (2000)

Cameron Parish - Occupations of employed civilian population 16 years and older (2000)				
Occupation	Number	Percent		
Management, professional, and related occupations	772	18.5		
Service occupations	718	17.2		
Sales and office occupations	954	22.8		
Farming, fishing and forestry occupations	199	4.8		
Construction, extraction and maintenance occupations	594	14.2		
Production, transportation, and material moving	947	22.6		

Source: U.S. Census Bureau, Census 2000, Summary File 3, Profile of Selected Economic Characteristics



In terms of employment by industrial sector, the primary industries lumped as "agriculture, forestry, fishing and hunting, and mining" predominate in Cameron Parish, as shown in Table 6.

In terms of its racial and ethnic breakdown, as reported in the 2000 Census, Cameron Parish is 92.5% white, non-Hispanic, 3.9% black or African American, 0.4% American Indian, 0.4% Asian, and 2.2% Hispanic or Latino origin (USCB 2004). (The percentages do not add up precisely to 100% because of the difference between designated races — white, black, Native American, and Asian — and ethnicities, which are Latino and non-Latino.) In addition, 1.6% in the Census reported some other race or two or more races. Overall, the population of Cameron Parish has a greater percentage of non-Hispanic whites (92.5%) than the state as a whole (62.5%). That is, it is less diverse and has fewer minorities.

Table 6. Employment of civilian population 16 years and older by industry (2000)

Cameron Parish – Employment of civilian population 16 years and older by industry (2000				
Industry	Number	Percent		
Agriculture, forestry, fishing and hunting, and mining	696	16.6		
Construction	470	11.2		
Manufacturing	295	7.1		
Wholesale trade	143	3.4		
Retail trade	426	10.2		
Transportation and warehousing, and utilities	396	9.5		
Information	52	1.2		
Finance, insurance, real estate, and rental and leasing	155	3.7		
Professional, scientific, management, administrative, and waste management services	206	4.9		
Educational, health and social services	677	16.2		
Arts, entertainment, recreation, accommodation and food services	269	6.4		
Other services (except public administration)	213	5.1		
Public administration	186	4.4		

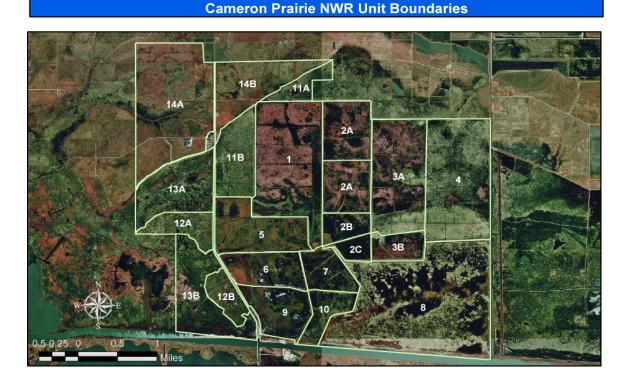
Source: U.S. Census Bureau, Census 2000, Summary File 3, Profile of Selected Economic Characteristics



#### LAND PROTECTION AND CONSERVATION

In keeping with the purpose for its creation, management efforts at Cameron Prairie are oriented toward the improvement of habitats under its jurisdiction for the benefit of waterfowl, wading and shorebirds, threatened and endangered species (in general, for there are none at the present time on the Refuge), and all other native wildlife. To this end, Refuge staff undertakes a vigorous program of active habitat restoration, management, and manipulation that includes levee and drainage canal construction and upkeep, discing, prescribed fire, planting, and exotic plant control. Figure 20 is a map of Cameron Prairie showing the location of each management unit. Table 7 shows the Refuge's management units and proposed management goals for each.

Figure 20. Cameron Prairie Management Units



# Left to the whims of the weather, most Refuge habitats would be either too wet or too dry to be optimal for wildlife. Thus, staff members are always attempting to improve water level management on the Refuge through a variety of means. For example, in 2002 new aluminum stoplog structures were added in several locations. These new structures allow Refuge staff to set the desired water level while allowing excess rainwater to leave the impoundments by gravity drainage. As part of the Louisiana State Highway 27 construction project that started in 2000, an underground irrigation system was installed. This system greatly increases the Refuge's ability to move water north and south.



**Table 7. Cameron Prairie National Wildlife Refuge Management Units** 

Unit	Acres	Description	<b>Current Management</b>
1; 2A; 2B; 2C; 3A; 3B; 4	3196	Impounded Freshwater Marsh	Passive/permanent water
5; 7	619	Moist Soil	Passive/limited pumping
6	263	Moist Soil	Moist soil/limited pumping
8	1600	Impounded Freshwater Marsh	Passive/permanent water
9; 10	474	Moist Soil	Passive/permanent water
11A; 11B 13A; 13B	1402	Unimpounded Natural Marsh	Passive
12A; 12B	315	Natural Prairie	Passive
14A; 14B	1230	Moist Soil	Moist soil/prairie
Source: USFWS, 2003			

Nevertheless, the Refuge's water level management continues to be ineffective due to inadequate pumping capacity in certain locations, such as Units 1 and 2, which are two of the Refuge's largest impounded freshwater systems. Since these units are impounded, water level management is crucial to providing a productive marsh and maximizing wintering bird capacity. Yet in recent times the Refuge was unable to pump water off these units and had to rely on gravity drainage. Pumps need to be maintained in good working order.

Figure 21. Native Walter's millet



/like Ho#

Inadequate levees have been one of Cameron Prairie's biggest impediments to moist soil management. Refuge personnel annually mow all accessible levees, approximately 97 linear miles, to control unwanted exotic and native woody species.

Dry weather promotes soil conditions that allow staff to work in units that would normally be saturated and unworkable. For example, dry conditions in early 2000 allowed for work in fields that are normally too wet. Staff took advantage of these conditions and started a major project in cooperation with the Ducks Unlimited Marsh program. Many of the Refuge's moist soil areas did not allow for optimal and uniform water levels across the units. To remedy this, Cameron Prairie staff rehabilitated approximately 16,000 linear feet of levee in Unit 14b and installed 18 new plastic or aluminum water control structures. This project provided 158 acres of moist soil units capable of optimal waterfowl and shorebird management.

The dry fall of 2000 allowed maintenance staff to start another moist soil project in Unit 14a, Field C. This area had become dominated by an undesirable species, Vasey grass. A 2001 levee project improved the ability to control water levels across the field to minimize Vasey grass, which prefers drier sites, and to manage for beneficial moist soil species.



Following heavy rains in November, this area received high goose use rates once it was flattened with a "water buffalo."

In recent years, the Refuge's flooded freshwater marshes have suffered from below normal precipitation. In 2000, water levels in Units 1, 2a, 2b, 2c, 3a, 3b, and 4 were the lowest recorded since Cameron Prairie was established in 1989. In the largest portions of these units the substrate was exposed, thus allowing many species to become established that normally are not found within the units. The most common species crowding the open water region are water hyacinth, frogbit, maidencane, cutgrass, California bulrush, and cattail.

Units 5, 6, and 9 were rolled flat with the "water buffalo" to provide access for wintering waterfowl. The border of Unit 6 is the Pintail Wildlife Drive. Pintail Drive also benefited from the dry spring. Following discing and land leveling in early spring, the area produced high yields of excellent waterfowl foods such as Walter's millet, Figure 21, (*Echinochola walter*) and smartweed (*Polygonum spp*). The Pintail Drive also has a moist soil area around the grit site that was again very popular with geese.

Typically the only management option in Unit 11 is prescribed fire. However, on occasion, staff can move a tractor and bush hog into the area to manage the rank vegetation. As soon as the water returns, white-tailed deer, waterfowl, and wading birds are observed using such mowed areas.

# **DETAILED UNIT HISTORY**

Each of the 21 units and sub-units at Cameron Prairie has its own management capabilities and constraints that figure into management prescriptions for that unit or sub-unit. The history for each unit is described briefly in the following pages.

#### Unit 1

During the 1950's, approximately 852 acres of freshwater marsh was leveed and pumped to create agriculture fields. From the 1950's to 1985 the areas were dewatered and rice cultivated on a 2-3 year rotation. Two large low-lift pumps were used to dewater the area to allow soil manipulation with farm equipment. Personal conversations with individuals with knowledge of these farming operations disclosed that the pumps were run practically year-round to keep areas dry. Fuel costs during this time were of no concern, since the pumps were fueled by natural gas supplied by pipelines crossing the property at no cost to property owners. For roughly 25-30 years the area was drained and disced. Farming operations ceased in 1985.

Upon termination of farming operations the properties were leased for a commercial duck hunting facility. Dewatering of the area on a yearly basis ceased. Years of drying and discing caused the rich organic soils in the area to oxidize, eventually lowering the soil levels. When the commercial hunting facility was established, the areas were allowed to fill with water. Field depths were approximately 18 - 36 inches deep, with deeper areas in old canals. Water shield (*Brasenia schreberi*) and white water lily (*Nymphaea odorata*) quickly became established in the area. With water shield being the predominant aquatic species, numerous wintering waterfowl were attracted to the area.



To facilitate access and travel between several impounded areas, the farming infrastructure (drainage and flood canals) was breached to allow boat traffic between units. This created approximately two large units of 1,500 acres or more. When the Refuge was purchased, several of the breaches in the levees were closed to try and facilitate better water control and management in these units. However, with deterioration of canal systems through vegetation encroachment and lack of funds to operate pumps year round, the units began to close in through vegetation succession. Since purchase of the Refuge in 1988, the quality of wintering waterfowl habitat in these areas has declined due to the expansion of emergent vegetation, primarily California bullwhip (also called California bulrush) and maidencane.

Prior to Service acquisition, the water-to-emergent vegetation ratio in these units was approximately 75 percent water to 25 percent emergent vegetation. Currently (2000) the water-to-emergent ratio is roughly 35 percent water to 65 percent emergent vegetation. The Refuge currently has partial control capabilities through pumping to dewater the area; however, water can no longer be pumped into the units.

#### Unit 2A

From the 1950's until 2001-2002, the history of this sub-unit is very similar to that of Unit 1 above. During 2001 – 2002, the Refuge constructed a levee across Unit 2 to create two units of approximately the same size. The plans were to dewater a small area, thus decreasing time required prior to manipulation. The southern unit created by the cross levee was dewatered and an initial discing took place in the late summer. Unfortunately, a tropical storm producing heavy rains flooded the area. With the fall and winter quickly approaching, the water was left on the unit.

#### Unit 2B

From the 1950's until 1985, the history of this sub-unit is very similar to that of Unit 1 above. When farming operations stopped, the properties were leased for a commercial duck hunting facility. Annual dewatering of the area ceased. By the time the Refuge was purchased, Unit 2B was dominated by maidencane, with very little open water. Over the years these open water areas have all but disappeared. The area now has very little or no value as waterfowl habitat.

#### Unit 2C

The history of this sub-unit is identical to that of Unit 2B above. Unit 2C has very little or no value as waterfowl habitat, as in the case of Unit 2B.

# **Unit 3A & 3B**

The history of this unit, with its two sub-units, is similar to the history of the previous units. The Refuge currently has minimal capabilities to manage water within this unit.

## Unit 4

Much of this unit's history was similar to that of Unit 1. However, only a small portion of the unit was ever pumped for rice production; most was generally used for cattle grazing. Because Unit 4 was not farmed, the soils did not oxidize to the same extent as the farmed units. Under private ownership, the area was dominated by maidencane with small open water areas. With the cattle grazing aspect removed from the area, maidencane stands began to become very dense and encroached into the watered



areas. The unit is now virtually 100% dominated by maidencane. Over the past four years two wildfires have occurred within this unit.

#### Unit 5

Unit 5 has a similar history to most of the others. During the 1950's approximately 435 acres of freshwater marsh was leveed and pumped to create agriculture fields on which rice was cultivated until 1985 on a 2-3 year rotation. One large low-lift double discharge pump was used to dewater and flood the area and for 25 - 30 years the area was drained and disced.

Upon termination of farming operations the properties were leased for a commercial duck hunting facility. Dewatering of the area on a yearly basis ceased. When the Refuge was purchased, the dominant vegetation within the unit was four corner grass (*Eleocharis quadrangulata*), maidencane, and other vegetation with low wildlife value. The old pump and engine were replaced; however, the deteriorated canals and levees made water management difficult. Pumps had not been operated adequately to maintain the area in an early vegetation stage, thus the unit began to close in through vegetation succession.

#### Unit 6

Unit 6's history is much like Unit 5's: from the 1950's to the mid-1980's, it was drained and disced regularly to cultivate rice on 2-3 year rotations. Later it was leased for commercial duck hunting. When the Refuge was purchased, the dominant vegetation within the lower areas within the unit was four corner grass, maidencane, and other vegetation with low wildlife value; the higher elevations were dominated by Vasey grass, sumpweed (*Iva annua*), and other grasses and forbs. With no agricultural practices the levees and higher portions of the fields were being colonized by wax-myrtle, marsh elder (*Iva frutescens*), Chinese tallow and other woody plants. The old pump and engine were replaced. The Refuge tries to maintain this area in early succession, since it is contained within the Pintail Wildlife Drive.

# Unit 7

During the 1950's approximately 184 acres of coastal prairie and freshwater marsh were leveed and pumped to create agriculture fields. With the same low-lift pump used practically year-round on Units 6, 9, and 10, Unit 7 was dewatered, a total of 921 acres were disced and cultivated for rice. Farming operations stopped in 1985, at which time Unit 7, along with others, was leased for commercial duck hunting. When the Refuge was purchased, the dominant vegetation within the unit was four corner grass, maidencane, cattail, and other plants with little wildlife value. The old pump, engine and pump house have been replaced. The pump is inefficient at managing water within all four units. The Refuge has attempted to improve water management capabilities through levee and canal maintenance; however, it has proven to be difficult and costly.

#### Unit 8

During the 1950's approximately 1,600 acres of freshwater marsh were impounded to create a reservoir for farming operations. From the 1950's - 1985 the area was maintained as a reservoir in case of low rainfall for irrigation purposes. After farming ceased, the area was utilized for waterfowl hunting. With little maintenance, levees deteriorated, eventually breaching near the Gulf Intracoastal Waterway. Water level management within the unit is difficult, if not impossible.



Dominant vegetation within the unit is four corner grass, maidencane, cattail, white water lily (*Nymphaea odorata*), water shield and other submerged and emergent vegetation. The unit has proven to be very attractive to wintering pintail and mallards utilizing the Refuge. The Refuge has attempted to improve water management capabilities through levee and canal maintenance but this is difficult and expensive.

Unit 8 was proposed as a public fishing area in February, 1992. Fishery biologists recommended the area be opened for fishing in March of 1992. It was announced shortly after in a news release by the Refuge that "Work continues on renovation and development of the 1,600-acre impoundment that will be stocked with sport fish for future fishing opportunities." It was determined that a levee on the south end of the unit would have to be constructed and other surrounding levees improved sufficiently to maintain water levels two feet deeper than existing water levels.

In 1992, the Refuge submitted requests for funding this project through its fiscal database. The most current guidance projects funding to be available in the year 2011.

#### Unit 9

The history of Unit 9 from the 1950's to the 1980's parallels that of units 6, 7, and 10. Like those units, Unit 9's 317 acres were dominated by plants with low wildlife value when the Refuge was purchased. In addition to four corner grass, maidencane, and cattail, Unit 9 had large quantities of Chinese tallow, black willow, and wax-myrtle. The Refuge has attempted to improve water management capabilities through levee and canal maintenance, but this is difficult and costly.

#### Unit 10

This unit's 157 acres share a common history of rice cultivation, dewatering, discing, and subsequent duck hunting with units 6, 7, and 9. As in the case of those units, water management in Unit 10 has proved difficult and costly.

#### Unit 11A & B

While most of the lands that now comprise the Refuge were converted to agricultural fields, Units 11 A & B remained unimpounded and in a somewhat natural state. The areas were used for cattle grazing and for recreational hunting. Prior to the purchase of the Refuge these activities kept several ponds and canals free of vegetation and accessible. However with removal of these activities, many of the ponds and canals became vegetated, reducing water flow, access and value as wildlife habitat. On several occasions the Refuge has been approached by local officials as to the possibility of improving water movement from the area, as it affects a small community north of the Refuge.

Dominant vegetation within the unit is maidencane, giant cut-grass (*Zizaniopsis miliacea*), sawgrass (*Cladium jamaicense*), phragmites (*Phragmites communis*), and cattail. On higher elevations and along canal banks, black willow and Chinese tallow have become established.

# **Unit 12A & B**

Like Unit 11, Units 12 A & B remained unimpounded, in a somewhat natural state, and were used for cattle grazing and recreational hunting. The previous landowners utilized



these activities as well as using fire in attempts to control unwanted vegetation while providing access and recreation activities. However, with removal of these activities much of the area has become dominated by undesirable vegetation, reduced water flow, decreased access and reduced value as wildlife habitat. In the 14-year history of the Refuge this area has been prescribed burned only once. Unique features of the area are pimple mounds, small mounds 30 – 40' round and one to two feet higher in elevation than the surrounding area. Shrubs growing on these pimple mounds are important to many grassland dependant birds, both migratory and non-migratory. Dominant vegetation within the unit is identical to Unit 11's with the addition of wax-myrtle on higher elevations and canal banks.

# **Unit 13A & B**

The history of this unit is virtually identical to the history of Unit 12 just above.

# Unit 14A & B

Units 14A & B are located in the margin or ecotone where historical coastal marshes met the more upland coastal prairies. During the 1950's approximately 1,400 acres of coastal prairie were leveed, pumped, and leveled for commercial rice production. These areas were farmed on a 2-3 year rotation until the Refuge was established in 1988, after which farming acreage declined each year until it ceased altogether in 1995. After farming stopped, the plant community changed and came to be dominated by Vasey grass by 1999. The Refuge has been trying to improve water management capability in 14A & B to create quality moist soil units for reliable food production each fall. This has been achieved by creating more manageable units or fields. Portions of Units 14 A & B will be managed for restoration of native prairie.

#### REFUGE RELATED PROBLEMS

#### INTRODUCTION

Management and control of water flows, levels, and moist soil units are Cameron Prairie's greatest long-term challenges. There is a need to improve the Refuge's capability and flexibility to manage several of the impoundments and moist soil sites through better water control and vegetative control methods. Optimal moist soil management requires very precise methods to control water levels, such as pumps, wells, irrigation, and leveling. Several important impoundments now lack drawdown capabilities (that would be provided by pumping). They also lack sub-levees, fire, and soil disturbance at times to maintain preferred vegetation-water ratios, desirable foraging plants, and water levels.

#### UNDESIRABLE OR INVASIVE SPECIES

Hydrilla, water hyacinth, salvinia, and Eurasian milfoil are common nuisance exotic species that infest the Refuge. Water hyacinth and salvinia have clogged most of the Refuge canals to the point that pumping operations have become more costly to conduct. Other undesirable aquatic plants exclude native and more beneficial species from establishing in the areas in which they occur.




## OIL AND GAS ACTIVITIES

#### General Information

Cameron Prairie does not hold the mineral rights for any of the acreage in its trust. Historically, a total of 19 wells have been dug on the land comprising Cameron Prairie National Wildlife Refuge, with 6 of these occurring since the Refuge was established. All have been plugged. The earliest known well dug was in 1953. Numerous seismic surveys have been conducted on the Refuge. The latest seismic activity occurred in 1996 on a total of 6,019 acres. Existing oil and gas infrastructure consists of three active underground transmission pipelines crossing the Refuge. These lines do not service producing wells on the Refuge, but move product through it.

Figure 22. Oil and gas test well



Mike Hoff

Owners of the mineral rights infrequently request access to their oil and gas exploration rights. As recently as 2000, the Refuge permitted an exploratory well in Unit 9 (Figure 22). Nothing was found and the drilling activity required significant oversight and involvement by Refuge personnel to ensure proper cleanup and disposal of hazardous materials.

As the need for oil and gas increases, the Refuge will likely find itself with additional oil and gas related activities including wells, storage facilities, and pipelines. Additional coordination between oil companies and Refuge maintenance staff is required when actively managing the units containing these pipelines. Acquisition deeds stipulated that oil and gas operations were not to interfere with the purpose of the Refuge, but ultimately stated that the Refuge could not prevent the sub-surface owner from exercising their rights to access and develop their minerals. A mutually agreed upon Special Use Permit is issued for all oil and gas operations to communicate Service expectations and environmental concerns to all operating companies.

In accordance with current U. S. Fish and Wildlife Service policy which is derived from a July 17, 1986, Department of the Interior Solicitors Office Opinion and Louisiana State mineral rights law, owners of sub-surface oil and gas mineral rights must be granted a reasonable and necessary means of extraction and production.

In more explicit terms the Solicitor's opinion states:

The United States has a number of rights as a surface owner of refuge lands in Louisiana:

1. It may request the mineral owner to alter its proposed operation to accommodate existing and planned uses of the refuge, provided that the burden on the mineral owner is not unreasonable.



- 2. It may insist that the mineral owner use only the minimum amount of land that is required to carry out the operations.
- 3. The necessary operations that are performed on the refuge must be carried out in a manner which is least injurious to refuge resources.
- 4. Upon conclusion of each separable phase of operation the mineral owner must restore the surface to its original condition, insofar as is practicable. This will include filling pits no longer required, leveling land, cleaning up spilled oil and salt water, reseeding, and repair or replacement of damaged improvements.
- 5. Access roads damaged by the mineral operator must be put in a condition for use by the United States, although they need not be completely regraded if damage is recurring and unavoidable.

# The United States may not:

- 1. Charge a mineral operator for excavation of dirt on the lease where the dirt is required in order to carry out the operation.
- 2. Charge for destruction of timber unless such right was reserved by the United States "grantor".
- 3. Interfere with the reasonable and necessary operations of the mineral owner.

# Mitigation

The Refuge initiated a 250-acre marsh restoration project in Unit 2 with mitigation funds from oil and gas activities. The goal of this project was to restore the southern half of Unit 2A to a state that mimicked the marsh conditions present when the Refuge was first acquired. Lack of soil manipulation had converted this unit from Brasenia flats to undesirable plants not attractive to waterfowl. Other oil and gas mitigation funds were used to acquire vegetation maps and a computer and software for geographic information databases which aid in monitoring and inventory of Refuge habitat.

#### Contamination

Historically, wells were drilled using open, earthen pits for mud circulation and storage during drilling operations. The drilling mud was oil based and the cuttings that were removed from down hole have been known to contain heavy metals, naturally occurring radioactive material (NORM), and other forms of contamination. These open earthen pits were closed or capped, but remain on the Refuge. Information exists on the locations of these closed pits, and plans for testing are being considered to try and detect if any leeching or other residual impacts have occurred.

# **Transmission Pipeline Right-of-Ways**

Right-of-ways were inherited for transmission lines that traverse the Refuge for the purpose of transporting oil, natural gas, synthetic liquid or gaseous fuels, or any refined petroleum based product. Transmission lines are usually large in diameter and transport



product to or from large processing plants. These pipelines do not service mineral production from sub-surface minerals, but require a corridor of refuge land for transportation. In contrast, flowlines are usually the smallest in diameter and transport raw product from individual wells, from sub-surface mineral production, through the production separation process. Gathering lines, similar to flowlines, usually "gather" the production from multiple wells and transport it to production facilities. Permits for right-of-ways are not issued for flowlines and gathering lines.

Existing oil and gas transmission lines and their associated right-of-ways on Southwest Louisiana National Wildlife Refuges that have been in place for decades have become manageable over the years. Their long-term effects on the environment, which have been identified as creating pathways for saltwater intrusion into freshwater marshes, are being indirectly addressed through numerous wetlands management programs and laws such as the Louisiana Coastal Act, the Coastal Louisiana Wetlands Planning Protection and Restoration Act, the North American Wetlands Conservation Act and many local government and private watershed initiatives such as the Cameron Creole Watershed Management Plan. These laws and initiatives have led to the development of significant wetland restoration projects which have mitigated the effects of some negative impacts associated with oil and gas transmission lines and associated right-of-ways.

# **Future Management**

Existing oil and gas transmission lines on approved U.S. Fish and Wildlife Service right-ofways currently within a National Wildlife Refuge will be managed as per U.S. Fish and Wildlife Service Policy 603 FW 2 in general, and explicitly under section 2.11D which states:

Existing right-of-ways: We will not make a compatibility determination and will deny any request for maintenance of an existing right-of-way that will affect a unit of the National Wildlife Refuge System unless (1) the design adopts appropriate measures to avoid resource impacts and includes provisions to ensure no net loss of habitat quantity and quality; (2) restored or replacement areas identified in the design are afforded permanent protection as part of the national wildlife refuge or wetland management district affected by the maintenance; and (3) all restoration work is completed by the applicant prior to any title transfer or recording of the easement, if applicable. Maintenance of an existing right-of way includes minor expansion or minor realignment to meet safety standards. Examples of minor expansion or minor realignment include: expand the width of a road shoulder to reduce the angle of the slope; expand the area for viewing on-coming traffic at an intersection; and realigning a road to reduce the amount of curve.

New construction for oil and gas transmission line right-of-ways will not be permitted because they can significantly contribute to further land loss on coastal Louisiana national wildlife refuges. Canals built for the construction and repair of oil and gas transmission lines allow saltwater to penetrate further inland, particularly during droughts and storms and can have severe effects on wetlands (Wang 1987). This is evident for the oil and gas transmission line right-of-ways which were established in accordance with the Federal Department of Transportation and Louisiana Department of Transportation regulations already established on Sabine National Wildlife Refuge. Oil and gas transmission lines constructed since the 1940's are still readily apparent. Compaction and displacement of hydric soils during oil and gas transmission lines repair or construction reduces water exchange and can result in increased waterlogging and plant mortality (Swenson and Turner



1987). Excavation necessary for oil and gas transmission line construction causes significant hydrological changes. Exposing hydric soil to oxygen changes the natural ecological processes, including chemical transformations, sediment transport, vegetation health, and migration of organisms. Furthermore, by altering salinity gradients and patterns of water flow, the natural process by which coastal marshes are replenished and protected cannot occur (U.S. Army Corps of Engineers 2004).

Restoration of coastal marsh is a priority on national wildlife refuges in the Louisiana coastal zone. Approximately \$24 million from CWPPRA has been dedicated to construct 8 coastal restoration projects, and another \$12 M is approved to construct two more projects within the Southwest Louisiana National Wildlife Refuge Complex. Extensive changes and alterations due to new pipeline right-of-ways could negatively affect restoration project predictability and life span. The stability created through these restoration projects could be jeopardized when major hydrologic changes occurred due to new pipeline construction. Therefore, managing existing pipelines and right-of-ways in accordance with current Service Policy, and state and Federal law is permissible under current conditions. Any expansion beyond the current conditions will be an inappropriate use considering the current status of Louisiana's coastal wetlands and the Fish and Wildlife Service's role in managing and protecting this state's coastal resource.

# CATTLE

Cattle occasionally enter the Refuge from adjacent private properties. Wildlife disturbance may occur when access is granted to recover cattle. Moreover, a major highway (State Highway 27) bisects the Refuge. Trespassing cattle may wander near or on the highway, posing safety concerns to motorists and visitors using Refuge resources and facilities.

#### ADJACENT PROPERTY ACCESS

Access to adjacent landowners' property is only possible by going through the Refuge. This area, though technically not an inholding of the Refuge, acts as one because other than the Refuge access, the property is surrounded by water. People using this road through the Refuge can greatly disturb migratory birds and local wildlife.

# **REFUGE CONSERVATION PRIORITIES**

During the week of March 25 - 29, 2002, a diverse team of about 25 biologists, ecologists, planners, and other natural resources specialists from the Service, university, state, and non-governmental organizations participated in a Biological Review of Cameron Prairie's wildlife and habitat. The review was multi-purpose in nature, being driven largely by the Refuge System Improvement Act of 1997 requiring each refuge to prepare a CCP, giving priority to: wildlife first; original purpose of Refuge establishment; mission of the Refuge System; biological integrity; and the six priority public uses. In addition, the review enabled a more holistic look at how the Refuge could fit into accomplishing numerous system-wide and landscape conservation needs.

The team presented a list of their recommendations and identified the Refuge's top four biological needs.



#### TOP BIOLOGICAL RECOMMENDATIONS

- 1. The Refuge needs to place highest priority on more intensive and systematic monitoring, recording, and refining of management actions (i.e. adaptive management). This can be accomplished by placing additional emphasis on inventorying and recording the current habitat conditions and results of passive and active management actions.
- 2. Second in priority is the need to improve the Refuge's capability and flexibility to manage several of the impoundments and moist soil sites via better water control and vegetative control methods.

Moist soil management will require very precise methods to control water levels (pumps, wells, irrigation, leveling probably required). This may require new wells, special pumps, and a 4-wheel drive tractor.

Several key impoundments need to have drawdown capabilities (pumping) and at times sub-levees or fire or soil disturbance to maintain preferred vegetation-water ratios, desirable foraging plants, and water levels. This will also require invasive vegetation control in several drainage canals. New water control structures, better two-way pumps, etc., will be required.

- 3. Third in priority is the need to provide and ensure a rotational mix of habitat types on the 9,621-acre Gibbstown portion of the Refuge. This will require (1) early-water habitat types, (2) shallow mud flats for shorebirds and (3) fall/winter habitats/water depths for waterfowl and other water birds. The Refuge should work toward a mosaic of habitat types that are beneficial to game and non-game avian species.
- 4. Fourth of the top biological needs is to ensure that public uses and other human activities do not impact the sanctuary requirements of migratory birds (foraging, roosting, nesting, pairing, rookeries, etc.) to a point where daily disturbance is overbearing. Additionally, public uses should not increase to the point where Refuge staff's time cannot be adequately devoted to a "Wildlife First" priority regarding management, inventory, and monitoring needs of the Refuge.





# III. Plan Development

#### **OVERVIEW**

The process for developing this plan first began in March of 2002 with a biological review conducted by representatives of the Service and conservation partners from McNeese State University in nearby Lake Charles, Louisiana Department of Wildlife and Fisheries, and the Gulf Coast Joint Venture Office of the North American Waterfowl Management Plan. Over 25 biologists spent a week conducting a critical review of the Refuge's existing biological programs and developing a set of recommendations for future desired conditions. A comprehensive public use review was held in June of 2002 with ten reviewers representing the Service, the Creole Nature Trail, and Louisiana Department of Wildlife and Fisheries. Their recommendations helped determine the proposed alternatives, goals, objectives, and strategies found in this document.

A series of scoping meetings were held to obtain input from the general public. Meetings were held in various communities in Cameron Parish in 2002 as follows: October 1, Carlyss; October 8, Grand Lake; October 10, Cameron; October 16, Hackberry; and October 17, Johnson Bayou. Approximately 25 people in total attended these meetings. On January 16, and February 4, 2003, public open house meetings were held in Lake Charles with a total of 33 people attending. Comment forms were placed in the Refuge Visitor Center and invitations to comment or provide input were issued at various special events. Various issues emerged from these meetings and were considered during the preparation of the plan.

#### SCOPING ISSUES

Issues identified during public scoping meetings were primarily requests to expand existing hunting programs on the Refuge. Written comments on the Refuge were received from four people.

Comments from the public included:

- Extend the deer hunting season on the Refuge to allow hunting during the duck season split (a planned interruption during the 60-day hunting season to extend the season to allow hunting when waterfowl are still abundant) and the first two weeks of January.
- Open non-waterfowl management areas of the Refuge for additional bowhunting opportunities.
- Maintain and mow roads and levees to improve hunter access.
- Expend funds on wildlife rather than on buildings.

Comments and recommendations expressed during the biological and public use reviews are listed below. Of concern to the biological and public use review teams were maintenance and upkeep of water delivery systems, the need for improved survey and monitoring, control of undesirable species, use of fire for habitat improvement, establishing native habitats, aging infrastructure, declining habitat conditions, providing



additional public use opportunities, and finding solutions to conflicts between the needs of people and the needs of wildlife.

#### **HABITAT**

- Infrastructure for water management is deteriorated.
- Expansion of native coastal prairie is needed.
- There are a lack of baseline surveys and studies on the Refuge.
- Data collecting and archiving of management actions and results are needed.
  - Fire management needs to be utilized.
- Control of exotics and invasive species such as Chinese tallow trees and maidencane needs to be developed.
- Aging equipment, costly repairs, and lack of equipment deter improvements to habitat.
- Obtain or replace pumps to better manage water levels.

#### WILDLIFE

- Waterfowl numbers are declining due to deteriorating habitat conditions.
- Exotic nutria may impact, damage, or alter habitat conditions.
- There is no management emphasis on certain wildlife species, including fish, reptiles, and amphibians.

#### **PEOPLE**

- Determine if there is a need for increased fishing opportunities.
- Monitor and control public use to minimize disturbance to wintering waterfowl.
- The lack of staff to manage Refuge biological programs is an issue that will be improved if two biological science technicians are hired.
- Since most of the Refuge boundary has not been surveyed, it is difficult to enforce game violations and protect wildlife and habitat near Refuge boundaries.
- The public access road behind the Visitor Center is in disrepair, floods during high water, is unsafe, and needs to be improved.
- The Refuge provides access for adjacent private landowners and their guests with no other access to their land. Acquisition of this property will result in fewer disturbances to wildlife and eliminate law enforcement problems.




- The Refuge should enroll in the Recreation Fee Program for hunting programs.
- Develop Visitor Services, Interpretive, and Volunteer Plans.
- Develop and implement an environmental education program that complements the one at Sabine National Wildlife Refuge.
- Increase fishing opportunities especially for youth.
- Upgrade kiosks, video, and other interpretive exhibits.
- Extend Boardwalk all the way around the building to connect to the back observation deck.
- Staff should seek opportunities to be more involved in the community.
- Hire a law enforcement officer and an education specialist.

In addition to the above concerns identified by the public and the biological and public use reviews, the Service identified the protection and preservation of its cultural resources and the Refuge's potential for wilderness designation as important issues.

# **PUBLIC COMMENT**

The Draft Comprehensive Conservation Plan and Draft Environmental Assessment was made available for public review from August 1, 2005, through close of business on September 5, 2005. Approximately 350 copies of the plan were distributed to members of the public, Federal, state, and parish agencies, tribal governments, conservation groups, elected officials, public libraries, and the media. An open house was held on August 18, 2005, from 2:00 p.m. to 7:00 p.m. for interested parties to discuss the Plan with Refuge officials and submit comments. Attendance at the meeting totaled 5 people. An update was sent to remind people on the mailing list of the opportunity to comment as well as a news release to the media on August 1, 2005. The Service responded to nine comments on the Plan (See Appendix I).







# IV. Management Direction

# INTRODUCTION

On national wildlife refuges, the Service manages fish and wildlife habitats by taking into account the needs of all resources in decision-making. First and foremost, however, fish and wildlife conservation assumes priority in refuge management. The National Wildlife Refuge System Administration Act of 1966 (16 U.S.C. 668dd-668ee), as amended by the National Wildlife Refuge System Improvement Act of 1997, clearly establishes that wildlife conservation for the benefit of present and future generations of Americans is the singular National Wildlife Refuge System mission. *House Report 105-106* accompanying the National Wildlife Refuge System Improvement Act of 1997 states "...the fundamental mission of our System is wildlife conservation: wildlife and wildlife conservation must come first."

However, the Improvement Act also recognizes that wildlife-dependent recreational uses involving hunting, fishing, wildlife observation and photography, and environmental education and interpretation, when determined to be compatible, are legitimate and appropriate public uses of the Refuge System and that these compatible wildlife-dependent recreational uses are the priority general public uses of the Refuge System.

Another requirement of the Improvement Act is for the Service to maintain the ecological health, diversity, and integrity of refuges. National wildlife refuges in the Chenier Plain of the Gulf Coast include both brackish and freshwater marshes, in addition to coastal prairies, agricultural areas and some woodlands and swamps. Valuable coastal marshes in the region have declined tremendously in quantity and quality over the past century, due to both human and natural causes. To offset these historic and continuing habitat losses within the broader coastal ecosystem, Cameron Prairie National Wildlife Refuge and other public lands provide a biological "safety-net" for migratory waterfowl and nongame birds, threatened and endangered species, and resident species.

#### VISION

Cameron Prairie National Wildlife Refuge will become a haven of prime habitat for the benefit of migratory birds and other wildlife. Visitors to the Refuge will enjoy a quality outdoor experience which will result in an enhanced appreciation of wildlife and their habitats. The Refuge will be a showcase of excellent land management stewardship, demonstrating a balance between intensive wildlife management strategies and safeguarding the Refuge's ecological integrity, for the conservation and preservation of wildlife and their habitats. The Refuge will serve as the Headquarters for the Southwest Louisiana National Wildlife Refuge Complex which will support the needs, resources, and staff of Cameron Prairie, Lacassine, and Sabine National Wildlife Refuges.



# **GOALS, OBJECTIVES, AND STRATEGIES**

The goals, objectives, and strategies addressed below are the Service's response to the issues, concerns, and needs expressed by the planning team, Refuge staff, and public. These goals, objectives, and strategies reflect the Service's commitment to achieve the mandates of the National Wildlife Refuge System Improvement Act of 1997, the mission of the National Wildlife Refuge System, the North American Waterfowl Management Plan and other special purpose management plans, and the purpose and vision for Cameron Prairie National Wildlife Refuge.

In addition, implementation of the goals, objectives, and strategies will help the Refuge maintain and restore, where appropriate, the biological integrity, diversity, and environmental health of the Refuge. The Refuge will also contribute to the biological integrity, diversity, and environmental health at larger landscape scales (regional, ecosystem, and national levels). Examples of the Refuge's commitment to the principles of biological integrity, diversity, and environmental health are restoration of native prairie, mimicking hydrological processes for habitat restoration, and providing habitat for endemic species such as mottled ducks.

Depending upon the availability of funds and staff, the Refuge staff intends to accomplish these goals, objectives, and strategies over the next 15 years.

GOAL A: HABITAT — Preserve, restore, and enhance diverse habitats to provide favorable conditions for migratory and native wildlife species.

**Objective A—1: Moist Soil Units** — Establish adaptive management capabilities on Units 5, 6, 7, 9, 10, and 14A and B (2,586 acres) to provide shallow water and emergent wetland plant species for waterfowl, shorebirds, and wading birds.

Discussion: When farming operations halted at Cameron Prairie in the 1980s, many of these units were leased for a commercial duck hunting facility. Dewatering of the area on a yearly basis ceased. When the Refuge was purchased, four corner grass, maidencane, and other vegetation with low wildlife value dominated many areas. Even with replacement of old pumps and engines, deteriorated canals and levees made water management difficult. Pumps had not been operated adequately to maintain the area in an early vegetation stage; thus these units began to close in through vegetation succession.

Strategy (a) — Moist soil units will be maintained in early successional native plant communities for the production of annual seed crops to encourage and improve use by wading birds, shorebirds, and several waterfowl groups. Management actions will include drawdown timing and duration, fire, discing, soil disturbance, mowing, herbicide application, and water buffaloing.

Strategy (b) — Provide moist soil habitat and mudflats from mid-August through October for early migrating waterfowl and shorebirds.

Strategy (c) — Provide moist soil habitat from November through March for wintering waterfowl.

Strategy (d) — Upgrade pumps and pumping capacity of the Refuge and keep canals relatively free of excessive vegetation to improve water movement capability.





Strategy (e) — Rehabilitate existing levees and canal systems to help keep canals relatively free of excessive vegetation.

Strategy (f) — Plan, monitor, document, and archive plant and wildlife responses to moist-soil management actions utilizing standardized techniques and refuge-wide sampling techniques.

Strategy (g) — Document water movement patterns on the Refuge.

Strategy (h) — Hire a mechanic to maintain and operate pumps.

Strategy (i) – The Refuge will consider implementation of cooperative rice farming as an alternative management option, particularly in years when budget constraints limit fuel purchases and operation of pumps, tractors, and other equipment.

**Objective A—2: Impoundments** — Actively manage impoundment Units 1, 2A, 2B, 2C, 3A, 3B, 4, and 8 (4,796 ± acres) to improve waterfowl food production.

Discussion: Drying and discing during years of farming operations caused the rich organic soils in the area to oxidize, eventually lowering the soil levels. When the commercial hunting facility was established, the areas were allowed to fill with approximately 18 - 36 inches of water, with deeper areas in old canals. Water shield and white water lily quickly became established, the former attracting numerous wintering waterfowl to the area.

However, with deterioration of canal systems through vegetation encroachment and lack of funds to operate pumps year round, the units began to close in through vegetation succession. Since the purchase of the Refuge in 1988, the quality of wintering waterfowl habitat in these areas has declined due to the expansion of emergent vegetation, primarily California bulrush and maidencane. When the Refuge was purchased, the water to emergent vegetation ratio in these units was approximately 75% water: 25% emergent vegetation. By 2000, this ratio had almost reversed itself, to roughly 35% water: 65% emergent vegetation. The Refuge currently has partial control capabilities through pumping to dewater the area, but water can no longer be pumped into the units.

Strategy (a) — On a rotational basis, utilize drawdowns, pumping, canals, levees, deep-water flooding, fire and sub-dividing of impoundments to maintain a complex of more native-like aquatic plants (submerged or rooted with floating leaves) preferred by diving and dabbling ducks.

Strategy (b) — Improve water management capabilities by purchasing and strategically placing 2-3 pumps and other water control structures to allow drawdowns to help maintain these areas for desirable aquatics and better ratio of open water to vegetation composition.

Strategy (c) — Improve levees and drainage capabilities.

Strategy (d) — Collect and archive baseline water quality data for approximately three continuous years for the major inflow sources of water supplying the Refuge. Ensure water gauges exist to record water levels in the units.

# **Management Direction**



Strategy (e) — Establish sampling schemes, (transects, sampling points, etc.) to monitor, record, and archive current plant conditions and to document plant community responses to treatments. Record management treatments (drawdowns, water levels, timing, mechanical activities, climatic conditions, etc.), in such a way that they can be repeated and evaluated.

**Objective A—3: Unimpounded Marsh** – Increase the species diversity and decrease the vegetation density in Units 11A & B and 13A & B through the appropriate use of fire to improve wildlife habitat for mottled ducks and grassland dependent species as well as promoting coastal prairie habitat.

Discussion: Historically, Units 11A & B and Units 13A & B remained in an unimpounded natural state when the majority of Refuge acreage was converted to agriculture under private ownership. These areas were used for cattle grazing and recreational hunting. The removal of these activities under Service ownership has caused many of the ponds and canals to become densely vegetated, thereby reducing water flow, access, and wildlife habitat value. Through the use of fire, plant diversity should increase and improve wildlife habitat.

Strategy (a) — Utilize fire to improve and maintain wildlife habitat value (especially mottled duck nesting habitat) and restore the hydrology (improved water flows) of the units.

Strategy (b) — Update the Refuge's Fire Management Plan to include management of Units 11A & B and 13A & B.

Strategy (c) – Monitor use of Units 11A & B and 13A & B by birds, mammals, and reptiles.

**Objective A—4: Native Prairie** — Preserve, enhance, and restore up to 400 acres of native prairie grasses in Units 12A and B and portions of 14A and B.

Discussion: Cameron Prairie's native moist prairies provide habitat for resting mottled ducks, resident songbirds, northern bobwhites, mourning doves, wintering grassland birds, and white-tailed deer. By preserving, enhancing and restoring this habitat, the Refuge will contribute to one of the priorities of the Texas Gulf Coast Ecosystem, which is to restore, conserve, enhance and maintain approximately 500,000 acres of the historic Gulf Coast prairies in Louisiana, Texas, and Mexico to ensure the continued existence of native flora and fauna.

Strategy (a) — Utilize various techniques such as fire, mechanical control, and seed planting to improve and maintain native prairie communities.

Strategy (b) — Survey, inventory, monitor, and archive grassland bird populations using area searches and transect protocols focusing on wintering species.

Strategy (c) — Improve prairie grasses on 12 acres in Unit 14B to be used as an outdoor classroom for environmental education groups and as a seed production source for other prairie restoration areas.

**Objective A—5: Levees** — Ensure some vegetated levees on the Refuge provide suitable foraging habitat for forest dwelling land birds on their northward and southward migratory journeys.





Discussion: Because of the higher elevation, Cameron Prairie's levees are the only sites on the Refuge suitable for the growth of woody vegetation (shrubs and small trees) required by migrating forest-dwelling land birds. This gives them an important habitat to manage for migratory birds.

Strategy (a) — Promote fleshy-fruit producing shrubby conditions through appropriate use of fire and restoration techniques.

Strategy (b) — Monitor bird population responses to habitat restoration and manipulation on vegetated levees using a standardized migration monitoring protocol for tracking timing and extent of transient land bird use of the Refuge.

**Objective A—6: Undesirable Plants and Animals** — Reduce to lowest practical level all undesirable plants and animals on the Refuge to minimize negative effects on native flora and fauna.

Discussion: Also known as exotic, invasive, or non-native species, several plant species pose management problems at Cameron Prairie, as they do at many national wildlife refuges. In general, invasive species are troublesome because they displace natural vegetation on which native animal species have come to depend. At Cameron Prairie, undesirable species include the Chinese tallow tree, water hyacinth, hydrilla, Eurasian milfoil, maidencane, cattail, and common salvinia.

The Chinese tallow tree, a non-native small to medium-sized tree, has been reduced in occurrence on the Refuge through moist soil management, but remains a problem on several levees around moist soil units. The tallow typically grows on elevated and undisturbed ground along fencerows and levees. The best control method for this species on the Refuge has been herbicide application on the levees and mechanical manipulation of the fields. However, this tree is very resilient, and tends to re-sprout shortly after the herbicide degrades.

Floating aquatics, water hyacinth and common salvinia have clogged the majority of Refuge canals, delaying water movement to the point that pumping operations have become more expensive to conduct. The Refuge currently uses herbicides to control water hyacinth. Submerged aquatics, hydrilla and Eurasian milfoil inhibit native and more beneficial species from establishing.

It is also necessary to monitor and, in some situations, to control populations of selected wildlife species, such as nutria (exotic) to protect and benefit native habitats and other wildlife, maintain productive wildlife populations, and provide for the safety of visitors. The nutria is an exotic herbivore that can cause significant damage to marsh habitats when populations become elevated, an event referred to as "eat outs." Nutria are such a problem in some areas that the State of Louisiana is administering the Comprehensive Coastwide Nutria Program, a program that pays a \$4.00 bounty for each nutria killed. This program is 85% funded by CWPPRA. At the present time, nutria populations on the Refuge and in the general area are relatively low, causing minimal damage to habitats with a minimum of population control. Nutria have high reproductive potential and the population can expand rapidly.





Strategy (a) — Develop an Undesirable Plants and Animals step-down Management Plan by 2010.

Strategy (b) — Explore and study effective methods to control and reduce maidencane, tallow trees, and water hyacinth, etc.

Strategy (c) — Utilize specialized ditching equipment, drawdowns, discing, fire, approved chemical spraying, and possibly mechanical harvesting to control plant infestations that clog drainage canals.

Strategy (d) — Update the Refuge's Fire Management Plan to include management of undesirable and invasive species.

Strategy (e) — Inventory tallow tree infestations and eliminate problems by using chemical injections, deep flooding, and cutting or grinding.

Strategy (f) — Survey and monitor nutria and other potentially injurious species (coyote, etc.) to determine if population numbers need further control using various techniques.

Strategy (g) — Document habitat impacts by nutria.

Strategy (h) — Develop and write a Pesticide Use and Disposal Plan by 2010.

**Objective A—7: Fire Management** – Use fire as a multi-purpose management tool to reduce hazardous fuels and promote habitat diversity. Utilize prescribed fire on approximately 2,500 – 3,000 acres per year.

Strategy (a) — Develop a Fire Management Plan by 2005.

Strategy (b) — Develop a Fire Effects Monitoring Plan by 2005.

Strategy (c) — Reduce hazardous fuels and the potential for uncontrollable wildfires using prescribed fire, mechanical or chemical treatments to protect life, property, and natural resources on the Refuge.

Strategy (d) — Consult with the Regional Fire Ecologist and the Refuge's Fire Management Officer for fire related management.

**Objective A—8: Habitat Management Plan** — By 2010, prepare a step-down Habitat Management Plan for all units to provide specific guidelines for management actions.

Strategy (a) — Ensure the major emphasis of this plan adequately addresses water management.



GOAL B: WILDLIFE — Promote and protect native and migratory wildlife populations on the Refuge to contribute to the purpose for which it was established and to the mission of the National Wildlife Refuge System.

**Objective B—1: Waterfowl** — Provide wintering habitat for ducks and geese to contribute to the objectives (historic 1970's population levels) of the North American Waterfowl Management Plan's Gulf Coast Joint Venture, Chenier Plain Initiative (4,500,000 ducks and 526,000 geese respectively).

Discussion: Coastal Louisiana is one of the most important waterfowl wintering areas in North America. Cameron Prairie's freshwater marshes, moist soil management units, and impoundments can support a diversity of plants favorable for waterfowl as well as provide feeding and resting sites to many species of ducks and geese.

Strategy (a) — Provide structures and water delivery sufficient to manage wetlands and provide habitat for early migrating ducks and wintering waterfowl.

Strategy (b) — Replace structures and maintain levees critical to protecting the hydrological integrity of the Refuge.

Strategy (c) — Continue to coordinate with partners (Migratory Bird Office, Louisiana Department of Wildlife and Fisheries) in the midwinter waterfowl surveys and ground counts.

Strategy (d) — Provide the highest quality wintering habitat for migratory waterfowl to ensure survival and their return to the breeding grounds in good condition.

Strategy (e) — Update the Refuge's Fire Management Plan to use fire as a management tool to help provide high quality wintering waterfowl habitat.

Strategy (f) — Encourage and support research on the Refuge.

Strategy (g) — Promote education and public awareness of the importance of the Refuge, its habitat, and sanctuary value to waterfowl.

Strategy (h) — The Complex Biologist will serve as Co-Chairman of the Gulf Coast Joint Venture, Chenier Plain Initiative Working Group.

**Objective B—2: Mottled Ducks** — Provide nesting, brood rearing, and molting habitat for mottled duck populations to contribute to the goals and objectives of the North American Waterfowl Management Plan's Gulf Coast Joint Venture, Chenier Plain Initiative.

Discussion: Mottled ducks are a resident species with a range limited to the western Gulf Coast and Florida. The Louisiana Chenier Plain population estimate is about 170,000 birds, making this region one of the most important in the world for this species. Gulf Coast habitats are entirely responsible for the well-being of this species. As such, special consideration is warranted to ensure that their unique needs are met.

Mottled ducks must meet all their life cycle requirements from their year-round home of Gulf Coast marshes and associated agricultural habitats. These habitat requirements vary seasonally. Cameron Prairie provides some of the rare freshwater habitats preferred for nesting and brood rearing.



Analysis of banding and recovery data obtained as part of an ongoing 10-year banding effort provides information on range-wide movements and allows monitoring of regional differences and trends in population parameters including annual survival rates.

Strategy (a) — Control Chinese tallow and other severe woody vegetation encroachment using fire and other management tools on areas suitable for mottled duck nesting.

Strategy (b) — Provide water for brood rearing during March-August during years when units are not being managed for waterfowl food production in one to two of the following units: 1, 2A, 2B, 3A, 4, and 8. Utilize nocturnal surveys to locate preferred brood rearing pools or impoundments and maintain them to provide late spring and summer brood habitat. Limit disturbance on pools and levees.

Strategy (c) — Provide protective habitat for mottled ducks during July-August, in one of the following units: 1, 2A, 2B, 3A, 4, and 8. Limit human disturbance in this habitat.

Strategy (d) — Participate in multi-agency efforts to capture and band pre-season mottled ducks consistent with coordinated banding objectives.

Strategy (e) — Monitor population trends through fall and winter aerial surveys as well as other scientifically designed surveys as feasible.

Strategy (f) — Support mottled duck research that seeks to identify limiting factors.

Strategy (g) — Provide ample breeding and post-breeding habitat for resident waterfowl such as mottled ducks and whistling ducks (Fulvous and black-bellied).

**Objective B—3: Geese** — Annually provide 200-300 acres of green browse for goose usage. Additionally provide one to three grit sites for geese.

Discussion: Geese ingest sand and pebbles to supply their gizzards with a mechanical aid for the purpose of breaking down hard foods, such as seeds. This sand and pebble mixture is termed as grit, and geese must constantly resupply the grit material within their gizzard. The soil in Louisiana contains little grit, and therefore, supplying artificial grit sites are needed to benefit geese. Recent scientific research documented snow geese traveling from Sweet Lake and Thornwell, Louisiana, to use these sites; these documented distances traveled by geese to obtain grit have been up to 36 miles. Cameron Prairie maintains grit sites primarily for use by snow and Ross's geese, but other waterfowl and bird species benefit from the artificial supply of grit.

Strategy (a) — Focus browse areas in "open" sites (with standing water or water directly adjacent to sand) most conducive to goose use (geese prefer larger open sites)—some areas most likely with potential are: Units 14A, 14B, 11B, 5 or 6.

Strategy (b) — Maintain grit sites of high quality grit located away from hunted areas.

Strategy (c) – Utilize fire and discing to provide green browse habitat for goose use.

*Objective B—4: Shorebirds* — Provide seasonal foraging habitat for migratory shorebirds to contribute to the goals of the United States Shorebird Conservation Plan.





Discussion: The northern Gulf coast provides critical habitat for migrating shorebirds. Shallow water mudflats provide much of the needed food resources for these shorebirds. Northbound migrants are attracted to the Refuge in the spring because field preparation results in desirable habitat. The southbound migration generally starts in early July, but does not peak until August and September. Unfortunately, because of the hydrologic modifications and a typical lack of rainfall in late summer and early fall, it is during this period of migration that mudflat habitat is at its least availability. Moist-soil management at Cameron Prairie holds promise for providing excellent habitat for migrating shorebirds. If 200-600 acres of moist soil fields are used to create shallow flooded mudflat habitat in late summer and early fall, the needs of migratory shorebirds can be met until greater amounts of this habitat are created on private lands throughout the region; private lands are flooded for crawfish production and waterfowl hunting.

Strategy (a) — Conduct shorebird monitoring surveys using the International Shorebird Survey protocol along levee roads bordering impoundments (at least 6 sites) to track occurrence, relative abundance, and response to management regimes.

Strategy (b) — Maintain shallow (i.e., <6") mudflats from late summer through spring as a component of a mosaic of habitats available throughout the Refuge.

Strategy (c) — Management units should be flooded July-August prior to migration and allow sufficient invertebrate accumulation.

**Objective B—5: Colonial Waterbirds** — Provide habitat for colonial waterbirds to contribute to the goals and objectives of the North American Waterbird Conservation Plan.

Discussion: Cameron Prairie provides excellent habitat for breeding and nesting waterbirds (indicated by six active rookeries). In addition, shallow water areas found on the Refuge during late summer and fall provide critical foraging opportunities for long-legged wading birds such as herons, egrets, ibis, and roseate spoonbills.

Strategy (a) — Survey colonies of tree- and ground-nesting waterbirds once a month between March and June to determine the locations and species composition of each rookery, determine potential disturbance factors, and minimize problems as much as possible.

Strategy (b) — Maintain at least six existing impoundments to provide critical foraging habitat for late summer and fall migrant waterbirds, with an emphasis on priority species.

Strategy (c) — Identify and protect feeding areas from disturbance for late summer and fall migrant waterbirds.

**Objective B—6: Non-game Migratory Landbirds** — Improve habitat values of marshes, impoundment levees, and grasslands for non-game migratory landbirds to contribute to the Partners in Flight (PIF) objectives as outlined in the Coastal Prairies (Physiographic area #06) PIF Bird Conservation Plan.

Discussion: Cameron Prairie furnishes important habitat for a variety of migratory land birds, including marsh birds, transient songbirds, and grassland birds. Management of marshes, impoundment levees, and grasslands, particularly through coastal prairie restoration, will improve habitat values for non-game migratory landbirds and contribute to the Partners in Flight (PIF) objectives as outlined in the Coastal Prairies



(Physiographic area #06) PIF Bird Conservation Plan. Although forest breeding birds are often the focus of PIF Bird Conservation Plans, Cameron Prairie does not have large forested blocks of habitat and consequently should not focus on attempts to manage for these habitats or the related priority species. In general, the Refuge will attempt to maintain a diversity of marsh plant and grassland communities and a predominance of fleshy fruit shrubs and preferred trees on spoil banks, which includes the use of moist-soil management.

Marsh bird species are mostly found at the Refuge during winter migration, but a few species breed in small numbers during other time periods. Included in this broad species group are "secretive marsh birds" (rails, bitterns, grebes, moorhens, and coots), wrens and sparrows (principally sedge and marsh wrens as well as Nelson's sharp-tailed sparrows), and raptors (most notably northern harrier and short-eared owl) and the loggerhead shrike. No specific population objectives have been established for land bird species at this time within the coastal prairies along the northern Gulf coast. The implementation of inventory, survey, and monitoring programs, however, will be valuable for tracking peak movements in and out of the Refuge and to document responses to habitat management.

Strategy (a) — Determine marsh bird use of impoundment habitats and responses to various water management regimes, with special emphasis on black and yellow rails and least bitterns.

Strategy (b) — Establish sampling locations most likely to support secretive marsh birds and survey throughout the year (seasonally) to determine distribution and abundance of black rails, king rails, yellow rails, and American and least bitterns.

**Objective B—7: Grassland Birds** — Maintain up to 400 acres of open grassland habitat consisting of grassy-herbaceous dominated ground conditions throughout the next 15 years to support priority grassland bird species.

Discussion: Although some grassland areas occur on the Refuge, an emphasis on grassland birds will mostly be restricted to coastal prairie restoration sites more often dominated by grasses and forbs. Species using more open environments are mostly found at the Refuge during migration and winter, but a few species may breed during summer in small numbers. Included in this broad species group are sparrows, principally LeConte's sparrow and dickcissel, and less commonly Henslow's sparrow. Also included in this group are raptors (most notably northern harrier and short-eared owl) and loggerhead shrike, Sprague's pipit, and sedge wren. No specific population objectives have been established for these species within the coastal prairies area along the north Gulf Coast. However, the implementation of a survey, inventory, and monitoring program will be valuable for tracking peak movements in and out of the Refuge and to document responses to habitat management.

Strategy (a) — Determine the location of existing coastal prairie sites within the Refuge and promote the maintenance and development of grassy-herbaceous groundcover using prescribed fire or other appropriate management tools.

Strategy (b) — Survey, inventory, and monitor grassland bird populations using area standardized searches and transect protocols focusing on wintering species of grassland birds.





**Objective B—8: Alligators** — Annually establish a minimum alligator population/nest density objective and harvest strategies in coordination with Louisiana Department of Wildlife and Fisheries.

Discussion: It is necessary to monitor and, in some situations, to control populations of selected wildlife species, such as nutria (exotic) and alligators (large predators), to protect and benefit native habitats and other wildlife, maintain productive wildlife populations, and provide for the safety of visitors.

American alligators are opportunistic carnivores and a top predator on the Refuge with virtually no enemies other than humans. Smaller alligators (less than 5 feet long) primarily feed on crustaceans, fish, and insects. Larger alligators feed on mammals (nutria and muskrat), birds, fish, reptiles, and crustaceans. In dense populations, alligators become cannibalistic.

Harvesting (regulated) has long proven to be an effective means of controlling certain wildlife species and should be maintained as a population control tool used on the Refuge. Because of the potential hazardous situation created by population control of alligators, it is recommended that commercial hunting (as opposed to sport harvest) be the preferred method of population control.

The Refuge should work with and consult the Louisiana Department of Wildlife and Fisheries (LDWF) to customize Refuge harvest strategies to help achieve statewide and Refuge target population levels (including desired age and sex composition of the alligator population).

Strategy (a) — Continue consulting with the LDWF to monitor and conduct more intensive aerial alligator nest surveys (about 15 percent of Refuge currently covered).

Strategy (b) — Consult with LDWF to develop a customized harvest strategy that will focus on achieving target population goals (including desired age/sex composition).

Strategy (c) —Monitor annual harvest of alligators and collect all data necessary to make sound biological decisions.

Strategy (d) — By 2010, revise the Alligator and Furbearer Harvest Plan.

**Objective B—9: Fisheries** — Identify and implement ways to improve fishery habitat in Unit 8 and other areas of the Refuge.

Strategy (a) — The Complex Fisheries Biologist and managers will consult with fishery biologists at the Service's Baton Rouge Fishery Resource Office and the Louisiana Department of Wildlife and Fisheries.

Strategy (b) —By 2015, update the Fishery Resources Management Plan. The plan should try to mesh needs of fish with other wildlife.

Strategy (c) - Improve habitat on 500 to 1,000 acres for the benefit of fisheries.

Strategy (d) – Construct or rehabilitate ring levees and a series of interior canals and raised berms to produce water bodies with depths of 4 feet or greater in at least 30 percent of the area and 6-7 feet deep in at least 5-10 percent of the area for fishery creation.





Strategy (e) – Ensure that canal depths (7 feet deep) and bottom widths (30 foot minimum) allow for improved water circulation, adequate refuge during summer droughts, and enhanced angler access.

Strategy (f) – With partners, periodically sample and maintain fish population data via netting, electrofishing, and angler surveys using proportional stock density (PSD) as an index of sport fish population structure. If PSD calculations indicate a need, establish length or slot limits on largemouth bass.

Strategy (g) – Maintain ring levees and water control structures to prevent breaching and pool drainage.

**Objective B—10: Inventory** — Inventory and monitor wildlife responses and uses of Refuge habitats utilizing biologically sound, repeatable methods.

Discussion: Linked to the actions of inventorying and monitoring is the process of adaptive management to assess and modify management strategies to better achieve objectives. One definition of adaptive management is making the best possible decision with the available information, recognizing that one may need to revise decisions as new data and scientific information are gathered from inventory and monitoring actions. The effectiveness of habitat management actions to meet Refuge and landscape objectives can be best determined via monitoring and subsequent evaluation of results. Monitoring, inventory, evaluation and proper data recording and archiving followed by revisions to biological management actions are needed at Cameron Prairie. Methods and treatments, as well as protocols should be documented in the annual narrative, as well as the pertinent results.

Strategy (a) — Utilize scientific protocol and procedures (sampling design) to inventory wildlife responses and record data in a standardized format.

Strategy (b) — The Refuge will perform wildlife surveying, inventorying and monitoring.

Strategy (c) — Explore opportunities with other Louisiana refuges to aerially survey all refuges during the same period – each refuge sharing in the contracted costs.

Strategy (d) — Explore possibility of a Service pilot biologist being paid for by all Louisiana refuges.

Strategy (e) — By 2009, develop and write a step-down plan for Population Management which will include a section on Inventory and Monitoring.





GOAL C: PEOPLE — Provide opportunities for safe, quality, compatible, wildlife-dependent public use and recreation, which includes hunting, fishing, environmental education, interpretation, wildlife observation, and photography.

**Objective C—1: Public Use Management** — Within the next 10 years, complete steps to develop the Refuge's infrastructure and operations to provide for quality, wildlifedependent public use.

Discussion: As a relatively new Refuge, Cameron Prairie is still in the process of developing facilities and staff support for visitor use and wildlife-based recreation (Figure 23). There are certain specific and general actions that Cameron Prairie can take that will make it even more "visitor-friendly" than at present. However public use programs must be compatible with the purpose of the Refuge which ensures the existence of adequate foraging, molting, nesting, and roosting habitat for waterfowl.

Cameron Parish and southwest Louisiana have some of the most heavily hunted habitats in the United States. In order for waterfowl to meet life history needs associated with required body maintenance and caloric/energy needs, pairing activities, molting activities, roosting, and nesting requirements, disturbance should be low for this "small" 9,621-acre Refuge. These very critical acres of Refuge lands near Gibbstown can play an important role in providing several area sanctuary needs. Some low degree of disturbance can be tolerated, but too much avian movement and frequent flying caused by human disturbance can have immediate direct and indirect negative impacts.

In April of 2004, nearby Lacassine National Wildlife Refuge was added to the Southwest Louisiana Refuges Complex, which already included Cameron Prairie and Sabine National Wildlife Refuges. All three refuges are located within the same parish and often receive the same visitors. Public use programs should enhance and complement each refuge's opportunities as directed by the Complex Outreach Coordinator. Sabine and Cameron Prairie both lie along the Creole Nature Trail, a National Scenic Byway and All American Road. Cameron Prairie will take the lead in the Complex to develop an environmental education program and will become the primary focal point on the Complex for these programs.

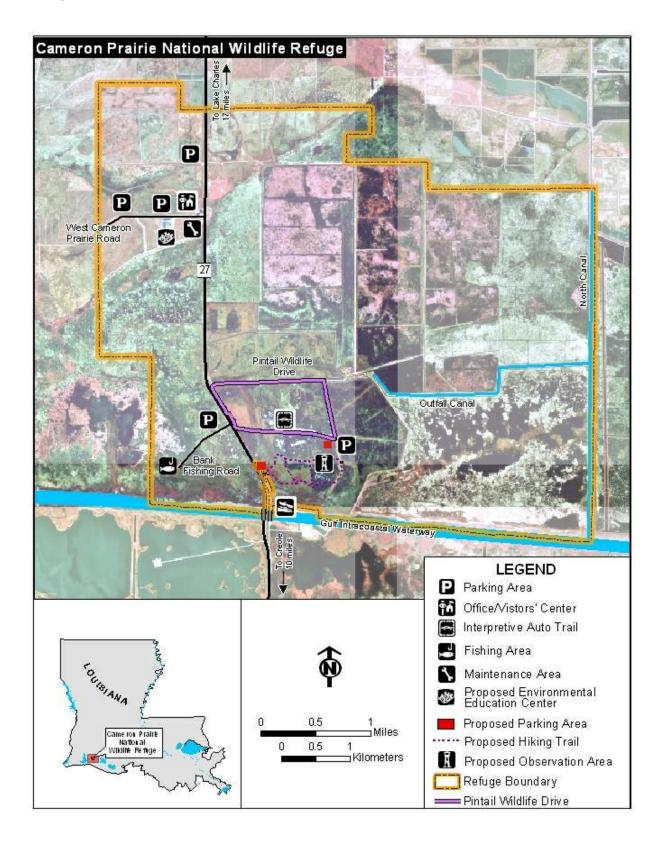
Strategy (a) — By 2010, develop an up-to-date step-down management plan for Visitor Services that includes recommendations for wildlife-dependent recreation. The Visitor Services Plan will encompass environmental education, interpretation, wildlife observation, photography and outreach.

Strategy (b) — Develop the means to obtain accurate visitor counts and projected visitation by partnering with a college or university, or the Creole Nature Trail and Visitor Bureau.

Strategy (c) — Improve quality and quantity of information about the Refuge, including signs and radio messages.



Figure 23. Proposed visitor facilities on Cameron Prairie





Strategy (d) — Make various specific improvements to the facilities and operation of the Visitor Center and vicinity over the coming five years, including the following:

- Coordinate Visitor Center hours with Sabine National Wildlife Refuge to best accommodate the most number of visitors.
- Make certain that there is someone to "meet and greet" whenever the Visitor Center is open (consider using volunteers to assist with this task).
- Update the kiosk in front of Visitor Center.
- Make brochures available when the Visitor Center is closed.
- Move "hours" sign in parking area so it is more visible to visitors.

Strategy (e) — Develop a Law Enforcement Step-down Plan by 2009.

Strategy (f) — Hire one full-time law enforcement officer.

Strategy (g) — Hire a Park Ranger (Public Use) for visitor services including environmental education and interpretation to work under the direction and guidance of the Complex Outreach Coordinator.

Strategy (h) – Incorporate fire education programs as needed.

**Objective C—2: Hunting** — Offer quality hunting experiences for hunters and review the Refuge hunting program on an annual basis to monitor its success.

Discussion: In order to establish hunting opportunities, habitat and population management goals and objectives for the Refuge should be met to ensure the hunter's experience is fulfilling. The Refuge manages hunt programs, according to approved step down plans that are reviewed annually. Management of wildlife remains a collaborative effort with the Louisiana Department of Wildlife and Fisheries (LDWF) by means of an annual coordination meeting and through consultations with LDWF area personnel.

Expansion of hunting seasons, maintenance of roads and levees to improve hunter access, and opening new areas for hunting requires additional staff and funds to manage and regulate these activities and provide a safe and enjoyable experience for the hunter.

There are no specific programs for disabled hunters; however, special access is granted to state certified disabled individuals during the Refuge archery hunt.

Strategy (a) — Waterfowl (ducks, geese, coots, and gallinules) hunting will remain for youth only with adult supervision in accordance with State and Federal regulations.

Strategy (b) — Archery deer hunting will be permitted within existing Refuge seasons and as appropriate in accordance with State and Federal regulations.

Strategy (c) – Snipe hunting will be permitted during the remaining portion of the State-designated season following the closure of the State waterfowl season. State regulations are applicable.



Strategy (d) – Hunting for dove will be permitted during the first split of the State-designated season. State regulations are applicable.

Strategy (e) – All hunters must posses a signed copy of the Refuge hunting regulations. Following all hunts, hunters must fill out a self-clearing harvest information form.

Strategy (f) — The experimental hunt for rabbits is discontinued. Minimal interest by the public and low numbers of rabbits in early to mid-winter has helped influence this decision.

Strategy (g) — The Refuge staff will investigate the feasibility of enrolling in the Recreational Fee Program to charge a nominal fee for youth waterfowl hunting to replace equipment (decoys) and maintain quality of blinds.

Strategy (h) — The Refuge will offer on-site programs for the state hunter education curriculum and the mandatory archery safety course. This strategy could only be fulfilled with the hiring of an additional staff member (i.e., law enforcement officer or park ranger).

**Objective C—3: Fishing** — Offer quality fishing experiences for anglers and review the Refuge fishing program on an annual basis to monitor its success.

Discussion: Fishing on Cameron Prairie is limited to the Bank Fishing Road, State Highway 27 ditch, and the outfall canal. The outfall canal is accessible only by boat. The Bank Fishing Road has a parking area at the end of the road. The State Highway 27 ditch is the most used fishing area on the Refuge. The Visitor Center parking lot and the bank fishing entrance parking area are the two primary parking areas to access fishing in the ditch. Vehicles frequently park on the highway shoulder to have immediate access to the entire ditch. However, the Refuge is in close proximity to Lake Charles, Calcasieu Lake, Sweet Lake, the Gulf of Mexico and the Intracostal Waterways. These areas provide unlimited fishing opportunities for the general public and thus, the demand for fishing at the refuge is very limited.

The Refuge participates in National Fishing Week to inform the public about fishing facts, regulations, and promote safe, family fun while fishing.

Strategy (a) — The canal along the Bank Fishing Road does not currently offer a quality fishing experience for the public. The ditch is overgrown with vegetation and open water is limited. The canal should be dredged to restore water flow resulting in improved access by fish and initiate aquatic exotic plant control in partnership with Louisiana Department of Wildlife and Fisheries. This improvement will provide enhanced fishing opportunities for anglers.

Strategy (b) — To provide additional fishing opportunities, the Refuge staff should improve parking and access to the canal that runs adjacent to State Highway 27. For safety reasons, the public will be discouraged from parking on the shoulder along the highway and will be directed to fish along the interior bank. The Refuge will keep this area mowed and maintained for fishing access.

Strategy (c) — The Refuge will provide additional fishing opportunities near West Cameron Prairie Road on designated special fishing days, i.e. National Fishing Week or state-designated Fishing Days for groups such as youth or handicapped people.



Strategy (d) — Special event fishing days will be managed through partnerships with corporate sponsors or with other State and Federal conservation agencies.

Strategy (e) —By 2010, the Sport Fishing Plan will be updated to offer specific guidance on how Cameron Prairie can offer quality fishing experiences for certain types of fisheries and anglers.

Strategy (f) — Procedures will be implemented for reviewing the Refuge fishing program on an annual basis to monitor its success and evaluate whether any changes are warranted.

Strategy (g) — Provide additional boat launches and access to improve fisheries opportunities where open water is managed for public use. Specific recommendations include allowing fishing from March 15 to October 15 annually.

**Objective C—4: Wildlife Observation and Photography** — Enhance existing opportunities for wildlife observation and wildlife photography by adding certain facilities over the coming decade.

Discussion: Wildlife observation and wildlife photography are appropriate, wildlifedependent recreational uses of Refuge System lands, when compatible. Cameron Prairie's current facilities for wildlife observation and photography include:

- Pintail Wildlife Drive, which is a three-mile graveled auto tour route that provides opportunities for visitors to observe some of the Refuge wildlife.
- One observation platform located at the rear of the Visitor Center, well placed to see optimum wildlife populations while limiting disturbance.
- > One photo-blind on the Pintail Wildlife Drive; it is used 2-3 times per year.

Both the photo-blind and the wildlife drive benefit from the addition of a grit site that increases the chance of observing fall and winter birds. Visitors also benefit from moist soil management techniques along public roads as areas are rolled or mowed to reduce vegetation that limits observation.

The Refuge's species check lists, regulatory brochures, interpretive signs, a calendar of natural events and exhibits in the Visitor Center provide information and promote wildlife observation opportunities.

Strategy (a) — Within the next 15 years, develop a 2-mile trail with an observation tower in Unit 9 to provide additional opportunities for wildlife observation and photography. Improvements will include a parking area and restroom facilities. Consider using more natural materials such as limestone to address potential erosion.

Strategy (b) — Replace the mile-per-hour sign and interpretive panels on Pintail Drive. Ensure panels are readable from vehicles.

Strategy (c) — On the main sign at Pintail Drive inform visitors to remain in car except in designated parking areas to minimize disturbance to wildlife and explain the reason.



Strategy (d) — Improve the trail and bridge to the photo-blind. Make the bridge safer. Put a sign at the bridge that explains the procedure for reserving the photo-blind. In order to comply with the "stay in the car" guidelines, put a one-car parking area beside the bridge that is designated "Reserved Parking For Photo-blind Users Only."

Strategy (e) – Allow commercial guiding for ecotourism, including birding, tour buses and other non-consumptive wildlife and recreation activities. Each guide will be required to have a special use permit.

**Objective C—5: Environmental Education** — Within next five years, develop and implement a quality environmental education program, under the responsibility of the Complex Outreach Coordinator.

Discussion: Cameron Prairie will become the focal point for environmental education programs within the Southwest Louisiana National Wildlife Refuge Complex. At the present time, Cameron Prairie conducts 2-3 onsite programs and 4-5 offsite programs each year and has 7-8 school groups visit each year. The staff is planning to enhance and expand the environmental education program. One Refuge complex staff member has been designated as environmental education program coordinator and teacher contact. A minimum of one additional staff member is needed to ensure a quality environmental education program in the future.

Strategy (a) — Consider effective ways to coordinate the environmental education program with the other two refuges in the Complex.

Strategy (b) — Area schools and teachers should be polled to determine their needs and logistical limitations. School requests and visits should be documented to determine needs.

Strategy (c) — The Refuge should develop a self-guided packet, Environmental Educator's Guide, and other materials for teachers.

Strategy (d) — When appropriate, based on teacher needs and station programs, conduct teacher workshops for Refuge-specific curriculum.

Strategy (e) — Work with the school system to offer "in-service" training opportunities for teachers.

Strategy (f) — Develop relationships with scout groups, youth councils, 4-H, science clubs, and environmental education clubs.

Strategy (g) — One full-time employee (proposed park ranger) should be responsible for environmental education at the Refuge under the direction of the Complex Outreach Coordinator. This could only be accomplished with an additional hire.

Strategy (h) — Create a small parking lot in Unit 14B near the prairie demonstration and restoration site to be used seasonally by school groups as an outdoor classroom.

Strategy (i) — Throughout the life of the plan, staff will develop key issues to communicate with off-site audiences. Primary audiences to target with information about Refuge-related issues and actions include Congress, corporate sponsors, communities, conservation groups, and communications media.





Strategy (j) – Incorporate fire education programs as needed.

Strategy (k) – Construct an environmental education shelter near the Visitor Center and Observation Deck.

**Objective C—6: Interpretation** — Within seven years, develop and begin to implement a quality interpretive program at Cameron Prairie National Wildlife Refuge.

Discussion: The primary themes now interpreted on the Refuge include the ecology of the area, the native flora and fauna, and Service-wide mission and why we manage for fish, wildlife, plants, and their habitats. Most interpretation takes place within the Visitor Center. A small contact station is available at the Refuge Headquarters. The Visitor Center is wheelchair accessible. Most of the current exhibits are professionally designed and fabricated, and were designed for a general audience. Some exhibits are interactive. Minimal accommodations have been made for the hearing and visually disabled.

Strategy (a) — Interpretation at the Refuge will include Service, Refuge System and Refuge-specific messages such as wetland loss, coastal erosion, habitat restoration and creation, importance of Refuge for migratory birds, and the Service's trust responsibilities. Additional themes to consider: neotropical migrants, marsh ecosystems, prairie decline and restoration, furbearers, oil and gas, alligators and harvest, fire management, cultural themes such as Cajun names of wildlife, subsistence lifestyles.

Strategy (b) — Develop new video for the Visitor Center using footage that is specific to Cameron Prairie and have the video available for visitors to watch on a regular basis.

Strategy (c) — Renovate exterior kiosks with current information and install a panel explaining what priority public uses are permitted on Refuges.

Strategy (d) — Develop seasonal interpretive programming (based on staff availability) such as alligator talk, shorebird talk, Pintail Drive waterfowl talk, friendly flames fire talk, etc.

Strategy (e) — Interpret what the visitors are seeing from the Observation Deck behind the Visitor Center (seasonal management changes, moist soil management, birds, etc.).

Strategy (f) — Extend the front boardwalk around the side of the Visitor Center and connect to back boardwalk.

Strategy (g) – Incorporate interpretive signage about fire management where appropriate.

**Objective C—7: Volunteers** — By 2007, develop and begin to implement a Volunteer, Friends, and Partnership Program Plan that will guide the Refuge in attracting dedicated volunteers to assist staff on certain tasks amenable to non-employees or non-specialists.

Discussion: The Cameron Prairie staff manages volunteers on a limited basis as time allows. The Outreach Coordinator at Sabine NWR manages the volunteer program for the Complex. In recent years, volunteers have provided grounds maintenance around the Visitor Center. The staff is striving to expand the volunteer program. Volunteer management will involve additional staff to orient and manage volunteers and provide needed services to supplement current Refuge programs.



Volunteers will greatly enhance current programs. Volunteers are needed to conduct fish and wildlife population surveys, lead tours, provide information and interpretation at the Visitor Center, take part in bird banding, perform grounds maintenance, and work with local communities and schools. There are currently no living quarters to house volunteers. This greatly reduces the likelihood of recruitment. Generally, no special skills are required to be a volunteer, but staff must provide on-the-job training and supervision. As time allows, there is a need to develop specific volunteer position descriptions for some immediate needs (i.e. part-time greeters and roving interpreters/historians) before recruiting for these activities.

Strategy (a) — Develop volunteer job descriptions, and train all staff members on managing and supervising volunteers.

Strategy (b) — Develop camper pads to the south of maintenance compound for RV campers and interns for on-Refuge accommodations.

Strategy (c) — Develop a "Friends" group that will support the Refuge with volunteers and in the community at large.

# GOAL D: CULTURAL RESOURCES — Protect Refuge cultural resources in accordance with Federal and State historic preservation legislation and regulations.

Discussion: With the enactment of the Antiquities Act of 1906, the Federal government recognized the importance of cultural resources to the national identity and sought to protect archaeological sites and historic structures on those lands owned, managed, or controlled by the United States. The body of historic preservation laws has grown dramatically since 1906. Several themes recur in the laws and the promulgating regulations. They include: 1) each agency is to systematically inventory the "historic properties" on their holdings and to scientifically assess each property's eligibility for the National Register of Historic Places; 2) Federal agencies are to consider the impacts to cultural resources during the agencies' management activities and seek to avoid or mitigate adverse impacts; 3) the protection of cultural resources from looting and vandalism are to be accomplished through a mix of informed management, law enforcement efforts, and public education; and 4) the increasing role of consultation with groups, such as Native American tribes and African American communities, to address how a project or management activity may impact specific archaeological sites and landscapes deemed important to those groups. The objectives and strategies below outline the Service's attempt to achieve their mandated historic preservation responsibilities in a way consistent with the agency's and the Refuge's mission.

**Objective D—1: Survey** — Over the life of the Comprehensive Conservation Plan, assess the feasibility of conducting a Refuge-wide archaeological survey.

Strategy (a) — Contact the State Historic Preservation Officer to determine if any known archaeology sites exist within the vicinity of the Refuge.

Strategy (b) — Determine the cost of conducting the study.

Strategy (c) — Consult the Regional Preservation Officer for guidance.





**Objective D—2: Education** — Develop and implement an educational program that will provide an understanding and appreciation of the Refuge's ecology and the human influence on the region's ecosystems.

Strategy (a) — Work with local ethnic groups (Native American, African American, Creole, Cajun, etc.) to develop education programs regarding cultural heritage and history.

**Objective D—3: Cultural Resources Management Plan** — By the year 2019, develop a step-down Cultural Resources Management Plan.

Strategy (a) — Consult the Regional Preservation Officer for guidance.

GOAL E: REFUGE COMPLEX OPERATIONS: Develop and maintain the Southwest Louisiana National Wildlife Refuge Complex Headquarters to support, direct, and manage the needs, resources, and staff of Cameron Prairie, Sabine, and Lacassine National Wildlife Refuges, their relationship with each other, and the role of the Service as a partner in the multi-agency Cameron Creole Watershed Project.

Discussion: Each Refuge that comprises the Southwest Louisiana National Wildlife Refuge Complex is known throughout the area for their distinctive features. Because the three refuges are identified by their individuality, each one will focus on the priorities that best represent their individuality. See the objectives and strategies for wildlife, habitat, and visitor services earlier in this section for this Refuge's priorities.

At Cameron Prairie, walking across the boardwalk and observing alligators, egrets, and other wildlife is a welcoming outdoor experience for the public as they approach the Visitor Center. Once indoors, many interpretive displays from wildlife to cultural history will allow visitors to learn to appreciate its uniqueness as a haven for wildlife and their diverse habitats and will be a priceless gift for present and future generations to enjoy. Cameron Prairie will serve as an outstanding location for environmental education programs for area students. Existing facilities as well as planned facilities at the Refuge will form the perfect setting for outdoor learning. Habitat and wildlife management programs will complement the environmental education emphasis. During winter migration, visitors flock to Lacassine National Wildlife Refuge's freshwater pool to observe large concentrations of waterfowl and other migratory birds. Its 3-mile wildlife drive is interpreted with educational signs and is ideal for visitors to learn about its wildlife and habitat. This Refuge will serve as the Complex's focal point for wildlife observation, photography, and interpretive programs. Habitat and wildlife management programs will complement these interpretive programs.

Sabine National Wildlife Refuge is the largest coastal marsh refuge on the Gulf of Mexico. Its vast habitats of brackish, intermediate, and saltwater marshes attract wintering and migrating waterfowl. Marsh restoration sites co-exist with oil and gas facilities that do not substantially interfere with the naturalness of the area and its ability to attract wildlife. It is ideal as an outdoor facility for scientists and will serve as a unique setting for wildlife and wetland research. Research will complement habitat and wildlife management programs and public use.

**Objective E-1: Complex Staffing** - By 2015, staff members with responsibilities for Complex-wide programs will be stationed at the Cameron Prairie Headquarters.



Strategy (a) – Current office space will be expanded by about 2,500 square feet and will include additional restrooms, offices, and storage.

Strategy (b) – Staff members within the entire Complex will be provided adequate equipment such as computers, vehicles, and supplies as well as training needed to perform their jobs.

Strategy (c) – Staff members will be provided a safe and healthy working environment.

**Objective E-2: Complex Support** – The Southwest Louisiana National Wildlife Refuge Complex will encourage and support each Refuge's major focus (environmental education, interpretation, and research) and the relationship of these programs to wildlife and habitat management objectives and strategies.

Strategy (a) – Resources needed to attain success in achieving the objective will be allocated to address the highest priority needs of the Complex.

Strategy (b) – Complex staff will support individual Refuge needs and will provide expertise and assistance as needed to each Refuge's staff.



# V. Plan Implementation

#### INTRODUCTION

The following projects reflect the basic needs of the Refuge as identified during the development of this Comprehensive Conservation Plan. This plan focuses on the importance of funding the operations and maintenance needs of the Refuge to ensure it can achieve the goals and objectives identified as critical to fulfill the mission for which the Refuge was established. The Refuge's role in providing sanctuary for waterfowl in Southwest Louisiana is critical to allow sufficient waterfowl utilization of Cameron Prairie Refuge's foraging, molting, nesting, and roosting habitats.

Cameron Prairie's Complex Wildlife Biologist serves as Co-Chairman for the Gulf Coast Joint Venture's Chenier Plan Initiative working group. The co-chairmen are advisors to the Chenier Plan Initiative Board on all migratory birds being managed under the North American Waterfowl Management Plan, the United States Shorebird Conservation Plan, the North American Colonial Waterbird Conservation Plan, and the Partners in Flight Coastal Prairies Bird Conservation Plan. Other activities include solicitation of grant ideas from partners for grant submission including North American Waterfowl Conservation Act grants.

#### LIST OF PROJECTS

HABITAT

#### Project 1 — Expand and Enhance Moist Soil Management

In order to adequately conserve, restore, and enhance diverse habitats to provide favorable conditions for migratory birds and native terrestrial and aquatic species, water management capabilities must be improved by upgrading pumps, increasing pumping capacity, installation of water control structures, and improve drainage capabilities of the Refuge. Water movement patterns on the Refuge must be monitored. Plant and wildlife responses to moist soil management actions must be monitored and documented. A water management step down plan must be developed.

All moist soil units (5, 6, 7, 9, 10, and 14B) need to have the existing levees and canal systems rehabilitated. Levees in each unit will have a roughly 15' crown, 50' base, and 4 – 5' height. The units should be managed intensively for the production of moist soil vegetation, on a three-year rotational basis. Areas will need initial manipulation each year to control undesirable plants. Units will be dewatered in March – April, then disced, land leveled, and water buffaloed. The units will be water buffaloed in Years 2 and 3 during November through January, hold water during May through June, water buffaloed once, then again dewatered. Dewatering dates are delayed to allow growth of desirable plants with a 60-90 maturation date, thus maturing with the arrival of wintering waterfowl.

The screw type water control structure will be replaced with a spillway or stop log type structure constructed of either concrete or sheet pile in Unit 5. A new pumping facility to house the pump and engine unit will be constructed to increase efficiency of pumping.



Unit 6 will have the undersized slide gate water control structure replaced with stop log type structures. Undesirable vegetation will be controlled within the canal systems to promote efficient water management.

Costs for this project are shown in Table 8. (Note: Pumping will occur on these units on a 3-year rotation. Costs identified for fuel and maintenance for tractors and pumps will be necessary only if or when work is occurring or when each unit's rotation is employed.)

Table 8. Costs to Expand and Enhance Moist Soil Management Units

RONS 04011	Project Type & Number	Projects	Estimated Costs (Excludes Mandatory Engineering Fees of 17.5 percent of Project Total)	
RONS 04011		Develop Partnerships	One-time	Annual
Servé as Co-Chairman of the Gulf Coast Joint Venture's Chenier Plain Initiative	RONS 04011		0	\$4000
Of the Gulf Coast Joint Venture's Chenier Plain Initiative		Complex Biologist to		
Venture's Chenier Plain Initiative				
Initiative   Boundary Integrity   SAMMS 04134722   Survey and post Refuge boundary   Staff   Sundary Integrity   Saff   Survey and post Refuge boundary   Staff   Sundary Integrity   Saff   Samular   Samul				
SAMMS 04134722   Survey and post Refuge boundary   \$105,000   Staff				
SAMMS 04134722   Survey and post Refuge boundary   \$105,000		I I		
Staff   Staf	0.414140.0440.4700		0.405.000	
Staff	SAMMS 04134722		\$105,000	
RONS 04019         Mechanic to operate and maintain pumps         \$58,000         \$58,000           Sub-TOTAL         \$58,000.00         \$62,000           SAMMS 04133891         Rehabilitate levees         \$467,000         0           SAMMS 04133893; 894         Replace 2 water control structures         \$18,000         0           SAMMS 04133897; 01113390         Refurbish pump facility and replace lolift pump         \$276,000         0           SAMMS 04134684         Construct underground irrigation system         \$389,000         0           RONS 04003         Tractor (fuel and maintenance)         \$30,000         \$15,500           RONS 04004         Pumping (fuel and maintenance)         \$25,000         \$1,000           SAMMS 04133895         Replace water control structure         \$9,000         0           Sub-TOTAL         \$1,214,000.00         \$16,500.00           SAMMS 04133902         Rehabilitate levees and canals         \$263,000         0           SAMMS 04134702         Improve water management capabilities         \$143,000         0           SAMMS 02119548         Repair pumping station         \$89,000         0		,		
Maintain pumps   Sub-TOTAL   S58,000.00   \$62,000	DONE 04010		¢50,000	<b>¢E0.000</b>
Sub-TOTAL	KONS 040 19		φ30,000	\$30,000
SAMMS 04133891   Rehabilitate levees   \$467,000   0   0     SAMMS 04133893; Replace 2 water control structures   \$18,000   0     SAMMS 04133897; O1113390   Refurbish pump facility and replace lolift pump   \$276,000   0     SAMMS 04134684   Construct underground irrigation system   \$389,000   0     RONS 04003   Tractor (fuel and maintenance)   RONS 04004   Pumping (fuel and maintenance)   \$25,000   \$1,000     SAMMS 04133895   Replace water control structure   \$1,214,000.00   \$16,500.00     Sub-TOTAL	Sub-TOTAL	maintain pumps	\$58,000,00	\$62,000
SAMMS 04133891         Rehabilitate levees         \$467,000         0           SAMMS 04133893; 894         Replace 2 water control structures         \$18,000         0           SAMMS 04133897; 01113390         Refurbish pump facility and replace lolift pump         \$276,000         0           SAMMS 04134684         Construct underground irrigation system         \$389,000         0           RONS 04003         Tractor (fuel and maintenance)         \$30,000         \$15,500           RONS 04004         Pumping (fuel and maintenance)         \$25,000         \$1,000           SAMMS 04133895         Replace water control structure         \$9,000         0           Sub-TOTAL         \$1,214,000.00         \$16,500.00           SAMMS 04133902         Rehabilitate levees and canals         \$263,000         0           SAMMS 04134702         Improve water management capabilities         \$143,000         0           SAMMS 02119548         Repair pumping station         \$89,000         0	SUD-TOTAL	Unit 5	<b>\$30,000.00</b>	Ψ02,000
SAMMS 04133893; 894         Replace 2 water control structures         \$18,000         0           SAMMS 04133897; 01113390         Refurbish pump facility and replace lolift pump         \$276,000         0           SAMMS 04134684         Construct underground irrigation system         \$389,000         0           RONS 04003         Tractor (fuel and maintenance)         \$30,000         \$15,500           RONS 04004         Pumping (fuel and maintenance)         \$25,000         \$1,000           SAMMS 04133895         Replace water control structure         \$9,000         0           Sub-TOTAL         \$1,214,000.00         \$16,500.00           SAMMS 04133902         Rehabilitate levees and canals         \$263,000         0           SAMMS 04134702         Improve water management capabilities         \$143,000         0           SAMMS 02119548         Repair pumping station         \$89,000         0	SAMMS 04133891		\$467,000	0
894         structures           SAMMS 04133897; 01113390         Refurbish pump facility and replace lolift pump         \$276,000         0           SAMMS 04134684         Construct underground irrigation system         \$389,000         0           RONS 04003         Tractor (fuel and maintenance)         \$30,000         \$15,500           RONS 04004         Pumping (fuel and maintenance)         \$25,000         \$1,000           SAMMS 04133895         Replace water control structure         \$9,000         0           Sub-TOTAL         \$1,214,000.00         \$16,500.00           SAMMS 04133902         Rehabilitate levees and canals         \$263,000         0           SAMMS 04134702         Improve water management capabilities         \$143,000         0           SAMMS 02119548         Repair pumping station         \$89,000         0				
SAMMS 04133897; 01113390         Refurbish pump facility and replace lolift pump         \$276,000         0           SAMMS 04134684         Construct underground irrigation system         \$389,000         0           RONS 04003         Tractor (fuel and maintenance)         \$30,000         \$15,500           RONS 04004         Pumping (fuel and maintenance)         \$25,000         \$1,000           SAMMS 04133895         Replace water control structure         \$9,000         0           Sub-TOTAL         \$1,214,000.00         \$16,500.00           SAMMS 04133902         Rehabilitate levees and canals         \$263,000         0           SAMMS 04134702         Improve water management capabilities         \$143,000         0           SAMMS 02119548         Repair pumping station         \$89,000         0	•	· ·	Ψ10,000	O
01113390         and replace lolift pump           SAMMS 04134684         Construct underground irrigation system           RONS 04003         Tractor (fuel and maintenance)           RONS 04004         Pumping (fuel and maintenance)           SAMMS 04133895         Replace water control structure           Sub-TOTAL         \$1,214,000.00           SAMMS 04133902         Rehabilitate levees and canals           SAMMS 04134702         Improve water management capabilities           SAMMS 02119548         Repair pumping station           \$389,000         0           \$25,000         \$1,000           \$9,000         0           \$1,214,000.00         \$16,500.00           \$143,000         0			\$276.000	0
SAMMS 04134684         Construct underground irrigation system         \$389,000         0           RONS 04003         Tractor (fuel and maintenance)         \$30,000         \$15,500           RONS 04004         Pumping (fuel and maintenance)         \$25,000         \$1,000           SAMMS 04133895         Replace water control structure         \$9,000         0           Sub-TOTAL         \$1,214,000.00         \$16,500.00           SAMMS 04133902         Rehabilitate levees and canals         \$263,000         0           SAMMS 04134702         Improve water management capabilities         \$143,000         0           SAMMS 02119548         Repair pumping station         \$89,000         0			<b>,</b> -, -, -, -, -, -, -, -, -, -, -, -, -,	-
Irrigation system	SAMMS 04134684		\$389,000	0
RONS 04004   Pumping (fuel and maintenance)   \$1,000   \$1,000				
RONS 04004         Pumping (fuel and maintenance)         \$25,000         \$1,000           SAMMS 04133895         Replace water control structure         \$9,000         0           Sub-TOTAL         \$1,214,000.00         \$16,500.00           SAMMS 04133902         Rehabilitate levees and canals         \$263,000         0           SAMMS 04134702         Improve water management capabilities         \$143,000         0           SAMMS 02119548         Repair pumping station         \$89,000         0	RONS 04003	Tractor (fuel and	\$30,000	\$15,500
maintenance)           SAMMS 04133895         Replace water control structure         \$9,000         0           Sub-TOTAL         \$1,214,000.00         \$16,500.00           Unit 6           SAMMS 04133902         Rehabilitate levees and canals         \$263,000         0           SAMMS 04134702         Improve water management capabilities         \$143,000         0           SAMMS 02119548         Repair pumping station         \$89,000         0				
SAMMS 04133895         Replace water control structure         \$9,000         0           Sub-TOTAL         \$1,214,000.00         \$16,500.00           Unit 6           SAMMS 04133902         Rehabilitate levees and canals         \$263,000         0           SAMMS 04134702         Improve water management capabilities         \$143,000         0           SAMMS 02119548         Repair pumping station         \$89,000         0	RONS 04004		\$25,000	\$1,000
structure           Sub-TOTAL         \$1,214,000.00         \$16,500.00           Unit 6           SAMMS 04133902         Rehabilitate levees and canals         \$263,000         0           SAMMS 04134702         Improve water management capabilities         \$143,000         0           SAMMS 02119548         Repair pumping station         \$89,000         0		,		
Sub-TOTAL         \$1,214,000.00         \$16,500.00           Unit 6           SAMMS 04133902         Rehabilitate levees and canals         \$263,000         0           SAMMS 04134702         Improve water management capabilities         \$143,000         0           SAMMS 02119548         Repair pumping station         \$89,000         0	SAMMS 04133895		\$9,000	0
Unit 6           SAMMS 04133902         Rehabilitate levees and canals         \$263,000         0           SAMMS 04134702         Improve water management capabilities         \$143,000         0           SAMMS 02119548         Repair pumping station         \$89,000         0		structure	*********	***
SAMMS 04133902         Rehabilitate levees and canals         \$263,000         0           SAMMS 04134702         Improve water management capabilities         \$143,000         0           SAMMS 02119548         Repair pumping station         \$89,000         0	Sub-TOTAL		\$1,214,000.00	\$16,500.00
canals         \$143,000         0           SAMMS 04134702         Improve water management capabilities         \$143,000         0           SAMMS 02119548         Repair pumping station         \$89,000         0	0.4.1.1.4.0.0.4.4.0.0.0.0		****	
SAMMS 04134702         Improve water management capabilities         \$143,000         0           SAMMS 02119548         Repair pumping station         \$89,000         0	SAMMS 04133902		\$263,000	0
management capabilities  SAMMS 02119548 Repair pumping station \$89,000 0	CANANC 04424700		£442.000	
capabilities SAMMS 02119548 Repair pumping station \$89,000 0	SAIVIIVIS 04134/02		\$143,000	0
SAMMS 02119548 Repair pumping station \$89,000 0				
	SAMMS 02110548		\$89 000	n
	SAMMS 01112798	Replace pump	\$26,000	0



Project Type & Number	Projects	Estimated Costs (Exc Engineering Fees of Project T	17.5 percent of
SAMMS 98101778	Rehabilitate pumping unit components	\$82,000	0
SAMMS 03124952	Replace Cummings power unit	\$16,000	0
SAMMS 02119717	Remove old power lines	\$26,000	0
RONS 04003	Tractor (fuel and Maintenance)	\$30,000	\$15,500
RONS 04004	Pumping (fuel and maintenance)	\$25,000	\$1,000
Sub-TOTAL		\$700,000.00	\$16,500.00
	Unit 7		
SAMMS 04133906	Rehabilitate levees and canals	\$214,000	0
SAMMS 04133907	Replace water control structure	\$214,000	0
RONS 04003	Tractor (fuel and Maintenance)	\$30,000	\$15,500
RONS 04004	Pumping (fuel and maintenance)	\$25,000	\$1,000
Sub-TOTAL		\$483,000.00	\$16,500.00
	Unit 9		
SAMMS 04133944 - 948	Rehabilitate levees and canals	\$325,000	0
SAMMS 04133908	Replace water control structure	\$272,000	0
RONS 04003	Tractor (fuel and Maintenance)	\$30,000	\$5,000
RONS 04004	Pumping (fuel and maintenance)	\$25,000	\$5,000
Sub-TOTAL		\$652,000.00	\$10,000.00
	Unit 10		
RONS 04006	Construct rookery	\$115,200	0
SAMMS 04133949; 950	Rehabilitate levees	\$149,000	0
SAMMS 4134705	Replace water control structure	\$214,000	0
RONS-04003	Tractor (fuel and Maintenance)	\$30,000	\$5,000
RONS-04004	Pumping (fuel and maintenance)	\$25,000	\$5,000
Sub-TOTAL		\$533,200.00	\$10,000.00
	Unit 14A & B		
SAMMS 04133951	Replace water control structure	\$8,000	0



Project Type & Number	Projects	Estimated Costs (Excludes Mandatory Engineering Fees of 17.5 percent of Project Total)	
SAMMS 04133953;	Rehabilitate levees &	\$2,331,000	0
958; 959; 961; 963;	canals		
978; 980; 987; 994;			
996; 04134450; 545; 573; 625; 634; 653;			
674; 681;			
SAMMS 04134690;	Improve water	\$999,000	0
692; 696;	management capability	·	
SAMMS 01112827	Replace lolift pump	\$26,000	0
SAMMS 01112853	Replace Deutz engine	\$21,000	0
RONS 04007	Construct pumping	\$174,000	\$30,000
	station		
RONS 04003	Tractor (fuel and	\$30,000	\$5,000
	Maintenance)		
RONS 04004	Pumping (fuel and	\$25,000	\$5,000
	maintenance)		
Sub-TOTAL		\$3,614,000.00	\$40,000.00
TOTAL		\$7,351,208.00	\$171,500.00

#### Project 2 — Restore and Monitor Freshwater Wetland Impoundments

With deterioration of canal systems through vegetation encroachment and lack of funds to operate pumps year round, these units have begun to close in through vegetation succession. As stated above, the quality of wintering waterfowl habitat in these areas has declined due to the expansion of emergent vegetation, primarily California bulrush, cattail and maidencane. The Refuge currently has partial control capabilities through pumping to dewater the area, but water can no longer be pumped into the units.

Water management capabilities must be improved through drawdowns, pumping, canals, levees, deep-water flooding, fire and sub-dividing of impoundments to maintain a complex of more native-like submerged or floating aquatic plants preferred by diving and dabbling ducks. To enhance these units, purchase and strategic placement of 2-3 pumps and water control structures will allow drawdowns to help maintain these areas for desirable aquatics and better ratio of open water to plant composition. Improvements to levees will result in improved drainage.

All impoundment units (1, 2A, 2B, 2C, 3A, 3B, 4, and 8) need to have levees constructed or rehabilitated to create smaller manageable units. By reducing the size of the units, the Refuge will be more likely to afford dewatering and allow for mechanical manipulation of soils after vegetation production. Smaller units will be managed on a three-year rotational basis to promote desirable vegetation growth. The levees in these units will have roughly a 15' crown, 50' base, and 4-5' height.

Unit 1 and 2A will have a pumping unit constructed to increase efficiency and reduce pumping times.





Unit 2B and 2C need to have drainage laterals constructed for greater water management. Portable pumping units will be used to dewater the areas. Other treatments include burning, discing, mowing, and herbicide application. After treatments the areas will be flooded to promote waterfowl use.

Units 3A, 3 B and 4 will have water control via spillway stop log structures constructed of either concrete or sheet pile. A pumping unit will be installed at the southern end of a common canal between Units 3 and 4.

Unit 8 existing levees will be rehabilitated and one levee will be constructed along the south unit boundary. A spillway type water control structure to regulate water levels will be installed. The unit will be passively managed to maintain relative static water levels. If or when sufficient water is available, the unit's potential for public fishing opportunities will be assessed.

Costs for this project are shown in Table 9. (Note: Pumping will occur on units on a 3-year rotation. Costs identified for fuel and maintenance for tractors and pumps will be necessary only if or when work is occurring or when each unit's rotation is employed.)

### Project 3 — Improve Habitat Quality in Natural Freshwater Marsh and Prairie Habitat

Fire use is the preferred management strategy for Units 11A, 11B, 12A, 12B, 13A, 13B and 14A. Fire, herbicide treatments, mechanical control, and seed plantings will improve prairie communities. As these areas have become dominated by climax wet prairie vegetation, maidencane, and Chinese tallow trees, their value as wildlife habitat has decreased. Through the use of fire, increased vegetation diversity will improve wildlife habitat. By increasing the diversity and decreasing vegetation density, mottled duck nesting activities should increase, while at the same time maintain and possibly improve habitat for grassland-dependant species. The prescribed fire program for the area will be on a two to three year rotation, with growing season burns targeted to promote growth of prairie plants.

It is imperative that these areas receive high priority in the prescribed fire plan, as fire will be the only active form of management feasible within these units. However, due to the unit's close proximity to a major state highway, great emphasis must be given to smoke management and public safety considerations. Through the use of prescribed fire, the possibility of wildfires will be reduced. Restoring the hydrology to the area by improving water flow through the unit will aid in management of Unit 14 B to the north by reducing drainage times and excess ponding.

The Refuge's Fire Management Plan must be updated to incorporate management strategies for these units. In addition, a plan should be developed for inventorying and monitoring of grassland bird populations, focusing on wintering species.

Improving efforts to enhance and create prairie will contribute to the goals and objectives of the Lower Mississippi River Ecosystem and the Texas Gulf Coast Ecosystem.



Table 9. Costs to Restore and Monitor Freshwater Wetland Impoundments

Number Ma		Mandatory Eng	osts (Excludes ineering Fees of
		17.5 percent of F	
	11	One-time	Annual
O A B A B A C O A A C O C T C C	Unit 1	<b>#4 000 000</b>	0
SAMMS 04133776; 792; 793; 794; 857; 859; 860	Rehabilitate levees and canals	\$1,226,000	0
SAMMS 99101779	Repair moist soil levees 57, 61, and 144 and canal 47 and pumping costs	\$164,000	0
SAMMS 04134003; 004	Replace 2 water control structures	\$642,000	0
SAMMS 02119984	Replace water control structure in Unit 1S	\$91,000	0
SAMMS 01113197	Replace 30" pump, 1 engine, delivery system	\$65,000	0
SAMMS 01113202	Replace mobile Deutz engine	\$21,000	0
RONS 04001	Repair levee 275 in Unit 1	\$53,000	\$20,000
RONS 04003	Tractor (fuel and Maintenance)	\$30,000	\$15,000
RONS 04004	Pumping (fuel and maintenance)	\$25,000	\$10,000
Sub-TOTAL	,	\$2,317,000.00	\$45,000.00
	Unit 2A		·
SAMMS 04133861; 862; 865; 867; 869; 870	Rehabilitate levees and canals	\$637,000	0
SAMMS 04134006; 007; 010	Replace 3 water control structures	\$642,000	0
RONS 04003	Tractor (fuel and Maintenance)	\$30,000	\$5,000
RONS 04004	Pumping (fuel and maintenance)	\$25,000	\$10,000
Sub-TOTAL		\$1,334,000.00	\$15,000.00
	Unit 2B		
SAMMS 04133871	Rehabilitate levees and canals	\$241,000	0
SAMMS 04134012	Replace water controls structure	\$214,000	0
RONS 04003	Tractor (fuel and Maintenance)	0	\$5,000
RONS 04004	Pumping (fuel and maintenance)	0	\$10,000
Sub-TOTAL		\$455,000.00	\$15,000.00



Project Type and Number	Impoundment Projects		osts (Excludes ineering Fees of Project Total)
	Unit 2C	•	
SAMMS 04133876	Rehabilitate levees and canals	\$196,000	0
SAMMS 01114761	Replace 10" pump	\$40,000	
RONS 04003	Tractor (fuel and Maintenance)	\$30,000	\$5,000
RONS 04004	Pumping (fuel and maintenance)	\$25,000	\$5,000
Sub-TOTAL	1	\$291,000.00	\$10,000.00
	Unit 3A & 3B *	,	
SAMMS 04133877; 878; 881; 883; 884; 885; 886	Rehabilitate levees and canals	\$1,195,000	0
SAMMS 04134014	Replace water control structure	\$642,000	0
RONS 04002	Construct pumping station (Unit 3 & 4) and install 2 spillway controls	\$713,000	0
RONS 04003	Tractor (fuel and Maintenance)	\$30,000	\$10,000
RONS 04004	Pumping (fuel and maintenance)	\$25,000	\$15,000
Sub-TOTAL		\$2,605,000.00	\$25,000.00
	Unit 4		
SAMMS 04133887; 888	Rehabilitate levees and canals	\$305,000	0
RONS 04003	Tractor (fuel and Maintenance)	\$30,000	\$10,000
RONS 04004	Pumping (fuel and maintenance)	\$25,000	\$15,000
Sub-TOTAL		\$360,000.00	\$25,000.00
	Unit 8		
SAMMS 04133934; 935; 938; 939	Rehabilitate levees and canals	\$569,000	0
SAMMS 92110057	Rehabilitate levees and canals (completion of this project will allow the Service to flood the unit to improve fishing opportunities)	\$743,000	0
0   707/:	Maintenance	0	0
Sub-TOTAL TOTAL		\$1,312,000.00 \$8,674,000.00	\$135,000.00



Costs for these projects are shown in Table 10.

Table 10. Costs to Improve Habitat Quality in Natural Freshwater Marsh and Prairie

Project Type and Number	Prairie Projects	Estimated Costs (Excludes Mandatory Engineering Fees of 17.5 percent of Project Total)	
		One-time	Annual
	Units 11A&B, 12A&B, 13A&B, & 14A		
SAMMS 04134018	Replace culverts	\$7,000	0
RONS 04026	Restore 400 acres of prairie through planting and mechanical control	\$235,000	\$10,000
RONS 04012	Prescribed fire to provide quality habitats for nesting coastal marsh bird species	\$48,000	\$12,000
RONS 04004	Coastal Prairie Inventory	\$25,000	\$1000
TOTAL		\$315,000.00	\$23,000.00

### Project 4 — Control Undesirable Plant and Animal Species

Also known as exotic or non-native species, several invasive plant species pose problems at Cameron Prairie, as they do at many national wildlife refuges. In general, invasive plants are troublesome because they displace native vegetation on which native animal species have come to depend on over many millennia of adaptation and coevolution. At Cameron Prairie, invasive plant species include the Chinese tallow tree, water hyacinth, hydrilla, Eurasian milfoil, and common salvinia.

It is also necessary to monitor and, in some situations, to control populations of selected wildlife species, such as nutria (exotic) to protect and benefit native habitats and other wildlife, maintain productive wildlife populations, and provide for the safety of visitors. The Refuge will need to utilize specialized ditching equipment, drawdowns, discing, fire, approved chemical spraying, and possibly mechanical harvesting to control plant infestations that clog drainage canals. Staff will inventory tallow tree infestations and eliminate problems via use of chemical injections, deep flooding, and cutting or grinding.

Effective control of undesirable species will contribute to the goals and objectives of the Lower Mississippi River Ecosystem. Costs of this project are shown in Table 11.

**Table 11. Costs to Control Undesirable Plants and Animals** 

Project Number	Description	Estimated Costs	
		One-time	Annual
RONS 04023	Eliminate non-native invasive species	\$275,000	\$25,000
TOTAL		\$275,000.00	\$25,000.00



#### Project 5 — Meet and Fulfill Heavy Equipment Needs

Effective moist soil management is time-consuming and requires numerous resources and equipment. The Refuge could significantly reduce the cost of moist soil management with the addition of a few mechanical implements and replacement of aging equipment. Seed bed preparation is currently done using a land plane. Though this implement works well the Refuge is forced to level fields while preparing the seed bed. The addition of a spring tooth harrow will allow for seed bed preparation without leveling the field with each pass. Annual precipitation on the Refuge is about 60 inches per year. Projects on the Refuge are negatively affected by untimely rainfall. Each year some projects do not reach completion due to these rains and the need to work under dry conditions to achieve Refuge moist soil objectives is imperative. The addition of a water blade will allow Refuge staff to prepare fields even in the wettest of years. The estimated cost of adding these new implements is \$42,000.

Current Refuge equipment is getting very old. Replacing aged equipment will reduce annual repair costs and improve moist soil unit efficiency by allowing workers more time in the field. The major concern is the two tractors used to manipulate the units. These tractors are underpowered for the implements they are required to pull increasing the maintenance costs and time. Replacing both of these worn-out tractors with more powerful ones needed to properly do the job will cost about \$290,000. Other equipment needed is also shown in Table 12 below.

Table 12. Costs to Meet and Fulfill Heavy Equipment Needs

Project Number	Description	Estimated Costs	
		One-time	Annual
SAMMS 01114335; 347;	Replace 2 tractors (4960 and 7600)	\$290,000	0
SAMMS 01114068; 355;	Replace tractor truck and 75 ton gooseneck trailer	\$276,000	0
SAMMS 01114079	Replace 650g dozer	\$121,000	0
SAMMS 01114088	Replace excavator	\$248,000	0
SAMMS 01114128	Replace 20 foot bush hog	\$20,000	0
SAMMS 01114296	Replace Rayne plane	\$20,000	0
SAMMS 00101780	Replace Rome plow	\$20,000	0
SAMMS 02119980	Replace 14 foot bush hog	\$13,000	0
SAMMS 04133898	Replace 1994 Model 630 John Deere plow	\$20,000	0
	TOTAL	\$1,028,000.00	0

WILDLIFE

# Project 6 — Inventory and Monitor Wildlife Populations and Responses to Management Actions

Linked to the actions of inventorying and monitoring is the process of adaptive management to assess and modify management strategies to better achieve objectives. One definition of adaptive management is making the best possible decision with the available information,

## Plan Implementation



recognizing that one may need to revise decisions as new data and scientific information are gathered from inventory and monitoring actions. The effectiveness of habitat management actions to meet Refuge and landscape objectives can be best determined through monitoring and subsequent evaluation of results. Monitoring, inventorying, data management and synthesis of data for development of management recommendations followed by revisions to management actions are needed at Cameron Prairie. Methods, treatments, and protocols should be developed and fully documented in the annual narrative, along with pertinent results and management recommendations. This should be one of the highest priorities at the Refuge.

Operational funds should be dedicated for performing basic wildlife inventorying and monitoring on the Refuge. The Refuge's biological program needs trained personnel to operate each of the required activities. The biological program should include at minimum one biologist and two bio-technicians. Monitoring protocols and procedures should exist for all activities and be based on study designs and standardized collection procedures which provide the most efficient design in context of the subject and use resources at the staff's disposal.

The first priority for the biological program should be to establish sampling schemes (transects, sampling point, etc.) to evaluate and monitor plant conditions and to archive plant community responses to management treatments. The monitoring design should direct management actions (drawdowns, fire, water levels, timing, mechanical activities, climate conditions, etc.) in such a way that they are repeatable and suitable for proper evaluation. Proper computer resources should exist to record, store and process data. These computer resources should include a field computer, and GIS (e.g., ArcView 8.3), database and statistical programs.

Habitat monitoring and evaluation should be considered a priority in helping the Refuge meet its mission. Habitat sampling protocols need to be developed based on the Refuge's objectives, management treatments, comparing or contrasting management units, and level of sensitivity needed to detect changes.

Inventories, monitoring and population management of animal species, including fish, amphibians, reptiles, birds, and mammals should be conducted as resources are available. Protocols existing nationally should be used to allow ecosystem-wide trend analysis. Surveys should include those focused on waterfowl, colonial nesting birds, grassland birds, marsh birds, and amphibians. Surveys seen as providing benefit to the staff's ability to make management recommendations should be considered prior to others.

Following years of neglect, restoration activities should be considered a priority. Areas of the Refuge are assumed to contain coastal prairie habitat; however, little documentation exists. These sites should be documented and restoration plans developed.

Implementation of this project will contribute to the goals and objectives of the Texas Gulf Coast Ecosystem.

Costs for this project are shown in Table 13:



Table 13. Costs to Inventory and Monitor Wildlife Populations and Responses to Adaptive Management Techniques

Project Type and			
Number	Staff	One-time	Annual
RONS 04015	Biologist	0	\$74,000
RONS 04016	Bio-technician	0	\$61,000
RONS 04017	Bio-technician	0	\$61,000
Sub-TOTAL			\$196,000.00
	Computer Resources		
RONS 04020	Field computer; ArcView 8.3; database; and statistical package	\$8600	\$2,200
Sub-TOTAL		\$8,600	\$2,200
	Habitat Monitoring		
RONS 04020	Supplies, water level monitoring equipment, vehicle fuel	\$21,000	\$8,000
Sub-TOTAL		\$21,000.00	\$8,000.00
	Inventories & Surveys		
RONS 04020	Waterfowl (Flights, fuel, supplies)	\$5,000	\$5,000
RONS 04020	Colonial Nesting Birds (Misc., fuel)	\$1,000	\$1,000
RONS 04020	Grassland Birds (Fuel, equipment)	\$2,000	\$2,000
RONS 04020	Marsh Birds (Misc. supplies, fuel)	\$2,000	\$2,000
Sub-TOTAL		\$10,000	\$10,000
TOTAL		\$39,600.00	\$216,200.00

#### **PEOPLE**

#### Project 7 — Improve Visitor Services

As a relatively new Refuge, Cameron Prairie is still in the process of developing facilities and staff support for visitor use and wildlife-based recreation. There are certain specific and general actions that Cameron Prairie can take that will make it even more "visitor-friendly" than at present. One of the first priorities of the Refuge is to develop an up-to-date step-down management plan for Visitor Services that includes recommendations for wildlife-dependent recreation. A means to obtain accurate visitor counts and projected visitation will be developed and included in the Visitor Services Plan.

Presently, the Complex Outreach Coordinator provides direction and guidance for visitor services at the Refuge. In order for the visitor services program to be more effective, the Refuge will need to hire a Park Ranger or Public Use Aid. This will allow expansion of the environmental education program, make certain that there is someone to "meet and greet" and welcome visitors in the Visitor Center, and provide expertise to maintain and improve

## Plan Implementation



the Visitor Center exhibits and interpretive messages. This employee will be able to provide interpretative talks to visiting students or other special groups. An environmental education shelter could be built behind the Visitor Center utilizing portable bathrooms when school groups use the Refuge as an outdoor classroom. Under the direction and supervision of the Complex Outreach Coordinator, the Park Ranger could coordinate formulation of volunteer programs, a Friends group, and help with other outreach opportunities.

Several upgrades to the Visitor Center complex need to be accomplished. New videos should be developed using footage that is specific to Cameron Prairie or emphasize the importance of the Refuge as sanctuary for migratory birds, marsh ecosystems, prairie decline and restoration, or cultural themes such as Cajun names of wildlife or subsistence lifestyles.

The front boardwalk around the side of the building should be extended and connected to the back boardwalk.

New interpretive panels should interpret what the visitors are seeing from the observation deck and could focus on seasonal management changes, fire management, moist soil management, and birds likely to be viewed there.

Kiosks in the Visitor Center vicinity need improvement and updated information about the Refuge. One panel should include information about the six priority uses allowed at the Refuge. A dispenser for brochures should be installed so that visitors can obtain information when the Visitor Center is closed.

A radio message should be developed that will allow visitors to hear about the Refuge and its programs and invite them to stop as they pass by on State Highway 27, which bisects the Refuge.

The Pintail Wildlife Drive needs upgrading with parking areas built for visitors who want to hike on the levees or use the photo blind. Signs need to be upgraded both with current Refuge information and regulations and special rules to observe while on the drive, as well as new placement for more effective visibility. Interpretive panels on the Drive need revamping with new messages, larger text for ease of reading, and signs raised higher on posts and angles adjusted for improved readability.

The trail and bridge to the photo-blind need improvement especially for visitor safety.

The West Cameron Prairie Access Road needs improvement; it floods easily, becomes impassable, and is unsafe.

The costs for these projects are shown in Table 14.



**Table 14. Costs to Improve Visitor Services** 

Nistor Facilities	Project Number	Description	Costs	Costs
SAMMS   Develop prairie habitat trail   and parking area in 14B   RONS 04013   Develop nature trail in Unit 9   \$222,000   \$15,000   RONS 04014   Construct 10-person observation platform with interpretive displays   Native Prairie   Restoration/Education Site (12 acres)   RONS 04021   Extend boardwalk around back walkway   S601,000.00   \$43,000.00   Sto.,000	-		One-time	Annual
99123197   and parking area in 14B		Visitor Facilities		
RONS 04013   Develop nature trail in Unit 9   \$222,000   \$15,000   RONS 04014   Construct 10-person   \$22,000   \$1,000   \$1,000   observation platform with interpretive displays   RONS 99023   Native Prairie   Restoration/Education Site (12 acres)   Extend boardwalk around building to connect front and back walkway   Sub-TOTAL   Staff   Sub-TOTAL   Sub-T			\$298,000	\$15,000
RONS 04014   Construct 10-person observation platform with interpretive displays	99123197			
Observation platform with interpretive displays   RONS 99023   Native Prairie   Restoration/Education Site (12 acres)   RONS 04021   Extend boardwalk around building to connect front and back walkway   Staff   RONS 04018   Park Ranger Public Use   \$50,000   \$50,000   \$50,000   \$50,000   \$62,428   \$66,572   \$62,428   \$66,6572   \$62,428   \$66,6572   \$62,428   \$66,6572   \$62,428   \$66,6572   \$62,428   \$66,672   \$62,428   \$6	RONS 04013	Develop nature trail in Unit 9	\$222,000	\$15,000
Interpretive displays	RONS 04014		\$22,000	\$1,000
RONS 99023				
Restoration/Education Site (12 acres)				
RONS 04021   Extend boardwalk around building to connect front and back walkway   \$601,000.00   \$43,000.00	RONS 99023		\$29,000	\$12,000
Extend boardwalk around building to connect front and back walkway   Sub-TOTAL   Staff				
Sub-TOTAL   Staff   Se01,000.00   \$43,000.00				
Sub-TOTAL	RONS 04021		\$30,000	0
Staff   Staff   Staff   Storon				
Staff   RONS 04018   Park Ranger Public Use   \$50,000   \$50,000   RONS 03003   Park Ranger Law Enforcement   \$116,572.00   \$112,428.00		back walkway	****	
RONS 04018	Sub-TOTAL	01.55	\$601,000.00	\$43,000.00
RONS 03003	DOMO 04040		<b>***</b>	<b>*</b> =0.000
Enforcement   \$116,572.00   \$112,428.00			1	
Sub-TOTAL	RONS 03003		\$66,572	\$62,428
Interpretation and Education	O TOTAL	Enforcement	\$440 F70 00	<b>*</b> 440.400.00
RONS 04024   Construct environmental education shelter   S50,000   \$4,000	Sub-101AL	leste un veteti e u	\$116,572.00	\$112,428.00
Education shelter   Improve counting procedures for visitation estimates (car counter and surveys)   RONS 04024   Purchase new Refuge-specific video   RONS 04024   Replace interpretive panels on Wildlife Drive   RONS 04024   Improve trail and bridge to photo blind   RONS 04024   Replace interpretive panels on observation deck   RONS 04024   Improve trail and bridge to photo blind   RONS 04024   Improve kiosks   \$13,000   0   0   0   0   0   0   0   0   0				
RONS 04024	RONS 04024	Construct environmental	\$50,000	\$4,000
For visitation estimates (car counter and surveys)   RONS 04024   Purchase new Refuge-specific video   Replace interpretive panels on Wildlife Drive   RONS 04024   Improve trail and bridge to photo blind   RONS 04024   Improve trail and bridge to on observation deck   RONS 04024   Improve kiosks   \$13,000   0   0   0				
Counter and surveys   RONS 04024   Purchase new Refuge-specific video   RONS 04024   Replace interpretive panels on Wildlife Drive   RONS 04024   Improve trail and bridge to photo blind   RONS 04024   Replace interpretive panels on observation deck   RONS 04024   Improve kiosks   \$13,000   0   0   0   0   0   0   0   0   0	RONS 04024		\$10,000	\$1,000
RONS 04024         Purchase new Refuge-specific video         \$25,000         0           RONS 04024         Replace interpretive panels on Wildlife Drive         \$10,000         0           RONS 04024         Improve trail and bridge to photo blind         \$5,000         0           RONS 04024         Replace interpretive panels on observation deck         \$6,000         0           RONS 04024         Improve kiosks         \$13,000         0           RONS 04024         Develop radio message & purchase hardware         \$10,000         0           RONS 04024         Replace signs on Wildlife Drive         \$1,000         0           SUB-TOTAL         \$130,000.00         \$5,000.00           SAMMS         Upgrade 3-mile Pintail Wildlife Drive         \$375,000         0           SAMMS         Build parking area on Wildlife Drive         \$100,000         0				
Specific video   Replace interpretive panels   \$10,000   0   0   0   0   0   0   0   0				
RONS 04024         Replace interpretive panels on Wildlife Drive         \$10,000         0           RONS 04024         Improve trail and bridge to photo blind         \$5,000         0           RONS 04024         Replace interpretive panels on observation deck         \$6,000         0           RONS 04024         Improve kiosks         \$13,000         0           RONS 04024         Develop radio message & purchase hardware         \$10,000         0           RONS 04024         Replace signs on Wildlife Drive         \$1,000         0           SUB-TOTAL         \$130,000.00         \$5,000.00           SAMMS         Upgrade 3-mile Pintail Wildlife Drive         \$375,000         0           SAMMS         Build parking area on Wildlife Drive         \$100,000         0	RONS 04024		\$25,000	0
Note		·		
RONS 04024   Improve trail and bridge to photo blind   RONS 04024   Replace interpretive panels on observation deck   RONS 04024   Improve kiosks   \$13,000   0   0	RONS 04024		\$10,000	0
Photo blind   Replace interpretive panels on observation deck   S6,000   O   O   O	DOMO 04004		<b>#5.000</b>	
RONS 04024         Replace interpretive panels on observation deck         \$6,000         0           RONS 04024         Improve kiosks         \$13,000         0           RONS 04024         Develop radio message & purchase hardware         \$10,000         0           RONS 04024         Replace signs on Wildlife Drive         \$1,000         0           SUB-TOTAL         \$130,000.00         \$5,000.00           SAMMS         Upgrade 3-mile Pintail Wildlife Drive         \$375,000         0           SAMMS         Build parking area on Wildlife Drive         \$100,000         0	RONS 04024		\$5,000	0
RONS 04024   Improve kiosks   \$13,000   0     RONS 04024   Develop radio message & \$10,000   0     RONS 04024   Replace signs on Wildlife Drive   \$1,000   0     SUB-TOTAL   \$130,000.00   \$5,000.00     Roads/Parking Lots   \$375,000   0     SAMMS   Drive   SAMMS   Build parking area on Wildlife Drive   \$100,000   0     SAMMS   Drive	DONO 04004		#0.000	
RONS 04024         Improve kiosks         \$13,000         0           RONS 04024         Develop radio message & purchase hardware         \$10,000         0           RONS 04024         Replace signs on Wildlife Drive         \$1,000         0           SUB-TOTAL         \$130,000.00         \$5,000.00           Roads/Parking Lots         Upgrade 3-mile Pintail Wildlife Drive         \$375,000         0           SAMMS On Drive         Build parking area on Wildlife Drive         \$100,000         0	RONS 04024		\$6,000	Ü
RONS 04024         Develop radio message & purchase hardware         \$10,000         0           RONS 04024         Replace signs on Wildlife Drive         \$1,000         0           SUB-TOTAL         \$130,000.00         \$5,000.00           Roads/Parking Lots         \$375,000         0           SAMMS         Upgrade 3-mile Pintail Wildlife Drive         \$375,000         0           SAMMS         Build parking area on Wildlife Drive         \$100,000         0	DONC 04004		¢42.000	
RONS 04024   Replace signs on Wildlife   \$1,000   0				
RONS 04024         Replace signs on Wildlife Drive         \$1,000         0           SUB-TOTAL         \$130,000.00         \$5,000.00           Roads/Parking Lots         SAMMS         Upgrade 3-mile Pintail Wildlife Drive         \$375,000         0           SAMMS         Drive         Build parking area on Wildlife Drive         \$100,000         0	RUNS 04024		\$10,000	U
Drive   \$130,000.00   \$5,000.00	DONE 04024		\$1,000	0
SUB-TOTAL         \$130,000.00         \$5,000.00           Roads/Parking Lots           SAMMS         Upgrade 3-mile Pintail Wildlife Drive         \$375,000         0           SAMMS         Build parking area on Wildlife Drive         \$100,000         0	110110 04024		Ψ1,000	U
Roads/Parking Lots  SAMMS Upgrade 3-mile Pintail Wildlife 00101783 Drive  SAMMS Build parking area on Wildlife 00101783 Drive  \$100,000 0	SUB-TOTAL	Bilve	\$130,000,00	\$5,000,00
SAMMS Upgrade 3-mile Pintail Wildlife 00101783 Drive \$375,000 Drive \$100,000 0  SAMMS Build parking area on Wildlife Drive	COD TOTAL	Roads/Parking Lots	Ψ100,000.00	ψο,σσσ.σσ
00101783DriveSAMMS 00101783Build parking area on Wildlife Drive\$100,000	SAMMS		\$375,000	n
SAMMS Build parking area on Wildlife \$100,000 0 00101783 Build parking area on Wildlife \$100,000			Ψ010,000	O
00101783 Drive			\$100,000	n
			Ψ100,000	O .
SAMMS Improve West Cameron \$998,000 0		•		
	SAMMS	Improve West Cameron	\$998,000	0



Project Number	Description	Costs	Costs
		One-time	Annual
04133976 B;	Prairie Road for visitor access		
04133785C			
SAMMS	Improve old office road for	\$47,000	0
03124962	visitor (hunter) access		
Sub-TOTAL		\$1,520,000.00	0
TOTAL		\$2,367,572.00	\$160,428.00

### Project 8 — Improve and Enhance Fishing Opportunities

In the short-term, quality fishing opportunities for the public may be enhanced through improvements to existing areas and by promoting various initiatives. Currently, conditions along the Bank Fishing Road need improvement. The ditch is overgrown with vegetation and open water is limited. The canal should be dredged to restore water flow resulting in improved access by fish and initiate aquatic exotic plant control in partnership with Louisiana Department of Wildlife and Fisheries. Improvements should be made to the parking area to access the canal that runs adjacent to State Highway 27.

The Refuge will provide additional fishing opportunities on West Cameron Prairie Road on designated special fishing days, i.e. National Fishing Week or state-designated Special Fishing Days for special groups such as youth or handicapped people. Special event fishing days will be managed through partnerships with corporate sponsors or with other state and Federal conservation agencies.

By 2007, the Refuge should assess the feasibility and need of providing 500 - 1,000 acres of pools (impoundments) and canals where open fisheries water is managed for public use. Specific recommendations, if additional fishing opportunities are deemed necessary, will be requested from the Service's Baton Rouge Fisheries Office.

Costs for these projects are shown in Table 15.

Table 15. Costs to Provide Enhanced Fishing Opportunities

Project Number	Description	One-time	Annual
SAMMS 04133793	Dredge canal on Bank Fishing Road	\$82,000	0
SAMMS 00101783	Improve parking and access to Hwy 27 canal	\$5,000	0
SAMMS 04136181	Build parking lot at rehabilitated area along Bank Fishing Road	\$13,000	0
RONS 04024	Partnerships will be developed with others to promote special fishing days for targeted populations	\$2,000	\$2,000
TOTAL		\$102,000.00	\$2,000.00





#### **CURRENT AND PROPOSED STAFFING**

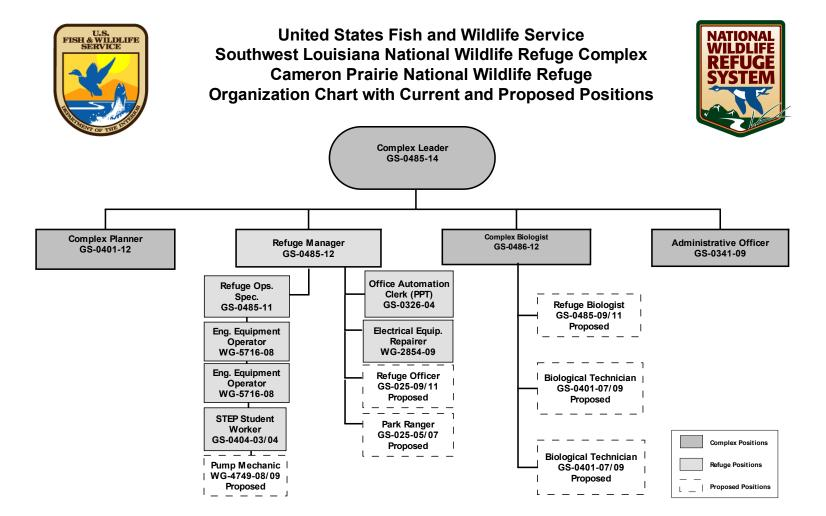
Three of the staff members are responsible for management activities on the East Cove Unit of nearby Sabine National Wildlife Refuge. The 14,927-acre East Cove Unit is part of the larger multi-agency Cameron Creole Watershed Project (64,000 acres), a marsh restoration effort for which the Service has management responsibility. The Refuge Manager spends 50 percent of his time on management of the Cameron Creole Watershed Project while the Electrical Equipment Repairer spends 100 percent of his time on biological and maintenance duties for the Project. The Complex Biologist is heavily involved in overseeing many of the responsibilities of managing the multi-agency watershed project.

In order for the Refuge to fully implement the goals, objectives, and strategies identified in this CCP, additional staffing will be necessary. Table 16 identifies costs of existing and proposed staffing and Figure 24 is an organization chart of Cameron Prairie National Wildlife Refuge's current and proposed staffing.



Table 16. Cost of existing and proposed positions

Position	Annual Costs of Positions*	Annual Costs of Proposed Positions*
Complex Positions assigned to Headquarters		
Complex Leader, GS 14		
Natural Resource Planner, GS 12**		
Complex Biologist, GS 12		
Complex Administration Officer, GS 9		
Salary Total for Existing Complex Positions	\$336,555.00	
Cameron Prairie Existing Positions		
Refuge Manager, GS 12		
Refuge Operations Specialist, GS 11		
Electrical Equipment Repairer, WG 9		
Engineering Equip. Operator, WG 8		
Engineering Equip. Operator, WG 8		
Office Assistant, GS 4		
STEP Student , GS 4		
Salary Total for Refuge Positions	\$415,029.00	
Sub-Total	\$751,584.00	
Proposed Positions		
Refuge Biologist, GS 9 - 11		
Biological Technician, GS 5 - 7		
Biological Technician, GS 5 - 7		
Refuge Officer, GS 9		
Park Ranger (Public Use), GS 9 - 11		
Pump Mechanic, WG 8		
Salary total for Proposed Positions		\$383,879.00
Total (Existing and Proposed)		\$1,135,463.00





## **Summary Table of Costs for 2004 – 2019**

The costs of completing projects described in this chapter are shown in Table 17.

Table 17. Summary of Costs for 2005 – 2019

Project Number	Project Title	One-time Costs	Annual Costs
1	Expand and enhance moist soil management	\$7,351,208.00	\$171,500.00
2	Restore and monitor freshwater impoundments	\$8,674,000.00	\$135,000.00
3	Improve habitat quality in natural marsh and prairie	\$315,000.00	\$23,000
4	Control undesirable plants and animals	\$275,000.00	\$25,000.00
5	Meet and fulfill neavy equipment needs	\$1,028,000.00	0
6	Inventory and monitor wildlife populations and responses to adaptive management	\$39,600.00	\$20,200.00
7	Improve Visitor Services	\$2,367,572.00	\$160,428.00
8	Improve and enhance fishing opportunities	\$102,000.00	\$2,000.00
	Existing staff costs, Complex – 4 FTE's (Based on FY05 salary costs)	0	\$336,555.00
	Existing staff costs, Refuge – 5.5 FTE's (Based on FY05 salary costs)		\$415,029.00
	Proposed staff costs - 6 FTE's (Based on FY05 salary costs)		\$383,879.00
	Base Operations		\$75,000.00
Total		\$20,152,380.00	\$1,747,591.00



#### STEP-DOWN PLANS

Cameron Prairie has the following step-down management plans: Alligator and Furbearer Harvest Plan; Aircraft Pre-accident Plan; Sport Fishing Plan; Hunt Plan; and Continuity of Operations Plan. Table 18 lists plans that need revised or written and proposed completion dates.

Table 18. Step-down Plans.

Plan Name	Fiscal Year Proposed Completion/Revision Date
Fire Management/Fire Effects Monitoring	2005
Volunteers, Friends, and Partnerships	2007
Population Management	2009
Law Enforcement	2009
Visitor Services	2010
Sport Fishing	2010
Habitat/Water Management Plan	2010
Undesirable Plants & Animals	2010
Pesticide Use and Disposal	2010
Alligator & Furbearer Harvest Plan	2010
Fisheries Resources	2015
Cultural Resources	2019

#### PARTNERSHIP OPPORTUNITIES

Cameron Prairie National Wildlife Refuge has historically partnered with many others to improve management of the Refuge. It is anticipated that these partnerships will continue and opportunities to develop additional partnerships will be pursued. Partnerships are very important to the Refuge to achieve its goals, objectives, and strategies, leverage funds, minimize costs, and bridge relationships with others.

Presently, the Refuge has cooperated with the Louisiana Department of Fisheries and Wildlife, Louisiana Department of Natural Resources, Louisiana Department of Transportation and Development, U.S. Army Corps of Engineers, U.S. Geological Survey Wetlands Research Center, National Resources Conservation Service, National Oceanic and Atmospheric Administration, North American Wetlands Conservation Council, City of Lake Charles, Lake Charles Visitors and Convention Bureau, Cameron Parish Police Jury, Gravity Drainage Districts, Creole Nature Trail, Miami Corporation, Sweet Lake Land and Oil, McNeese State University, Louisiana State University, Ducks Unlimited, Coastal Prairie Conservancy, and Texas Parks and Wildlife.





Other opportunities to support environmental education, public awareness, and outreach, development of a formal volunteer program and helping establish a Friends group will be a high priority for the Refuge.

#### MONITORING AND ADAPTIVE MANAGEMENT

The goals and objectives found in this plan have designated various strategies that will improve the Refuge's capability to apply adaptive management techniques and monitor the success of management actions. Monitoring is critical to successful implementation of this plan and is necessary to evaluate the progress toward achieving objectives and to determine if Refuge conditions are changing.

#### **PLAN PERFORMANCE**

This plan will be reviewed annually to determine if any revisions are necessary. Priorities will be assessed. Step-down management plans will be developed to address completion of strategies that support goals and objectives. Any revision or major variances to this plan will be carried out under policies set forth in the National Environmental Policy Act of 1969 and will include opportunities for public review. A new plan is required after 15 years.

Annual narratives will contain documentation of successful implementation of the goals, objectives, and strategies within the Plan. Various means to inform the public of accomplishments may also be carried out through news releases, newsletters, and personal communications.



## VI. List of Preparers

#### **PLANNING TEAM**

**Judy McClendon**, Natural Resource Planner, U.S. Fish and Wildlife Service, Southwest Louisiana National Wildlife Refuge Complex, Bell City, Louisiana - Planning Team Leader, Co-writer and Editor

**Leon Kolankiewicz**, Environmental Consultant, Mangi Environmental Group, McLean, Virginia - Co-writer and Editor

**Donald J. Voros**, Refuge Complex Manager, U.S. Fish and Wildlife Service, Southwest Louisiana National Wildlife Refuge Complex, Bell City, Louisiana – Writer and Editor, Provided overall guidance and oversight

**Glenn Harris**, Refuge Manager, U.S. Fish and Wildlife Service, Cameron Prairie National Wildlife Refuge, Bell City, Louisiana – Writer and Editor, Provided overall guidance and oversight

**Michael Hoff**, Refuge Operations Specialist, U.S. Fish and Wildlife Service, Cameron Prairie National Wildlife Refuge, Bell City, Louisiana – Writer, Developed project descriptions and RONS and SAMMS (formerly MMS) Sections

**Steve Reagan**, Wildlife Biologist, U.S. Fish and Wildlife Service, Southwest Louisiana Refuges Complex, Bell City, Louisiana – Writer, Provided input and oversight on Biological Sections

**Diane Borden-Billiot**, Outreach Coordinator, U.S. Fish and Wildlife Service, Southwest Louisiana Refuges Complex, Hackberry, Louisiana - Editor and provided guidance and oversight on Visitor Services

**Dawn McMillin**, Biological Science Technician, U.S. Fish and Wildlife Service, Sabine National Wildlife Refuge, Hackberry, Louisiana – Assisted in typing, proofreading, and plan development; maintained databases; provided biota lists

**Roy Walter**, Fish and Wildlife Biologist, U.S. Fish and Wildlife Service, Sabine National Wildlife Refuge, Hackberry, Louisiana – Provided maps and editing

**Robert Greco**, GIS Specialist, U.S. Fish and Wildlife Service, Lafayette, Louisiana – Provided GIS assistance

**Richard Kanaski**, Regional Archaeologist, U.S. Fish and Wildlife Service, Savannah, Georgia – Provided writing and guidance on cultural resources

**Holly Poirier**, Office Automation Clerk, U.S. Fish and Wildlife Service, Southwest Louisiana National Wildlife Refuge Complex, Bell City, Louisiana – Assisted with proofreading and data collection



#### **CONTRIBUTORS:**

Pre-planning for this CCP began in early 2002 when Biological and Public Use Reviews of Cameron Prairie National Wildlife Refuge were held. Experts and specialists submitted recommendations for future management. These recommendations were used extensively during the development of this Plan. Contributors include:

**Frank Bowers**, Chief, Office of Migratory Birds, U.S. Fish and Wildlife Service (Retired), Atlanta, GA

**Gay Brantley**, Park Ranger, Black Bayou National Wildlife Refuge, U.S. Fish and Wildlife Service, West Monroe, LA

David Chisolm, Fire Management Officer, U.S. Fish and Wildlife Service, Hackberry, LA

**Terry Delaine**, Refuge Manager, Sabine National Wildlife Refuge, U.S. Fish and Wildlife Service, Hackberry, LA

Mark Ford, Former Professor, McNeese State University, Lake Charles, LA

**John Forestor**, Fisheries Biologist and Project Leader, U.S. Fish and Wildlife Service, Baton Rouge, LA

Byron Fortier, Park Ranger, Southeast Louisiana National Wildlife Refuges, Slidell, LA

Jamie Gaines, Consultant, The Gaines Group, Lake Charles, LA

Sue Grace, Fire Ecologist, U.S. Fish and Wildlife Service, Slidell, LA

**Michael Harbison**, Biologist Manager for Marine Fisheries, Louisiana Department of Wildlife and Fisheries, Lake Charles, LA

**Paul Jackson**, Retired Educator, Louisiana Department of Wildlife and Fisheries, Lake Charles, LA

Ray Paterra, Park Ranger, White River National Wildlife Refuge, St. Charles, AR

**Chris Pease**, Former Complex Manager, Sabine National Wildlife Refuge, U.S. Fish and Wildlife Service, Hackberry, LA

Kelly Purkey, Former Assistant Manager, U.S. Fish and Wildlife Service, Hackberry, LA

**Bobby Reed**, Biologist Manager for Inland Fisheries, Louisiana Department of Wildlife and Fisheries, Lake Charles, LA

**John Robinette**, Biologist Manager for Wildlife Division, Louisiana Department of Wildlife and Fisheries, Lake Charles, LA

**Erik Shanks**, Biologist, Louisiana Department of Wildlife and Fisheries, Lake Charles, LA

**Pat Stinson**, Former Migratory Bird Biologist, U.S. Fish and Wildlife Service, Jackson, MS


Bob Strader, Migratory Bird Biologist, U.S. Fish and Wildlife Service, Jackson, MS

Garry Tucker, Chief, Visitor Services, U.S. Fish and Wildlife Service, Atlanta, GA

**Barry Wilson**, Gulf Coast Joint Venture Coordinator, U.S. Fish and Wildlife Service, Lafayette, LA

**Mark Woodrey**, Assistant Regional Nongame Migratory Bird Coordinator, U.S. Fish and Wildlife Service, Jackson, MS

## SECTION B. APPENDICES





Adaptive Management A process in which projects are implemented within a framework

of scientifically driven experiments to test predictions and assumptions outlined within the comprehensive conservation plan. The analysis of the outcome of project implementation helps managers determine whether current management should continue as is or whether it should be modified to achieve desired

conditions.

Alternative Alternatives are different means of accomplishing refuge

purposes, goals and objectives, and contributing to the National Wildlife Refuge System. A reasonable way to fix the identified

problem or satisfy the stated need.

Approved Acquisition Boundary A project boundary which the Director of the Fish and Wildlife

Service approves upon completion of a detailed planning and

environmental compliance process.

Bayou A minor river or secondary watercourse, usually sluggish or back

flooding water flow.

Beneficial Dredge Also know as beneficial use of dredge material. Material dredged

(removed) from waterways used in a positive manner. (See

Pumped and Excavated Dredge)

Biological Diversity The variety of life and its processes, including the variety of living

organisms, the genetic differences among them, and the communities and ecosystems in which they occur. The National Wildlife Refuge System focus is on indigenous species, biotic

communities and ecological processes.

Brackish Marsh An area of soft, wet, low-lying land characterized by grassy-

vegetation and water containing some salt, but less than

seawater.

Categorical Exclusion A category of actions that do not individually or cumulatively have

a significant effect on the human environment and have been found to have no such effect in procedures adopted by a federal agency pursuant to the National Environmental Policy Act.

CFR Code of Federal Regulations.

Coastal Wetlands Planning, Protection and Restoration Act

(CWPPRA)

Passed in 1990, by Congress, this act funds wetland

enhancement projects to preserve and restore Louisiana's coastal

landscape. The act is also known as the "Breaux Act".

Colonial Waterbirds Waterbird families generally containing seabirds, coastal

waterbirds, and wading birds that congregate at breeding sites in numbers ranging from many to hundreds of thousands of birds.

Compatibility Determination A required determination for wildlife-dependent recreational uses

or any other public uses of a refuge.



Compatible Use

A wildlife-dependent recreational use or any other use of a refuge that, in the sound professional judgment of the Refuge Manager, will not materially interfere with, or detract from, the fulfillment of the mission or the purposes of the Refuge. A compatibility determination supports the selection of compatible uses and identifies stipulations or limits necessary to ensure compatibility.

Comprehensive Conservation Plan (CCP)

A document that describes the desired future conditions of the Refuge; provides long-range guidance and management direction for the Refuge Manager to accomplish the purposes, goals and objectives of the Refuge; and contributes to the mission of the National Wildlife Refuge System, and to meet relevant mandates.

Cooperative Agreement

A simple habitat protection action in which no property rights are acquired. An agreement is usually long-term and can be modified by either party. Lands under a cooperative agreement do not necessarily become part of the National Wildlife Refuge System.

CRMP Cultural Resources Management Plan

Cultural Resources The remains of sites, structures, or objects used by people of the

past.

Duck Season Split A planned interruption during the 60-day hunting season to extend

the season to allow hunting when waterfowl are still abundant.

Early Successional Wetland Wetlands managed for the production of annual plants that

produce both vegetation and seeds for use by geese, ducks and other wetland bird species. (See also Moist Soil Management)

Ecological Succession The orderly progression of an area through time in the absence of

disturbance from one vegetative community to another.

Ecosystem A dynamic and interrelating complex of plant and animal

communities and their associated non-living environment.

Ecosystem Management Management of natural resources using system-wide concepts to

ensure that all plants and animals in ecosystems are maintained at viable levels in native habitats and basic ecosystem processes

are perpetuated indefinitely.

Ecotone A transitional zone between two communities containing the

characteristic species of each.

Ecotourism Visits to an area that maintains and preserves natural resources

as a basis for promoting its economic growth and development.

Emergent Marsh Wetlands dominated by erect, rooted, herbaceous plants.

Endangered Species A plant or animal species listed under the Endangered Species

Act that is in danger of extinction throughout all or a significant

portion of its range.

Environmental Assessment A concise document prepared in compliance with the National

Environmental Policy Act that briefly discusses the purpose and need for an action, alternatives to such action, and provides sufficient evidence and analysis of impacts to determine whether to prepare an environmental impact statement or finding of no

significant impact.



Environmental Education A process of building knowledge in students through hands-on

activities that promotes discovery and fact-finding. It involves the integration of environmental concepts and concerns into

structured educational activities.

ESA Endangered Species Act

Excavated Dredge Removal of material from a waterway bottom using excavating

equipment. The dredged material is usually high in clay content and can be used for the creation of levees or earthen terraces.

See beneficial dredge.

Fauna All the vertebrate or invertebrate animals of an area.

Federal Trust Species All species where the Federal Government has primary jurisdiction

including federally threatened or endangered species, migratory

birds, anadromous fish, and certain marine mammals.

Fee-Title The acquisition of most or all of the rights to a tract of land. There

is a total transfer of property rights with the formal conveyance of a title. While a fee title acquisition involves most rights to a property, certain rights may be reserved or not purchased, including water rights, mineral rights, or use reservation (the ability

to continue using the land for a specified time period, or the

reminder of the owner's life).

Finding of No Significant Impact

A document prepared in compliance with the National

Environmental Policy Act, supported by an environmental assessment, which briefly presents why a Federal action will have no significant effect on the human environment and for which an environmental impact statement, therefore, will not be prepared.

Fire Regime The characteristic frequency, intensity, and spatial distribution of

natural fires within a given ecoregion or habitat.

Geographic Information System

(GIS)

A computer system capable of storing and manipulating spatial

data.

GCJV Gulf Coast Joint Venture

Goal Descriptive, open-ended, and often broad statements of desired

future conditions that convey a purpose but does not define

measurable units.

Grassland birds These birds use prairie habitat to meet their biological needs. This

group of birds includes over 300 species and over 75 % of the

breeding bird species of the U.S.

GIWW Gulf Intracoastal Water Way

Habitat The place where an organism lives. The existing environmental

conditions required by an organism for survival and reproduction.

Hemi-marsh Areas of mixed open water and emergent vegetation at a ratio of

one part open water to one part vegetation preferred by many species of wildlife. Interspersed areas of dense emergent vegetation provide nesting areas and cover for many species.

Herbaceous Wetland Annually or seasonally inundated with vegetation consisting

primarily of grasses, sedges, rushes, and cattail.



Impoundment A body of water, such as a pool, confined by a levee or other

barrier, which is used to maintain a freshwater marsh area. Rainfall is usually the only means of providing water into the area

Indicator Species A species of plant or animals that is assumed to be sensitive to

habitat changes and represents the needs of a larger group of

species.

In-Holding Privately owned land inside the boundary of a national wildlife

refuge.

Intermediate marsh This marsh type is found on the sea-ward of freshwater areas.

Intermediate marsh is characterized by a diversity of species, many of which can be found in both freshwater and brackish marshes. Plants found in these marshes can tolerate slightly salty water. Intermediate marshes are also important for waterfowl, wading birds, furbearers and provide nursery habitat for brown shrimp, blue crab, and a variety of other commercially and

recreationally valuable fishery resources.

Interpretation A teaching technique that combines factual with stimulating

explanatory information.

Invasive species An alien species whose establishment does, or is likely to, cause

economic or environmental harm.

Inventory Accepted biological methods to determine the presence, relative

abundance, and distribution of species.

Issue Any unsettled matter that requires a management decision.

Kiosk A small structure with one or more open sides that is used to

display or provide information.

LCA Louisiana Coastal Area Ecosystem Restoration Plan

LDWF Louisiana Department of Wildlife and Fisheries

LMRE Lower Mississippi River Ecosystem

Maintenance Management System

(MMS)

The Maintenance Management System is a national database and management tool used for planning and budgeting unfunded

maintenance, improvements, repairs, replacement, and construction projects required for on-going support of resource

management.

Migratory The seasonal movement from one area to another and back.

Moist Soil Unit Management Refers to the way water is used to create a desired plant

community habitat. This habitat is manually disturbed using mechanical equipment, tractors and disk. Following this disturbance, native plant seeds already existing within the soil are allowed to germinate and then the soil is flooded to a shallow depth. Once plants reach maturity, fields are again disturbed to create a 50:50 ratio of open water to standing vegetation. (See

early successional wetland)

Monitoring The process of collecting information to track changes of selected

parameters over time.



National Environmental Policy Act Requires all agencies, including the Service, to examine the Act of

1969 environmental impacts of their actions, incorporate environmental information, and use public participation in the planning and implementation of all actions. Federal agencies must integrate this Act with other planning requirements, and prepare appropriate policy documents to facilitate better environmental

decision making.

National Wildlife Refuge A designated area of land, water, or an interest in land or water

within the National Wildlife Refuge System.

National Wildlife Refuge System Various categories of areas administered by the Secretary of the

Interior for the conservation of fish and wildlife, including species threatened with extinction, all lands, waters, and interests therein administered by the Secretary as wildlife refuges, wildlife ranges, game ranges, wildlife management areas, or waterfowl production

areas.

Native Species Species that normally live and thrive in a particular ecosystem.

Neotropical Migratory Bird A bird species that breeds north of the United States and Mexican

border and winters primarily south of that border, which includes Mexico, West Indies, Central America and part of South America.

Natural Levee Natural embankment created by soil deposited as a stream

overtops its banks. Located adjacent to a stream, a natural levee is often the highest ground in a bottomland or swamp type area.

Non-game migratory landbirds Commonly known as Nearctic-Neotropical Migratory Birds, these

birds breed in temperate latitudes but winter in tropical latitudes.

NORM Naturally Occurring Radioactive Material

Objective An objective is a concise quantitative (where possible) target

statement of what will be achieved. Objectives are derived from goals and provide the basis for determining management strategies. Objectives should be attainable and time-specific.

Parish An administrative district in Louisiana, corresponding to a county

in other states.

Planning Area A planning area may include lands outside existing refuge

planning unit boundaries that are being studied for inclusion in the

unit and partnership planning efforts. It may also include watersheds or ecosystems that affect the planning area.

Planning Team A planning team prepares the Comprehensive Conservation Plan.

Planning teams are interdisciplinary in membership and function. A team generally consists of the a planning team leader; refuge manager and staff biologists; staff specialists or other

representatives of Service programs, ecosystems or regional

offices; and state partnering wildlife agencies as appropriate.

Preferred Alternative This is the alternative determined by the decision maker to best

achieve the refuge purpose, vision, and goals; contributes to the refuge system mission, addresses the significant issues; and is consistent with principles of sound fish and wildlife management.



Prescribed Burn Fire intentionally ignited by refuge fire personnel for natural

resource management under strict guidelines to meet specific

objectives.

Pumped Dredge As shipping channels need to be maintained for depth to allow for

passage of large vessels, it is necessary to remove accumulated material from the bottom. A suction dredge brings the fine organic material to the surface where a pump system mixes the material with water and creates a slurry. This slurry can be used in coastal restoration projects to replace material lost in open-water marsh

areas. See beneficial dredge.

Refuge Boundary Lands acquired by the Fish and Wildlife Service within the current

approved acquisition boundary.

Refuge Complex Three National Wildlife Refuges (NWR's), Cameron Prairie,

Lacassine, and Sabine NWR's administratively combined into the Southwest Louisiana NWR Complex. Complexing allows for

better management oversight.

Refuge Operating Needs System

(RONS)

This is a national database which contains the unfunded operational needs of each refuge. Projects included are those required to implement approved plans and meet goals, objectives,

and legal mandates.

Refuge Purposes The purposes specified in or derived from the law, proclamation,

executive order, agreement, public land order, donation document,

or administrative memorandum establishing, authorizing, or

expanding a refuge, refuge unit, or refuge sub-unit.

SAMMS Service Asset Maintenance Management System

Seismic survey A means of gathering subsurface geological information through

the generation and receipt of impulses from an artificially

generated shockwave (usually a dynamite charge) which predicts

oil and gas deposits for further exploration.

Source A habitat in which local reproductive success exceeds local

mortality for a given species.

Source Population A population in a high-quality habitat in which birth rate greatly

exceeds death rate and the excess individuals leave as migrants.

Step-Down Management Plans Step-down management plans provide the details necessary to

implement management strategies and projects identified in the

comprehensive conservation plan.

Strategy A specific action, tool, or technique or combination of actions,

tools, and techniques used to meet unit objectives.

Survey A general term for any type of inventory or monitoring procedure.

Threatened Species Species listed under the Endangered Species Act that are likely to

become endangered within the foreseeable future throughout all

or a significant portion of their range.

TGCE Texas Gulf Coast Ecosytem



Undesirable Species A plant or animal species whose introduction does or is likely to

cause economic or environmental harm, or harm to human health.

These species can be native or non-native.

Water Buffalo The use of mechanized farm equipment in combination with land

rolling equipment to improve seed-soil contact, as well as to

pulverize soil aggregates and leave a smooth surface.

Wildlife-Dependent Recreation A use of a refuge involving hunting, fishing, wildlife observation,

wildlife photography and environmental education and

interpretation. The National Wildlife Refuge System Improvement Act of 1997 specifies that these are the six priority general public

uses of the system.

Wildland Fire A fire that is caused naturally (lighting strike) or human caused

that is unwanted.



## Appendix B – References and Literature Citations

# Appendix B – References and Literature Citations

- American Bird Conservancy. 2000. Partners in Flight, Conservation of the Land Birds of the United States.
- Brown, S.; C. Hickey; B. Harrington; and R. Gills, eds. 2001. The U.S. Shorebird Conservation Plan, 2<sup>nd</sup> ed. Manomet Center for Conservation Sciences, Manomet, MA.
- Bruno, Nicholas A.; Gregory, Richard W.; Schramm, Harold L., Jr. 1990. Nest sites used by radio-tagged largemouth bass in Orange Lake, Florida. North American Journal of Fisheries Management. 10: 80-84.
- Chabreck, R.H. and R.E. Condrey. 1979. Common Vascular Plants of the Louisiana Marsh. Sea Grant Publication No. LSU-T-79-003. Louisiana State University Center for Wetland Resources, Baton Rouge, LA. 117 pp.
- Chenier Plain Initiative Team. 1990. Chenier Plain Initiative, Texas and Louisiana Gulf Coast Joint Venture, North American Waterfowl Management Plan.
- Couser, D. 2002. Atakapa Indians. Handbook of Texas Online. http://www.tsha.utexas.edu/handbook/online/articles/view/AA/bma48.html .
- Esslinger, C.G. and B.C. Wilson. 2001. North American Waterfowl Management Plan, Gulf Coast Joint Venture: Chenier Plain Initiative. North American Waterfowl Management Plan, Albuquerque, N.M. 28pp + appendix.
- Feldman, L.H. 1998. The Last Days of British Saint Augustine, 1784-1785. A Spanish Census of the English Colony of East Florida
- Gulf Coast Prairie Working Group, Mississippi Alluvial Valley/West Gulf Coastal Plain Working Groups. 2000. U.S. Shorebird Conservation Plan, Lower Mississippi/Western Gulf Coast Shorebird Planning Region.
- Hebert, T. 2003. "The First Acadians in New Acadia, 1764-1784." History of the Cajuns: Cajuns in the 18<sup>th</sup> Century. <a href="http://www.acadian-cajun.com/hiscaj2b.htm">http://www.acadian-cajun.com/hiscaj2b.htm</a>. Acadian-Cajun Genealogy and History.
- Kushlan, J.A.; M.J. Steinkamp; K.C. Parsons; J. Capp; M.A. Cruz; M. Coulter; I.
  Davidson; L. Dickson; N. Edelson; R. Elliot; R.M. Erwin; S. Hatch; S. Kress; R.
  Milko; S. Miller; K. Mills; R. Paul; R. Phillips; J.E. Saliva; B. Sydeman; J. Trapp; J.
  Wheeler; and K. Wohl. 2002. Waterbird Conservation for the Americas: The
  North American Waterbird Conservation Plan, Version I. Waterbird Conservation for the Americas, Washington, D.C.



## Appendix B – References and Literature Citations

- Louisiana Coastal Wetlands Conservation and Restoration Task Force and the Wetlands
  Conservation and Restoration Authority. 1998. Coast 2050: Toward a Sustainable
  Coastal Louisiana. Louisiana Department of Natural Resources. Baton Rouge, LA. 161p.
- Martin, Alex C.; Erickson, Ray C.; Steenis, John H. 1957. Improving duck marshes by weed control. Circular 19 (Revised). Washington, DC: U.S. Department of the Interior, Bureau of Sport Fisheries and Wildlife. 60 pp.
- North American Waterfowl Management Plan. 1991. Louisiana Waterfowl Action Plan, A Strategy for Implementing the North American Waterfowl Management Plan in Louisiana.
- Royal Café. No date. The distinction between Cajun and Creole. Accessed on the World Wide Web at http://www.royalcafe.com/cc.html.
- (STATS Indiana, 2004) Indiana Department of Commerce. 2004. USA Counties IN Profile. Accesed at: <a href="http://www.stats.indiana.edu/uspr/a/usprofiles/22/us-over-sub-pr22023.html">http://www.stats.indiana.edu/uspr/a/usprofiles/22/us-over-sub-pr22023.html</a>.
- Swenson, E.M. and R.E. Turner. 1987. Spoil banks: Effects on a coastal marsh on coastal marsh water-level regime. Estuarine, Coastal and Shelf Science 24, 599-609.
- U.S. Army Corps of Engineers. 2004. Louisiana Coastal Area, Louisiana Ecosystem Restoration Study July 2004. Draft Report.
- (USCB, 2004) U.S. Census Bureau. 2004. Louisiana QuickFacts: Cameron Parish. Accessed at: http://guickfacts.census.gov/qfd/states/22/22023.html .
- U.S. Fish and Wildlife Service. 2003. Cameron Prairie Refuge Wildlife and Habitat (Biological Review). Draft Final Report.
- U.S. Fish and Wildlife Service. 2002a. Cameron Prairie National Wildlife Refuge. Biological Review Notebook.
- U.S. Fish and Wildlife Service. 2002b. Cameron Prairie National Wildlife Refuge. Annual Narrative Calendar Year 2002.
- U.S. Fish and Wildlife Service. 2002c. Southwest Louisiana Refuges Complex, Visitor Services Review, June 17-20, 2002.
- U.S. Fish and Wildlife Service. 2001. Cameron Prairie National Wildlife Refuge. Annual Narrative Calendar Year 2001.
- U.S. Fish and Wildlife Service. 2000. Cameron Prairie National Wildlife Refuge. Annual Narrative Calendar Year 2000.
- U.S. Fish and Wildlife Service. 2002b. Annual Narrative.
- U.S. Fish and Wildlife Service. 1998. Cameron Prairie National Wildlife Refuge. Brochure. February.



## Appendix B – References and Literature Citations

- U.S. Fish and Wildlife Service. 1998. Expanding the Vision, 1998 Update, North American Waterfowl Management Plan.
- U.S. Fish and Wildlife Service. 1993. Refuges 2003, Draft Environmental Impact Statement, A Plan for the Future of the National Wildlife Refuge System.
- U.S. Fish and Wildlife Service. No Date. Bayou Cocodrie Draft Comprehensive Conservation Plan and Environmental Assessment.
- U.S. NABCI Committee. 2000. The North American Bird Conservation Initiative in the United States: A Vision of American Bird Conservation.
- Vogl, Richard J. 1973. Effects of fire on the plants and animals of a Florida wetland.

  American Midland Naturalist. 89: 334-347.
- Wang, J.D. 1987. Hurricane effects on surface Gulf Stream currents. Ocean Engr14(3): 165-180.
- Wilson, B.C. and C.G. Esslinger. 2002. North American Waterfowl Management Plan, Gulf Coast Joint Venture: Texas Mid-Coast Initiative. North American Waterfowl management Plan, Albuquerque, NM. 28pp + appendix.



This comprehensive conservation plan and environmental assessment has been prepared in compliance with the National Environmental Policy Act of 1969 (NEPA). NEPA requires Federal agencies to consider all environmental factors related to their proposed actions. The Environmental Assessment discloses and explains both favorable and unfavorable consequences of a particular action that is being contemplated by a Federal agency. This includes effects on the natural, economic, social, and cultural resources of the area.

The service will comply with the following laws and regulations prior to, during, and following implementation of the CCP.

#### National Wildlife Refuge System Authorities:

Emergency Wetlands Resources Act (1986): The purpose of the Act is "To promote the conservation of migratory waterfowl and to offset or prevent the serious loss of wetlands by the acquisition of wetlands and other essential habitat, and for other purposes."

Emergency Wetland Resources Act of 1986: This Act authorized the purchase of wetlands from Land and Water Conservation Fund moneys, removing a prior prohibition on such acquisitions. The Act also requires the Secretary of the Interior to establish a National Wetlands Priority Conservation Plan, requires the states to include wetlands in their Comprehensive Outdoor Recreation Plans, and transfers to the Migratory Bird Conservation Fund an amount equal to import duties on arms and ammunition.

Endangered Species Act of 1973 (16 U.S.C. 1531-1544, 87 Stat. 884), as amended: Public Law 93-205, approved December 28,1973, repealed the Endangered Species Conservation Act of December 5,1969 (P.L. 91-135, 83 Stat. 275). The 1969 act amended the Endangered Species Preservation Act of October 15,1966 (P.L. 89669, 80 Stat. 926): The 1973 Endangered Species Act provided for the conservation of ecosystems upon which threatened and endangered species of fish, wildlife, and plants depend, both through federal action and by encouraging the establishment of state programs. The Act authorizes the determination and listing of species as threatened and endangered; prohibits unauthorized taking, possession, sale, and transport of endangered species; provides authority to acquire land for the conservation of listed species, using land and water conservation funds; authorizes establishment of cooperative agreements and grants-in-aid to states that establish and maintain active and adequate programs for threatened and endangered wildlife and plants; authorizes the assessment of civil and criminal penalties for violating the Act or regulations; and authorizes the payment of rewards to anyone furnishing information leading to arrest and conviction of anyone violating the Act and any regulation issued thereunder.

Endangered Species Act (1973): Requires all federal agencies to carry out programs for the conservation of threatened and endangered species.

Executive Order 12996, Management and General Public Use of the National Wildlife Refuge System (1996): Defines the mission, purpose, and priority public uses of the National Wildlife Refuge System. It also presents four principles to guide management of the system



Fish and Wildlife Act (1956): Established a comprehensive national fish and wildlife policy and broadened the authority for acquisition and development of refuges.

Fish and Wildlife Coordination Act (1958): Allows the Fish and Wildlife Service to enter into agreement with private landowners for wildlife management purposes.

Fish and Wildlife Improvement Act of 1978: This act was passed to improve the administration of fish and wildlife programs and amends several earlier laws, including the Refuge Recreation Act, the National Wildlife Refuge System Administration Act, and the Fish and Wildlife Act of 1956. It authorizes the Secretary of the Interior to accept gifts and bequests of real and personal property on behalf of the United States. It also authorizes the use of volunteers on Service projects and appropriations to carry out volunteer programs.

Land and Water Conservation Fund Act of 1948: This act provides funding through receipts from the sale of surplus federal land, appropriations from oil and gas receipts from the outer continental shelf, and other sources of land acquisition under several authorities. Appropriations from the fund may be used for matching grants to states for outdoor recreation projects and for land acquisition by various federal agencies, including the Fish and Wildlife Service.

Migratory Bird Hunting and Conservation Stamp Act (16 U.S.C. 718-718j, 48 Stat. 452), as amended: The "Duck Stamp Act," of March 16,1934, requires each waterfowl hunter, 16 years of age or older, to possess a valid federal hunting stamp. Receipts from the sale of the stamp are deposited in a special Treasury account known as the Migratory Bird Conservation Fund and are not subject to appropriations.

Migratory Bird Treaty Act (1918): Designates the protection of migratory birds as a federal responsibility. This Act enables the setting of seasons, and other regulations including the closing of areas, federal or non-federal, to the hunting of migratory birds.

Migratory Bird Conservation Act (1929): Establishes procedures for acquisition by purchase, rental, or gift of areas approved by the Migratory Bird Conservation Commission.

Migratory Bird Hunting and Conservation Stamp Act (1934): Authorized the opening of part of a refuge to waterfowl hunting.

National Wildlife Refuge System Administration Act of 1966 as amended by the National Wildlife Refuge System Improvement Act of 1997, 16 U.S.C. 668dd-668ee. (Refuge Administration Act): Defines the National Wildlife Refuge System and authorizes the Secretary of the Interior to permit any use of a refuge provided such use is compatible with the major purposes for which the refuge was established. The Refuge Improvement Act clearly defines a unifying mission for the refuge system; establishes the legitimacy and appropriateness of the six priority public uses (hunting, fishing, wildlife observation, wildlife photography and environmental education and interpretation); establishes a formal process for determining compatibility; established the responsibilities of the Secretary of the Interior for managing and protecting the System; and requires a Comprehensive Conservation Plan for each refuge by the year 2012. This Act amended portions of the Refuge Recreation Act and National Wildlife Refuge System Administration Act of 1966.



National Wildlife Refuge System Improvement Act of 1997: Public Law 105-57, amended the National Wildlife Refuge System Act of 1966 (16 U.S.C. 668dd-ee): Provided quidance for management and public use of the refuge system. The Act mandates that the refuge system be consistently directed and managed as a national system of lands and waters devoted to wildlife conservation and management. The Act establishes priorities for recreational uses of the refuge system. Six wildlife-dependent uses are specifically named in the Act: hunting, fishing, wildlife observation, wildlife photography, and environmental education and interpretation. These activities are to be promoted on the refuge system, while all non-wildlife-dependent uses are subject to compatibility determinations. A compatible use is one which, in the sound professional judgment of the Refuge Manager, will not materially interfere with, or detract from, fulfillment of the National Wildlife Refuge System Mission or refuge purpose(s). As stated in the Act, "The mission of the system is to administer a national network of lands and waters for the conservation, management, and where appropriate, restoration of the fish, wildlife, and plant resources and their habitats within the United States for the benefit of present and future generations of Americans." The Act also requires development of a Comprehensive Conservation Plan for each refuge and that management be consistent with the plan. When writing a plan for expanded or new refuges, and when making management decisions, the Act requires effective coordination with other federal agencies, state fish and wildlife or conservation agencies, and refuge neighbors. A refuge must also provide opportunities for public involvement when making a compatibility determination.

North American Wetlands Conservation Act (103 Stat. 1968; 16 U.S.C. 44O1~4412) Public Law 101-233, enacted December 13, 1989: Provides funding and administrative direction for implementation of the North American Waterfowl Management Plan and the Tripartite Agreement on Wetlands between Canada, the United States and Mexico. The Act converts the Pittman-Robertson account into a trust fund, with the interest available without appropriation through the year 2006, to carry out the programs authorized by the Act, along with an authorization for annual appropriation of \$15 million plus an amount equal to the fines and forfeitures collected under the Migratory Bird Treaty Act. Available funds may be expended, upon approval of the Migratory Bird Conservation Commission, for payment of not to exceed 50 percent of the United States' share of the cost of wetlands conservation projects in Canada, Mexico, or the United States (or 100 percent of the cost of projects on federal lands). At least 50 percent and no more than 70 percent of the funds received are to go to Canada and Mexico each year.

Refuge Recreation Act of 1952: This Act authorizes the Secretary of the Interior to administer refuges, hatcheries, and other conservation areas for recreational use, when such uses do not interfere with the area's primary purposes. It authorizes construction and maintenance of recreational facilities and the acquisition of land for incidental fish and wildlife oriented recreational development or protection of natural resources. It also authorizes the charging of fees for public uses.

Refuge Recreation Act (1962): Allows the use of refuges for recreation when such uses are compatible with the refuge's primary purposes and when sufficient funds are available to manage the use Land and Water Conservation Fund Act (1965): Uses the receipts from the sale of surplus federal land, outer continental shelf oil and gas sales, and other sources for land acquisition under several authorities.



Refuge Revenue Sharing Act (16 U.S.C. 715s) Section 401 of the Act of June 15,1935, (49 Stat. 383): Provided for payments to counties in lieu of taxes, using revenues derived from the sale of products from refuges. Public Law 88-523, approved August 30,1964, (78 Stat. 701) made major revisions by requiring that all revenues received from refuge products, such as animals, timber and minerals, or from leases or other privileges, be deposited in a special Treasury account and net receipts distributed to counties for public schools and roads. Public Law 93-509, approved December 3, 1974, (88 Stat. 1603) required that moneys remaining in the fund after payments be transferred to the Migratory Bird Conservation Fund for land acquisition under provisions of the Migratory Bird Conservation Act. Public Law 95-469, approved October 17, 1978, (92 Stat. 1319) expanded the revenue sharing system to include National Fish Hatcheries and Service research stations. It also included in the Refuge Revenue Sharing Fund receipts from the sale of salmonid carcasses. Payments to counties were established as follows: on acquired land, the greatest amount calculated on the basis of 75 cents per acre, threefourths of one percent of the appraised value, or 25 percent of the net receipts produced from the land; and on land withdrawn from the public domain, 25 percent of net receipts and basic payments under Public Law 94-565 (31 U.S.C. 1601-1607, 90 Stat. 2662). This amendment also authorized appropriations to make up any difference between the amount in the fund and the amount scheduled for payment in any year. The stipulation that payments be used for schools and roads was removed, but counties were required to pass payments along to other units of local government within the county which suffer losses in revenues due to the establishment of Service areas.

Wilderness Act of 1954: Public Law 88-577, approved September 3,1964, directed the Secretary of the Interior, within 10 years, to review every roadless area of 5,000 or more acres and every roadless island (regardless of size) within National Wildlife Refuge and National Park Systems for inclusion in the National Wilderness Preservation System.

#### **Historic Preservation Mandates:**

Antiquities Act (1906): Authorizes the scientific investigation of antiquities on federal land and provides penalties for unauthorized removal of objects taken or collected without a permit.

Antiquities Act (16 USC 431 - 433)—The Act of June 8, 1906, (34 Stat. 225): Authorizes the President of the United States to designate as National Monuments objects or areas of historic or scientific interests on lands owned or controlled by the United States. The Act required that a permit be obtained for examination of ruins, excavation of archaeological sites and the gathering of objects of antiquity on lands under the jurisdiction of the Secretaries of Interior, Agriculture, and Army, and provided penalties for violations.

Archaeological and Historic Preservation Act (16 U.S.C. 469-469c)— Public Law 86-523, approved June 27, 1960, (74 Stat. 220), and amended by Public Law 93-291, approved May 24, 1974, (88 Stat. 174): Directed federal agencies to notify the Secretary of the Interior whenever a federal, federally assisted, or licensed or permitted project may cause loss or destruction of significant scientific, prehistoric or archaeological data. The Act authorized use of appropriated, donated, or transferred funds for the recovery, protection and preservation of such data.



Archaeological Resources Protection Act (16 U.S.C. 470aa - 47011): Public Law 96-95, approved October 31, 1979, (93 Stat. 721) largely supplanted the resource protection provisions of the Antiquities Act for archaeological items. This Act established detailed requirements for issuance of permits for any excavation for or removal of archaeological resources from Federal and Indian lands. It also established civil and criminal penalties for the unauthorized excavation, removal, or damage of any such resources; for any trafficking in such resources removed from Federal and Indian lands in violation of any provision of federal law; and for interstate and foreign commerce in such resources acquired, transported or received in violation of any state or local law.

Executive Order 13007, Indian Sacred Sites (1996): Directs federal land management agencies to accommodate access to and ceremonial use of Indian sacred sites by Indian religious practitioners, avoid adversely affecting the physical integrity of such sacred sites, and where appropriate, maintain the confidentiality of sacred sites.

Historic Sites, Buildings and Antiquities Act (16 U.S.C. 461-462, 464467): The Act of August 21,1935, (49 Stat. 666) popularly known as the Historic Sites Act, as amended by Public Law 89-249, approved October 9,1965, (79 Stat. 971), declared it a national policy to preserve historic sites and objects of national significance, including those located on refuges. It provided procedures for designation, acquisition, administration and protection of such sites. Among other things, National Historic and Natural Landmarks are designated under authority of this Act. As of January, 1989, thirty-one national wildlife refuges contained such sites.

National Historic Preservation Act of 1966 (16 U.S.C. 470-470b, 470c-470n)—Public Law 89-665, approved October 15,1966, (80 Stat. 915) and repeatedly amended: Provided for preservation of significant historical features (buildings, objects and sites) through a grant-in-aid program to the states. It established a National Register of Historic Places and a program of matching grants under the existing National Trust for Historic Preservation (16 U.S.C. 468468d).

The Act established an Advisory Council on Historic Preservation, which was made a permanent independent agency in Public Law 94422, approved September 28,1976 (90 Stat. 1319). That Act also created the Historic Preservation Fund. Federal agencies are directed to take into account the effects of their actions on items or sites listed in, or eligible for listing in, the National Register of Historic Places. As of January 1989, ninety-one such sites on national wildlife refuges are listed in this Register.

Public Law 100-588, approved November 3, 1988, (102 Stat. 2983): Lowered the threshold value of artifacts triggering the felony provisions of the Act from \$5,000 to \$500, made attempting to commit an action prohibited by the Act a violation, and required the land managing agencies to establish public awareness programs regarding the value of archaeological resources to the nation.

#### National Environmental Policy Act of 1969:

National Environmental Policy Act of 1959 (P.L. 91-190,42 U.S.C. 4321-4347, January 1, 1970, 83 Stat. 852) as amended by Public Law 94-52, July 3, 1975, 89 Stat. 258, and Public Law 94-83, August 9,1975, 89 Stat. 424). Title I of the 1969 National Environmental Policy Act: Requires that all federal agencies prepare detailed environmental impact statements for "every recommendation or report on proposals for



legislation and other major federal actions significantly affecting the quality of the human environment." The 1969 statute stipulated the factors to be considered in environmental impact statements, and required that federal agencies employ an interdisciplinary approach in related decision-making and develop means to ensure that unquantified environmental values are given appropriate consideration, along with economic and technical considerations. Title II of this statute requires annual reports on environmental quality from the President to the Congress, and established a Council on Environmental Quality in the Executive Office of the President with specific duties and functions.

#### **Other Relevant Legal Mandates:**

American Conservation and Youth Service Corps: A federal grant program established under Subtitle C of the law, the Corps offers an opportunity for young adults between the ages of 16-25, or in the case of summer programs, 15-21, to engage in approved human and natural resources projects which benefit the public or are carried out on Federal or Indian lands. To be eligible for assistance, natural resource programs must focus on improvement of wildlife habitat and recreational areas, fish culture, fishery assistance, erosion, wetlands protection, pollution control and similar projects. A stipend of not more than 100 percent of the poverty level will be paid to participants. A Commission established to administer the Youth Service Corps will make grants to States, the Secretaries of Agriculture and Interior and the Director of ACTION to carry out these responsibilities.

Americans With Disabilities Act (1992): Prohibits discrimination in public accommodations and services.

Architectural Barriers Act (1968): Requires federally owned, leased, or funded buildings and facilities to be accessible to persons with disabilities.

Clean Water Act (1977): Requires consultation with the U.S. Army Corps of Engineers for major wetland modifications.

Environmental Education Act of 1990(20 USC 5501-5510; 104 Stat. 3325): Public Law 101-619, signed November 16, 1990: Established the Office of Environmental Education within the Environmental Protection Agency to develop and administer a federal environmental education program. Responsibilities of the Office include developing and supporting programs to improve understanding of the natural and developed environment, and the relationships between humans and their environment; supporting the dissemination of educational materials; developing and supporting training programs and environmental education seminars; managing a federal grant program; and administering an environmental internship and fellowship program. The Office is required to develop and support environmental programs in consultation with other federal natural resource management agencies, including the Fish and Wildlife Service.

Executive Order 11988, Flood plain Management: The purpose of this Executive Order, signed May 24, 1977, is to prevent federal agencies from contributing to the "adverse impacts associated with occupancy and modification of floodplains" and the "direct or indirect support of flood plain development." In the course of fulfilling their respective authorities, federal agencies "shall take action to reduce the risk of flood loss, to minimize the impact of floods on human safety, health and welfare, and to restore and preserve the natural and beneficial values served by flood plains."



Federal Noxious Weed Act (1990): Requires the use of integrated management systems to control or contain undesirable plant species; and an interdisciplinary approach with the cooperation of other federal and state agencies.

National and Community Service Act of 1960 (42 U.S.C. 12401:104 Stat. 3127), Public Law 101-610, signed November 16, 1990: Authorizes several programs to engage citizens of the United States in full or part-time projects designed to combat illiteracy and poverty, provide job skills, enhance educational skills, and fulfill environmental needs. Several provisions are of particular interest to the Fish and Wildlife Service.

Rehabilitation Act (1973): Requires that programmatic and physical accessibility be made available in any facility funded by the Federal Government, ensuring that anyone can participate in any program.







## Appendix D – Biota

Species previously identified as occurring on Cameron Prairie National Wildlife Refuge are listed below:

Common Name Scientific Name

**BIRDS** 

Loons

Common Loon Gavia immer

**Grebes** 

Pied-billed GrebePodilymbus podicepsHorned GrebePodiceps auritusEared GrebePodiceps nigricollis

Pelicans and their Allies

American White Pelican

Double-crested Cormorant

Neotropic Cormorant

Anhinga

Magnificent Frigatebird

Pelecanus erythrorhynchos
Phalacrocorax auritus
Phalacrocorax brasilianus
Anhinga anhinga
Fregata magnificens

Herons, Egrets, and Allies

American Bittern Botaurus lentiginosus Least Bittern Ixobrychus exilis Great Blue Heron Ardea herodias Great Egret Ardea alba Snowy Egret Egretta thula Little Blue Heron Egretta caerulea Tricolored Heron Egretta tricolor Egretta rufescens Reddish Egret Cattle Egret Bubulcus ibis Green Heron Butorides virescens

Black-crowned Night-Heron

Yellow-crowned Night-Heron

Nycticorax violacea

Ibis, Spoonbill, and Stork

Glossy Ibis

White Ibis

White-faced Ibis

Roseate Spoonbill

Wood Stork

Sandhill Crane

Plegadis falcinellus

Eudocimus albus

Plegadis chihi

Platalea ajaia

Mycteria americana

Grus canadensis

Waterfowl

Fulvous Whistling-Duck

Black-bellied Whistling Duck

Greater White-fronted Goose

Snow Goose

Ross's Goose

Canada Goose

Dendrocygna bicolor

Dendrocygna autumnalis

Anser albifrons

Chen caerulescens

Chen rossii

Branta canadensis





Wood Duck

Green-winged Teal American Black Duck

Mottled Duck

Mallard

Northern Pintail Blue-winged Teal Cinnamon Teal

Northern Shoveler

Gadwall

American Wigeon Canvasback

Redhead

Ring-necked Duck

Lesser Scaup

Common Goldeneye

Bufflehead

**Hooded Merganser** Common Merganser

Red-breasted Merganser

Ruddy Duck

Vultures, Hawks, and Allies

Black Vulture **Turkey Vulture** 

Osprey

**Bald Eagle** 

Northern Harrier

Sharp-shinned Hawk

Cooper's Hawk

Red-shouldered Hawk

**Broad-winged Hawk** 

Red-tailed Hawk

American Kestrel

Merlin

Peregrine Falcon

Northern Caracara

Gallinaceous Birds (Quail, Turkey, and Allies)

Northern Bobwhite Quail

Rails, Gallinules, Coots, and Cranes

Yellow Rail

Black Rail

Clapper Rail King Rail

Virginia Rail

Sora

Purple Gallinule

Common Moorhen

American Coot

**Shorebirds** 

Black-bellied Plover

American Golden-Plover

Wilson's Plover

Aix sponsa

Anas crecca

Anas rubripes

Anas fulvigula

Anas platyrhynvchos

Anas acuta

Anas discors

Anas cyanoptera

Anas clypeata

Anas strepera

Anas americana

Avtha valisineria

Aythya americana

Aythya collaris

Aythya affinis

Bucephala clangula

Bucephala albeola

Lophodytes cucullatus Mergus merganser

Mergus serrator

Oxyura jamaicensis

Coragyps atratus

Cathartes aura Pandion haliaetus

Haliaeetus leucocephalus

Circus cyaneus Accipiter striatus

Accipiter cooperii

Buteo lineatus

Buteo platypterus

Buteo jamaicensis

Falco sparverius

Falco columbarius

Falco peregrinus

Caracara cheriway

Colinus virginianus

Coturnicops noveboracensis

Laterallus jamaicensis

Rallus longirostris

Rallus elegans

Rallus limicola

Porzana carolina

Porphyrio martinica

Gallinula chloropus

Fulica americana

Pluvialis squatarola

Pluvialis dominica

Charadrius wilsonia





Semipalmated Plover

Killdeer

Black-necked Stilt American Avocet Greater Yellowlegs Lesser Yellowlegs Solitary Sandpiper

Willet

Spotted Sandpiper Upland Sandpiper

Whimbrel

Long-billed Curlew Marbled Godwit Ruddy Turnstone

Red Knot Sanderling

Semipalmated Sandpiper

Western Sandpiper Least Sandpiper

White-rumped Sandpiper

**Pectoral Sandpiper** 

Dunlin

Stilt Sandpiper

Short-billed Dowitcher Long-billed Dowitcher Buff-breasted Sandpiper

Common Snipe American Woodcock

Laughing Gull
Franklin's Gull
Bonaparte's Gull
Ring-billed Gull
Herring Gull
Gull-billed Tern
Caspian Tern
Royal Tern
Common Tern
Forster's Tern
Least Tern
Black Tern
Black Skimmer

**Pigeons and Doves** 

Mourning Dove White-winged Dove

**Cuckoos** 

Black-billed Cuckoo Yellow-billed Cuckoo

Groove-billed Ani

**Owls** 

Barn Owl Eastern Screech Owl Great Horned Owl Burrowing Owl Charadrius semipalmatus Charadrius vociferus Himantopus mexicanus Recurvirostra americana

Tringa melanoleuca Tringa flavipes Tringa solitaria

Catoptrophorus semipalmatus

Actitis macularia Bartramia longicauda Numenius phaeopus Numenius americanus

Limosa fedoa
Arenaria interpres
Calidris canutus
Calidris alba
Calidris mauri
Calidris minutilla
Calidris fuscicollis
Calidris melanotos
Calidris alpina
Calidris himantopus
Limnodromus griseus
Limnodromus scolopaceus

Tryngites subruficollis
Gallinago gallinago
Scolopax minor
Larus atricilla
Larus pipixcan
Larus Philadelphia
Larus delawarensis
Larus argentatus
Sterna nilotica
Sterna caspia
Sterna maxima
Sterna hirundo
Sterna forsteri
Sterna antillarum
Childonias niger

Zenaida macroura Zenaida asiatica

Rynchops niger

Coccyzus erythropthalmus Coccyzus americanus Crotophaga sulcirostris

Tyto alba

Megascops asio Bubo virginianus Athene cunicularia



## Appendix D - Biota

Short-eared Owl Asio flammeus

**Nightjars** 

Common NighthawkChordeiles minorChuck-will's widowCaprimulgus carolinensisWhip-poor-willCaprimulgus vociferous

**Swifts and Hummingbirds** 

Chimney Swift Chaetura pelagica
Ruby-throated Hummingbird Archilochus colubris

**Kingfishers** 

Belted Kingfisher Megaceryle alcyon

Woodpeckers

Red-headed Woodpecker
Yellow-bellied Sapsucker
Downy Woodpecker
Northern Flicker
Red-bellied Woodpecker
Hairy Woodpecker

Melanerpes erythrocephalus
Sphyrapicus varius
Picoides pubescens
Colaptes auratus
Melanerpes carolinus
Picoides villosus

**Flycatchers** 

Olive-sided Flycatcher Contopus cooperi Eastern Wood-Pewee Contopus virens Empidonax flaviventris Yellow-bellied Flycatcher Acadian Flycatcher Empidonax virescens Eastern Phoebe Sayornis phoebe Vermilion Flycatcher Pyrocephalus rubinus Great Crested Flycatcher Myiarchus crinitus Western Kingbird Tyrannus verticalis Eastern Kingbird Tyrannus tyrannus Scissor-tailed Flycatcher Tyrannus forficatus

**Martins and Swallows** 

Purple Martin Progne subis
Tree Swallow Iridoproche bicolor
Northern Rough-winged Swallow Stelgidopteryx serripennis
Cliff Swallow Petrochelidon pyrrhonota
Bank Swallow Riparia riparia
Barn Swallow Hirundo rustica

**Jays and Crows** 

Blue Jay Cyanocitta cristata Fish Crow Coruus ossifragus

**Nuthatchers** 

Red-breasted Nuthatch Sitta Canadensis

Creepers

Brown Creeper Certhia ameicana

Wrens

Carolina Wren Thryothorus Iudovicianus Winter Wren Troglodytes troglodytes





Sedge Wren Marsh Wren House Wren Carolina Chickadee Cistothorus platensis Cistothorus palustris Troglodytes aedon Poecile carolinensis

**Kinglets and Gnatcatchers** 

Golden-crowned Kinglet Ruby-crowned Kinglet Blue-gray Gnatcatcher Regulus satrapa Regulus calendula Polioptila caerulea

Bluebirds, Thrushes and Robins

Eastern Bluebird Veery Gray-cheeked Thrush Swainson's Thrush Hermit Thrush Wood Thrush American Robin Sialia sialis
Catharus fuscescens
Catharus minimus
Catharus ustulatus
Catharus guttatus
Hylocichla mustelina
Turdus migratorius

**Thrashers** 

Gray Catbird Brown Thrasher Northern Mockingbird Dumetella carolinensis Toxostoma rufum Mimus polyglottos

**Pitpits** 

American Pitpit

Anthus rubescens

**Waxwings** 

Cedar Waxwing

Bombycilla cedrorum

Starling

European Starling

Sturnus vulgaris

Shrike

Loggerhead Shrike

Lanius Iudovicianus

Vireos

White-eyed Vireo Blue-headed Vireo Yellow-throated Vireo Warbling Vireo Red-eyed Vireo Philadelphia Vireo Vireo griseus Vireo solitarius Vireo flavifrons Vireo gilvus Vireo olivaceus Vireo philadelphicus

Warblers

Blue-winged Warbler
Golden-winged Warbler
Tennessee Warbler
Orange-crowned Warbler
Nashville Warbler
Yellow Warbler
Chestnut-sided Warbler
Magnolia Warbler
Cape May Warbler
Black-throated Blue Warbler

Vermivora pinus
Vermivora chrysoptera
Vermivora peregrine
Vermivora celata
Vermivora ruficapilla
Dendroica petechia
Dendroica pensylvanica
Dendroica magnolia
Dendroica tigrina
Dendroica caerulescens





Yellow-rumped Warbler
Black-throated Green Warbler
Blackburnian Warbler
Yellow-throated Warbler
Prairie Warbler
Palm Warbler
Bay-breasted Warbler
Blackpole Warbler
Cerulean Warbler
Black-and-white Warbler
American Redstart
Prothonotary Warbler
Worm-eating Warbler
Ovenbird

Northern Waterthrush
Louisiana Waterthrush
Kentucky Warbler
Mourning Warbler
Hooded Warbler
Canada Warbler
Yellow-breasted Chat
Northern Parula
Common Yellowthroat
Wilson's Warbler

#### **Tanagers**

Summer Tanager Scarlet Tanager Western Tanager

#### **New World Finches**

Northern Cardinal Rose-breasted Grosbeak Blue Grosbeak Indigo Bunting Painted Bunting Dickcissel

#### **Sparrows**

Eastern Towhee

Field Sparrow
Vesper Sparrow
Lark Sparrow
Savannah Sparrow
LeConte's Sparrow
Nelson's Sharp-tailed Sparrow
Fox Sparrow
Song Sparrow
Lincoln's Sparrow
Swamp Sparrow
White-throated Sparrow
White-crowned Sparrow
Dark-eyed Junco
Chipping Sparrow

Dendroica coronata Dendroica virens Dendroica fusca Dendroica dominica Dendroica discolor Dendroica palmarum Dendroica castanea Dendroica striata Dendroica cerulea Mniotilta varia Setophaga ruticilla Protonotaria citrea Helmitheros vermivorus Seiurus aurocapilla Seiurus noveboracensis Seiurus motacilla Oporornis formosus Oporonis philadelphia Wilsonia citrina Wilsonia canadensis Icteria virens Parula americana Geothlypos trichas

Piranga rubra Piranga olivacea Piranga ludoviciana

Wilsonia pusilla

Cardinalis cardinalis Pheucticus ludovicianus Passerina caerulea Passerina cyanea Passerina ciris Spiza americana

Pipilo erythrophthalmus
Spizella pusilla
Pooecetes gramineus
Chondestes grammacus
Passerculus sandwichensis
Ammodramus leconteii
Ammodramus nelsoni
Passerella iliaca
Melospiza melodia
Melospiza lincolnii
Melospiza Georgiana
Zonotrichia albicollis
Zonatrichia leucophrys
Junco hyemalis
Spizella passerine





Blackbirds, Grackles, Cowbirds and Orioles

Red-winged Blackbird Agelais phoeniceus
Eastern Meadowlark Sturnella magna
Western Meadowlark Sturnella neglecta

Yellow-headed Blackbird Xanthocephalus xanthocephalus

Rusty Blackbird Euphagus carolinus
Boat-tailed Grackle Quiscalus major
Common Grackle Quiscalus quiscula
Brown-headed Cowbird Molothrus ater
Orchard Oriole Icterus spurious

Orchard Oriole

Altamira Oriole

Bobolink

Icterus spurious

Icterus galulris

Dolichonyx oryzivorus

Great-tailed Grackle Quiscalus mexicanus

**Old World Finches** 

Purple Finch Carpodacus purpureus

American Goldfinch Carduelis tristis

Weaver Finches

House Sparrow Passer domesticus

**MAMMALS** 

**Marsupials** 

Virginia Opossum Didelphis marsupialis

**Edentates** 

Nine-banded armadillo Dasypus novemcinctus

Insectivores

Least Shrew Cryptotis parva

**Bats** 

Red Bat Lasiurus borealis
Seminole Bat Lasiurus seminolus
Yellow Bat Lasiurus ega

**Carnivores** 

Coyote Canis latrans

Gray Fox Urocyon cinereoargenteus

Red FoxVulpes vulpesRaccoonProcyon lotorMinkMustela visonStriped SkunkMephitis mephitisRiver OtterLutra canadensis

Bobcat Lynx rufus

**Ungulates** 

White-tailed Deer Odocoileus virginianus

Rodents

Marsh Rice Rat Orysomys palustris

Fulvous Harvest Mouse Reithrodontomys fulvescens

Hispid Cotton Rat Sigmodon hispidus
Muskrat Ondatra zibethicus



## Appendix D – Biota

House Mouse Black Rat Norway Rat Nutria Fox Squirrel Mus musculus Rattus rattus Rattus norvegicus Myocastor coypus Sciurus niger

Lagomorphs

Swamp Rabbit Eastern Cottontail

Sylvilagus aquaticus Sylvilagus floridanus

**REPTILES AND AMPHIBIANS** 

**Alligator** 

American Alligator

Alligator mississippiensis

Lizards

Green Anole Broadhead Skink Ground Skink Five-lined Skink Slender Glass Lizard Anolis carolinensis Eumeces laticeps Scinella lateralis Eumeces fasciatus Ophisaurus attenuatus

**Turtles** 

Snapping Turtle
Alligator Snapping Turtle
Mississippi Mud Turtle
Common Slider
Spiny Softshell Turtle
Chicken Turtle
Eastern Box Turtle
Stinkpot Turtle

Chelydra serpentina
Macroclemys temminckii
Kinosternon subrubrum hippocrepis
Trachemys scripta
Apalone spinifera
Deirochelys reticularia
Terrapene carolina carolina
Sternotherus odoratus

**Snakes** 

Southern Water Snake Mississippi Green Water Snake Diamondback Water Snake Brown Snake Western Ribbon Snake Glossy Crayfish Snake Eastern Hognose Snake Mud Snake

Racer Rat Snake Common Kingsnake Southern Copperhead Cottonmouth Pigmy Rattlesnake

Yellow-bellied Water Snake Rough Green Snake Graham's Crayfish Snake Storeria dekayi
Thamnophis proximus proximus
Regina rigida
Heterodon platirhinos
Farancia abacura
Coluber constrictor
Drymobius elaphe
Lampropeltis getulus
Agkinstodon contortrix contortrix
Agkinstodon piscivorus

Nerodia fasciata

Nerodia cyclopion

Nerodia rhombifer

Sistrurus miliarius Nerodia erythrogaster flavigaster

Opheodrys aestivus Regina grahamii

Salamanders

Three-toed Amphiuma

Frogs and Toads
Gulf Coast Toad

Amphiuma tridactylum

Bufo valliceps valliceps



## Appendix D - Biota

Northern Cricket Frog Green Treefrog

Eastern Narrow-mouthed Toad

Bullfrog Pig Frog

Southern Leopard Frog Squirrel Tree Frog

Woodhouse Toad

Acris crepitans crepitans

Hyla cinera

Gastrophryne carolinensis

Rana catesbeiana Rana grylio Rana utricularia Hyla squirella

Bufo woodhousii woodhousii

#### CRUSTACEA

Crustaceans

White River Crayfish
Red Swamp Crayfish

Procambarus acutus Procambarus clarkii

**Isopods and Amphipods** 

Wood-boring Isopod

Rock Louse Smooth-backed Fish Louse Wharf Roach

Beach Flea Marsh Hopper Limnoria tripunctata Ligia exotica

Sphaerona quadridentatum

Cymothous spp. Ligia spp. Orchestia grillus Talorchestia spp.

**FISH** 

Gars

Spotted Gar
Longnose Gar
Lepisosteus oculatus
Lepisosteus osseus
Lepisosteus spatula

**Bowfins** 

Bowfin Amia calva

**Herrings** 

Gizzard Shad Dorosoma cepedianum
Threadfin Shad Dorosoma petenense

Lizardfishes

Inshore Lizardfish Synodus foetens

**Carps** 

Common Carp Cyprinus carpio

Golden Shiner Notemigonus crysoleucas

**Suckers** 

Bigmouth Buffalo Ictiobus cyprinellus

**Freshwater Catfishes** 

Blue Catfish Ictalurus furcatus
Black Bullhead Ictalurus melas
Yellow Bullhead Ictalurus natalis
Channel Catfish Ictalurus punctatus





**Sunfishes** 

Banded Pygmy Sunfish

Warmouth Bluegill

Redear Sunfish

**Bantam Sunfish** 

Green Sunfish

Largemouth Bass

White Crappie

Black Crappie

**Drums** 

Freshwater Drum

Spot

**Mullets** 

Striped Mullet

White Mullet

**PLANTS** 

Alligator Weed

American Lotus

**Baccharis** Baldcypress

Banana Water Lily

**Barnyard Grass** 

Black Needlerush

**Black Willow** 

Beggar'sTick Bird's Eve Bush

Blue Water Lily

Brazilian Vervain

**Brownseed Paspalum** 

Bulltongue

Bushy Bluestem

Buttonbush

California Bulrush

Cattail

Chinese Tallow

Chocolate Weed

Coastal Water-Hyssop

Coffeeweed

Common Bladderwort

Common Salvinia

Coontail

Curly-leaf Dock

Duckweed

Dog Fennel

**Dwarf Spikerush** 

Eurasian Watermilfoil

Fall Panicum

False Garlic

Fanwort

Flatsedges

Floating Water Primrose

Elassoma zonatum Lepomis aulosus

Lepomis macrochirus

Lepomis punctatus Lepomis symmetricus

Lepomis cyanellus

Micropterus salmoides

Pomoxis annularis Pomoxis nigromaculatus

Aplodinotus grunniens Leiostomus xanthurus

Muqil cephalus Mugil curema

Alternanthera philoxeroides

Nelumbo lutea

Baccharis halimifolia

Taxodium distichum

Nymphaea mexicana Echinochloa crusgalli

Juncus roemerianus

Salix nigra

Bidens laevis Ochna serrrulata

Nymphaea elegans

Verbena brasiliensis

Paspalum plicatulum

Sagittaria lancifolia

Andropogon glomeratus

Cephalanthus occidentalis

Schoenoplectus californicus

Typa spp

Sapium sebiferum

Melochia corchorifolia Bacopa monnieri

Sesbania macrocarpa

Utricularia macrorhiza

Salvinia minima

Ceratophyllum demersum

Rumex crispus

Lemna minor

Eupatorium capillifolium

Eleocharis parvula

Myriophyllum spicatum

Panicum dichotomiflorum

Nothoscordum bivalve

Cabomba caroliniana

Cyperus spp.

Ludwigia peploides





Four Corner Grass

Frogbit
Frogfruit
Gamma Grass
Giant Cutgrass
Giant Ragweed
Grasslike Fimbry
Hackberry

Horned Beakrush

Hydrilla Iris

Jungle Rice Macartney Rose Maidencane Marsh Elder

Marshhay Cordgrass

Mosquito-Fern Muskgrass Parrot Feather Pennywort Phragmites Pickerelweed Rattlebox Red Rice

Sago Pondweed Saltmarsh Mallow

Saltmarsh Morning Glory

Sawgrass

Seashore Paspalum

Smartweed
Softstem Bullrush
Southern Naiad
Southern Swamp Lily

Spadderdock Spikerushes Sprangletop

Squarestem Spikerush

Sumpweed Thalia

Thin-leaf Pondweed Three-cornered Grass

Toothache Tree Vasey Grass Walter's Millet Water Hyacinth Water Lettuce Water Pepper Water Shield Wax-Myrtle

White-topped Sedge White Water Lily Wigeongrass Eleocharis quadrangulata

Limnobium spongia Phyla nodiflora

Tripsacum dactyloides Zizaniopsis miliacea Ambrosia trifida Fimbristylis miliacea Celtis laevigata

Rhynchospora corniculata

Hydrilla verticillata Iris virginica Echinochloa colona Rosa bracteata Panicum hemitomon Iva frutescens Spartina patens Azolla caroliniana

Chara spp.

Myriophyllum aquaticum

Hydrocotyle spp Phragmites communis Pontederia cordata Sesbania drummondii

Oryza sativa

Stuckenia pectinatus Kosteletzkya virginica Ipomoea sagittata Cladium jamaicense Paspalum vaginatum Polygonum spp.

Schoenoplectus tabernaemontani

Najas quadalupensis Crinum americanum Nuphar luteum Eleocharis spp.

Leptochloa fascicularis Eleocharis quadrangulata

Iva annua Thalia dealbata Potamogeton pusillus Scirpus olneyi

Zanthoxylum clava-herculis

Paspalum urvillei Echinochloa walteri Eichornia crassipes Pistia stratiotes

Polygonum hydropiperoides

Brasenia schreberi Morella cerifera Rhynchospora colorata Nymphaea odorata Ruppia maritima





### Appendix E - Scoping

A series of scoping meetings were held to obtain input from the general public. Meetings were held in various communities in Cameron Parish in 2002 as follows: October 1, Carlyss; October 8, Grand Lake; October 10, Cameron; October 16, Hackberry; and October 17, Johnson Bayou.

Approximately 25 people in total attended these meetings. On January 16, and February 4, 2003, public open house meetings were held in Lake Charles with a total of 33 people attending. Comment forms were placed in the Refuge Visitor Center and invitations to comment or provide input were issued at various special events. Various issues emerged from these meetings and were considered during the preparation of the plan.

News releases were sent to local media to inform the public about opportunities to comment and are shown below. Meetings scheduled for October 4, 5, and 6, 2002, were cancelled by notifying the media by telephone due to local communities evacuating during the landfall of Hurricane Lily. Meetings were rescheduled (see News Release #2). A worksheet, comment form, and brochure were also available and are shown below.



**News Release # 1** 9/23/02

## Southwest Louisiana Refuge Complex Hosts Open House Public Invited to Help Develop Management Plan

The U.S. Fish and Wildlife Service will hold six public open house sessions for the Southwest Louisiana Refuge Complex in early October to gather input to help prepare a new comprehensive conservation management plan (CCP). The Refuge Complex is comprised of Sabine and Cameron Prairie National Wildlife Refuges which are two of more than 500 refuges nationwide within the National Wildlife Refuge System. The System is dedicated entirely to the conservation of wildlife and their habitats.

The public is invited to the open houses to be held at various locations: October 1, Carlyss Lions Club; October 3, Community Center, Hackberry; October 4, Community Center, Johnson Bayou; October 5, Civic Center, Lake Charles; October 8, Fireman Center, Grand Lake; and October 9, Police Jury Annex, Cameron. Hours for all meetings with the exception of Lake Charles will be from 1:00 - 8:00 pm; Lake Charles's meeting will be from 9:00 am - 4:00 pm. (See Table at end of article). Those attending may come at any time during the open house to view maps and other displays, consider refuge purpose and mission statements, visit one-on-one with Service representatives, and give their personal suggestions for future management of the refuge. The input received will be used to evaluate the refuge's effectiveness toward meeting its obligations to the public and the Nation's natural resources, and to plan for future refuge programs and operations. Comments may also be made at the two Refuge Visitor Centers, by email, fax, or through the mail. According to Project Leader Chris Pease, "we need the public's input and the best way to use it is to receive it in writing."

The Service is updating management plans for all lands in the National Wildlife Refuge System. The planning effort is part of the Fish and Wildlife Improvement Act of 1997 which requires national wildlife refuges to reassess their capabilities to protect fish, wildlife, and plant resources and their habitats while also providing compatible wildlife-dependent public uses. The Refuge Complex is in the initial stages of preparing its comprehensive conservation plan that will guide refuge activities and operations for the next 15 years. The new plan will likely include most of the current refuge programs, but unlike previous plans, there will be extensive effort to obtain ideas and concerns from the public, refuge users, neighbors, and partner agencies. Other opportunities for open house meetings for Lacassine NWR and the other two refuges will be announced at a later date.

Sabine National Wildlife Refuge in Cameron Parish was established in 1937 by Executive Order for the protection of wintering waterfowl. The Refuge protects vast areas of coastal marshland which help support significant wildlife and fisheries resources. These resources are important to SW Louisiana - both biologically and economically. Cameron Prairie National Wildlife Refuge, also located in Cameron Parish, was established to provide for nesting, migrating, and wintering birds and their critical habitat. It was the first refuge established under the North American Waterfowl Management Plan in 1988 with funding provided by the sale of Duck Stamps. The refuge's marshes annually attract a diverse array of migratory birds and other wildlife. After the open house meetings, a draft plan will be written and presented to the public.





During the CCP process, a planning team will develop goals, objectives, and strategies to define management actions. The team will develop a reasonable range of alternatives to determine a proposed management action. All alternatives will be reviewed to assess the environmental effects of each one. During the public's review, comments may be made regarding the Service's preferred alternative. After considering comments, the Service will amend the plan if necessary and then will prepare and adopt a final plan.

For further information regarding the meetings, contact Natural Resource Planner Judy McClendon at Southwest Louisiana Refuges Complex, 1428 State Highway 27, Bell City, LA 70630. Phone: 337-598-2216, Fax: 337-598-2492, or email judy mcclendon@fws.gov

The U.S. Fish and Wildlife Service is the principal Federal agency responsible for conserving, protecting, and enhancing fish, wildlife and plants and their habitats for the continuing benefit of the American people. The Service manages the 93-million-acre National Wildlife Refuge System comprised of more than 500 national wildlife refuges, thousands of small wetlands, and other special management areas. It also operates 66 national fish hatcheries, 64 fish and wildlife management assistance offices and 78 ecological services field stations.

U.S. Fish and Wildlife Service Public Scoping Meetings Schedule (For information the day of meetings, call 337-526-3667)

#### Thursday, October 3

Hackberry Community Center 986 Main Street Hackberry 1:00 pm to 8:00 pm

### Friday, October 4

Recreation Center Hwy 82 Johnson Bayou 1:00 pm to 8:00 pm

#### Saturday, October 5

Civic Center 900 Lakeshore Drive Lake Charles 9:00 am - 4:00 pm

### Tuesday, October 8

Fireman Center 957A Hwy 384 Grand Lake 1:00 pm - 8:00 pm

#### Thursday, October 10

Police Jury Annex 110 Smith Circle Cameron 1:00 pm - 8:00 pm



## U.S. Fish and Wildlife Service Southwest Louisiana Refuges

Contact Information

Project Leader Sabine NWR 3000 Holly Beach Highway

Hackberry LA 70645 Phone: 337-762-3816 Fax: 337-762-3780

email: chris\_pease@fws.gov

Project Leader

Lacassine National Wildlife Refuge

209 Nature Road Lake Arthur LA 70549 Phone: 337-774-5923 Fax: 337-774-9913

email: bryan\_winton@fws.gov

Refuge Manager Cameron Prairie NWR 1428 State Highway 27 Bell City, LA 70630 Phone: 337-598-2216 FAX: 337-598-2492

email: glenn\_harris@fws.gov

Natural Resource Planner

Southwest Louisiana Refuges Complex

1428 State Highway 27 Bell City, LA 70630 Phone: 337-598-2216 Fax: 337-598-2492

email: judy\_mcclendon@fws.gov

#### **News Release #2**

Electronically mailed to all media on October 7, 2002.

Due to all the Hurricane Hoopla, we would like to remind the public about their opportunities to make comments/suggestions regarding their local National Wildlife Refuges at this week's open house meetings. Thank You for your assistance.

### NEWS RELEASE SW LA REFUGE COMPLEX

Cameron Prairie NWR 1428 Hwy. 27 Bell City LA 70630

Phone: 337-598-2216

Fax: 337-598-2492

Sabine NWR 3000 Holly Beach Hwy Hackberry LA 70645 Phone: 337-762-3816

Fax: 337-762-3780

For Immediate Release 10/07/2002

Contact: Diane Borden-Billiot, 337-762-3816

## Southwest Louisiana Refuge Complex Open House Reminder Public Invited to Help Develop Management Plan

The U.S. Fish and Wildlife Service will be holding two public open house sessions for the Southwest Louisiana Refuge Complex this week to gather input to help prepare a new comprehensive conservation management plan (CCP). The Refuge Complex is comprised of Sabine and Cameron Prairie National Wildlife Refuges which are two of more than 500 refuges nationwide within the National Wildlife Refuge System. The System is dedicated entirely to the conservation of wildlife and their habitats.



The public is invited to the open houses to be held: October 8, Fireman Center, Grand Lake; and October 9, Police Jury Annex, Cameron. Hours for the meetings will be from 1:00 - 8:00 pm. Those attending may come at any time during the open house to view maps and other displays, consider refuge purpose and mission statements, visit one-on-one with Service representatives, and give their personal suggestions for future management of the refuge. The input received will be used to evaluate the refuge's effectiveness toward meeting its obligations to the public and the Nation's natural resources, and to plan for future refuge programs and operations. Comments may also be made at the two Refuge Visitor Centers, by email, fax, or through the mail. According to Project Leader Chris Pease, "we need the public's input and the best way to use it is to receive it in writing."

The Service is updating management plans for all lands in the National Wildlife Refuge System. The planning effort is part of the Fish and Wildlife Improvement Act of 1997 which requires national wildlife refuges to reassess their capabilities to protect fish, wildlife, and plant resources and their habitats while also providing compatible wildlife-dependent public uses. The Refuge Complex is in the initial stages of preparing its comprehensive conservation plan that will guide refuge activities and operations for the next 15 years. The new plan will likely include most of the current refuge programs, but unlike previous plans, there will be extensive effort to obtain ideas and concerns from the public, refuge users, neighbors, and partner agencies. Open house meeting opportunities for Lacassine NWR in Lake Arthur, LA will be announced at a later date.

Sabine National Wildlife Refuge in Cameron Parish was established in 1937 by Executive Order for the protection of wintering waterfowl. The Refuge protects vast areas of coastal marshland which help support significant wildlife and fisheries resources. These resources are important to SW Louisiana - both biologically and economically. Cameron Prairie National Wildlife Refuge, also located in Cameron Parish, was established to provide for nesting, migrating, and wintering birds and their critical habitat. It was the first refuge established under the North American Waterfowl Management Plan in 1988 with funding provided by the sale of Duck Stamps. The refuge's marshes annually attract a diverse array of migratory birds and other wildlife.

After the open house meetings, a draft plan will be written and presented to the public. During the CCP process, a planning team will develop goals, objectives, and strategies to define management actions. The team will develop a reasonable range of alternatives to determine a proposed management action. All alternatives will be reviewed to assess the environmental effects of each one. During the public's review, comments may be made regarding the Service's preferred alternative. After considering comments, the Service will amend the plan if necessary and then will prepare and adopt a final plan.

For further information regarding the meetings, contact Natural Resource Planner Judy McClendon at Southwest Louisiana Refuges Complex, 1428 State Highway 27, Bell City, LA 70630. Phone: 337-598-2216, Fax: 337-598-2492, or email judy mcclendon@fws.gov

The U.S. Fish and Wildlife Service is the principal Federal agency responsible for conserving, protecting, and enhancing fish, wildlife and plants and their habitats for the continuing benefit of the American people. The Service manages the 93-million-acre National Wildlife Refuge System comprised of more than 500 national wildlife refuges, thousands of small wetlands, and other special management areas. It also operates 66





national fish hatcheries, 64 fish and wildlife management assistance offices and 78 ecological services field stations.

#### News Release #3

Issued to media via e-mail on January 7, 2003

National Wildlife Refuges in southwest Louisiana managed by the U.S. Fish and Wildlife Service are participating in a Comprehensive Conservation Plan (CCP) process and invites the public to participate. The CCP is developed with partners such as state wildlife agencies, elected officials, non-governmental conservation agencies, and interested public.

Refuges in Cameron Parish undergoing the process include Sabine, Cameron Prairie, and Lacassine National Wildlife Refuges. These Refuges are three of more than 535 nationwide within the National Wildlife Refuge System which is dedicated entirely to the conservation of wildlife and their habitats.

One of the first steps in the CCP process is to solicit public input regarding management of the refuges. An open house meeting will be held on January 16, 2003, at the Best Suites Inn, 401 Lakeshore Drive, in Lake Charles to give people an opportunity to discuss or comment on management issues. The public may drop by anytime between 2:00 pm and 7:00 pm to view displays, pick up information, or talk with Refuge personnel. Formal presentations will be given at 2:30, 4:30, and 6:30 p.m. A question and answer session will follow each formal presentation.

In 1997, Congress passed the National Wildlife Refuge System Improvement Act which set the stage for ensuring that wildlife refuges continue to be managed for the benefit of both wildlife and the American people. The Act articulates a clear conservation mission for fish, wildlife, and plant conservation and also mandates CCP's be prepared for every national wildlife refuge.

The plans will specify management direction for the refuges for the next 15 years while ensuring that each refuge's uses are compatible with its mission and purpose for being established. The CCP process will encourage greater involvement by partners and neighbors in wildlife refuge management decision-making and public use programs. Anyone who is interested in the future of the Refuges is invited to participate.

For further information on the meeting, please call Natural Resource Planner Judy McClendon at 337-598-2216 or 337-526-3667.





#### Public Scoping Meetings:

Thursday, October 3 Tuesday, October 8

Center 986 Main Street Hackberry 1:00 pm to 8:00 pm

Hackberry Community Fireman Center 957A Hwy 384 Grand Lake 1:00 pm - 8:00 pm

Friday, October 4

Thurs., October 10 Police Jury Annex 110 Smith Circle Cameron

Recreation Center Hwy 82 Johnson Bayou 1:00 pm to 8:00 pm 1:00 pm - 8:00 pm

Saturday, October 5 Civic Center

900 Lakeshore Drive Lake Charles 9:00 am - 4:00 pm

For information the day of meetings, call 337-526-3667.

#### Sabine National Wildlife Refuge

Sabine National Wildlife Refuge, in Cameron Parish was established in 1937 for the protection of wintering waterfowl. The Refuge protects vast areas of coastal marshland which help support significant wildlife and fisheries resources. These resources are important to SW Louisiana - both biologically and economically.

Executive Order 7764, dated Dec. 6, 1937, states the Executive Order //64, dated Dec. 6, 193/, states the official purpose of the refuge is, "... as a refuge and breeding ground for migratory birds and other wildlife." A secondary purpose of the refuge is "... for use as an inviolate sanctuary, or for any other management purpose, for migratory birds. 16 U.S.C. 715d - Migratory Bird Conservation Act.

Sabine is the largest Service refuge in Louisiana with 124,511 acres; 84,667 acres of grassland/herbaceous marsh and 39,844 acres of open water.

Sabine is managed with goals, objectives, and strategies designed to restore habitat, manage water levels, conduct surveys, censuses, investigations, and studies. Some tools used to accomplish goals and objectives include prescribed burning, mowing, haying, and grazing.

Public use opportunities include fishing, crabbing, shrimping, hunting, nature trails, environmental education, and wildlife observation and

#### Cameron Prairie National Wildlife Refuge

Cameron Prairie National Wildlife Refuge is located approximately 25 miles southeast of Lake Charles, in Cameron Parish. It was established to provide for nesting, migrating, and wintering birds and their critical habitat. It was the first refuge established under the North American Waterfowl Management Plan. The Refuge was purchased on December 29, 1988 with \$5.1 million dollars provided by the Migratory Bird Stamp Act (Duck Stamp Fund).

The primary purpose for establishment of this refuge was "... for use as an inviolate sanctuary, or for any other management purpose, for migratory birds" (16 U.S.C., 715d. Migratory Bird Conservation Act).

The refuge contains 9,621 acres that include fresh marsh, coastal prairie, and old rice fields (currently moist soil units). It provides excellent habitat for migratory waterfowl, shorebirds, and neotropical migrants, as well as habitat for local species such as white-tailed deer, small game, furbearers, American alligators, and other wildlife species.

Cameron Prairie National Wildlife Refuge is managed to provide natural foods for wintering waterfowl and other water birds. This is done by using moist soil management techniques to grow natural plants and by constructing levees and water control structures to provide water for wildfowl usage.

The refuge lends itself to high quality public use activities such as wildlife observation, bird watching, and photography. Additional recreational activities on the refuge include an archery white-tailed deer hunt, waterfowl youth-only hunt, rabbit hunt, snipe hunt, dove hunt, fresh water fishing, and an auto tour route

U.S. Fish and Wildlife Service

Southwest Louisiana **Refuges Complex** 

Comprehensive **Conservation Planning** 





### Appendix E - Scoping

#### Who are we:

The Southwest Louisiana Refuges Complex is comprised of Sabine and Cameron Prairie National Wildlife Refuges, both managed by the U.S. Fish and Wildlife Service. These Refuges are two of more than 535 nationwide within the National Wildlife Refuge System which is dedicated entirely to the conservation of wildlife and their habitats.

#### What are we doing:

The Complex is beginning a planning process which will result in a <u>Comprehensive Conservation Plan</u> (CCP) to specify management direction for the refuges for the next 15 years

The plan must ensure that each refuge's uses are compatible with its mission and purpose for being established. It will encourage greater involvement by partners and neighbors in wildlife refuge management decision-making and public use programs.

Refuges are managed based on biology with the

theme that wildlife and their habitats come first. Wildlifedependent public uses are allowed if compatible with the purpose of the Refuge. If conflict occurs, it shall be resolved so that management still protects the original purpose of the Refuge.

Refuge System Mission:
"To administer a national network of lands and waters for the conservation, management, and where appropriate, restoration of the fish, wildlife, and plant resources and their habitats within the United States for the benefit of present and future generations of Americans."

Under the CCP process we will consider how the refuges contribute to the overall Refuge System mission and still accomplish the original purpose for refuge establishment.

#### Why are we doing this:

In 1997, Congress passed the National Wildlife Refuge System Improvement Act which set the stage for ensuring that wildlife refuges continue to be managed for the benefit of both wildlife and the American people.

Two important components of the Act which articulates a clear conservation mission for fish, wildlife, and plant conservation are:

- Designated priority wildlifedependent public uses as hunting and fishing; wildlife observation and photography; and interpretation and environmental education when they are compatible with the refuge's purpose and the mission of the System
- 2) Mandated comprehensive conservation plans (CCP) for every national wildlife refuge which are for a 15-year period and must be completed by 2012.

#### How will we conduct the process:

During the CCP process, a planning team will develop goals, objectives, and strategies to define management actions. The team will develop a reasonable range of alternatives to determine a proposed management action. All alternatives will be reviewed to assess the environmental effects of each one.

One of the first steps in the process is to solicit public input regarding management of the refuges. After notifying the public about opportunities to comment, we will hold scoping meetings to receive the comments. We will discuss and scope issues with participants. Scoping is defined as a process to determine

what the significant issues will be during the planning process.

#### Who will help us:

The CCP is developed with our partners such as state wildlife agencies, elected officials, non-governmental conservation agencies, and the general public.

After the scoping meetings, a draft plan will be written and presented to the public. During the public's review, comments may be made regarding the Service's preferred alternative. After considering comments, the Service will amend the plan if necessary and then will prepare and adopt a final plan.

Remember, we need your input and the best way to use it is to receive it in writing.

#### How to Get Involved:

For further information, contact the following:

Project Leader Sabine NWR 3000 Holly Beach Highway Hackberry LA 70645 Phone: 337-762-3816 Fax: 337-762-3780 chris\_pease@fws.gov

Refuge Manager Cameron Prairie NWR 1428 Highway 27 Bell City, LA 70630 Phone: 337-598-2216 FAX: 337-598-2492 email: glenn\_harris@fws.gov

Natural Resource Planner Southwest Louisiana Refuges Complex 1428 Highway 27 Bell City, LA 70630 Phone: 337-598-2216 Fax: 337-598-2492

email: judy\_mcclendon@fws.gov



# Comment Sheet Comprehensive Conservation Planning Cameron Prairie, Sabine, & Lacassine National Wildlife Refuges

Please use the space below to comment on the proposal, then complete the name and address form and turn it in at the Open House or mail to: Natural Resource Planner, U.S. Fish and Wildlife Service, 1428 Hwy 27, Bell City, LA 70630.

#### PLEASE PRINT

Dear Planner:		
egarding comprehensive cons	servation planning for Camero	on Parish Refuges, (indicate which
efuge you are commenting o	n)	
·		
(Con	tinue on additional pages if	necessary)
(00.	Trigge	
Nama		
Name:Address:		
		Zip:
Telephone:	DATE:	PLEASE PRINT





## **Southwest Louisiana Refuge Complex** Planning Issues Worksheet Sabine National Wildlife Refuge Cameron Prairie National Wildlife Refuge and East Cove Unit



Activity		What would you like us to do? (Level of opportunities provided)			On which Refuge(s)?  Cameron		
I. PUBLIC USE ACTIVITIES Environmental Education (School Students)	Increase	Keep the same	<u>Decrease</u>	Eliminate	Sabine NWR	Prairie NWR	Cove
Environmental Education (School Teachers)							
Environmental Education (Facilities)							
Wildlife Interpretation (Formal Programs)				0			
Wildlife Interpretation (Printed Material)		-			-		
Wildlife Interpretation (Facilities)							
Wildlife Interpretation (Interpretive Signs)	<u>Carolina de la carolina de la carol</u>		·				
Wildlife Photography Opportunities							
Wildlife Observation Opportunities							
Fishing		-				*	
Crabbing		·		-			
Castnetting (Shrimping)		<i>i</i>				_	
Waterfowl Hunting (Teal)			<u> </u>				
Waterfowl Hunting (Regular)							
Waterfowl Hunting (Youth Hunt)	-						
Dove Hunting	the same of the sa	-					
Snipe Hunting							
Rabbit Hunting							
Archery Deer Hunting	-	-					
Vehicle Parking Lots							



## Appendix E – Scoping

	Increase Keep the same	Decrease Eliminate	Sabine <u>NWR</u>	Cameron Prairie NWR	East Cove
Launching Access	WWW.Accidentalases and accidentalases to			<u> </u>	-
Boating Opportunities (canoe, etc)	William Community and Community and Community of the Comm				***************************************
Signs (Directional, Informational)					
Planting, Seeding for Facility Aesthetics			Water Profession and American		
Other	-				
Other					
			Sabine	Cameron Prairie	East
II. LAW ENFORCEMENT ACTIVITIES	Increase Keep the same	Decrease Eliminate	NWR	NWR	Cove
Visitor Protection				***************************************	OPPLICATION CONTROL CONTROL
Wildlife Protection				<del></del>	
Trespass Violations					
Littering Violations					
Other Violations ·					-
Other				-	
			Sabine	Cameron Prairie	East
III. OPERATION AND MAINTENANCE	Increase Keep the same	Decrease Eliminate	<u>N WR</u>	NWR	Cove
Canal Maintenance					-
Facilities Maintenance (Buildings, Signs)					
Trail Maintenance (mowing, )					:
Water Control Structures, Pump Stations					
Boundary Posting					
Other					



## Appendix E – Scoping

IV. HABITAT MANAGEMENT ACTIVITIES	Increase	Keep the same	Decrease	Eliminate	Sabine <u>NWR</u>	Cameron Prairie NWR	East Cove
Water Management (Operation of Control Structures)	Enter-portable (contract)						
Prescribed Burning							
Mechanical Vegetation Management (Mowing, Discing)							
Chemical Vegetation Management							
Erosion Control (Vegetative Planting)						***	
Habitat Restoration (Terraces, Dredge Spoil)	***************************************	-				-	
Wildlife Management							
Insect and Disease Management		_					
Exotic and Invasive Species Eradication (nutria, tallow trees)					-		
Other	- 10						
IV. WILDLIFE SURVEYS AND MANAGEMEN		Keep the same	Decrease	Eliminate	Sabine NWR	Cameron Prairie NWR	East Cove
Waterfowl Survey and Management							
Shorebird Survey and Management							
Land Bird Survey and Management							
Amphibian Survey and Management					<b>Q</b>		
Alligator Management	-					-	
Fish Survey and Management	Name of the last o						
Estuarine Species Survey and Management		-					
Other	Octobro de la constitución de la	-				-	
Other							



## Appendix E – Scoping

Comments:	
	2
,	
Respondent Information [Optional- this informal Information Act (FOIA) requests information ab	ation will be subject to public disclosure if a Freedom of
Name:	
Street Address:	
City, State, Zip Code:	
Phone: Fax:	E-mail:
Organization or Agency:	
Title:	
Add me to your mailing list, signed:	
(In order to add your name to our mailing list, v	we must have written permission)
If you wish to send this worksheet by mail, sen	id to:
Refuge Planner Sabine NWR 3000 Holly Beach Hwy Hackberry LA 70645	
or	
Refuge Planner Cameron Prairie 1428 Highway 27 Bell City LA 70630	





### **Appendix F– Compatibility Determinations**

#### Introduction

The following compatibility determinations describe various uses that are outlined in the Preferred Alternative for Cameron Prairie National Wildlife Refuge:

#### **Refuge Uses**

The following Compatibility Determinations apply to

- 1) Recreational Fishing;
- 2) Recreational Hunting;
- 3) Environmental Education and Interpretation;
- 4) Wildlife Observation and Photography;
- 5) Commercial Alligator Harvest;
- 6) Commercially Guided Wildlife Viewing, Photography, Environmental Education and Interpretation;
- 7) Research and Monitoring;
- 8) Commercial Video and Photography; and
- 9) Adjacent Property Access. A previously approved compatibility determination for Beneficial Use of Dredge Material is located at the end of this section for reference.

#### **Refuge Name**

Cameron Prairie National Wildlife Refuge

#### **Date Established**

December 29, 1988

#### **Establishing and Acquisition Authorities**

Migratory Bird Conservation Act; Migratory Bird Hunting and Conservation Act;

### **Refuge Purpose**

"... for use as an inviolate sanctuary, or for any other management purpose, for migratory birds" (16 U.S.C. 715d (Migratory Bird Conservation Act)).

#### Mission of the National Wildlife Refuge System

The mission of the National Wildlife Refuge System is "...to administer a national network of lands and waters for the conservation, management, and where appropriate, restoration of the fish, wildlife and plant resources and their habitats within the United States for the benefit of present and future generations of Americans."

#### Other Applicable Laws, Regulations, and Policies

Antiquities Act of 1906 Archaelogical Resources Protection Act of 1979



Endangered Species Act of 1973:

Fish and Wildlife Act of 1956;

Fish and Wildlife Service (Refuge) Manual;

Land and Water Conservation Fund of 1965;

Migratory Bird Conservation Act of 1929;

Migratory Bird Hunting and Conservation Stamp Act of 1934;

Migratory Bird Treaty Act of 1918

National Historic Preservation Act of 1966, as amended

National Wildlife Refuge Administratoion Act of 1966;

National Environmental Policy Act of 1969:

Native American Graves Protection and Repatriation Act of 1990

Refuge Recreation Act of 1962;

Refuge Improvement Act of 1997;

Title 50 Code of Federal Regulations Subchapter C;

Laws and Regulations of the State of Louisiana relating to hunting;

Additional refuge-specific regulations as published.

Compatibility determinations for each use listed were considered separately. Within this plan, the preceding section from "Refuge Uses: through "Other Applicable Laws" are only shown once; however, they are part of each descriptive use and become part of that compatibility determination if approved.

### 1) Recreational Fishing

**Description of Use:** Sport fishing on the Refuge is very limited. Fishing is allowed in the outfall canal (boat access only) March 15 – October 15. Fishing is allowed in the Highway 27 road ditch (a state right-of-way) all year, however, anglers are discouraged from parking on the busy highway shoulder. In support of National Fishing Day, the youth fishing ponds will be open for a youth only fishing day with special harvest restrictions.

**Availability of Resources:** No changes to the Refuge fishing program are required with the implementation of the preferred alternative.

**Anticipated Impacts of Use:** Boat usage in the outfall canal routinely dislodges floating aquatic plants and cuts plant species that creep into the water from the nearby levees. This impact is currently viewed positively because boat traffic prevents clogging of the outfall canal, a major component of the Refuge drainage system.

Fishing is not expected to indirectly, or cumulatively impact Refuge resources negatively. As a consumptive use, fishing would have some minimal and short-term direct impacts on Refuge resources.

**Public Review and Comment:** Methods used to solicit public review and comment included posted notices at refuge headquarters and area locations, copies of the draft comprehensive conservation plan distributed to adjacent landowners, the public, and local, State, and Federal agencies, public meetings, news releases to area newspapers, and local radio announcements.



Determination (check one below):				
Use is Not Compatible				
X Use is Compatible with the Following Stipulations				
<b>Stipulations Necessary to Ensure Compatibility:</b> Fishing will only be allowed March 15 – October 15, the lowest migratory bird usage period, and only during daylight hours. In the outfall canal, fishing from a boat will be the only permissible method. This will ensure that vegetation established on the levees will not be trampled from bank fishing activities. Access to fishing in the Highway 27 roadside ditch will continue to be directed toward two parking areas to eliminate parking on the shoulder of the highway. Mode of access incidental to this use will be allowed by vehicle, bicycle or boat. Current and future levels of fishing pressure are considered to be compatible with the purpose for which the Refuge was established.				
<b>Justification:</b> According to the National Wildlife Refuge System Improvement Act of 1997 fishing is a priority public use activity that should be encouraged and expanded where possible. It is through compatible public uses such as this that the public becomes aware of and provides support for national wildlife refuges.				
NEPA Compliance for Refuge Use Decision: Place an X in appropriate space.				
Categorical Exclusion without Environmental Action Statement				
Categorical Exclusion and Environmental Action Statement				
X Environmental Assessment and Finding of No Significant Impact				
Environmental Impact Statement and Record of Decision				
Mandatory 15-Year Re-Evaluation Date: February 9, 2021				



### 2) Recreational Hunting

**Description of Use:** The Refuge is located in an area between the coastal marshes and inland agricultural areas. It provides excellent habitat for migratory waterfowl, shorebirds, and neotropical migrants, as well as habitat for local species such as white-tailed deer, small game, furbearers, American alligators, and many other wildlife species.

The Comprehensive Conservation Plan calls for the continued hunting of deer, dove, snipe, and a youth waterfowl (ducks, geese, and gallinules) lottery hunt. All hunts fall within the framework of the State's open seasons and follow state regulations. Refuge-specific regulations are reviewed annually and incorporated into the Refuge hunting and fishing brochures. Hunters are required to possess Refuge permits while hunting on the Refuge.

Implementation of the proposed alternative as described in the Comprehensive Conservation Plan would ensure that opportunities for various types of wildlife-dependent recreation such as hunting would continue for future generations.

Waterfowl hunting for ducks, geese, and gallinules is limited to a lottery youth hunt. The lottery drawing from all available applicants occurs in mid-October each year. The Refuge provides hunting blinds on Saturdays and select Wednesdays during the state designated waterfowl season. The blinds are capable of holding 3 hunters (two youth and one adult of 21 years of age or older). All youth must possess proof of completing a state certified hunter safety course. The supervising adult is allowed to hunt on all dates except the state designated youth only day. Following the hunt each group must fill out a self-clearing harvest information form.

The white-tailed deer (*Odocoileus virginianus*) harvest is limited to an archery season only. The Refuge archery season is open annually for all dates in October. The entire Refuge is open to archery hunting with the exception of posted no hunting areas in the interior portion of the Pintail Wildlife Drive and areas around the maintenance and office areas. Bowhunters participating in the Refuge white-tailed deer archery hunt must possess a signed copy of the Refuge hunting permit and proof of completing the International Bowhunters Safety Course. Hunters may harvest deer in accordance with the state regulated season limit.

Dove hunting is currently permitted in Units 14A and 14B. Time and space zoning of this hunt will continue. The Refuge dove hunt is open during September of the first split of the state regulated season. Hunting is not allowed in the posted no hunting areas around the maintenance and office buildings. Hunters must possess a signed copy of the Refuge annual hunting permit. Following each hunt, hunters must fill complete a self-clearing harvest information form. Non-toxic shot is required for all Refuge dove hunts.

Snipe (*Gallinago gallinago*) hunting is also permitted currently in Units 14A and 14B. Time and space zoning of this hunt will continue. The Refuge snipe hunt is permitted during the remaining portion of the State-designated season following the closure of the State waterfowl season. Hunting is not allowed in the posted no hunting areas around the maintenance and office buildings. Hunters must possess a signed copy of the Refuge hunting regulations. Following the hunt, hunters must fill out a self-clearing harvest information form.



All-terrain vehicle (ATV) use is restricted to disabled hunters on designated routes of travel only. Disabled hunters using ATV's on the Refuge must possess proof of a state certified disability.

**Availability of Resources:** There are adequate resources to ensure and administer the use at its current level of participation. However, additional resources may be required for refuge protection and administration as participation grows.

Anticipated Impacts of Use: Some disturbance to wildlife is expected to occur do to hunting within the Refuge. This disturbance is an unavoidable consequence of any public use program. Allowing hunting to occur on the Refuge is carefully planned to limit levels of impact to wildlife and habitat. Hunter access to all hunt areas is limited to walking only, with the exception of all-terrain vehicle use by disabled hunters. Designated vehicle parking areas are used to minimize impacts such as trampling and noise disturbance caused by vehicles. The take of other wildlife species, either illegally or unintentionally, may occur with any consumptive use program, however, the Refuge's hunt brochure summarizes the important regulations related to hunting.

As described by Bookout (1994), the management of wildlife harvest is the art of combining wildlife science and management objectives for the attainment of specific refuge management goals. Harvest management strategies are based on objectives established as part of Refuge hunt plans. The objective-setting process is based on a complete analysis of biological data. Specific state-wide or nation-wide harvest objectives allow the setting of hunting regulations. Results of each hunting season need to be thoroughly evaluated to ensure that the harvest management program remains dynamic and responsive to an evolving management environment.

Harvest management of migratory birds (ducks, doves) is difficult to assess. Migratory bird regulations are established at the Federal level each year following a series of meetings involving both state and Federal biologists. Harvest guidelines are based on population survey data with regulations that are subject to change each year, including bag limits, season lengths, and framework dates (Bookhout 1994). The influence of hunting on waterfowl and goose populations continues to be debated. Schmidt (1993) states, "In general, all studies have demonstrated a high degree of compensation of hunting mortality by other "natural" mortality factors for harvest levels experienced to date". He also reports, "The proportion of waterfowl populations subject to hunting on refuges is very low, thus hunting is not likely to have an adverse impact on the status of any recognized waterfowl population in North America." In support, Burnham et al (1984) found evidence for a highly compensatory mortality process for adult male mallards. But, after examination of over 37,000 goose bands, Rexstad (1992) found no evidence to support compensatory mortality.

Harvest management of upland game and furbearers is considerably different from that of both big game and migratory birds. Regulated hunting is assumed not to significantly impact these populations. Production of large, annual surpluses of young is used to justify lengthy seasons and generous bag limits with little concern for overharvest and minimal chance of population impacts in most areas (Bookhout 1994). Some scientists suggest that user take (<50% of total mortality) of most upland game should be compensatory. Additionally, factors such as immigration from adjacent areas and density-dependent production operate in most upland game populations. Boyce et al. (1999), however, argued that because of environmental variability the true influence of harvest and predation is to reduce population size. Dusek et al.



(1992) found female white-tailed deer females are affected by additive mortality when hunting is the primary factor of death. Ellison (1990) found little evidence of compensatory mortality existing in upland game birds due to lack of control of immigration and doubt about the fate of surplus birds.

No threatened or endangered species are currently on the Refuge. It is anticipated that the current levels and expected future levels of hunting or other wildlife-dependent recreations activities would not directly, indirectly, or cumulatively impact any listed, proposed, or candidate species or designated or proposed critical habitat. Data gathered from future biological surveys regarding the importance or potential importance of the Refuge to threatened or endangered species (or proposed threatened, endangered, or critical habitat), could result in changes to public use activities across time; however, these changes would have no effect on listed species. Madsen (1998), through use of an experimental design, found that geese and ducks redistributed according to the position of hunting-free areas where protected species did not.

As currently proposed, the known and anticipated levels of disturbance of allowing hunting are considered minimal and well within the tolerance level of known wildlife species and populations present in the area. All hunting activities would be conducted within the constraints of sound biological principles and refuge-specific regulations established to restrict illegal or non-conforming activities. Monitoring activities through wildlife inventories and assessments of public use levels and activities would be utilized, and public use programs would be adjusted as needed to limit disturbance. At current and anticipated public use levels, incidental take would be very small. Implementation of an effective law enforcement program and development of site specific Refuge regulations and special conditions would minimize most incidental take problems.

Hunting is not expected to indirectly or cumulatively impact Refuge resources negatively. As a consumptive use, hunting would have some minimal and short-term direct impacts on Refuge resources.

**Public Review and Comment:** Methods used to solicit public review and comment included posted notices at refuge headquarters and area locations, copies of the draft comprehensive conservation plan distributed to adjacent landowners, the public, and local, State, and Federal agencies, public meetings, news releases to area newspapers, and local radio announcements.

### Determination (check one below):

Use is Not CompatibleX Use is Compatible with the Following Stipulations

Stipulations Necessary to Ensure Compatibility: Waterfowl hunting would be limited to a youth lottery hunt only. All youth, up to 2 per blind, must be supervised by an adult 21 years of age or older. Hunters must hunt from designated blinds and blinds will only be located within the moist soil areas of the Refuge. The waterfowl season will follow the framework of the state regulated season but will remain closed for the state's special teal season. Permits would be required and a post hunt information card must be completed following each hunt.



The archery white-tailed deer season would be open for a period that corresponds with a closed state waterfowl season; this corresponds to all dates in October. All stands, blinds, and platforms must be removed from the Refuge on the last day of the season. Parking would only be allowed in designated areas. The interior portion of Pintail Wildlife Drive and the signed no hunting areas around the headquarters and maintenance shop would remain closed for other priority public uses. Hunters under the age of 16 must have an adult over the age of 21 to supervise hunting activities. Permits would be required and a self-clearing harvest information form must be completed following each hunt. Mode of access incidental to this use will be allowed by vehicle, bicycle or boat.

Snipe and dove hunting would be open only during the state regulated season that corresponds with a closed waterfowl season. Hunting would be limited to specific units. Louisiana Department of Wildlife and Fisheries bag limits would apply. Non-toxic shot would be required. Parking would be allowed in designated areas only. Hunters under the age of 17 must have an adult over the age of 21 to supervise hunting activities. Permits would be required and a self-clearing harvest information form must be completed following each hunt.

**Justification:** According to the National Wildlife Refuge System Improvement Act of 1997 hunting is a priority public use activity that should be encouraged and expanded where possible. It is through compatible public uses such as this that the public becomes aware of and provides support for national wildlife refuges.

NEPA	Compliance for Refuge Use Decision: Pla	ce an X in appropriate space.		
	Categorical Exclusion without Environm	ental Action Statement		
	Categorical Exclusion and Environment	al Action Statement		
Х	X Environmental Assessment and Finding of No Significant Impact			
Environmental Impact Statement and Record of Decision				
Manda	atory 15-Year Re-Evaluation Date:	February 9, 2021		



#### Literature Cited:

Bookhout, T.A. 1994. Research and management techniques for wildlife and habitats. Fifth edition. The Wildlife Society, Bethesda, MD 740pp.

Boyce, M.S., A.R.E. Sinclair, and G.C. White. 1999. Seasonal compensation of predation and harvesting. Oikos 87:419-426.

Burnham, K.P., G.C. White, and D.R. Anderson. 1984. Estimating the effect of hunting on annual survival rates of adult mallards. J. Wildl. Manage. 48:350-361.

Dusek, G.L., A.K. Wood, and S.T. Stewart. 1992. Spatial and temporal patters of mortality among female white-tailed deer. J. Wildl. Manage. 56:645-650.

Madsen, J. 1998. Experimental refuges for migratory waterfowl in Danish wetlands. II. Tests of hunting disturbance effects. J. Applied Ecology 35.

Schmidt. P.R. 1993. Memorandum – Information request regarding impacts of hunting on national wildlife refuges. U.S. Department of the Interior, Fish and Wildlife Service, Office of Migratory Bird Management, Washington, D.C. 7pp.



### 3) Environmental Education and Interpretation

**Description of Use:** Due to the elevated amount of group visitation that the Refuge receives each spring, reservations for group visits are required. To apply for a reservation, applications may be downloaded from the internet at http://cameronprairie.fws.gov/educational\_program.html. Groups may have a form sent by mail or email by calling the Refuge Outreach Coordinator. Applications are processed on a first come first serve basis and visits will be confirmed by letter.

The Refuge has a ten minute educational video explaining the Refuge's function and its role in the coastal marsh ecosystem. Currently the Refuge is proposing the creation of several computerized presentations that will allow teachers to select from a list of topics to conduct onsite virtual tours of refuges, wildlife, and habitats.

Kiosks play a key role in Environmental Education and Interpretation at the Refuge. Additional information panels would be placed at all key public use facilities and access areas. In response to visitor's requests, the Refuge would like to create additional informative and useful brochures highlighting the Refuge, species lists, wildlife facts, and habitats.

Staff members participate in local community events by providing displays or setting up booths at local festivals, fairs, and boat shows. Refuge displays highlight the U.S. Fish and Wildlife Service, the National Wildlife Refuge System, the Refuge, and its wildlife and habitats.

**Availability of Resources:** At the current participation level for this use, resources are adequate. However, with implementation of the preferred alternative, use will increase and additional resources will be required.

Anticipated Impacts of Use: The incidental disturbance of wildlife species, either illegally or unintentionally, may occur with any public use program. Environmental education and interpretation may result in some additional wildlife disturbance. Habitat destruction (mostly trampling) by approved or unapproved activity may also occur. Boardwalks, auto-tour routes, kiosks, and observation platforms are designed and placed to minimize disturbance potential. Frequently users of the Pintail Wildlife Drive get out of their vehicle and disturb wildlife. Effective education and law enforcement programs should minimize this disturbance factor.

Environmental education and interpretation are not expected to indirectly, or cumulatively impact Refuge resources negatively even though there may be some minimal and direct short-term disturbance or trampling.

**Public Review and Comment:** Methods used to solicit public review and comment included posted notices at refuge headquarters and area locations, copies of the draft comprehensive conservation plan distributed to adjacent landowners, the public, and local, State, and Federal agencies, public meetings, news releases to area newspapers, and local radio announcements.



Determin	ation (check one below):		
	Use is Not Compatible		
<u>X</u>	Use is Compatible with the Following Stipulations		
Stipulatio	ons Necessary to Ensure Compatibility: N/A		
of 1997 e that shou public us	tion: According to the National Wildlife Refuenvironmental education and interpretation are lid be encouraged and expanded where possies such as this that the public becomes awar wildlife refuges.	e priority public use activities ble. It is through compatible	
NEPA Co	ompliance for Refuge Use Decision: Place an	X in appropriate space.	
	Categorical Exclusion without Environmental	Action Statement	
Categorical Exclusion and Environmental Action Statement			
X Environmental Assessment and Finding of No Significant Impact			
Environmental Impact Statement and Record of Decision			
Mandato	ry 15-Year Re-Evaluation Date:	February 9, 2021	



### 4. Wildlife Observation and Photography

**Description of Use:** Non-consumptive wildlife observation uses such as bird watching, hiking, and nature photography are major public uses at the Refuge. The beauty and uniqueness of the area combined with the seasonal abundance of various bird species draw over 25,000 visitors to the Refuge each year.

It is anticipated that an increase in non-consumptive wildlife-dependent uses would occur over the next few years since the Refuge is a stopping point on the Creole Nature Trail All American Road, which is promoted and advertised through the Southwest Louisiana Convention and Visitors Bureau.

Availability of Resources: The Refuge allows wildlife observation and photography on select areas. Areas include the Pintail Drive, a 3-mile auto-tour route designed to encourage use by wildlife and provide viewing opportunities for auto travelers. Observation platforms and/or boardwalks are provided at the visitor center to enhance public participation and minimize disturbance to wildlife. A spotting scope is provided on the observation platform for visitor use and a photo blind, located near the Pintail Drive, is available for use by pre-arranged reservations. Photography is encouraged during all permitted public use activities.

Given the Refuge's proximity to the Gulf of Mexico, neotropical migrants may spend considerable time using refuge resources following their trans-gulf flight. Following this increase of migratory birds, bird watchers often request additional opportunities to view avian species. They are often permitted to hike into additional accessible areas of the Refuge.

There are adequate resources to ensure compatibility and to administer the use at its current level. However, to provide safe, quality wildlife observation and photography opportunities, additional resources would be needed to improve access, develop wildlife access points, and provide directional/interpretive signs.

**Anticipated Impacts of Use:** Wildlife observation and photography could result in some disturbance to wildlife, especially if visitors exit their vehicle along the Pintail Drive. Some minimal trampling of vegetation may also occur. Boardwalks, auto-tour routes, photo blinds, and observation platforms would be designed and placed to minimize disturbance potential.

Wildlife observation and photography are not expected to indirectly, or cumulatively impact Refuge resources negatively even though there may be some minimal and direct short-term disturbance or trampling. Use of the photo blind is low, regulated, and not expected to cause significant disturbance

**Public Review and Comment:** Methods used to solicit public review and comment included posted notices at refuge headquarters and area locations, copies of the draft comprehensive conservation plan distributed to adjacent landowners, the public, and local, State, and Federal agencies, public meetings, news releases to area newspapers, and local radio announcements.



Determination (check one below):				
Use is Not Compatible				
X Use is Compatible with the Following St	ipulations			
Stipulations Necessary to Ensure Compatibility: and photography would be allowed in designated ar increase in education and law enforcement patrols vactivity. Wildlife observation and photography would negative impacts. If any negative impacts are found reduce or eliminate negative impacts to wildlife. Public observation and photography areas may be closed protection and visitor safety.	eas only by vehicle or bicycle. An would minimize illegal or undesirable be monitored to document any d, corrective action would be taken to blic access to many of the key			
Newly constructed viewing areas would be designed wildlife and all Refuge resources while providing a githeir natural environments.				
Given limited access, wildlife viewing and photograp purpose for which the Refuge was established.	phy is viewed as compatible with the			
Mode of access incidental to this use will be allowed to the public.	by vehicle or bicycle on roads open			
<b>Justification:</b> According to the National Wildlife Rei 1997 wildlife observation and photography are prior encouraged and expanded where possible. It is through that the public becomes aware of and provides	ity public use activities that should be ugh compatible public uses such as			
NEPA Compliance for Refuge Use Decision: Pla	ce an X in appropriate space.			
Categorical Exclusion without Environmental Action Statement				
Categorical Exclusion and Environmental Action Statement				
X Environmental Assessment and Finding	of No Significant Impact			
Environmental Impact Statement and Ro	ecord of Decision			
Mandatory 15-Year Re-Evaluation Date:	February 9, 2021			



### 5) Commercial Alligator Harvest

**Description of Use:** Since the re-establishment of alligator harvests in Louisiana following in 1983, the Refuge has cooperated with the Louisiana Department of Wildlife and Fisheries in the commercial harvest of alligators. The attachment, titled 'Justification for the Commercial Harvest of Alligators', describes alligator ecology and harvest history for this species in southwest Louisiana and on the refuges on the Southwest Louisiana National Wildlife Refuge Complex. The attachment also discusses Refuge objectives and goals as they relate to the management of alligators.

**Availability of Resources:** Adequate Refuge personnel and base operational funds are available to manage alligator harvest activities at present levels.

**Anticipated Impacts of Use:** Commercial harvest of alligators could result in some disturbance to wildlife adjacent to the hunted areas, especially those areas associated with canals. Some minimal trampling of vegetation may also occur near harvest sites. However, it is anticipated that this disturbance would be minimal. Hunt areas are designed and placed to minimize disturbance potential.

Alligator harvests are not expected to indirectly, or cumulatively impact Refuge resources negatively even though there may be some minimal and direct short-term disturbance or trampling.

**Public Review and Comment:** Methods used to solicit public review and comment included posted notices at refuge headquarters and area locations, copies of the draft comprehensive conservation plan distributed to adjacent landowners, the public, and local, State, and Federal agencies, public meetings, news releases to area newspapers, and local radio announcements.

### Determination (check one below):

	Use is Not Compatible
X	Use is Compatible with the Following Stipulations

**Stipulations Necessary to Ensure Compatibility:** Commercial harvest of alligators would be allowed in designated areas only. Activities would be monitored to document any negative impacts to alligator populations and other wildlife. If negative impacts are found, corrective action would be taken to reduce or eliminate these impacts. Access to key hunt areas may be closed during adverse weather conditions for protection of infrastructure (roads, levees, etc.) and hunter safety.

To minimize impacts on Refuge lands and resources, law enforcement patrols, in conjunction with a mandatory check system for biological information, will be routinely conducted in an effort to maximize compliance with policies, rules and regulations. The following stipulations apply to special-use permits issued for commercial harvest of alligators:

Quotas will be assigned yearly. Permittee must take all alligators harvested until his/her quota is filled, beginning with the day after Labor Day and extending continuously for a total of a 10-day period.



- The Refuge Manager has the authority to cancel this permit and/or reduce quotas based on alligator population data and Refuge management objectives. Special conditions and quotas will be issued prior to the season. Violation of any federal, state, or refuge regulation, or special condition will result in immediate cancellation of the permit and all alligators will be seized.
- Permittee will furnish all needed equipment, including licenses and tags, which must be ready prior to the season. Permittee may not use Refuge equipment.
- Permittee will be allowed to use mudboats, go-devils, and motors over 25 horsepower during the hunting season, and while scouting and baiting hooks, unless otherwise authorized. No airboats will be allowed. Any other form of transportation will require prior refuge approval. General access to harvest units will be as defined by the Refuge Manager.
- Each alligator set must be made clearly visible by marking each alligator set pole with orange surveyors' flagging 12 to 15 inches long. Make sure all sets are well flagged to ensure daily checking and removal of sets. Permittee will provide the Refuge with a map of sets when requested by Refuge officials.
- No alcohol possession while on the Refuge.
- Boats operated on the Refuge before sunrise and after sunset must be operated with running lights.
- Permittee must personally hunt the unit each morning, and arrive on the Refuge one hour before sunrise to begin harvesting alligators at official sunrise. The Permittee must check all Refuge lines before hunting in other areas. No nighttime hunting is permitted. Permittee's assistants must have a State helper's license if they shoot. In the event of illness or injury, a designated assistant may hunt the unit for the Permittee with prior approval. If Permittee decides not to hunt, he or she must notify the Refuge Manager no later than one week before the start of the season. When this occurs, an alternate hunter will be given the opportunity to assume the permit for the remainder of permit (3 years maximum). The Permittee will be eligible for subsequent permit drawings under these circumstances.
- Permittee may take alligators by using set pole, line and baited hooks only. Wildlife is not permitted to be used as bait. Firearms (minimum caliber of 22 magnum) may only be used to kill hooked alligators. If shotguns are used, only non-toxic shot will be permitted. All weapons must be unloaded and encased while in Refuge parking areas, boat launches, or in route to and from designated harvest areas. Caution must be used when using firearms because of the presence of fishermen and other individuals on the Refuge during the season. Permittees are responsible for human safety near their sets and are encouraged to ask the Refuge Manager for guidance. No sets will be allowed in areas that jeopardize the health of other Refuge users. Sets placed near areas of public use (i.e., active boat travel ways, roadside canals, and boat launches) need to be placed in such a way so not to jeopardize human safety or alternative sites should be used.
- All hooked alligators will be killed immediately. Each alligator must be tagged immediately after being killed. No high grading will be permitted. If a hooked alligator has been chewed or partially eaten by another alligator, it will be tagged regardless. No cuts will be allowed behind the head or at the base of the tail. Under no circumstances will Permittee transport an untagged alligator.
- Each Permittee is responsible for collecting information on each alligator caught. Data sheets will be provided on which each Permittee must record the State tag number he or she placed on the alligator along with the length, tail girth, sex, the numbers from any metal tags found in the feet of each animal, location of missing scutes, and comments on the general condition of the animal (missing legs,



- scars, missing tails, etc.). Your completed alligator data sheets will be provided daily to the refuge where you are hunting. Each alligator will be identified by its State tag number.
- If Permittee uses all tags and has extra alligators on lines, he or she is responsible for notifying the Refuge Law Enforcement Officer or Refuge Manager. Permittees who still need alligators will be notified by the Refuge Law Enforcement Officer or Refuge Manager and will take other permittee's alligators as instructed. If the quota is filled on a weekend, notification can be on the next business day. Sale manifest must be provided to the Refuge office within three days.
- Permittee will remove all alligator sets and markers within 24 hours of either the close of the season or after their assigned quota is reached, whichever comes first.
- Permittee will remove all personal equipment such as boats, trailers, or other gear from the Refuge within 24 hours of the end of the season or after their assigned quota is reached, whichever comes first. Permittees are allowed to leave a maximum of two boats and/or equipment on the Refuge while harvesting, although the Refuge is not responsible for theft, damage, loss, etc.
- Meat and all other merchantable parts of the alligators will be disposed of according to State regulations.
- Permittee may sell either whole alligators or alligator hides and meat.
- When whole alligators and hides are sold, the Permittee must sell for no less than the minimum market price. Alligator hides must be sold to the highest bidder. Financial irresponsibility is justification for grounds in revoking this permit. Selling below the current market value constitutes a waste of natural resources. Permittee is responsible for all alligators taken and for paying the U.S. Fish and Wildlife Service 40% of the gross value at time of sale. When an alligator(s) and/or its hide(s) are destroyed, ruined, or determined as missing, or no payment is received from the buyer, insufficient checks are issued by the buyers, or any other similar circumstances, the Bill for Collection will be based on 40% of the expected gross sales price per foot during that particular alligator season.

If the Service does not receive payment for any hide(s) and/or alligator(s), the Permittee will be in violation of the Special Use Permit (SUP) and will be subject to civil prosecution as well as termination of the SUP.

Permittee is responsible for carrying a flexible tape measure to ensure all bonus tags are on alligators less than six feet and proper biological measurements are taken. All unused Louisiana sale tags will be turned over to the Refuge.

Given limited access and timing restrictions, commercial harvest of alligators is viewed as compatible with the purpose for which the Refuge was established.

**Justification:** Following the enactment of the Refuge Reform Act of 1997, many refuge operation policies and uses have been reviewed. One such activity currently being reviewed for Southwest Louisiana National Wildlife Refuge Complex, consisting of Cameron Prairie, Lacassine and Sabine National Wildlife Refuges, is the commercial alligator harvest.



Current policies preclude commercial operations on refuges other than for biological reasons. The following report was written to assess biological reasons for continuing the current alligator harvest or identify required changes to the current alligator harvest strategy.

### **Ecology**

Alligators are opportunistic feeders (McIlhenny 1935). McIlhenny (1935) stated that at sometime in an alligator's life it will eat every living thing coming in range of its jaws. Many authors agree that a relationship exists between alligator size and the type of food eaten (Giles and Childs 1949; Valentine et al. 1972; McNease and Joanen 1977; Wolfe et al. 1987). Studies have indicated that alligators less than 1.5 m (4.9') in length feed primarily on crustaceans, fishes, and insects (Giles and Childs 1949; Fogarty and Albury 1968; Valentine et al. 1972; McNease and Joanen 1977; Wolfe et al. 1987; Elsey et al. 1992), while larger alligators eat primarily mammals, fishes, crustaceans and birds (Valentine et al. 1972; McNease and Joanen 1977; Wolfe et al. 1987; Shoop and Ruckdeschel 1990; Borden-Billiot, unpub. data).

McNease and Joanen (1977) reported that alligator diets are mainly determined by availability and vulnerability of the prey species. If these factors are equal for prey species in an area, then selecting the largest food available should maximize feeding efficiency (Wolfe et al. 1987). Nutria (Myocaster coypus) and muskrats (Ondatra zibethica) fulfill theses criteria for much of the alligator's range. Because of the high reproductive rate of both prey species (Perry 1982; Willner 1982), it is unlikely that alligator predation has a long-term effect on their populations (Wolfe et al. 1987). It is likely that substantial numbers of muskrats and nutria are taken in areas where they coexist with alligators (Wolfe et al. 1987).

Food habit studies that considered prey volume rated birds among the major food items for alligators (McIlhenny 1935; Valentine et al. 1972). Birds taken by alligators have been predominantly common resident water birds including: gallinules and rails (Gruiformes) (Borden-Billiot unpub. data), herons, egrets, and bitterns (Ciconiformes), and mottled ducks (*Anas fulvigula*) (Giles and Childs 1949; Valentine et al. 1972, Elsey et al. 2004). The alligator may be the single, most, efficient predator of adult mottled ducks and ducklings (Stutzenbaker 1984, Elsey et al. 2004) and is one of the most common predators of Rallidae species and their nests (Griej 1994; Reid et al. 1994). Migratory waterfowl generally do not arrive on the Complex until cooler temperatures exist. This cooler weather leads to winter dormancy and reduced feeding activity by alligators (Neill 1971, Delany 1986).

Amphibians are rarely reported as alligator foods, but reptiles, especially turtles and snakes are frequently eaten (Wolfe et al. 1987; Gibbons 1990). It has been suggested that prey items which are resistant to digestion such as mammals, birds, and crustaceans may tend to be over- represented while rapidly digested prey species such as amphibians and fish may be under- represented in food studies (Delany and Abercrombie 1986).

Alligators are cannibalistic (Giles and Childs 1949; Valentine et al. 1972; Nichols et al. 1976; Taylor 1980; Delany and Abercrombie 1986; Rootes and Chabreck 1993). The most recent evaluation of cannibalism was conducted on Lacassine NWR, where Rootes and Chabreck (1993) discovered that this behavior is an important population regulating mechanism. It was estimated that cannibalism accounted for 50.2% of total hatchling



mortality and 63.7% of total mortality in alligators 11 months and older (Rootes and Chabreck 1993). Mortality due to cannibalism may be distributed proportionately among all cohorts in the 0.4-2.1 m (1.2-6.9') total length (TL) size classes (Rootes and Chabreck 1993). Males and females were eaten in the same proportions as they occurred in the population (Rootes and Chabreck 1993).

#### **History of Louisiana Alligator Harvest**

Numerous accounts of alligator hunting dating as far back as 1718 can be found in Joanen and McNease, 1987. McIlhenny (1935) estimated that 3 to 3 ½ million alligators were harvested in Louisiana from 1880 to 1933. Sabine NWR harvested about 1,000 alligators per year from 1946 to 1951(SNWR-ANR 1946-1951). The alligator population showed signs of decline during the early 1950's. With the larger alligators becoming difficult to harvest following population declines, tanners established new markets for smaller sized skins.

Exploitation of the alligator continued in Louisiana until 1962 when the State of Louisiana prohibited the taking of alligators. Since Louisiana has made a concentrated effort to scientifically manage this valuable resource. Alligator numbers today are estimated to be near those which existed at the turn of the century (Joanen and McNease, 1987).

After 15 years of research, extensive law enforcement efforts and the enactment of effective State and Federal laws governing the taking, possession and transportation of alligators and their products, Louisiana's first scientifically managed alligator harvest was initiated in 1972 with the purpose of providing a sustainable yield of alligators in to the future. Lacassine National Wildlife Refuge's first alligator harvest since 1951 was held in 1983.

Annual harvest of the alligator is based upon population estimates derived from aerial nest censuses conducted each year. Aerial surveys of the coastal marsh zone have been conducted annually since 1970. Coastal alligator habitat is subdivided into three major subdivisions according to origin: the Chenier Plain, Sub-Delta and Active Delta Zones. Each subdivision is further divided based on vegetation and salinities. Over the years approximately 4% of the annual population estimate has been allotted for harvest.

The overall alligator population increased dramatically (10.1% annually) in the Chenier Plain (southwestern Louisiana) zone between 1970 and 1983. Alligator densities of the Chenier Plain were estimated at 1 alligator per 5.4 acres (Joanen and McNease, 1987). Privately-owned property, 90% of which was hunted, showed an increase of 11.0%, whereas refuges and wildlife management areas, where only limited hunting occurred, had an increase of 9.7% over the same fourteen-year period (Joanen and McNease, 1987).

There were 100,712 alligators harvested throughout Louisiana between 1972 and 1983. Harvest strategies are geared to harvest primarily males and immature animals of both sexes. Telemetry studies (Joanen and McNease 1970, 1972; McNease and Joanen 1974) suggest that a September hunt, restricted to daytime hunting and open water areas will result in a harvest that protects reproductive female alligators.

#### **Refuge Alligator Harvest Goals**

The goal of the Refuge alligator harvest is to maintain a viable alligator population while limiting the alligators' influence on other species and/or user groups on the Refuge.



Actual alligator population goals have not been formally established at any of the refuges within the Complex. According to the Sabine NWR Master Plan (1963) and the Sabine NWR Hunt Plan (1980) the recommended population range for the Refuge was 5,000 - 7,000 alligators. When the plans were written there were an estimated 9,000 alligators on the Refuge. Current population estimates for Sabine NWR range from 22,000-39,775. Alligator populations statewide and on the refuges have increased dramatically over the past 40 years. It is apparent that alligator population goals need to be established or updated for each of the three refuges.

Available population estimates for the Chenier Plain could be used as a reference to set goals. The alligator population increased at a dramatic rate (10% per year) between 1970 -1983. LDWF estimated an average of one alligator per 5.4 acres from 1970 through 1983. The below table uses this alligator density estimate to calculate a possible population goal for each of the refuges.

Refuge	Acres	Ratio of alligators to acres	Calculated Population Goal
Cameron Prairie	9,621	1:5.4	1,782
Sabine, East Cove Unit	14,927	1:5.4	2,764
Sabine	124,511	1:5.4	23,058
Lacassine	27,035	1:5.4	5,006

The 1970 -1983 average population numbers were 60% greater than 1972 populations when the State set its first alligator harvest season. The population numbers at that time were considered sufficient to allow alligators to recover from catastrophic events.

Based on the annual estimated number of nesting females on each refuge, the Louisiana Department of Wildlife and Fisheries estimated that the 2004 alligator population for each of the refuges was:

Refuge	Number of alligators
Cameron Prairie	12,735
Sabine NWR, East Cove Unit	8,440
Sabine NWR	86,464
Lacassine NWR	23,905



These numbers are far above the calculated population goals for the refuges and with State take being limited to less then 5% of the estimated number of alligators, there appears to be little chance for overharvest and decreased opportunities for public viewing of alligators. Since the establishment of the sustainable alligator harvest program (1972), the Louisiana Department of Wildlife and Fisheries has concluded that the alligator population has generally continued to increase (LDWF, 1999). Nest count trends continue increasing with each year, which in turn may indicate a growing population.

The Louisiana Department of Wildlife and Fisheries, in cooperation with the Complex, conducts intense surveys of federal refuges as part of their regular state-wide surveys. This ecosystem wide approach has built working relations among the agencies, and accomplishes the Refuge objectives. These coordinated surveys provide the refuges the opportunity to determine if the refuge alligator population trends coincide with State population trends. If discrepancies are discovered in population trends, harvest modifications could be implemented.

#### **Biological Implications of Alligator Harvest**

If alligator harvest is reduced or removed from refuges, alligator populations may continue to increase to a point that may negatively impacted both their populations and populations of other fish and wildlife. As populations increase, growth rates decline affecting survivorship. Rootes (1989) indicated that growth rates in young alligators can greatly affect survivorship. Survivorship in sub-adult alligators has been shown to be a function of size, with survivorship increasing as size increases (Nichols et al., 1976). Jacobsen and Kushlan (1989) suggest that if an alligator grows slower, it will take longer to reach sexual maturity and increase its susceptibility to predation, disease and cannibalism. A study of growth levels in juvenile alligators at different stocking densities indicated that all alligators continued to grow during the experiment, but alligators maintained at lowest stocking density were significantly heavier and grew significantly faster than alligators at the highest stocking density (Elsey et al. 1990). These results indicate that crowding of juvenile alligators inhibits maximum growth rates. Studies of other crocodilian species have also shown this reduction in growth in overcrowding situations. In a study on growth of C. johnstoni in a controlled environmental chamber, Webb et al. (1983) noted that density was an important determinant of mortality and food conversion rates, with animals at the lowest density showing the highest food conversion rate.

Several studies on levels of reproduction hormones due to acute stress have also been conducted. Over population or crowding has been shown to cause stress. Elsey et al (1990) reported that elevated levels of plasma corticosterone levels in alligators maintained at high stocking densities had a direct correlation with lower nesting success. Elsey et al. (1991) indicated that females had elevated levels of hormones (plasma estradiol-ß & corticosterone) due to stress. Elsey et al. (1990a) showed lower levels of testosterone in male alligators when subjected to acute stress. Lower levels of testosterone in males would also have a negative correlation with reproduction.

Continued harvest of alligators on refuges may be compensatory to natural losses and can ensure wise use and management of a renewable natural resource. Harvest may also reduce predation impacts on native and migratory animals. By maintaining or reducing the alligator population, biological diversity could be maintained or improved by reducing predation and the public's opportunity to see a greater diversity of species may increase as a result.



#### **Public Safety Issues**

Increased alligator numbers in conjunction with increasing public use on the Complex will most-likely only increase the number of negative human/alligator encounters. This could lead to increased alligator attacks on humans. Few attacks and no deaths from alligators have been reported in Louisiana. However, Florida reported that since 1970, 177 unprovoked alligator attacks have been documented, of which 99 have been severe and 9 have been fatal (Florida Fish and Wildlife Conservation Commission, 2000). Due to these encounters Florida implemented a nuisance alligator control plan in 1978, but the frequency of attacks has remained stable. Louisiana currently does not have the human population densities of Florida, however, this could change in the future. The nuisance program in Florida has shown some benefits, but attacks continue to occur. By implementing a scientifically managed population wide alligator harvest, human/alligator encounters may be controlled. Current and future harvest efforts should be in areas most accessible to the visiting public. Alligators also attack and eat domestic livestock and pets, and create traffic hazards when crossing roads. Vehicular and boat collisions with alligators on Sabine NWR have decreased during the eight years of intensive harvest (Borden-Billiot, pers. comm.)

#### Social-economic importance to Southwestern Louisiana

Alligators have been harvested in Louisiana commercially since the early 1800's (Joanen and McNease, 1987). During the late 1800's through the early 1950's, alligator harvest was uncontrolled for years, and was conducted virtually year round and advocated by the general public throughout southwestern Louisiana. By the 1950's alligator harvesting had become a tradition in the local culture and heritage of southwestern Louisiana. Following the closure of the season in 1962, illegal harvest of alligators continued as the hides could be readily sold on the black market for great profits. However, with the implementation of a regulated alligator harvest program, illegal harvest has been substantially. Alligators have proven to be a valuable renewable resource.

While the alligator harvest is conducted for commercial gain, many hunters view the hunt as a recreational and social event each year. Many of the local hunters have limited access for hunting alligators and the National Wildlife Refuge lands provide an unique opportunity for the general. Dollars derived from the sale of alligator hides is secondary to the actual harvest experience and subsequent use of meat from the animal. A strictly recreational harvest could be used to harvest alligators but would be administratively and logistically difficult to conduct at current management removal rates. The State alligator harvest program was established as a commercial harvest and does not allow for recreational take of alligators.

Economic importance of the alligator in Louisiana cannot be overlooked. The annual sale of wild alligator hides harvested in Louisiana is in excess of \$3 million dollars and has accounted for sales as high as \$10 million plus. Cameron Parish is the largest (acreage) Parish in Louisiana and it contains vast amounts of wetland habitat for which the annual alligator harvest is a very important contributor to the local economy. The 40-percent proceeds collected from each hunter annually by the local federal refuges has also contributed to the Refuge Revenue Sharing Act fund. This fund is distributed to local counties or parishes in lieu of property taxes.



Harvest of alligators on the federal refuges is well supported in the community and viewed as very beneficial to the public. Reduction or removal of the alligator harvest on the refuges could create public animosity towards the refuges. The three refuges are also some of the only areas within Cameron Parish and southwest Louisiana in which alligator tags are allotted by public lottery rather than by landowner designation.

#### Conclusion

In our opinion, alligator harvest on the Southwest Louisiana National Wildlife Refuge Complex should continue at or above the State recommended tag allotment rates, unless refuge specific surveys warrant a deviation below State allotment rates. The benefits of harvesting alligators as a management tool are to: maintain and increase public safety; continuation of a viable alligator population; continuation of biological data collection and monitoring; continue to afford public viewing opportunities; reduce adverse overpopulation effects (cannibalism, reduced reproduction rates, etc.); and, reduce inter-specific predation, and foster favorable local public and governmental relations.

#### **Literature Cited/Consulted**

Borden-Billiot, D.L. 2000. Personal Communication. Sabine National Wildlife Refuge, Hackberry, LA.

Delany, M. F. 1986. Bird bands recovered from American alligator stomachs in Florida. North American Bird Bander 11:92-94.

Elsey, R.M., T. Joanen, L. McNease, and V. Lance. 1990a. Stress and plasma corticosterone levels in the American alligator - relationships with stocking density and nesting success. Comp. Biochem. Physiol. 95(1):55-63.

- \_\_\_\_\_\_, T. Joanen, L. McNease, and N. Kinler. 1992a. Growth rates and body condition factors of *Alligator mississippiensis* in coastal Louisiana wetlands: a comparison of wild and farm-released juveniles. Comp. Biochem. Physiol. 103(4):667-672.
- \_\_\_\_\_., V.A. Lance, J. Joanen, and L. McNease. 1991. Acute stress suppresses plasma estradiol levels in female alligators (*Alligator mississippiensis*). Comp. Biochem. Physiol. Vol. 100A, No. 3, pp. 649-651.



Fogarty, M.J., and J.D. Albury. 1968. Late summer foods of young alligators in Florida. Proc. Ann. Conf. Southeast. Assoc. Game and Fish Comm. 21:220-222.

Gibbons, J.W. 1990. Life history and ecology of the slider turtle. Smithsonian Institution Press, Washington, D.C. 368 pp.

Giles, L., and V.L. Childs. 1949. Alligator management on the Sabine National Wildlife Refuge. J. Wildl. Manage. 13(1):16-28.

Gosselink, J. G., C. L. Cordes,, and J. W. Parsons. 1979. An ecological characterization study of the Chenier Plain coastal ecosystem of Louisiana and Texas. U. S. Fish and Wiildl. Serv., FWS/OBS–78/9. Washington, D. C. 302pp.

Greij, E.D. 1994. Common moorhen. Pp. 145-157. In Tacha, T.C., and C.E. Braun, eds. Migratory Shore and Upland Game Bird Management in North America. Allen Press, Lawrence, KS. 223 pp.

Jacobsen T. and Kushlan. 1989. Growth dynamics in the American alligator (*Alligator mississippiensis*). J. Zool. 219:309-328.

Joanen and L. McNease. 1970. A telemetric study of nesting female alligators on Rockefeller Refuge, Louisiana. Proc. Annual Conf. Southeast. Assoc. Game and Fish Comm. 24:175-193.

\_\_\_\_\_, 1987. Alligator farming research in Louisiana, USA. Pages 329-340 in G. W. Webb, S. C. Manalis, and P. J. Whitehead, eds. Wildlife Management: Crododiles and Alligators. Surrey Beatty and Sons, Chipping Norton, WSW.

Lance, V.A. and R.M. Elsey. 1986. Stress-induced suppression of testosterone secretion in male alligators. J. of Exp. Zool. 239:241-246.

Louisiana Department of Wildlife and Fisheries. 1999. Louisiana alligator management program. LA Dept. of Wildl. And Fisheries, Baton Rouge, LA. 15 pp.

McIlhenny, E.A. 1935. The alligator's life history. The Cristopher Publishing House, Boston. 1976 Reprint, SSAR. 117 pp.

McNease, L., and T. Joanen. 1974. A study of immature alligators on Rockefeller Refuge, Louisiana. Proc. 28th Ann. Conf. Southeast. Assoc. Game and Fish Comm. 28:482-500.



Nichols, J.D., L. Viehman, R.H. Chabreck, and B. Fenderson. 1976. Simulation of commercially harvested alligator population in Louisiana. Louisiana State University, Bulletin No. 691. 59 pp.

Nichols, W.L., L. Viehman, R.H. Chabreck and B. Fenderson. 1976. Simulation of a commercially harvested alligator population in Louisiana. Louisiana Agricultural Experimental Station Bulletin 691, Baton Rouge, LA.

Perry, H.R., Jr. 1982. Muskrats. In Chapman, J.A., and G.A. Feldhamer, eds. Wild Mammals of North America. Johns Hopkins, Baltimore and London. pp 282-325.

Reid, F.A., M. Meanly, L.H. Fredrickson. 1994. King Rail. pp. 181-191. In Tacha, T.C., and C.E. Braun, eds. Migratory Shore and Upland Game Bird Management in North America. Allen Press, Lawrence, KS. 223 pp.

Sabine National Wildlife Refuge.ANR. 1946-1951. Annual Narrative Reports. Sabine NWR, USFWS, DOI, National Refuge System.

\_\_\_\_\_., 1963. Master Plan. Sabine NWR, USFWS, DOI. 99 pp.

Shoop, C.R. and C.A. Ruckdeschel. 1990. Alligators as predators on terrestrial mammals. American Midland Naturalist. 124:407-412.

Stutzenbaker, C.D. 1988. The mottled duck, its life history, ecology and management. Texas Parks and Wildlife Department, Austin, TX. pp. 209.

Taylor, D., T. Joanen, and L. McNease. 1980. An alligator population model and associated minimum population estimate for non-marsh alligator habitat in Louisiana. Louisiana Dept. of Wildlife and Fisheries, Monroe, LA. 15 pp.

Valentine, J.M., Jr., J.R. Walther, K.M. McCartney, and L.M. Ivy. 1972. Alligator diets on the Sabine National Wildlife Refuge, Louisiana. J. of Wildl. Manage. 36(3):809-815.

Webb, G.J.W., R. Buckworth and S.C. Manolis. 1983. *Crocodylus johnstoni* in a controlled-environment chamber: a raising trial. Aust. Wildl. Res. 10:421-432

Willner, G.R. 1982. Nutria. In Chapman, J.A., and G.A. Feldhamer, eds. Wild Mammals of North America. Johns Hopkins, Baltimore and London. pp. 1059-1076.

Wolfe, J.L., D.K. Bradshaw, and R.H. Chabreck. 1987. Alligator feeding habits: new data and a review. Northeast Gulf Science. 9(1):1-8.

Woodward, A.R. and B.L. Cook. 2000. Nuisance-alligator (*Alligator mississippiensis*) control in Florida, U.S.A. Florida Fish and Wildlife Conservation Commission, Gainesville, FL. 12 pp.



<b>NEPA Compliance for Refuge Use Decision:</b> Place an X in appropriate space.				
	Categorical Exclusion without Environmental Action Statement			
	_ Categorical Exclusion and Environmental Ac	tion Statement		
Х	Environmental Assessment and Finding of N	o Significant Impact		
	Environmental Impact Statement and Record of Decision			
Mandatory 10-Year Re-Evaluation Date: February 9, 2016				



# 6) Commercially Guided Wildlife Viewing, Photography, Environmental Education, and Interpretation

**Description of Use:** Over the past several years, the Refuge has been contacted as to the possibility of Guide/Outfitter wildlife viewing opportunities. All requests have pertained to conducting van/bus tours for various sized groups around the wildlife drive for wildlife viewing opportunities. Presently there are no known guide operations utilizing the Refuge. The primary wildlife viewing opportunity on the Refuge is the Pintail Wildlife Drive. The wildlife drive is located along the Creole Nature Trail, an All American Road and Scenic Byway and is a destination for many resident and non-resident visitors. As southwest Louisiana and the Creole Nature Trail are promoted, visitor use of the Refuge is expected to increase. With the number of visitors increasing, a shift in types of recreation use and users may occur. It is anticipated that wildlife viewing on Cameron Prairie Refuge will increase as a proportion of total recreation use days.

**Availability of Resources:** Adequate Refuge personnel and base operational funds are available to manage wildlife dependent recreational activities at present levels.

Anticipated Impacts of Use: Commercially Guided Wildlife Viewing, Photography, Environmental Education, and Interpretation could result in some disturbance to wildlife adjacent to the wildlife drive, especially if visitors exit their vehicles. It is anticipated that this disturbance to wildlife would be minimal because of van traffic but some additional disturbance may occur with larger tour buses. Vehicle size has been shown to cause some temporary displacement of birds. Often wildlife will relocate to interior sections of the wildlife drive after being disturbed. Allowing larger vehicles to accommodate more people could result in an increased public awareness of the Refuge and its wildlife and an enhanced appreciation for the National Wildlife Refuge System. Boardwalks, autotour routes, photo blinds, and observation platforms would be designed and placed to minimize disturbance potential.

Wildlife viewing and photography are not expected to indirectly, or cumulatively impact Refuge resources negatively even though there may be some minimal and direct shortterm disturbance to wildlife or vegetation.

**Public Review and Comment:** Methods used to solicit public review and comment included posted notices at refuge headquarters and area locations, copies of the draft comprehensive conservation plan distributed to adjacent landowners, the public, and local, State, and Federal agencies, public meetings, news releases to area newspapers, and local radio announcements.

	,
	Use is Not Compatible
X	Use is Compatible with the Following Stipulations

**Stipulations Necessary to Ensure Compatibility:** Access for Commercially Guided Wildlife Viewing, Photography, Environmental Education, and Interpretation would be allowed in designated areas only. Bus riders would not be permitted to depart the bus

Determination (check one below):



except in specially designated areas. Activities would be monitored to document any negative impacts to wildlife, if negative impacts are found, corrective action would be taken to reduce or eliminate these impacts. Access to key observation and photography areas may be closed during adverse weather conditions for protection of infrastructure (roads, levees, etc.) and visitor safety.

The following stipulations apply to special-use permits issued for wildlife-dependent recreation (wildlife viewing, photography, environmental education and interpretation). To minimize impacts on Refuge lands and resources, law enforcement patrols will routinely be conducted in an effort to maximize compliance with policies, rules and regulations. This will ensure that activities will be monitored and assessed.

- Failure to abide by any part of this special-use permit: violation of any refuge related provision in Titles 43 or 50, Code of Federal Regulations; or any pertinent state regulation (e.g., fish or game violation) will be considered grounds for immediate revocation of this permit and could result in denial of future permit requests for lands administered by the U.S. Fish and Wildlife Service. This provision applies to all persons working under the authority of this permit.
- The permittee is responsible for ensuring that all employees, party members and any other persons working for the permittee and conducting activities allowed by this permit are familiar with and adhere to the conditions of this permit.
- This permit may be canceled or revised at any time by the Refuge Manager for noncompliance or in case of emergency (e.g. public safety, unusual resource problems).
- The permittee and permittee's clients do not have exclusive use of this site(s) or lands covered by the permit.
- Prior to beginning any activities allowed by this permit, the permittees shall provide the Refuge with (1) a copy of current business license; (2) proof of comprehensive general liability insurance.
- The permittee is responsible for accurate record keeping and shall provide the Refuge Manager with a comprehensive summary of location, numbers of clients, and number of client days by January 15 each year. The permittee shall provide the Refuge Manager with this information on the form provided with the specialuse permit. An annual nonrefundable administrative fee of \$150 will be assessed prior to issuing this permit. Failure to submit required reports could result in the issuance of citations and revocation of the permit.
- Prior to conducting guiding operations, the permittee shall provide the refuge manager with the name and method of contact for the field party chief or supervisor.
- A valid copy of this special-use permit, signed by the Refuge Manager or designee, must be in the party leader's possession at all times while exercising the privileges of the permit.
- Endorsement of this permit signifies the permittee's understanding and concurrence with all the conditions set forth in the General Conditions found on the reverse side of the permit and the above Special Conditions.

Given limited access, commercially guided wildlife viewing, photography, environmental education, and interpretation are viewed as compatible with the purpose for which the Refuge was established.



**Justification:** Commercially guided wildlife viewing, photography, environmental education, and interpretation are economic uses that must contribute to the achievement of the refuge purpose or the mission of the Refuge. Individuals or companies serving as guides for these types of uses would lead groups of people that may not normally visit the Refuge, such as the elderly, handicapped, or urban youth groups. The services provided by commercial guides would be beneficial to extend public appreciation and understanding of wildlife, natural habitats, and the mission of the National Wildlife Refuge System.

Commercial guiding would be incidental to four (wildlife observation, photography, environmental education, and interpretation) of the six priority public uses on national wildlife refuges. Conditions imposed in the special use permits of guides would ensure that these wildlife dependent activities occur without adverse effects to Refuge resources, or other visitors. Permitted guides facilitate public use and enjoyment of these activities while protecting Refuge resources.

Commercial photography would be regulated and monitored with special use permits. The Refuge will ensure this activity has a primary focus on education and information on refuge purposes and/or the system mission.

NEPA	Compliance for Refuge Use Decision: Place an X in appropriate space.		
	Categorical Exclusion without Environmental Action Statement		
	Categorical Exclusion and Environmental Action Statement		
Х	Environmental Assessment and Finding of No Significant Impact		
Environmental Impact Statement and Record of Decision			
Mandatory 10-Year Re-Evaluation Date: February 9, 2016			



## 7) Research and Monitoring

**Description of Use:** Research and monitoring are used to collect information for the purpose of better understanding ecosystem functions and responses to management actions to more effectively manage habitats. This activity would allow university students and professors, non-governmental and governmental researchers to conduct both shortand long-term research projects. Results of this research allow managers to assess the success of management activities and develop a "Best Management Practice, (BMP)" on a refuge specific basis. All research requests are judged on individual project merit and applicability to refuge programs.

**Availability of Resources:** Implementation of the preferred alternative would require more fiscal resources. Current funding levels are not adequate to monitor responses or fund research to the level required by a truly "Adaptive" management scheme. Additional biological staffing is required to gather necessary data following each management action. Research conducted by other organizations could reduce the financial burden, however funding above the current level would still be necessary for data management, analysis, interpretation, and implementation.

Anticipated Impacts of Use: There could be some negative impacts from scientific research on the Refuge. Impacts such as trampling vegetation, all-terrain vehicle use, and temporary disturbance to wildlife would occur. A small number of individual plants or animals may be collected for further study. These collections would not likely adversely affect Refuge plant and animal populations. Removal of plant and animal material from the Refuge as well as the potential to accidentally introduce exotic plants and animals must be carefully monitored and controlled. Some other impacts from research include: (1) noise disturbance from helicopter, airplane, airboat, truck, or car which may temporarily displace wildlife; (2) physical presence of people or equipment which may temporarily displace wildlife; (3) ground disturbance by stirring sediments from walking on site or the use of equipment; (4) water disturbance from equipment or walking. Despite these impacts, the knowledge gained from carefully considered and properly exercised scientifically defensible research would provide information and justification to improve management techniques and better meet the needs of trust resource species.

Research activities on the Refuge are not expected to indirectly or cumulatively impact Refuge resources negatively even though some minimal short-term and direct impacts may occur.

**Public Review and Comment:** Methods used to solicit public review and comment included posted notices at refuge headquarters and area locations, copies of the draft comprehensive conservation plan distributed to adjacent landowners, the public, and local, State, and Federal agencies, public meetings, news releases to area newspapers, and local radio announcements.

	Use is Not Compatible
X	Use is Compatible with the Following Stipulations

**Stipulations Necessary to Ensure Compatibility:** All researchers would be required to obtain and possess a Refuge Special Use Permit. Individual requests to use specialized

**Determination (check one below):** 



equipment, all-terrain vehicles, etc. would be evaluated on a project by project basis and specified on each permit. Researchers would periodically be evaluated for compliance of requirements. Periodic progress reports would be required and final copies of all reports and publications would be provided to the Refuge. The Refuge would not directly supply personnel or equipment unless arrangements were made prior to issuance of the Special Use Permit. The Refuge Manager would reserve the right to delegate a staff member to accompany permittee(s) at any time. All plants or animals sampled, collected, or released would be done in a scientifically accepted manner, such as those specified by scientific societies. Examples of these societies include the Society for the Study of Amphibians and Reptiles, the American Society of Mammologists, the American Ornithological Society, the Icthyologists League, the Entomological Society of America, and the Botanical Society of America. Incidental take and inadvertent trampling are expected to be minimal and will be addressed with each permit request.

Given compliance with the restrictions set in each Special Use Permit, research conducted on the Refuge is considered to be compatible with the purpose for which the Refuge was established.

**Justification:** Sound research and monitoring programs provide a better understanding of species, habitats, and the environmental communities present on the Refuge. Implementation of the preferred alternative would require additional monitoring and/or research to evaluate and re-evaluate the management programs used on the Refuge. The benefits however, would greatly outweigh any short-term disturbance or loss of individual plants or animals that may occur.

NEPA Compliance for Refuge Use Decision: Place an X in appropriate space.  Categorical Exclusion without Environmental Action Statement				
	Categorical Exclusion and Environmental Action Statement			
X	Environmental Assessment and Finding of No Significant Impact			
	Environmental Impact Statement and Record of Decision			
Mandatory 10-Year Re-Evaluation Date: February 9, 2016				



## 8) Commercial Video and Photography

**Description of Use:** Over the past several years, the Refuge has been contacted as to the possibility of producing commercial audio-visual productions such as video and still pictures. The Refuge provides an ideal setting for filmmakers. Areas such as the Pintail Wildlife Drive and other Refuge locations are adjacent to the Creole Nature Trail, an All American Road and destination for many resident and non-resident visitors. As southwest Louisiana, the Creole Nature Trail, and Service programs for visitors are promoted, commercial filming on the area is expected to increase.

**Availability of Resources:** Adequate Refuge personnel and base operational funds are available to manage this activity at the present level.

**Anticipated Impacts of Use:** Commercially produced video and photography could result in some disturbance to wildlife. Some minimal trampling of vegetation may also occur. However, it is anticipated that this disturbance would be minimal.

Commercially produced video and photography activities are not expected to indirectly, or cumulatively impact Refuge resources negatively even though there may be some minimal and direct short-term disturbance or trampling.

**Public Review and Comment:** Methods used to solicit public review and comment included posted notices at refuge headquarters and area locations, copies of the draft comprehensive conservation plan distributed to adjacent landowners, the public, and local, State, and Federal agencies, public meetings, news releases to area newspapers, and local radio announcements.

	Use is Not Compatible
Χ	Use is Compatible with the Following Stipulations

Stipulations Necessary to Ensure Compatibility: Access for Commercially produced video and photography activities would be allowed in designated areas only. Activities would be monitored to document any negative impacts to wildlife, if negative impacts are found, corrective action would be taken to reduce or eliminate these impacts. Access to key observation and photography areas may be closed during adverse weather conditions for protection of infrastructure (roads, levees, etc.) and visitor safety.

Public Law Number 106-206 [114 Stat. 314; cod. 16 U.S.C. 460/-6d.], signed by the President on May 26, 2000, directed the Secretary of the Interior to require a permit and establish a reasonable fee for commercial filming activities on Federal lands administered by the Secretary. This law further stated that for still photography neither a permit nor a fee is assessed if the activities take place on lands where members of the public are generally allowed. The Secretary may require a permit and fee if photographic activities take place at locations where the general public is not allowed or where additional administrative costs are likely. The Secretary shall not permit any filming, still photography, or other related activity if the Secretary determines 1) there is a likelihood

Determination (check one below):



of resource damage; 2) there would be an unreasonable disruption of the public's use and enjoyment of the site; or 3) that the activity poses health or safety risks to the public. Further guidance is found in Federal Code of Regulations, Title 43, Volume 1, revised October 1, 2004, which regulates the making of pictures, television productions, or sound tracks on certain areas under the jurisdiction of the Department of the Interior. It states that:

- 1) Permits are required of any party except amateur photographers or bona fide newsreel and news television photographers and soundmen. All other parties must obtain written permission from local officials having administrative responsibility for the area involved.
- 2) ) However, the Secretary has determined that no fee will be charged for the making of such motion pictures, television productions or sound tracks on areas administered by the U.S. Fish and Wildlife Service.
- 3) A bond shall be furnished, or deposit made in cash or by certified check, in an amount to be set by the official in charge of the area to ensure full compliance with all conditions prescribed in a permit. Such bond may be refunded to the applicant if all permit requirements are met and no costs to the Government are incurred.
- 4) Permission to make a motion picture, television production or sound track will be granted by the head of the Service or his/her authorized representative in his/her discretion and on acceptance by the applicant of conditions set forth in a permit. Applicants must describe the area where filming is requested and the scope of the filming or production or recording. Dependent upon weather conditions, applicants will state when filming or other production will begin and end.

#### Other stipulations include:

- 1) Utmost care will exercised to see that no natural features are injured, and after completion of the work, the area will, as required by the official in charge, either be cleaned up and restored to its prior condition or left, after clean-up, in a condition satisfactory to the official in charge.
- 2) Credit will be given to the Department of the Interior and the Service through the use of an appropriate title or announcement, unless there is issued by the official in charge of the area a written statement that no such courtesy credit is desired. A copy of the final product will be provided pro bono to the refuge staff.
- 3) Pictures will be taken of wildlife only when such wildlife will be shown in its natural state or under approved management conditions if such wildlife is confined.
- 4) Any special instructions received from the official in charge of the area will be complied with.
- 5) Any additional information relating to the privilege applied for by the applicant will be furnished upon request of the official in charge.
- 6) Other stipulations may be warranted depending upon the proposed location and season of the year the activity is conducted.



Further guidance on this activity is found in the Service's Refuge Manual [8 RM 16, dated March 12, 1982].

The following stipulations apply to special-use permits issued for commercially produced video and photography activities. To minimize impacts on Refuge lands and resources, the Refuge Manager will ensure that filmmakers comply with policies, rules and regulations and will monitor and assess all activities of filmmakers.

- Failure to abide by any part of a special-use permit: violation of any refuge related provision in Titles 43 or 50, Code of Federal Regulations; or any pertinent state regulation (e.g., fish or game violation) will be considered grounds for immediate revocation of the permit and could result in denial of future permit requests for lands administered by the U.S. Fish and Wildlife Service. This provision applies to all persons working under the authority of this permit.
- The permittee is responsible for ensuring that all employees, party members and any other persons working for the permittee and conducting activities allowed by this permit are familiar with and adhere to the conditions of this permit.
- This permit may be canceled or revised at any time by the Refuge Manager for noncompliance or in case of emergency (e.g. public safety, unusual resource problems).
- The permittee and permittee's clients do not have exclusive use of this site(s) or lands covered by the permit.
- Prior to beginning any activities allowed by this permit, the permittees shall provide the Refuge with (1) a copy of current business license; (2) proof of comprehensive general liability insurance.
- Prior to conducting commercial filming activities, the permittee shall provide the Refuge Manager with the name and method of contact for the field party chief or supervisor.
- A valid copy of this special-use permit, signed by the Refuge Manager or designee, must be in the party leader's possession at all times while exercising the privileges of the permit.
- Endorsement of this permit signifies the permittee's understanding and concurrence with all the conditions set forth in the General Conditions found on the reverse side of the permit and the above Special Conditions.

Under stipulations described above, commercially produced filmmaking, production or sound track recording is viewed as compatible with the purpose for which the Refuge was established.

**Justification:** Allowing Commercial Video and Photography is an economic use that must contribute to the achievement of the refuge purpose or the mission of the Refuge. The product may reach groups of people that may not normally know about the Refuge, such as the elderly, handicapped, or urban youth groups. The services provided by commercial filmmakers would be beneficial to extend public appreciation and understanding of wildlife, natural habitats, and the mission of the National Wildlife Refuge System.

Conditions imposed in the special use permits of commercial filmmakers would ensure that these wildlife dependent activities occur without adverse effects to Refuge resources, or other visitors.



Commercial photography would be regulated and monitored with special use permits. The

Refuge will ensure this activity has a primary focus on education and information on refuge purposes and/or the system mission.			
Conditions imposed in the special use permits of filmmakers ensure that these wildlife dependent activities can occur without adverse effects to Refuge resources, or other visitors. <b>NEPA Compliance for Refuge Use Decision:</b> <i>Place an X in appropriate space.</i>			
	Categorical Exclusion without Environme	ntal Action Statement	
	Categorical Exclusion and Environmenta	I Action Statement	
X	X Environmental Assessment and Finding of No Significant Impact		
	Environmental Impact Statement and Re	cord of Decision	
Manda	Mandatory 10-Year Re-Evaluation Date: February 9, 2016		



## 9) Adjacent Property Access

**Description of Use:** Historically, and before the purchase of the Refuge, adjacent landowners used the road behind the current Refuge Headquarters (West Cameron Prairie Road), the road on the north border, and the Bank Fishing Road and canal to access their properties. The parcels of land they are accessing are not technically inholdings of the Refuge but act as one because the only access is across Refuge lands. Similarly, adjacent land owners on the north border of the Refuge access their properties on a road that bisects the Refuge for about 200 meters. Restrictions would be placed on travel for that portion of the western boundary levee between West Cameron Prairie road and the intersection of the middle road. This portion of the levee provides access to one landowner whose property adjoins the Refuge near the middle road. All other access points, levees, and roads would be restricted.

**Availability of Resources:** Additional funding is needed to rebuild and maintain these roads. No changes are required with the implementation of the preferred alternative.

**Anticipated Impacts of Use:** Allowing vehicle access creates some disturbance to wildlife especially when a vehicle stops along the road or the occupants exit the vehicle. As with any vehicle traffic area, the roads would deteriorate over time especially the west boundary levee portion which is not an improved surface.

Allowing access to adjacent landowners is expected to indirectly, or cumulatively impact Refuge resources negatively but there may be some minimal and direct short-term disturbance of wildlife.

**Public Review and Comment:** Methods used to solicit public review and comment included posted notices at refuge headquarters and area locations, copies of the draft comprehensive conservation plan distributed to adjacent landowners, the public, and local, State, and Federal agencies, public meetings, news releases to area newspapers, and local radio announcements.

# Determination (check one below): Use is Not Compatible X Use is Compatible with the Following Stipulations

**Stipulations Necessary to Ensure Compatibility:** Vehicles stopping and occupants exiting vehicles except at designated parking areas would be strongly discouraged. Signage with instructions would be placed at all gated access points. All weapons carried in vehicles must be unloaded and/or encased. Access on the western boundary levee by hunting lessees between West Cameron Prairie road and the intersection of the middle road will be limited to all-terrain vehicles only. All others may use this portion of the levee unrestricted as part of normal farming operations.

Allowing access on these roads and levees is considered to be compatible with the purpose for which the Refuge was established.



Justification:			
NEPA Compliance for Refuge Use Decision: Place an X in appropriate space.			
Categorical Exclusion without Environmental Action Statement			
Categorical Exclusion and Environmental Action Statement			
X Environmental Assessment and Finding of No Significant Impact			
Environmental Impact Statement and Record of Decision			
Mandatory 10-Year Re-Evaluation Date: February 9, 2016			



#### **Approval of Compatibility Determination**

The signature of approval is for all compatibility determinations considered within the Comprehensive Conservation Plan. If one of the descriptive uses is considered for compatibility outside of the plan, the signature becomes part of that determination.

Refuge Manager:	//S// Glenn Harris /2/21/2005
(Signature/Date)	,
Complex Manager:	//S// Donald Voros 12/21/2003
(Signature/Date)	
Regional Compatibility Coordinator:	//S// Steve Johnson 20 Feb 06
(Signature/Date)	/
Refuge Supervisor: (Signature/Date)	//S// Kelly Purkey 2/20/04
Regional Chief, National Wildlife Refuge System, Southeast Region:	//S// Rick Huffines

(Signature/Date)



Note: The compatibility determination below has already undergone public review and was approved prior to the release of the CCP. This was necessary in response to a request from the Cameron Parish Police Jury to deposit dredge material on the Refuge levees.

#### **Beneficial Use of Dredge Material**

Use: Beneficial Use of Dredge Material

**Refuge Name**: Cameron Prairie National Wildlife Refuge, Cameron Parish, near Sweetlake. Louisiana.

**Establishing and Acquisition Authority:** Migratory Bird Conservation Act, as amended [16 U.S.C. 715-715d, 715e, 715f-715r].

**Refuge Purpose(s):** Cameron Prairie National Wildlife Refuge was established "...for use as an inviolate sanctuary, or for any other management purpose, for migratory birds" (U.S.C. 715d (Migratory Bird Conservation Act)).

Justification for the Refuge also included: 1) Provide additional sanctuary to wintering waterfowl that would offer additional management opportunities, particularly geese; 2) assure long-term preservation of important wintering habitat for waterfowl as the Louisiana coastline continues to move further inland: 3) provide additional sanctuary for wintering waterfowl in the leading harvest county in North America; 4) provide additional relief or another alternative resting location to the high concentrations of waterfowl found at Lacassine National Wildlife Refuge; and 5) provide a variety of quality recreational opportunities such as hunting, fishing, wildlife observation, photography, and other compatible wildlife-dependent activities.

**National Wildlife Refuge System Mission:** The mission of the National Wildlife Refuge System is "to administer a national network of lands and waters for the conservation, management, and where appropriate, restoration of the fish, wildlife and plant resources and their habitats with the United States for the benefit of present and future generations of Americans" (National Wildlife Refuge System Administration Act of 1966, as amended [16 U.S.C. 668dd-668ee]).

**Description of Use:** Use of dredge materials from adjacent navigation channels and drainage systems would be utilized on wetland impoundments or levee rehabilitation to improve management of wetlands vital in achieving the Refuge purpose. Cameron Prairie NWR has identified extensive levee rehabilitation within its Comprehensive Conservation Plan and Maintenance Management System projects. As defined in the Coast 2050 Plan (Louisiana Department of Natural Resources, 1988), beneficial use is any use which would protect, enhance, or provide a platform for the restoration of vegetated wetlands. The Fish and Wildlife Service further defines this definition to two forms of beneficial use. Which include the creation of marsh or wetland habitat and the rehabilitation of existing levees. The proposed activity would allow managers the opportunity to improve and/or create wetlands on National Wildlife Refuges through the use/recycling of maintenance dredge materials.



Availability of Resources: The U.S. Army Corps of Engineers (U.S. Army Corps of Engineers), Mississippi Valley Division, New Orleans District has the largest annual channel operations and maintenance program in the U.S. Army Corps of Engineers, with an annual average of 70 million cubic yards of material dredged. At this time, approximately 14.5 million cubic yards of this material is used beneficially in the surrounding environment with funding from either the O&M program or the Continuing Authorities Program defined by the WRDA 1992 Section 204 for beneficial use of dredged material (U.S. Army Corps of Engineers, 2004). Beneficial use of Dredged Material has been identified within the Louisiana Coastal Wetlands Restoration Plan. Mermentau Basin (Louisiana Coastal Wetlands Conservation and Restoration Task Force, 1993); the Coast 2050 plan (Louisiana Department of Natural Resources, 1988); and Louisiana Coastal Area, Louisiana, Ecosystem Restoration Study (U.S. Army Corps of Engineers, 2004) as an important wetland restoration method. Within the Louisiana Coastal Area, it is recommended that Congress authorize \$100,000,000 over the initial ten years of the program towards beneficial use of dredge material projects. It is expected to contribute to creation of approximately 21,000 acres of wetlands.

Beneficial use of dredge materials on Southwest Louisiana National Wildlife Refuge Complex will be allowed in conjunction with an authorized and/or permitted activity from an off-refuge site. Funding will be the responsibility of the authorized and/or permitted agency. Due to infrequency of dredging activities, no additional staff is required, however, dedication of current staff time will be required during dredging operations to monitor and ensure Special Use Permit compliance.

Anticipated Impacts of Use: Use of beneficial dredge material will improve wetlands management through levee improvement and subsequent water management. Currently, many Refuge levees are in disrepair and are difficult to maintain; use of dredge material will also reduce levee maintenance and improve overall levee integrity. Through improved wetlands management, habitat for waterfowl and other migratory birds will increase. Utilization of dredge materials will aid the Refuge in reaching its goals and/or objectives as defined in its Comprehensive Conservation Plan and accomplishing identified Maintenance Management System projects.

Beneficial Dredge Material placement activities on the Refuge are not expected to indirectly or cumulatively impact Refuge resources negatively. However, some minimal short-term and direct impacts may occur. These impacts would include displacement of wildlife, disturbance of vegetation and possible impact water quality. No long-term impacts are expected.

A "No Effect Determination" on federally listed threatened or endangered species or designated critical habitat impacts was made. No federally listed threatened or endangered species or critical habitat occurs on the Refuge as described in the Endangered Species Act of 1973 (16 U.S.C. 1532-1544, 87 Stat. 884). An assessment and subsequent determination was made that proposed use would not affect mandated under Section 106 of the National Historical Preservation Act of 1966 (16 U.S.C. 470-470b, 470c-470n). The management decision to allow this use is an action categorically excluded as defined in 516 DM 2, Appendix 1, 1.7.



#### **Determination (check one below):**

Use is Not Compatible	
X	Use is Compatible with the Following Stipulations

**Stipulations Necessary to Ensure Compatibility:** All Beneficial Use of Dredge Material operations will require requesting parties to obtain and possess a Refuge Special Use Permit. Individual requests will be evaluated on a project by project basis and specified on each permit. Beneficial placement of dredge materials must contribute to the purpose, goals, objectives and management operations of the Refuge.

Given compliance with the restrictions set in each Special Use Permit, beneficial use of dredge material conducted on the Refuge is considered to be compatible with the purpose for which the Refuge was established. At a minimum, special conditions will contain:

- 1. All State, Local and Federal permitting requirements will be met by permittee.
- 2. All applicable federal and state regulations apply.
- 3. A standard soil contaminants test will be conducted at no cost to the Government.
- 4. Initial spoil height will be elevations established by the Refuge Manager.
- 5. If spoil is placed on a levee, levee will be contoured and smoothed to Refuge Manager's specifications. If levee does not meet Refuge Manager's specifications, the contractor must return after spoil has dried to level with dozer or tractor (disked).
- 6. All vehicles, boats and equipment to be used will be in a safe and working condition. All vehicles and boats will meet or exceed federal and state requirements.

Justification: The rate of coastal land loss in Louisiana is estimated to be between 25 and 35 acres per year. This loss represents 80% of the coastal wetland loss in the entire continental United States (Louisiana Department of Natural Resources, 1988). Much of this land loss has occurred on National Wildlife Refuges. One activity that is often associated with the Louisiana Department of Natural Resources coastal zone consistency program is the beneficial use of material dredged to maintain navigation channels. Sediment represents one of the most important resources for building wetlands. Dredging activities in Louisiana, including maintenance of Federal navigation channels and permitted activities in Louisiana's coastal zone, account for the removal and re-deposition of 90 to 120 million cubic yards of sediment annually (Louisiana Department of Natural Resources, 1988). Through its legislature, Louisiana has stated its policy with respect to beneficial use of dredged material resources in R.S.49:214.32(F):

"the Secretary (of DNR) shall insure that whenever a proposed use or activity requires that dredging or disposal of five hundred thousand cubic yards or more of any water bottom or wetland within the coastal zone, the dredged material shall be used for the beneficial purposes of wetland protection, creation, enhancement or combinations thereof..."

Beneficial use of Dredge Material will support the purpose for which the Refuge was established by improving wetlands habitat, and increasing the Refuge's value as a sanctuary and wintering habitat for migratory birds. The action supports refuge



management activities as identified in the Comprehensive Conservation Plan and Maintenance Management System projects list. As dredge material will be placed on existing levees; fish, wildlife, plants and their habitats will not be adversely impacted.

#### **Literature Citations**

Louisiana Coastal Wetlands Conservation and Restoration Task Force and the Wetlands Conservation and Restoration Authority. 1988. Coast 2050: Toward a Sustainable Coastal Louisiana. Louisiana Department of Natural Resources. Baton Rouge, LA. 161p

U.S. Army Corps of Engineers. 2004. Louisiana Coastal Area, Louisiana – Ecosystem Restoration Study – July 2004. Draft Report

NEPA	A Compliance for Refuge Use Decision: Place a	n X ın appropriate space.
Х	_ Categorical Exclusion without Environmenta	I Action Statement
	_ Categorical Exclusion and Environmental Ad	ction Statement
	Environmental Assessment and Finding of N	lo Significant Impact
	_ Environmental Impact Statement and Recor	d of Decision
Manda	latory 10-Year Re-Evaluation Date:	9/21/2014



# Approval of Compatibility Determination for Beneficial Use of Dredge Material

#### **Approval of Compatibility Determination**

The signature of approval is for all compatibility determinations considered within the comprehensive conservation plan. If one of the descriptive uses is considered for compatibility outside of the plan, the signature becomes part of that determination.

Refuge Manager:

//S// Don Voros

(Signature/Date)

Regional Compatibility Coordinator:

//S// Steve Johnson

(Signature/Date)

Refuge Supervisor:

//S// Lou Hinds

9/21/04

Regional Chief, National Wildlife Refuge System, Southeast Region:

//S// Bud Oliveira

(Signature/Date)



# Appendix G– Refuge Operating Needs and Service Asset Maintenance Management System Needs

RONS Project #	Project Name	One-time Cost	Annual Cost
04001	Construct bridge for Units 1&2	54,000.00	20,000.00
04002	Unit 3&4 renovation	713,000.00	20,000.00
04003	Operate and maintain moist soil maintenance equipment	30,000.00	15,500.00
04004	Moist soil management pumping operations	25,000.00	1,000.00
04005	Dredge canal on Bank Fishing Road	39,000.00	2,200.00
04006	Construct a U-shaped rookery in Unit 10	115,200.00	
04007	Construct pumping station in Canal 5	174,000.00	30,000.00
04008	Deputy project leader at complex headquarters	106,000.00	5,000.00
04009	Enlarge refuge complex headquarters	505,000.00	
04010	Complex office automation assistant	45,000.00	
04011	Develop partnerships	4,000.00	2,000.00
04012	Develop and implement a prescribed burn program	48,000.00	12,000.00
04013	Construct a nature trail	222,000.00	15,000.00
04014	Construct observation platform in Unit 10	22,000.00	1,000.00
04015	Improve biological monitoring – GS/11	74,000.00	62,428.00
04016	Improve biological monitoring – GS/9	61,000.00	51,597.00
04017	Improve biological monitoring – GS/9	61,000.00	51,597.00
04018	Environmental education and interpretation outreach specialist	50,000.00	42,181.00
04019	Mechanic/operator	58,000.00	64,220.00
04020	Conduct surveys	39,000.00	18,000.00
04021	Construct a boardwalk	30,000.00	
04023	Eliminate non-native species	275,000.00	25,000.00
04024	Provide interpretive and educational programs	182,000.00	
04025	Coastal Prairie inventory	6,000.00	
04026	Native coastal prairie restoration	235,000.00	10,000.00
04027	Administrative specialist	61,000.00	
03003	Full time Law Enforcement	129,000.00	
99023	Native Prairie restoration	29,000.00	12,000.00



RONS Project #	Project Name	One-time Cost	Annual Cost
98007	Moist soil water management/pumping operations	59,000.00	15,000.00
99002	Provide interpretive and educational programs	140,000.00	50,000.00

SAMMS Work Order #	Project Type	Cost Per Thousand	Station Priority
	Deferred Maintenance		
99101779	Repair moist soil unit levees	\$164	1a
05137411	Replace hurricane window protection	\$40	1b
04134722	Replace survey & accurately post boundary	\$105	2
02119717	Remove power distribution lines to the old office	\$26	3
02119548	Repair pump station #1 (Unit 6)	\$89	5
02119984	Replace water control structure (Unit 1S)	\$91	6
01114761	Replace 10 inch pump with drive unit (Unit 2C)	\$40	7
01112798	Replace 24 inch pump on the wildlife drive	\$26	8
04134702	Replace water management system in Unit 6.	\$143	9
04133908	Replace the Unit 9 water control structure.	\$272	10
98101778	Replace Pump #2	\$82	11
01112853	Replace Duetz deisel engine at pumping station near office	\$25	12
01112827	Replace 24 inch lo-lift pump near the office	\$26	13
01113197	Replace 30 inch Lo-lift pump in Unit 1 (pump B)	\$65	14
01113390	Replace 20 inch double discharge Lo-lift pump (Unit 5)	\$26	15
04134684	Replace flood canals and levees with irrigation system in Unit 5.	\$389	16
04133891	Repair 18,419 In/ft of levee and 20,919 In/ft of canal in Unit 5.	\$466	17
04133897	Rehabilitate Unit 5 pumping station.	\$250	18
04133857	Repair 12,991 In/ft of levee and canal, Units 1&2.	\$198	19
04134012	Replace water control structure 10036565 in Unit 2B.	\$214	20
04133871	Repair and remove levees and canals in Unit 2B.	ove levees and canals in \$241	
04133792	Repair 2282 In/ft of levee in Units 1 and 2.	\$27	22
04134006	Replace water control structure 10036550 in Unit 2A.	\$214	23
4134007	Replace water control structure 10036551 in Unit 2A.	\$214	24
4134010	Replace water control structure 10036552 in Unit 2A.	\$214	25



SAMMS Work Project Type Order #		Cost Per Thousand	Station Priority	
4134696	Replace flood canals and levees in Unit 14A, Fields E, F, G, and I2/I3.	\$490	26	
4133987	Remove 9,907 In/ft of canal in Unit 14B.	\$119	27	
4133996	Repair 15,303 ln/ft of levee and 4238 ln/ft of canal.	\$116	28	
4133980	Repair 9,140 ln/ft of levee in Unit 14B, Field E.	\$110	29	
4133994	Repair and remove levees in Unit 14B, Field F.	\$166	30	
4134545	Repair 4,661 In/ft of levee in Unit 14B, Fields I1-I3.	\$56	31	
4133794	Repair Levee 280 (7,529 ln/ft)	\$90	32	
4133776	Repair Levee 275 (4,429 ln/ft) in Unit 1	\$53	33	
4133793	Repair levee 277 in Unit 1.	\$82	34	
4133865	Repair canal 192 in Unit 2A.	\$77	35	
4133862	Repair Levee 279 and canal 189 in Unit 2A.	\$82	36	
4133867	Repair 3655 ln/ft of levee and 3636 ln/ft of canal in Unit 2A.	\$88	37	
4133861	Repair Levee 276 and Canal 190 in Unit 2A.	\$93	38	
40133870	Remove 4040 In/ft of canal in Unit 2A.	\$98	39	
4134003	Replace water control structure 10036548 in Unit 1.	\$428	40	
4134004	Replace water control structure 10036549.	\$214	41	
4133869	Repair 6197 In/ft of canal and Remove 6782 In/ft of canal.	\$199	42	
4133876	Repair 8,699 In/ft of levee and 7612 In/ft of canal in Unit 2C.	\$196	43	
4134681	Repair 4,082 In/ft of levee and 11,509 In/ft of canal in Unit 14A Field H5	\$187	44	
4134674	Repair 1,318 ln/ft of levee and remove 1,524 ln/ft of canal in Unit 14A.	\$34	45	
4133953	Repair 9253 ln/ft of levee in Unit 14A, Field A.	\$111	46	
4134692	Replace flood canals and levees in Unit 14A, Fields A, B, C, and D.	\$253	47	
4133958	Remove 5287 In/ft of levee and 5100 In/ft of canal in Unit 14A, Field A.	\$125	48	
4133959	Repair 14,411 In/ft of levee and 935 In/ft of canal in Unit 14A, Field B.	\$209	49	
4133963	Repair 9,906 In/ft of levee in Unit 14A, Field C.	\$119	50	
4133978	Repair 6,336 In/ft of levee in Unit 14A, Field D.	\$76	51	
4134560	Repair 11,716 ln/ft of levee and 3,056 ln/ft	\$177	52	



SAMMS Work Order #			Station Priority	
	of canal in Unit 14A, Field J.			
4134573	Repair 7,831 In/ft of levee and 2,384 In/ft of canal.	\$123	53	
4133961	Remove 2673 In/ft of levee and repair 11,111 If/ft of canal in Unit 14A.	\$165	54	
4134634	Repair 5,116 In/ft of levee and remove 4,070 In/ft of levee.	\$110	55	
4134625	Remove 15,066 ln/ft of levee and 6,934 ln/ft of canal.	\$264	56	
4134653	Repair 7,190 ln/ft of levee and 2,194 ln/ft of canal in Unit 14A, Field H3.	\$113	57	
4133883	Repair 8562 ln/ft of levee and 8426 ln/ft of canal in Unit 3.	\$305	58	
4134014	Replace water control structure 10036543 in Unit 3.	\$642	59	
4133877	Repair 2391 In/ft of levee in Unit 3.	\$29	60	
4133884	Repair 4652 ln/ft of levee and 4648 ln/ft of canal in unit 3.	\$112	61	
4133885	Remove 7715 ln/ft of levee and 7782 ln/ft of canal in Unit 3.	\$186	62	
4133878	Repair 22,992 In/ft of levee in Unit 3.	\$255	63	
4133886	Repair 7,966 In/ft of levee an 15,832 In/ft of canal in Unit 3.	\$286	64	
4133888	Repair 4430 ln/ft of levee and 4342 ln/ft of canal in Unit 4.	\$105	65	
4133887	Repair 8381 In/ft of levee and 8274 In/ft of canal in Unit 4.	\$200	66	
4133893	Replace 3 water control structures in Unit 5.	\$27	67	
4133902	Repair 12657 In/ft of levee and 13074 In/ft of canal in Unit 6.	\$263	68	
4133906	Repair 9325 ln/ft of levee and 5812 ln/ft of canal.	\$214	69	
4133944	Repair 7444 In/ft of levee and 3713 In/ft of canal in Unit 9.	\$134	70	
4133946	Repair 4838 In/ft of levee in Unit 9.	\$58	71	
4133947	Remove 4908 In/ft of levee in Unit 9.	\$59	72	
4133948	Repair 6980 In/ft of levee in Unit 9.	\$84	73	
4133907	Replace water control structure (10036553) in Unit 7.	\$214	74	
4133934	Repair 13186 In/ft of levee and 13077 In/ft of canal in Unit 8.	\$315	75	
4133935	Repair 8139 ln/ft of levee and 7607 ln/ft of canal in Unit 8.	\$189	76	
4133939	Repair 4039 In/ft of canal in Unit 8.	\$49	77	
4134705	Replace water control structure 10038134 in Unit 10.			
4133949	Repair 6434 In/ft of levee and 5964 In/ft of	\$149	79	



SAMMS Work Order #	Project Type	Cost Per Thousand	Station Priority
01001 11	canal in Unit 10.	1110404114	1 1101119
4134529	Replace 2,000 gallon convault fuel tan*.	\$95	80
4134537	Replace convault fuel tan*s.	\$119	81
4134514	Replace tower and communication system.	\$85	82
4134735	Replace underground irrigation system.	\$250	83
4134690	Replace flood canals and levees in Unit 14A, Fields J and K.	\$256	84
	Heavy Equipment		
1114347	Replace 1995 John Deere 7600 farm tractor	\$146	1
1114335	Replace 1991 John Deere 4690, 200 horse power, farm tractor	\$144	2
2119434	Replace 1982 International TD20E Bulldozer	\$371	3
1114088	Replace 1994 hydraulic excavator (Caterpillar)	\$248	4
1114079	Replace 1996 650g John Deere Bulldozer	\$121	5
1114105	Replace Road grader, Caterpillar 130G	\$100	6
1114068	Replace 1996 tractor truck (18 speed)	\$160	7
1114310	Replace 1999 John Deere tiger mower tractor	\$77	8
2119477	Replace 2001 Kubota 4WD utility tractor	\$27	9
	Small Equipment		
1112978	Replace 1993 Chrysler Jeep	\$32	1
97101777	Replace tractor/backhoe	\$82	2
99101775	Replace All Terrain Vehicle (ATV)	\$7	3
1114128	Replace 20 foot bush hog	\$20	4
101781	Replace lawnmower	\$13	5
4134020	Replace 1992 Power Ram 4x4.	\$32	6
2119433	Replace 1998 Ford Taurus	\$31	7
101780	Replace plow	\$20	8
4134746	Replace worn Case tractor.	\$27	9
1113202	Replace 1991 Duetz diesel engine (mobile)	gine \$21	
4133898	Replace 1994 model 630 John Deere plow.	\$20	11
4134022	Replace 1998 Ford F-250 4x4	\$32	12
101782	Rehabilitate Heavy Truck	\$11	13
1113475	Replace 1997 14 foot Kline Airboat	\$32	14
1114296	Replace Rayne plane land leveler	\$20	15
2119980	Replace 2001 Land Pride bush hog mower	\$13	16
4133900	Replace 1984 Clark forklift.	\$33	17
1113191	Replace 1995 12 inch, Stingray, Gator Pump	\$6	18



SAMMS Work Order #	Project Type	Cost Per Thousand	Station Priority
4134742	Replace worn ford tractor.	\$27	19
1113611	Replace 1985 14 foot aluminum mud boat	\$19	20
2119503	Replace Gator pumps	\$21	21
3124952	Replace cummings diesel power unit (Unit 6)	\$16	22
1113012	Replace 2000 Ford pickup	\$34	23
1114114	Replace 1996 John Deere model 855 mower	\$17	24
2119974	Replace 2001 Kline Airboat	\$34	25
1114355	Replace 1995 75 ton goose neck trailer	\$116	26
2119432	Replace 2002 Ford F350 4x4 Diesel pick- up truck	\$34	27
3124949	Replace 2002 4x4 Honda ATV	\$7	28
4133910	Replace 2003 Dodge ram 2500 4x4.	\$38	29
4134505	Replace Kubota 28 HP Mower.	\$12	30
	Large Construction		
4133859	Repair/remove interior levees in Unit 1.	\$300	1
4133860	Repair/remove interior levees in Unit 1.	\$516	2
92110057	Rehabilitate Unit 8 Levee	\$743	3
	Small Construction		
3124962	Rehabilitate Old office road	\$47	1
99123195	Construct Boatshed	\$136	2
99123197	Construct Prairie Habitat Nature Trail and Parking Area	\$298	85
0101783	Rehabilitate wildlife drive and Bank Fishing road \$480		1
4133976	Rehabilitate West Cameron Prairie Road	\$220	2
4133785	Rehabilitate West Cameron Prairie Road	\$778	3
4136175	Rehabilitate Visitor Center parking area.	\$26	4
4136181	Rehabilitate Bank Fishing road parking area.	\$13	5



# **Appendix H- Section 7 Consultation**

# REGION 4 INTRA-SERVICE SECTION 7 BIOLOGICAL EVALUATION FORM

**Originating Person:** Southwest Louisiana National Wildlife Refuge Complex, Cameron Prairie National Wildlife Refuge, Glenn Harris, Refuge Manager

**Telephone Number:** 337-598-2216 **E-Mail:** Glenn Harris@fws.gov

**Date:** 5/14/04

**PROJECT NAME (Grant Title/Number):** Cameron Prairie National Wildlife Refuge Comprehensive Conservation Plan and Environmental Assessment

- I. Service Program:
   \_\_\_ Ecological Services
   \_\_ Federal Aid
   \_\_ Clean Vessel Act
   \_\_ Coastal Wetlands
   \_\_ Endangered Species Section 6
   \_ Partners for Fish and Wildlife
   \_\_ Sport Fish Restoration
   \_\_ Wildlife Restoration
   \_ Fisheries
   \_X\_Refuges/Wildlife
- II. State/Agency: Louisiana, U.S. Fish and Wildlife Service
- III. Station Name: Cameron Prairie National Wildlife Refuge
- IV. Description of Proposed Action (attach additional pages as needed): The proposed action would result in the implementation of the preferred alternative developed during the preparation of the Comprehensive Conservation Plan (CCP) for Cameron Prairie National Wildlife Refuge, a 9,621 acre refuge in Cameron Parish. Approval and subsequent implementation of the CCP will direct management actions on the Refuge for the next 15 years.

The preferred alternative identified for the CCP is to maximize the quality and quantity of habitat for wintering waterfowl by focusing on a more adaptive management approach through improved biological monitoring. This alternative supports the purpose for which the Refuge was established, "...for use as an inviolate sanctuary, or for any other management purpose, for migratory birds" [16 U.S.C. 715d (Migratory Bird Conservation Act)]. The plan identifies 4 broad goals for habitat, wildlife, people, and cultural resources, and describes specific



objectives for each of the goals. Detailed strategies are also outlined. The goals and objectives were developed to support regional and national plans and initiatives and in partnership with others such as the Louisiana Department of Wildlife and Fisheries. (See attached Comprehensive Conservation Plan and Environmental Assessment for Cameron Prairie National Wildlife Refuge)

- V. Pertinent Species and Habitat: No listed species are found at this station.
  - A. Include species/habitat occurrence map:

B. Complete the following table: N/A

SPECIES/CRITICAL HABITAT	STATUS <sup>1</sup>

<sup>&</sup>lt;sup>1</sup>STATUS: E=endangered, T=threatened, PE=proposed endangered, PT=proposed threatened, CH=critical habitat, PCH=proposed critical habitat, C=candidate species

- VI. Location (attach map):
  - A. Ecoregion Number and Name: 27 Lower Mississippi River Ecosystem
  - B. County and State: Cameron, Louisiana
  - C. Section, township, and range (or latitude and longitude): S28, T12S, R7W
  - **D. Distance (miles) and direction to nearest town:** 25 miles southeast of Lake Charles, LA
  - E. Species/habitat occurrence: None
- VII. Determination of Effects:
  - A. Explanation of effects of the action on species and critical habitats in item V. B (attach additional pages as needed): N/A

SPECIES/ CRITICAL HABITAT	IMPACTS TO SPECIES/CRITICAL HABITAT	



# B. Explanation of actions to be implemented to reduce adverse effects: N/A

SPECIES/ CRITICAL HABITAT	ACTIONS TO MITIGATE/MINIMIZE IMPACTS

#### VIII. Effect Determination and Response Requested: NE

SPECIES/ CRITICAL HABITAT	DETERMINATION <sup>1</sup>		REQUESTED	
	NE	NA	AA	

#### DETERMINATION/ RESPONSE REQUESTED:

NE = no effect. This determination is appropriate when the proposed action will not directly, indirectly, or cumulatively impact, either positively or negatively, any listed, proposed, candidate species or designated/proposed critical habitat. Response Requested is optional but a "Concurrence" is recommended for a complete Administrative Record.

NA = not likely to adversely affect. This determination is appropriate when the proposed action is not likely to adversely impact any listed, proposed, candidate species or designated/proposed critical habitat or there may be beneficial effects to these resources. Response Requested is a "Concurrence".

AA = likely to adversely affect. This determination is appropriate when the proposed action is likely to adversely impact any listed, proposed, candidate species or designated/proposed critical habitat. Response Requested for listed species is "Formal Consultation". Response requested for proposed and candidate species is "Conference".

Enter the Species, the Determination, and the Response Requested.

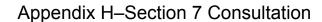
**No effect/no adverse modification**. No effect. Response requested.

May Affect, but is not likely to adversely affect species/adversely modify critical habitat.

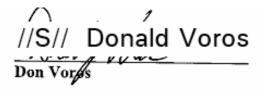
May affect, and is likely to adversely affect species/adversely modify critical habitat.

Is likely to jeopardize proposed species/adversely modify proposed critical habitat.

Is likely to jeopardize candidate species.







<u>5/12/04</u>

Southwest Louisiana National Wildlife Refuge Complex Manager title

- IX. Reviewing Ecological Services Office Evaluation:
  - A. Concurrence \_\_\_\_\_ Nonconcurrence \_\_\_\_\_
  - B. Formal consultation required \_\_\_\_\_
  - C. Conference required \_\_\_\_\_
  - D. Informal conference required \_\_\_\_\_
  - E. Remarks (attach additional pages as needed):

//S// Russell Watson

signature

title

date

LAS



# **Appendix I – Public Comment and Response**



U.S. FISH AND WILDLIFE SERVICE

CAMERON PRAIRIE NATIONAL WILDLIFE REFUGE



jean public <jeanpublic@yahoo.com> 07/27/2005 10:14 AM To JUDY\_MCCLENDON@FWS.GOV

CC RODNEY.FRELINGHUYSEN@MAIL.HOUSE.GOV

bcc

Subject PUBLIC COMMENT ON FEDERAL REGISTER OF 7/27/05
PAGE 43445

CAMERON PRAIRIE NATIONAL WILDLIFE ALLEGED REFUGE USDOI USFWS

I NOTE A CCP IS AVAILABLE FOR CAMERON PRAIRIE AND WOULD APPRECIATE A COPY SENT TO ME.

I THINK THE FOLLOWING SHOULD BE TOTALLY BANNED IN THIS NATIONALLY SUPPORTED ALLEGED WILDLIFE REFUGE. I ALSO THINK IT IS MISNAMED IF IT USES THE WORD "REFUGE" WHEN IN FACT IT IS A KILLING GROUND OF SLAUGHTER FOR WILDLIFE FOR PERVERTED REDNECK BEERDRINKING HUNTER/KILLERS.

BAN THE FOLLOWING TOTALLY:

- 1. HUNTING
- TRAPPING
- 3. NEW ROADS
- 4 ALL TWO STROKE VEHICLES
- 5 ALL GRAZING, MINING, DRILLING OR LOGGING
  6 ALL PRESCRIBED BURNING WHICH RELEASES FINE
  PARTICULATE MATTER INTO THE AIR TO LODGE IN HUMAN
  LUNGS, CAUSING PNEUMONIA, HEART ATTACKS, STROKES,
  ASTHMA, ETC.
- B. SACHAU 15 ELM ST FLORHAM PARK NJ 07932

Response: Thank you for your comments. Hunting is a priority public use within the National Wildlife Refuge System and has been found to be compatible with the purpose for which the Refuge was established. Trapping occurs for nuisance or invasive species only such as alligators and nutria. New roads are not planned for this Refuge. Grazing, mining, drilling, and logging does not occur. Prescribed burning for fuel reduction, habitat improvement, and uncontrolled wildfires occur after a fire prescription is approved. Public safety is taken into consideration when fire prescriptions are written. Smoke management is a major concern and 90 percent of smoke from the prescribed fire program is diverted to the Gulf of Mexico.



## Appendix I- Public Comment and Response





\* Comment Sheet Comprehensive Conservation Planning Cameron Prairie, Sabine, & Lacassine National Wildlife Refuges

Please use the space below to comment on the proposal, then complete the name and address form and turn it in at the Open House or mail to: Natural Resource Planner, U.S. Fish and Wildlife Service, 1428 Hwy 27, Bell City, I.A 70630.

PLEASE PRINT

Dear Planner:

Regarding comprehensive conservation planning for Cameron Parish Refuges, (indicate which refuge you are commenting on)

Alternative B Proposed Action plan seems to be the best plan to help improve the refuge

On proposed staffing I would like to see a Mcweese Grad student to train in the proposed slots - rufuge biologist or Biological Tech temporary to help out with the work load teach year a new grad would train in these slots

(Continue on additional pages if necessary)

Name: Benny B. Burke
Address: 4548 Highland Dr
City: Lake Charles State: LA Zip: 70605
Telephone: 337 478-5308 DATE: 8-5-05 PLEASE PRINT

Response: Thank you for your comments. Four McNeese State University students are currently employed under the Service's student temporary employment program. Some current permanent staff are McNeese graduates.



## Appendix I- Public Comment and Response





jean public <jeanpublic@yahoo.com> 08/09/2005 10:49 AM

To judy\_mcclendon@fws.gov

cc rodney.frelinghuysen@mail.house.gov, foe@foe.org

bcc

Subject public comment on usdoi usfws draft ccp ea cameron prairie nwr

U.S. FISH AND WILDLIFE SERVICE CAMERON PRAIRIE NATIONAL WILDLIFE REFLICE

re 15 year plans

- 1. stop the killing of alligators in this nwr.
- 2. ban all hunting.

ban completely the following:

- trapping
   new roads
- 3 all two stroke vehicles 4 all prescribed burning, which releases fine particulate matter which travels on the air for thousands of miles and settles in human lungs causing lung cancer, pneumonia, heart attacks, strokes and asthma.

b. sachau
15 elm st
florham park nj 07932

Response: Thank you for your comments. Alligators are trapped in accordance with State of Louisiana recommendations and to control overabundance of these predators. Hunting is a priority public use within the National Wildlife Refuge System and has been found to be compatible with the purpose for which the Refuge was established. New roads are not planned for this Refuge. Prescribed burning for fuel reduction, habitat improvement, and uncontrolled wildfires occur after a fire prescription is approved. Public safety is taken into consideration when fire prescriptions are written.





## Appendix I- Public Comment and Response



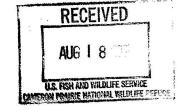


# Jena Band of Choctaw Indians

P. O. Box 14 • Jena, Louisiana 71342-0014 • Phone: 318-992-2717 • Fax: 318-992-8244

August 12, 2005

Ms. Judy McClendon Natural Resource Planner 1428 Highway 27 Bell City, LA 70630



RE:

FWS/R4/RF/PL

CAMERON PRAIRIE NATIONAL WILDLIFE REFUGE CAMERON PARISH, LOUISIANA

To Whom It May Concern:

Reference is made to your letter sent recently, dated July 21, 2005, concerning the above-proposed project.

After thorough review of the documents submitted, it has been determined there will be no significant impact in regards to the Jena Band of Choctaw Indians. We have no objections to its implementation.

If I may be of any further assistance, please do not hesitate to call.

Sincerely,

Lillie Strange, Environmental Director

Jena Band of Choctaw Indians

Willie Strange

Lilliestrange72@aol.com

318-992-8258

Response: Thank you for your comments.





#### State of Louisiana

**Department of Environmental Quality** 



KATHLEEN BABINEAUX BLANCO GOVERNOR

August 16, 2005

MIKE D. McDANIEL, Ph.D. SECRETARY

Ms. Judy McClendon, Natural Resource Planner US Department of the Interior Fish and Wildlife Service 1428 Highway 27 Bell City, LA 70630



DEQ0608030030; FWS/R4/RF/PL; Draft Comprehensive Conservation Plan and Environmental Assessment; Cameron Parish Proposed Cameron Prairie National Wildlife Refuge

The Department of Environmental Quality, Office of Environmental Assessment and Office of Environmental Services has received your request for comments on the above referenced

There were no objections based on the limited information submitted to us. However, the following comments have been included and/or attached. Should you encounter a problem during the implementation of this project, please make the appropriate notification to this Department.

The Office of Environmental Services recommends that you investigate the following requirements that may influence your proposed project:

- If your project results in a discharge to waters of the state, submittal of a Louisiana Pollutant Discharge Elimination System application may be necessary. LDEQ has stormwater general permits for construction areas equal to or greater than one acre. It is recommended that you contact Yvonne Baker at (225) 219-3111 to determine if your proposed improvements require one of these permits. All precautions should be observed to control nonpoint source pollution from construction activities. If any of the proposed work is located in wetlands or other areas subject to the jurisdiction of the U.S. Army Corps of Engineers, you should contact the Corps to inquire about the possible necessity for permits. If a Corps permit is required, part of the application process may involve a Water Quality Certification from LDEQ.

  All precautions should be observed to protect the
- All precautions should be observed to protect the groundwater of the region (SEE ATTACHMENT).



OFFICE OF MANAGEMENT AND FINANCE • P.O. BOX 4303 • BATON ROUGE, LOUISIANA 70821-4303

AN EQUAL OPPORTUNITY EMPLOYER



August 16, 2005

Currently, Cameron Parish is classified as an attainment parish with the National Ambient Air Quality Standards for all criteria air pollutants.

Please forward all future requests to the Louisiana Department of Environmental Quality, Office of Management and Finance, Contracts & Grants, P. O. Box 4303, Baton Rouge, LA 70821-4303, and we will expedite your request as quickly as possible. Should you need any additional information please call me at (225) 219-3815.

Sun Miller Lisa L. Miller Contracts & Grants

llm:vhn Enclosure

Response: Thank you for your comments. The U.S. Fish and Wildlife Service cooperates with State of Louisiana and Federal agency requirements for permits for construction activities.



Comments for the Cameron Prairie CCP Public Review Copy August 18, 2005



Page 63 - Include census inventory of waterfowl usage by units at least monthly from October to March. (Proof that management techniques are truly working.)

Page 64 – Grit sites should have standing water on or directly adjacent to sand. Geese have a symbiotic relationship with a bacteria that breaks down the cellulose of vegetative material eaten so that geese can utilize it. The bacteria is constantly being flushed from their digestive system. Geese re-infect themselves by utilizing water containing fecal droppings from other geese. Essential for their health.

P. 97 – Include Gravity Drainage Districts for Cameron and Creole after Police Jury.

P. 224 - Cite McNease, not Valentine.


John Walthers 1037 Belle Ave Lake Charles LA 70611

Response: Thank you for your comments.





Comments for the Cameron Prairie CCP Public Review Copy August 18, 2005



Parking lots, pull-offs, and nature trails should be designed more in line with natural materials such as limestone instead of asphalt. This would apply to signage as well; determine if there is a need for existing signs and then redesign them in a more natural way. Using natural materials may address potential erosion and run-off which could damage wildlife habitat.

Determine if there really is a need for another nature trail before developing plans to build one. Leaving the area undeveloped might be better for wildlife on the Refuge.

Develop nature programs about the Refuge and the adjacent natural ecosystem to broadcast to schools from elementary to college level.

Mitch Coffman P.O. Box 61581 Lafayette LA 70596

Response: Thank you for your comments. Cameron Prairie National Wildlife Refuge will enhance its environmental education program implementing objectives and strategies developed within the Comprehensive Conservation Plan.







"DAVID BUTTROSS" <buttross@cox.net> 08/19/2005 08:24 AM To <judy\_mcclendon@fws.gov>
cc
bcc

Subject CPNWR CCP&EA

AUG. 1.9

HS. FISH AND WILDLIFE SERVICE

Ms. McClendon:

I am writing to give my feedback to the next 15 year plan for the Cameron Prairie NWR.

I am an avid outdoorsman including hunting and fishing. As obvious as it is that gas prices are not going down, our duck hunting in SW Louisiana has been declining and will continue this trend. We do not have any control of this. What we do have control of is the amount of fish in an impoundment. I would like to see the refuge place more of an emphasis on fishing. There are more citizens interested in fishing than hunting and bird watching and we can control the amount of fish available much easier than we can control the migration of waterfowl. This is my opinion for all of our local refuges.

Thank You,

David Buttross, III, M.D.

Response: Thank you for your comments. Fishing is a priority public use for the National Wildlife Refuge System and additional opportunities for fishing have been developed within the Comprehensive Conservation Plan.








John N. Felsher <jfelsher@americanpress.co m>

08/24/2005 06:34 PM

To judy\_mcclendon@fws.gov cc

bcc

Subject public comment



Here's a comment for you. You should allow rail and gallinule hunting, at least during the youth duck hunts. I think you should allow rail and gallinule hunting on all three refuges. You certainly have enough of them, at least gallinules, on the refuges.

John N. Felsher

Response: Thank you for your comments. Waterfowl hunting for ducks, geese, and gallinules already occurs for hunts conducted under the lottery youth hunt. Species hunted are determined with cooperation of the Louisiana Department of Wildlife and Fisheries.





Finding of No Significant Impact
Cameron Prairie National Wildlife Refuge
Comprehensive Conservation Plan
Cameron Parish, Louisiana)

#### Introduction

The U.S. Fish and Wildlife Service proposes to protect and manage certain fish and wildlife resources in Cameron Parish, Louisiana, through the Cameron Prairie National Wildlife Refuge. An Environmental Assessment has been prepared to inform the public of the possible environmental consequences of implementing the Comprehensive Conservation Plan for Cameron Prairie National Wildlife Refuge. A description of the alternatives, the rationale for selecting the preferred alternative, the environmental effects of the preferred alternative, the potential adverse effects of the action, and a declaration concerning the factors determining the significance of effects, in compliance with the National Environmental Policy Act of 1969, are outlined below. The supporting information can be found in the Environmental Assessment.

#### **Alternatives**

In developing the comprehensive conservation plan for Cameron Prairie National Wildlife Refuge, the Fish and Wildlife Service evaluated three alternatives: Alternatives A, B, and C.

The overriding concern reflected in this plan is that wildlife conservation holds first priority in Refuge management; public uses are allowed if they are compatible with wildlife conservation. Wildlife-dependent recreation uses (hunting, fishing, wildlife observation, wildlife photography, and environmental education and interpretation) will be emphasized.

A new role for the Refuge will be its own headquarters will also serve as the Headquarters for the Southwest Louisiana National Wildlife Refuge Complex. By 2015, staff members with responsibilities for Complex-wide programs will be stationed at the Cameron Prairie Headquarters. Complex staff will support individual Refuge needs and will provide expertise and assistance as needed to each Refuge. Common to all three alternatives, the Complex staff will develop and maintain the Southwest Louisiana National Wildlife Refuge Complex to support, direct, and manage the needs, resources, and staff of Cameron Prairie, Sabine, and Lacassine National Wildlife Refuges, their relationship with each other, and the role of the Service as a partner in the multi-agency Cameron Creole Watershed Project.



#### ALTERNATIVE A. NO ACTION ALTERNATIVE

Under the No Action Alternative, Refuge management would not change. It would continue with approximately the same direction, emphases, constraints, and priorities that have characterized management decisions and actions in recent years. Cameron Prairie's size would remain at 9,621 acres and all wetlands would continue to be 100 percent freshwater.

Under this alternative, the Refuge would continue the following actions related to habitat management:

- Actively manage 800 acres of moist soil units;
- Keep moist soil areas in an early successional stage;
- Maintain two to four pumped impoundments totaling 1,300 to 1,400 acres;
- Maintain 1,800-1,900 acres as passive management impoundments, wetlands, and non-impoundments;
- Conduct prescribed burns on approximately 2,000-3,000 acres per year;
- Maintain 1,500 acres of deeper water impoundments;
- Prohibit grazing by cattle (grazing occurred in the 1980's and was later eliminated on the Refuge);
- Keep 100-200 acres of green browse specifically for geese;
- Continue three grit sites for the benefit of waterfowl;
- Manage up to 100 acres of natural prairie.

Under the No Action Alternative, the quality of sanctuary available to waterfowl on the Refuge would continue to decline, as a result of perpetuating recent habitat changes and succession that have been largely unfavorable to ducks and geese.

With regard to public use, existing opportunities would continue under the No Action Alternative. The Visitor Center along State Highway 27, which bisects the Refuge, would keep the same exhibits, schedule and hours of operation. One observation platform behind the Visitor Center would be maintained. The Pintail Wildlife Drive, a three-mile graveled auto tour route south of the Visitor Center on the opposite side of State Highway 27, would continue to provide opportunities for visitors to observe some of the Refuge wildlife and habitat resources. Additionally, the photography blind near the wildlife drive would continue to be managed and maintained for the benefit of the visiting public.

The current hunting program involves resident big game, small game, and migratory bird hunting, which consists of a youth waterfowl hunt. A lottery alligator hunt also occurs. These would remain the same under the No Action Alternative.

Fishing opportunities would remain the same under this alternative. Fishing would continue to be limited to Bank Fishing Road, the State Highway 27 ditch, and the outfall canal. Access to these sites would remain as it is today. Bank Fishing Road has a parking area at the end of the road. State Highway 27 ditch is the most used fishing area on the Refuge. The Visitor Center parking lot and the bank fishing parking area are the two primary parking areas to access fishing in the ditch. The outfall canal is accessible only by boat.



Limited environmental education and wildlife interpretation facilities, opportunities and activity levels would continue under the No Action Alternative. There would continue to be no staff person, such as an outreach coordinator, dedicated to these functions.

# ALTERNATIVE B. MAXIMIZE QUALITY AND QUANTITY OF HABITAT FOR WINTERING WATERFOWL (PREFERRED ALTERNATIVE)

Alternative B, the Proposed Action or Preferred Alternative, would maximize the quality and quantity of habitat for wintering waterfowl by focusing on a more adaptive management approach through improved biological monitoring. As with Alternative A, Cameron Prairie's size would remain at 9,621 acres and all wetlands would continue to be 100 percent freshwater.

Under this alternative, the Refuge would take the following actions related to habitat management:

- Rehabilitate and improve capacity of water delivery and pumping systems;
- Actively manage 1,500 acres of moist soil units;
- Intensively manage highly productive wetlands or moist soil units;
- Keep moist soil units in early successional stage beyond what is done now;
- Inventory plant species and their seed production (biomass production) to determine desired plant mix for high quality waterfowl habitat;
- Increase acreage of highly productive waterfowl habitat;
- Improve capabilities to reverse progression of succession through drawdowns, prescribed fire, plowing and discing;
- Reduce organic materials in impoundments through drawdowns, prescribed fire, plowing and discing (equipment would need replacing and would need larger implements);
- Increase use of fire, pumping, etc. to achieve goal of reducing organic materials (equipment would need replacing and would need larger implements);

In general, wildlife observation, photography, interpretation, and environmental education opportunities would increase under Alternative B, but hunting and fishing opportunities would remain the same as in the No Action Alternative (A). Working with the Complex's outreach coordinator, Cameron Prairie would also develop new materials and exhibits for use in environmental education and interpretation.

# ALTERNATIVE C. DEGRADE ALL LEVEES AND HOLD REFUGE IN CUSTODIAL FORM

Under this alternative, Cameron Prairie would degrade all levees and hold Refuge property in custodial form. Alternative C would degrade levees to an extent defined as the "nearest marsh elevation found in the area."

After this, no active habitat management would be applied. Instead, Refuge staff would serve as good caretakers or custodians of the Refuge, observing and monitoring the natural forces and ecological succession that would shape its habitats and effectively



determine their suitability for wildlife. A "hands off" or passive approach to refuge management in an area that has been so heavily altered by a century of human activity — including crop cultivation; grazing; oil and gas exploration and development; canal, drainage ditch, levee and road building; hunting; introduction of exotic species; and so forth — would not lead to habitat conditions resembling those that would have occurred on the site today if these interventions had never taken place. Some of these interventions produced long-lived or virtually permanent results that cannot be undone simply by degrading levees and ceasing all active management.

Alternative C would entail the following for habitat at Cameron Prairie:

- Abandon water delivery and pumping systems;
- Do not actively manage any moist soil units;
- Stop management of highly productive wetlands;
- Inventory plant species to determine the effects of succession;
- Units 1, 2, & 8 would change due to succession and loss of open water for waterfowl (would become predominantly emergent vegetation reducing accessible water habitat);
- Conduct no prescribed fire, plowing or discing;
- Limit fire management to hazardous fuel reduction and suppression of wildfires;
- Result in reduced capabilities to reverse progression of succession.

Under Alternative C, no effort would be made to reduce organic materials in impoundments through drawdowns, prescribed fire, plowing and discing. There would be no need to replace and upgrade equipment and facilities such as pumps, tractors, and water control structures.

This alternative would result in very little effective high quality sanctuary. That is, high ground would succeed to a mix of Chinese tallow, willow, and hackberry, while lower ground reverted to dense stands of maidencane. There would be few open areas.

With regard to public use, each of the six priority public uses would be strongly encouraged by the addition of new facilities. However, actual opportunities to enjoy these on the Refuge would in all probability decline, because of the decreased value of wildlife habitat that would occur because of no active management, and the subsequent decline in wildlife diversity and abundance.

#### SELECTION RATIONALE

Each alternative differs in the type of land management, conservation and protection it would confer on Cameron Prairie NWR to achieve long-term wildlife and habitat goals and objectives. In particular, Alternative C varies markedly from Alternatives A and B in its approach to habitat management – passive vs. active – and in the probable outcome for habitat conditions and wildlife abundance and diversity.

However, two of the three alternatives are similar in their approach to managing the Refuge. Alternatives A and B would each protect and enhance a variety of freshwater marsh and upland prairie habitats. These two would also be consistent with the following: Partners-in-Flight Plan; North American Waterfowl Management Plan; Lower



Mississippi Valley Joint Venture; Chenier Plain Initiative of the Gulf Coast Joint Venture; Endangered Species Act; National Wildlife Refuge System Improvement Act; Migratory Bird Conservation Act; and mission and goals of the National Wildlife Refuge System. Alternative B would perform more highly in approaching the intent of these plans and statutes, but it would also cost more to implement than Alternative A. It is doubtful that the approach embodied in Alternative C would be considered consistent with the intent of the above plans and statutes.

Of the three alternatives, Alternative B would most closely pursue the purposes for which the Refuge was established: it would most effectively restore and maintain the habitats that benefit migratory waterfowl, thus ensuring long-term attainment of Refuge and Fish and Wildlife Service objectives. At the same time, this management action provides balanced levels of compatible public use opportunities consistent with existing laws, Service policies, and sound biological principles. It provides the best mix of program elements to achieve desired long-term conditions. Alternative B would allow the Service to achieve national, ecosystem, and refuge-specific goals and objectives. In addition, the action positively addresses significant issues and concerns expressed by the public.

#### **Environmental Effects**

Implementation of the agency's management action will be expected to result in environmental, social, and economic effects as outlined in the comprehensive conservation plan.

The preferred alternative (Alternative B) would nearly double the acreage of managed moist soil units and pumped impoundments. It would also increase the acreage of passive management impoundments, wetlands, and non-impoundments, as well as the rate of prescribed burning on the Refuge. Finally, it would increase the acreage of prairie from two to four times. Overall, this more intensive management would improve habitats on the Refuge for waterfowl and most other wildlife.

Management actions would pursue these goals and objectives by intensifying active habitat management and intervention in the vegetative succession process. This would be achieved by constructing and rehabilitating levees and canals, upgrading pumping capacity (both to irrigate and dewater units), and more use of prescribed fire.

In essence, the management action aims to reverse the main ecological trend that has characterized the Refuge for the past decade: increasing dominance of its wetland habitats by dense stands of vegetation with low value to wildlife, at the expense of a diverse mosaic of emergent vegetation and open water that has greater wildlife value. Since water levels in impoundments and moist soil areas will be manipulated specifically to provide food and habitat for migrating shorebirds and wintering waterfowl, as well as breeding mottled ducks and secretive marsh birds, all of these can be expected to benefit. Each of the units and sub-units will be managed on a rotational basis, so that at any given time, there will be habitats and foods present on the Refuge to attract substantial numbers of waterfowl and other birds

Neotropical migrants will benefit from efforts to control invasive species and promote woody, fruit-bearing species on levees and other upland sites.



In general, expansion in the use of prescribed fire will enable Refuge managers to control, at least partially, infestation by undesirable plants at undesirable (excessive) densities and prepare the ground for more favorable moist soil or marsh development.

There would be a positive increase in the acreage of rare coastal prairie habitat on Cameron Prairie Refuge. The prescribed fire program will be on a 2-3 year rotation, with burns in the growing season targeted to promote the prairie plant growth.

In general, other wildlife – including other breeding birds, mammals, amphibians, and reptiles – while not specifically targeted by managers, will probably see incidental benefits from most of the proposed habitat management. Of course, whether a given species benefits or not from the proposed changes in management and predicted changes in habitat would depend on its particular ecological niche and habitat needs.

Proposed management fully intends to support and expand public use opportunities, including more facilities, greater staff and volunteer support, and expanded options for use and enjoyment. This commitment, coupled with probable increases in populations and visibility of wintering migratory waterfowl, shorebirds, wading birds, marsh birds, and raptors, would furnish greater opportunities for public use and enjoyment of the Refuge. Thus, as the opportunity to observe wildlife increases – more numerous flocks of geese and ducks, more visible and abundant shorebirds and wading birds, greater numbers of hawks, and so forth – the Refuge is expected to draw more visitors and provide them with a higher-quality, more memorable experience. This could work hand in hand with greater use by tourists and birders of the recently established Creole Nature Trail National Scenic Byway, which passes through the Refuge adjacent to the Visitor Center.

Any increase in visitation to the Refuge would result in a corresponding increase in the value of the Refuge to the local economy, as visitor spending rose.

### **Potential Adverse Effects and Mitigation Measures**

#### WILDLIFE DISTURBANCE

Disturbance to wildlife at some level is an unavoidable consequence of any public use program, regardless of the activity involved; even benign, beneficial activities like observing and photographing wildlife from a vehicle on Pintail Wildlife Drive can potentially disturb wading and shorebirds, for example. Habitat management actions that use machinery – such as discing, improving levees, canals and drainage – always have the potential for temporary disruption of wildlife. Obviously however, some activities innately have the potential to be more disturbing than others. The management actions to be implemented have been carefully planned to avoid unacceptable levels of impact. In addition, long-term monitoring by Refuge staff of habitat and wildlife population responses to management actions, as part of an overall adaptive management approach, will help avoid and mitigate any adverse effects.

As currently proposed, the known and anticipated level of disturbance from the management action is considered minimal and well within the tolerance level of known wildlife species and populations present in the area. Implementation of the public use program will take place through carefully controlled time and space zoning,



establishment of protection zones around key sites such as rookeries and eagle nests (if necessary), and routing of trails to avoid direct contact with sensitive areas such as nesting bird habitat and black bear dens, etc. All hunting activities (season lengths, bag limits, number of hunters) will be conducted within the constraints of sound biological principles and refuge-specific regulations established to restrict illegal or non-conforming activities. Monitoring activities through wildlife inventories and assessments of public use levels and activities will be utilized, and public use programs will be adjusted as needed to limit disturbance.

#### **USER GROUP CONFLICTS**

As public use levels expand across time, some conflicts between user groups may well occur. Programs will be adjusted, as needed, to eliminate or minimize these problems and provide quality wildlife-dependent recreational opportunities. Experience has proven that time and space zoning, i.e., establishment of separate use areas, use periods, and restricting numbers of users, are effective tools in eliminating conflicts between user groups.

#### EFFECTS ON ADJACENT LANDOWNERS

Implementation of the management action will not impact adjacent or in-holding landowners. Essential access to private property will be allowed through issuance of special use permits and a Compatibility Determination has been issued to provide for this continued access. Historically, and before the purchase of the Refuge, adjacent landowners used the road behind the current Refuge Headquarters (West Cameron Prairie Road), the road on the north border, and the Bank Fishing Road and canal to access their properties. The parcels of land they are accessing are not technically inholdings of the Refuge but act as one because the only access is across Refuge lands. Similarly, adjacent land owners on the north border of the Refuge access their properties on a road that bisects the Refuge for about 200 meters. Restrictions would be placed on travel for that portion of the western boundary levee between West Cameron Prairie road and the intersection of the middle road. This portion of the levee provides access to one landowner whose property adjoins the Refuge near the middle road. All other access points, levees, and roads would be restricted.

#### LAND OWNERSHIP AND SITE DEVELOPMENT

No additional acquisition is planned during the 15-year life of this Comprehensive Conservation Plan. The proposed development of new parking areas and a new hiking trail, as well as maintenance, repair, and restoration work on existing access roads, levees, water control structures, and visitor parking areas could lead to minor, short-term negative impacts on plants, soil, and some wildlife species. When site development activities are proposed, each activity will be given the appropriate National Environmental Policy Act consideration during pre-construction planning. At that time, any required mitigation activities will be incorporated into the specific project plans and specifications to reduce the level of impacts to the human environment and to protect fish and wildlife and their habitats.



As indicated earlier, one of the expected direct effects of site development is increased public use; while this represents a benefit of the Refuge to the public, it may lead to littering, noise, and vehicle traffic. Refuge resources will be allocated to minimize these effects.

The management action is not expected to have significant adverse effects on wetlands and floodplains, pursuant to Executive Orders 11990 and 11988.

#### Coordination

The management action has been thoroughly coordinated with all interested and/or affected parties. Parties contacted include:

All affected landowners
Congressional representatives
Governor of Louisiana
Louisiana Department of Wildlife and Fisheries
Louisiana State Historic Preservation Officer
Louisiana Department of Natural Resources, Coastal Management Division
Cameron Creole Watershed Project
Other Federal agencies
Local community officials
Interested citizens
Conservation organizations

#### **Findings**

It is my determination that the management action does not constitute a major federal action significantly affecting the quality of the human environment under the meaning of Section 102(2)(c) of the National Environmental Policy Act of 1969 (as amended). As such, an environmental impact statement is not required. This determination is based on the following factors (40 CFR 1508.27), as addressed in the Environmental Assessment, pages 137 – 145.

- 1. Both beneficial and adverse effects have been considered and this action will not have a significant effect on the human environment.
- 2. The actions will not have a significant effect on public health and safety.
- 3. The project will not significantly affect any unique characteristics of the geographic area such as proximity to historical or cultural resources, wild and scenic rivers, or ecologically critical areas.
- 4. The effects on the quality of the human environment are not likely to be highly controversial.
- 5. The actions do not involve highly uncertain, unique, or unknown environmental risks to the human environment.
- 6. The actions will not establish a precedent for future actions with significant effects nor do they represent a decision in principle about a future consideration.



- 7. There will be no cumulatively significant impacts on the environment. Cumulative impacts have been analyzed with consideration of other similar activities on adjacent lands, in past action, and in foreseeable future actions.
- 8. The actions will not significantly affect any site listed in, or eligible for listing in, the National Register of Historic Places, nor will they cause loss or destruction of significant scientific, cultural, or historic resources.
- 9. The actions are not likely to adversely affect threatened or endangered species, or their habitats.
- 10. The actions will not lead to a violation of federal, state, or local laws imposed for the protection of the environment.

## **Supporting References**

Fish and Wildlife Service. 2005. Draft Comprehensive Conservation Plan and Environmental Assessment for Cameron Prairie National Wildlife Refuge, Bell City, Louisiana. U.S. Department of the Interior, Fish and Wildlife Service, Southeast Region.

Fish and Wildlife Service. 2005. Final Comprehensive Conservation Plan Cameron Prairie National Wildlife Refuge, Bell City, Louisiana. U.S. Department of the Interior, Fish and Wildlife Service, Southeast Region.

#### **Document Availability**

The Environmental Assessment is an appendix to the Draft Comprehensive Conservation Plan for Cameron Prairie National Wildlife Refuge which was made available in July 2005, as well as the Final Comprehensive Conservation Plan, December, 2005. Additional copies are available by writing: U.S. Fish and Wildlife Service, 1875 Century Boulevard, Atlanta, GA 30345.

App	roved	
-----	-------	--

//S// Cynthia Dohner	3/2/00	
Sam Hamilton Regional Director	Date	